

MONITORING NETWORK PLAN 2023



INDEX

1.0	BackgroundI	Page	3
2.0	Overview	Page	3-4
3.0	Site Discussion	Page	4
4.0	Metropolitan Statistical Area (MSA)-NON MSA	Page	4-6
5.0	NCore TablesI	age	7
6.0	Network tablesI	age	8-9
7.0	Site location Coordinates	Page	10
8.0	MSA and Pollutant Maps	Page	11-14
9.0	Site Maps and Current Photos	Page	15-43
10.0	US Census Information	Page	44
11.0	Regional Monitoring Agreement	Page	45-48
12.0	Equipment List	Page	49-54
Appe	ndix Al	Page	55

1.0 <u>Background:</u>

Federal Regulations (40 CFR 58.10) require that State and Local Agencies operating an ambient air quality monitoring network shall review their air quality monitoring network on an annual basis. Any needed modifications to the network should be identified. A detailed monitoring network description should also be included. In addition, the plan shall be available for public comment. MDEQ's Monitoring Network Plan is available on the MDEQ website at *http://www.deq.state.ms.us*.

The Monitoring Network review that is specified in 40 CFR 58.10 contains the following elements that apply to each monitoring site:

- The Air Quality System (AQS) site identification number.
- The location, including street address and geographical coordinates.
- The sampling and analysis method(s) for each measured parameter.
- The operating schedules for each monitor.
- Any proposals to remove or move a monitoring station within a period of 18 months following plan submittal.
- The monitoring objective and spatial scale of representativeness for each monitor as defined in appendix D of part 58.
- The identification of any sites that are suitable and sites that are not suitable for comparison against the annual Particulate Matter (PM)2.5 and Ozone National Ambient Air Quality Standards (NAAQS) as described in part 58.30.
- The Metropolitan Statistical Area (MSA), Core Based Statistical Area (CBSA), Consolidated Statistical Area (CSA) or other area represented by the monitor.
- The annual monitoring network plans and or periodic network assessments are subject to Regional approval according to part 58.14.

2.0 <u>Overview:</u>

In the State of Mississippi, the Mississippi Department of Environmental Quality (MDEQ) is the only agency operating an ambient air quality network. There are no local agencies. In Mississippi, as in other State agencies, network monitors are operated for a variety of monitoring objectives. These objectives include determining if an area of the State meets the NAAQS, for public information such as the Environmental Protection Agency (EPA) AirNow data mapping web site, Air Quality Index (AQI) reporting for public information, background data collection, spatial considerations, and special projects. The AQI forecast is currently reported for the Jackson Metro area, Biloxi/Gulfport area and DeSoto County area on the MDEQ web site at https://www.mdeq.ms.gov/air/air-quality-forecast/. In addition, hourly Ozone (O3), Particulate Matter (PM), Nitrogen Dioxide (NO2), Sulfur Dioxide (SO2), and Carbon Monoxide (CO) data is reported to the EPA AirNow website.

All site data are suitable for the NAAQS comparisons per appendices A, C, D, and E. MDEQ's Quality Management Plan (QMP) is current with an approval date of 10/03/2019, while the Criteria Pollutants Quality Assurance Project Plan (QAPP) has an, EPA, approval date of 12/06/18. The QMP was reviewed March 2022. The QAPP was reviewed December 2021. MDEQ's SOPs were reviewed October 2021 through May 2022. Currently, MDEQ's QAPP and SOPs are being revised.

40 CFR 58 has set <u>minimum monitoring requirements</u> for the pollutants that are to be compared with the NAAQS. These minimum requirements are based on population, the level of monitored pollutants, and MSA as defined in the latest US Census information (See 10.0 for the US Census information). The tables below and the discussion on the following pages summarize this information.

3.0 <u>Site Discussion</u>:

Mississippi's air quality monitoring network has been reviewed based on the historic monitoring data, air quality monitoring regulations, data representation based on spatial considerations, special data needs and changes needed based on the monitoring regulations. The items used in the evaluation were the AQS database, the 40 Code of Federal Regulations (CFR) parts 53 and 58 documents, census data and maps. All monitors operated by MDEQ are State and Local Air Monitoring Stations (SLAMS).

The following sections describe the purposes and any changes related to each site in the ambient air monitoring network in the State of Mississippi based on our review of existing monitoring efforts.

4.0 Metropolitan Statistical Area (MSA)-NON MSA

Memphis MSA:

- 1. **Hernando** (DeSoto Co. 28.033.0002) MDEQ operates an ozone monitor, and a continuous Federal Equivalent Method (FEM) PM2.5 monitor at this site that is designated as a transport monitor and therefore is a required monitor. MDEQ has a regional monitoring agreement with Shelby County, TN, and Arkansas to meet Appendix D requirements section 2, e. A copy of this agreement is attached (see 11.0) and is on file at EPA Region 4. MDEQ has no plans to change the current monitoring efforts at this site.
 - Site Approval Status: Site and monitors meet all design criteria for the monitoring network. See Appendix A for a summary of MDEQ's siting criteria information.
 - **Sampling train:** The probe tubing is Fluorinated Ethylene Propylene (FEP), and the probe fittings are Perfluoroalkoxy (PFA). The stainless-steel fitting at the funnel has been drilled and the FEP tubing pushed through the fitting and extends into the funnel. See Appendix A for a summary of MDEQ's O3 Residence Time.

Jackson MSA:

- Jackson NCore (Hinds Co. 28.049.0020) The NCore site contains a full complement of monitors, including meteorological. The monitoring parameters currently include O3, SO2, CO, Nitric Oxides as NOy, manual Federal Reference Method (FRM) PM_{2.5}, continuous FEM PM_{2.5}, continuous FEM PM₁₀, FEM PM_{10-2.5}, speciated PM_{2.5}, wind speed, wind direction, ambient temperature, and relative humidity. The FEM PM_{2.5} continuous monitor operates as the primary PM_{2.5} monitor while the FRM PM_{2.5} will operate 1/3-day. MDEQ has no plans to change the current monitoring efforts at this site.
 - Site Approval Status: Site and monitors meet all design criteria for the monitoring network. See Appendix A for a summary of MDEQ's Jackson NCore siting criteria information.
 - **Sampling train:** The probe tubing is FEP, and the probe fittings are PFA. The stainless-steel fitting at the funnel has been drilled and the FEP tubing pushed through the fitting and

extends into the funnel. See Appendix A for a summary of MDEQ's O3, SO2 and CO Residence Time.

- 2. Jackson Metro MSA (Hinds Co. 28.049.0021) MDEQ operates an ozone monitor, and a continuous FEM PM2.5 monitor at this site. MDEQ has no plans to change the current monitoring efforts at this site.
 - Site Approval Status: Site and monitors meet all design criteria for the monitoring network. See Appendix A for a summary of MDEQ's Hinds Co. siting criteria information.
 - **Sampling train:** The probe tubing is FEP, and the probe fittings are PFA. The stainless-steel fitting at the funnel has been drilled and the FEP tubing pushed through the fitting and extends into the funnel. See Appendix A for a summary of MDEQ's O3 Residence Time.

Hattiesburg MSA:

- 1. **Hattiesburg** (Forrest Co. 28.035.0004) MDEQ operates a continuous FEM PM_{2.5} monitor at this site. In addition, a collocated FRM PM_{2.5} monitor will continue to operate on a 1/6-day schedule to meet MDEQ's collocated requirements. MDEQ has no plans to change the current monitoring efforts at this site.
 - Site Approval Status: Site and monitors meet all design criteria for the monitoring network. See Appendix A for a summary of MDEQ's Hattiesburg siting criteria information.

Gulfport-Biloxi-Pascagoula MSA:

- 1. **Gulfport** (Harrison Co. 28.047.0008) MDEQ operates an ozone monitor, and a continuous FEM PM_{2.5} monitor at this site. MDEQ has no plans to change the current monitoring efforts at this site.
 - Site Approval Status: Site and monitors meet all design criteria for the monitoring network. See Appendix A for a summary of MDEQ's Gulfport siting criteria information.
 - **Sampling train:** The probe tubing is FEP, and the probe fittings are PFA. The stainless-steel fitting at the funnel has been drilled and the FEP tubing pushed through the fitting and extends into the funnel. See Appendix A for a summary of MDEQ's O3 Residence Time.
- 2. Waveland (Hancock Co. 28.045.0003) MDEQ operates an ozone monitor, and a continuous FEM PM2.5 monitor at this site. MDEQ has no plans to change the current monitoring efforts at this site.
 - Site Approval Status: Site and monitors meet all design criteria for the monitoring network. See Appendix A for a summary of MDEQ's Waveland siting criteria information.
 - **Sampling train:** The probe tubing is FEP, and the probe fittings are PFA. The stainless-steel fitting at the funnel has been drilled and the FEP tubing pushed through the fitting and extends into the funnel. See Appendix A for a summary of MDEQ's O3 Residence Time.

- 3. **Pascagoula** (Jackson Co. 28.059.0006)- MDEQ operates an O3, SO2, nitrogen oxide (NOx) monitor, and a continuous FEM PM_{2.5} monitor at this site. The NO_x monitor is designated as an RA-40 site. The SO2 monitor is designated as a population weighted exposure index (PWEI) site. MDEQ has no plans to change the current monitoring efforts at this site.
 - Site Approval Status: Site and monitors meet all design criteria for the monitoring network. See Appendix A for a summary of MDEQ's Pascagoula siting criteria information.
 - **Sampling train:** The probe tubing is FEP, and the probe fittings are PFA. The stainless-steel fitting at the funnel has been drilled and the FEP tubing pushed through the fitting and extends into the funnel. See Appendix A for a summary of MDEQ's O3, SO2 and NOx Residence Time.

Non- MSA Sites:

- 1. Meridian (Lauderdale Co. 28.075.0003) An ozone monitor is operated at this site. MDEQ has no plans to change the current monitoring efforts at this site.
 - Site Approval Status: Site and monitors meet all design criteria for the monitoring network. See Appendix A for a summary of MDEQ's Meridian siting criteria information.
 - **Sampling train:** The probe tubing is FEP, and the probe fittings are PFA. The stainless-steel fitting at the funnel has been drilled and the FEP tubing pushed through the fitting and extends into the funnel. See Appendix A for a summary of MDEQ's O3 Residence Time.
- 2. **Tupelo** (Lee Co. 28.081.0005) An ozone monitor is operated at this site. MDEQ has no plans to change the current monitoring efforts at this site.
 - Site Approval Status: Site and monitors meet all design criteria for the monitoring network. See Appendix A for a summary of MDEQ's siting criteria information.
 - **Sampling train:** The probe tubing is FEP, and the probe fittings are PFA. The stainless-steel fitting at the funnel has been drilled and the FEP tubing pushed through the fitting and extends into the funnel. See Appendix A for a summary of MDEQ's O3 Residence Time.
- 3. Cleveland (Bolivar Co. 28.011.0002) MDEQ operates an ozone monitor, and a continuous FEM PM2.5 monitor (Background) at this site. MDEQ has no plans to change the current monitoring efforts at this site.
 - Site Approval Status: Site and monitors meet all design criteria for the monitoring network. See Appendix A for a summary of MDEQ's Cleveland siting criteria information.
 - **Sampling train:** The probe tubing is FEP, and the probe fittings are PFA. The stainless-steel fitting at the funnel has been drilled and the FEP tubing pushed through the fitting and extends into the funnel. See Appendix A for a summary of MDEQ's O3 Residence Time.

5.0 <u>NCore Tables</u>:

NCore Site Table

AQS ID	MSA	Site Name	County	City	Latitude	Longitude	Street Address	Elevation (meters)	Site start date	Location Setting
28-049-0020	Jackson	Jackson NCore	Hinds	Jackson	32.19.45	90.10.58	232 E Woodrow Wilson	93	7/01/2013	Urban and city center

NCore Parameter Table

Parameter	Monitoring Objective	Measurement Scale	Designation	Туре	Method	Schedule	Comment
СО	Pop. Exp.	Neighborhood	NCore	Continuous Monitor	Non-Dispersive IR	Jan-Dec	
NOy	Pop. Exp.	Neighborhood /Urban	NCore	Continuous Monitor	Chemiluminescence	Jan-Dec	
O ₃	Pop. Exp.	Neighborhood /Urban	NCore	Continuous Monitor	UV Photometry	Jan-Dec	
SO ₂	Pop. Exp.	Neighborhood	NCore	Continuous Monitor	UV fluorescence	Jan-Dec	
FRM PM _{2.5}	Pop. Exp	Neighborhood	NCore	Manual Reference Monitor (3 Day)	Gravimetric Analysis	Jan-Dec	
FEM PM _{2.5}	Pop. Exp	Neighborhood	NCore	Continuous Monitor	Broadband Spectroscopy	Jan-Dec	T640x
PM _{2.5} Speciation	Pop. Exp	Neighborhood	NCore	Manual Monitor (3 Day)	Multiple Methods	Jan-Dec	
PM coarse	Pop. Exp	Neighborhood	NCore	Continuous Monitor	Difference by Broadband Spectroscopy	Jan-Dec	T640x
Meteorological			NCore		Wind speed, direction, ambient temperature, humidity	Jan-Dec	
Radiation	Pop. Exp	Urban	Rad Net	Continuous / Manual Monitor		Jan-Dec	Non NCore

6.0 <u>Network Tables</u>:

NETWORK DESIGN TABLES MISSISSIPPI

PM10

Location	County	MSA		Monitoring Objective		MSA Min Required	Collocated	Туре	Method	Schedule	Comment
Jackson NCore	Hinds	Jackson	28-049-0020	Pop. Exp.	Urban	1	No	Continuous	239	Jan-Dec	T640x

PM2.5

Location	County	MSA	AQS ID	Monitoring Objective	Measurement Scale	MSA Min Required	Collocated	Туре	Method	Schedule
Iernando	DeSoto	Memphis	28-033-0002	Transport	Urban	1	No	Continuous	236 T640	Jan-Dec
Hattiesburg	Forrest	Hattiesburg	28-035-0004	Pop. Exp.	Neighborhood	1	Yes	Manual (1/6 day) collocated Continuous	145 SEQ 236 T640	Jan-Dec Jan-Dec
Waveland	Hancock	Gulf/Biloxi	28-045-0003	Pop. Exp.	Neighborhood	0	No	Continuous	236 T640	Jan-Dec
Gulfport	Harrison	Gulf/Biloxi	28-047-0008	Pop. Exp.	Neighborhood	1	No	Continuous	236 T640	Jan-Dec
Pascagoula	Jackson	Pascagoula	28-059-0006	Pop. Exp.	Neighborhood	0	No	Continuous	236 T640	Jan-Dec
ackson NCore	Hinds	Jackson	28-049-0020	Pop. Exp.	Neighborhood	1	No	PM10-2.5 (primary)	238 T640x 240 T640x	Jan-Dec Jan-Dec
								Manual (3 Day) Continuous	145 SEQ	Jan-Dec
ackson	Hinds	Jackson	28-049-0021	Pop. Exp.	Neighborhood	1	No	Continuous	236 T640	Jan-Dec
Cleveland	Bolivar	N/A	28-011-0002	Background	Neighborhood	1	No	Continuous	236 T640	Jan-Dec
Comments	s: <u>All mar</u>	nual monito	ors are FRM ar	nd classified a	s SLAMS. The	continuous	FEM monit	tors will be prim	ary.	

SO₂

Location	County	MSA		Monitoring Objective		MSA Min Required	Туре	Method	Schedule
Jackson NCore	Hinds	Jackson	28-049-0020	Pop. Exp.	Neighborhood	1	Continuous	600	Jan-Dec
Pascagoula	Jackson	Pascagoula	28-059-0006	Pop. Exp.	Neighborhood	0	Continuous	060	Jan-Dec

Comments: All monitors are classified as SLAMS

NO_x/NO_y

Location	County	MSA		Monitoring Objective		MSA Min Required	Туре	Method	Schedule
Jackson NCore	Hinds	Jackson	28-049-0020	Pop. Exp.	Neighborhood /Urban	1	Continuous	699	Jan-Dec
Pascagoula	Jackson	Pascagoula	28-059-0006	Pop. Exp.	Neighborhood	0	Continuous	099	Jan-Dec

Comments: All monitors are classified as SLAMS

CO

Location	County	MSA		Monitoring Objective		MSA Min Required	Туре	Method	Schedule
Jackson NCore	Hinds	Jackson	28-049-0020	Pop. Exp.	Neighborhood	1	Continuous	055	Jan-Dec

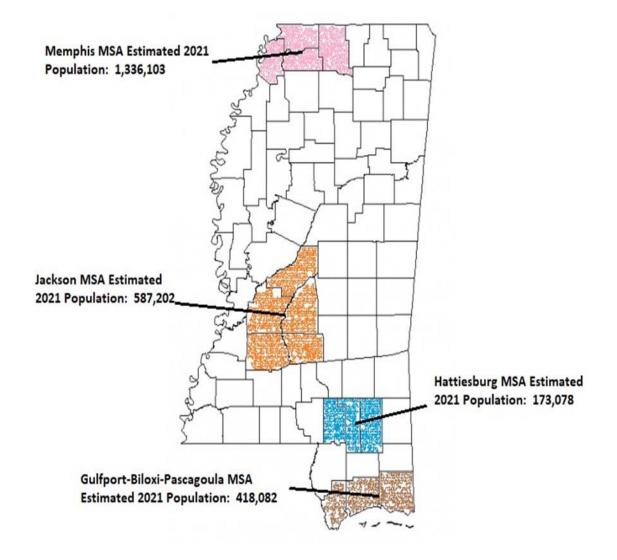
OZONE

Location	County	MSA	AQS ID	Monitoring Objective		MSA Min Required	Туре	Method	Schedule
Cleveland	Bolivar	N/A	28-011-0002	Pop. Exp.	Urban	0	Continuous	UV Absorp	Mar - Oct
Gulfport	Harrison	Gulf/Biloxi/Pas/	28-047-0008	Pop. Exp.	Urban	1	Continuous	UV Absorp	Mar - Oct
Waveland	Hancock	Gulf/Biloxi/Pas	28-045-0003	Pop. Exp.	Urban	0	Continuous	UV Absorp	Mar - Oct
Hernando	DeSoto	Memphis	28-033-0002	Pop. Exp.	Urban	1	Continuous	UV Absorp	Mar - Oct
Jackson	Hinds	Jackson	28-049-0021	Pop. Exp.	Urban	1	Continuous	UV Absorp	Mar - Oct
Jackson NCore	Hinds	Jackson	28-049-0020	Pop. Exp.	Urban	1	Continuous	UV Absorp	Jan - Dec
Meridian	Lauderdale	N/A	28-075-0003	Pop. Exp.	Urban	0	Continuous	UV Absorp	Mar - Oct
Pascagoula	Jackson	Gulf/Biloxi/Pas	28-059-0006	Pop. Exp.	Urban	1	Continuous	UV Absorp	Mar - Oct
Tupelo	Lee	N/A	28-081-0005	Pop. Exp.	Urban	0	Continuous	UV Absorp	Mar - Oct

Comments: <u>All monitors are classified as SLAM</u>

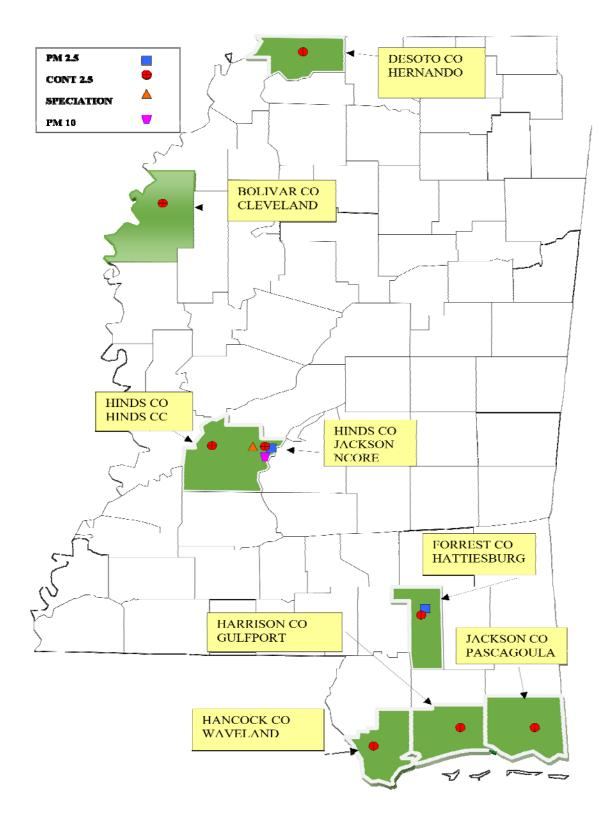
7.0 Site Location Coordinates

	SITE ID	LA	Т		LONG			NAME	COUNTY	ADDRESS
1	28-011-0002	33	45	3	90	44	3	CLEVELAND	BOLIVAR	HWY 8 Cleveland (Delta State)
2	28-033-0002	34	49	14	89	59	16	HERNANDO	DESOTO	5 East South St.
3	28-035-0004	31	19	26	89	17	32	HATTIESBURG	FORREST	101 Ferguson St.
4	28-045-0003	30	18	4	89	23	45	WAVELAND	HANCOCK	400 Baltic St.
5	28-047-0008	30	23	24	89	2	59	GULFPORT YC	HARRISON	47 Maples Dr.
6	28-049-0021	32	19	14	90	10	50	HINDS CC	HINDS	3925 Sunset Dr.
7	28-049-0020	32	19	45	90	10	58	JACKSON NCORE	HINDS	232 E Woodrow Wilson
8	28-059-0006	30	22	41	88	32	2	PASCAGOULA	JACKSON	Hospital Rd. and LT Eugene J Majure Dr.
9	28-075-0003	32	21	52	88	43	53	MERIDIAN	LAUDERDALE	Hwy 19 and 53rd Ave.
10	28-081-0005	34	15	54	88	45	58	TUPELO	LEE	West Jackson at Tupelo Airport

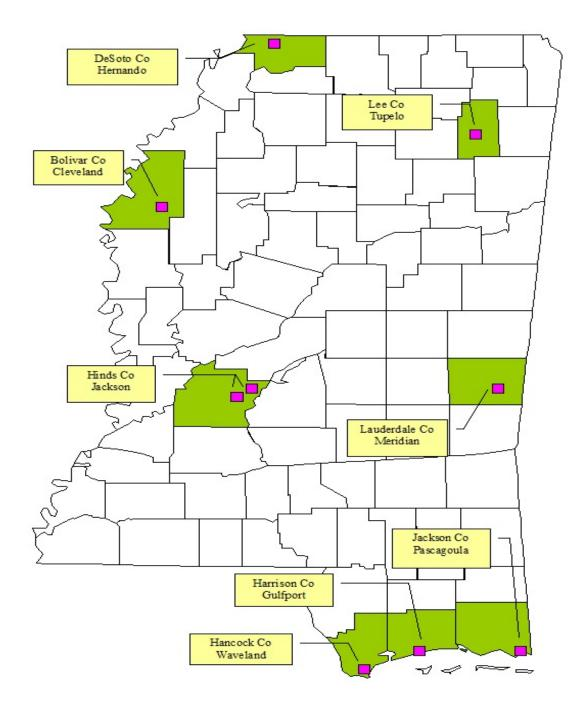


MISSISSIPPI MSA AREAS 2023

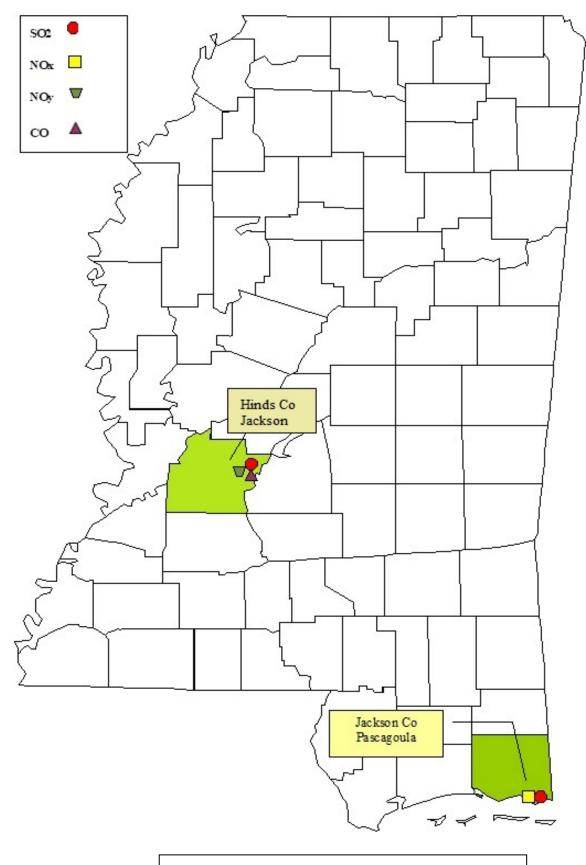
MEMPHIS – DeSoto, Tunica, Marshall, Tate JACKSON – Hinds, Rankin, Copiah, Simpson, Madison HATTIESBURG – Lamar, Forrest, Perry GULFPORT-BILOXI-PASAGOULA – Hancock, Harrison, Jackson



MDEQ PARTICUALTE SITES-2023



MDEQ OZONE SITES - 2023



MDEQ SO2 / NOx/ NOy/ CO SITES -

9.0 Site Maps and Current Photos

CLEVELAND



Cleveland-North (2022)



Cleveland-South (2022)



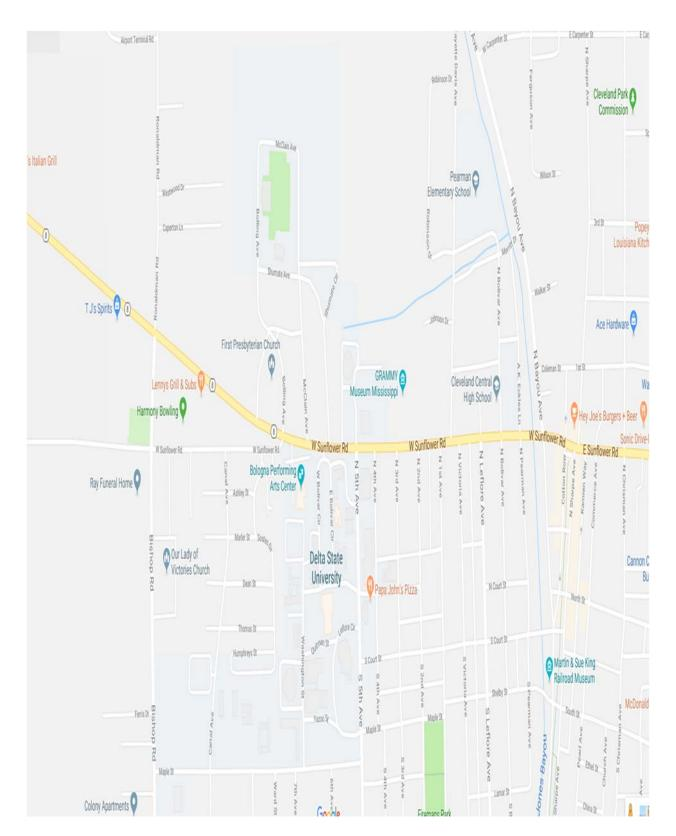
Cleveland-East (2022)



Cleveland-West (2022)



Cleveland-28-011-0002 (2022)





HERNANDO



Hernando-North (2022)



Hernando-South (2022)



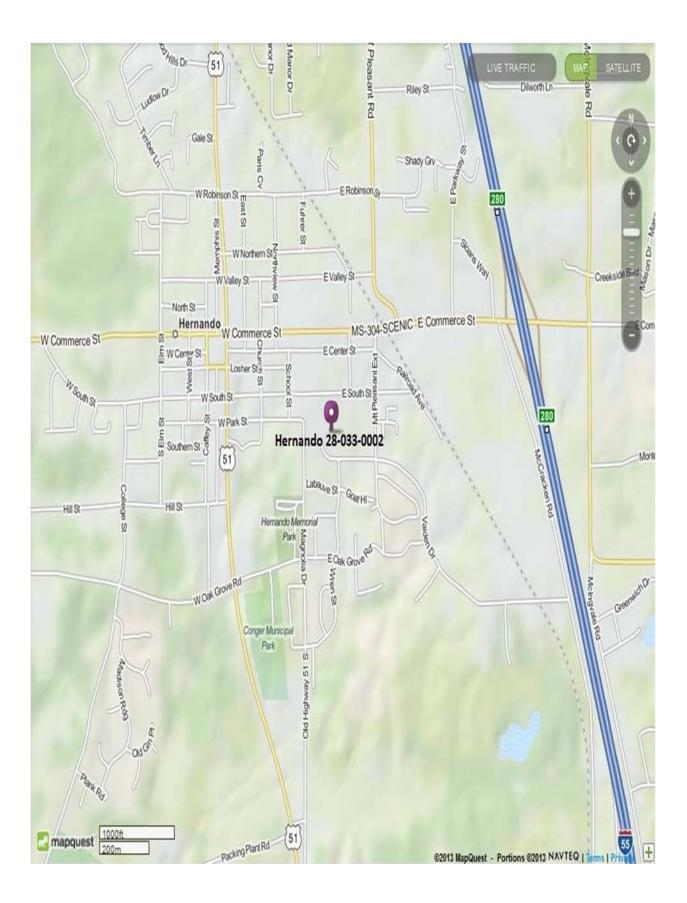
Hernando-East (2022)



Hernando-West (2022)



Hernando-28-033-0002 (2022)





TUPELO



Tupelo-North (2022)



Tupelo-South (2022)



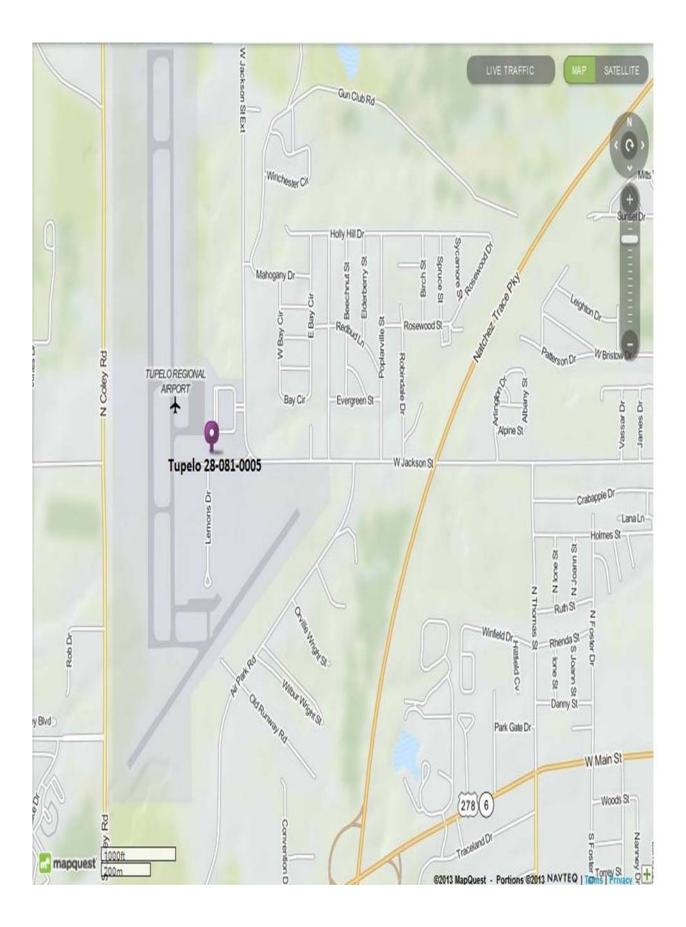
Tupelo-East (2022)



Tupelo-West (2022)



Tupelo 28-081-0005 (2022)





MERIDIAN



Meridian-North (2022)



Meridian-South (2022)



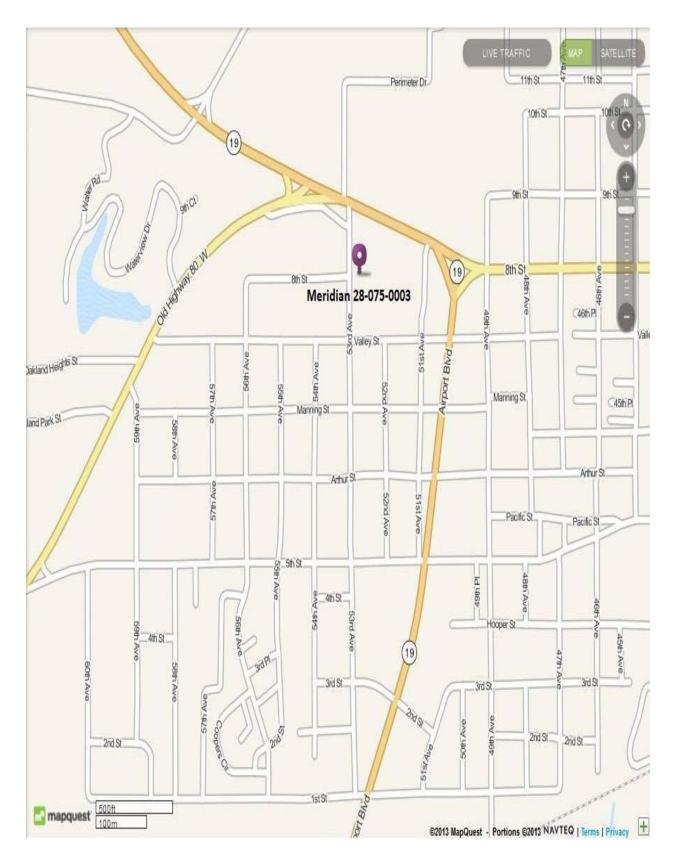
Meridian-East (2022)



Meridian-West (2022)



Meridian-28-075-0003 (2022)





NCORE



Ncore-North (2022)





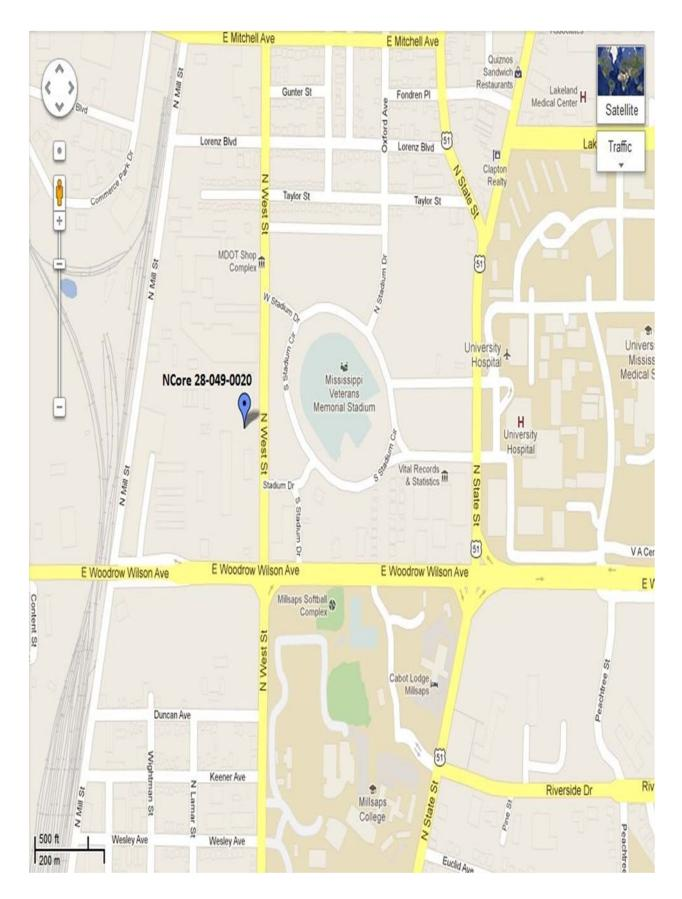
Ncore-East (2022)

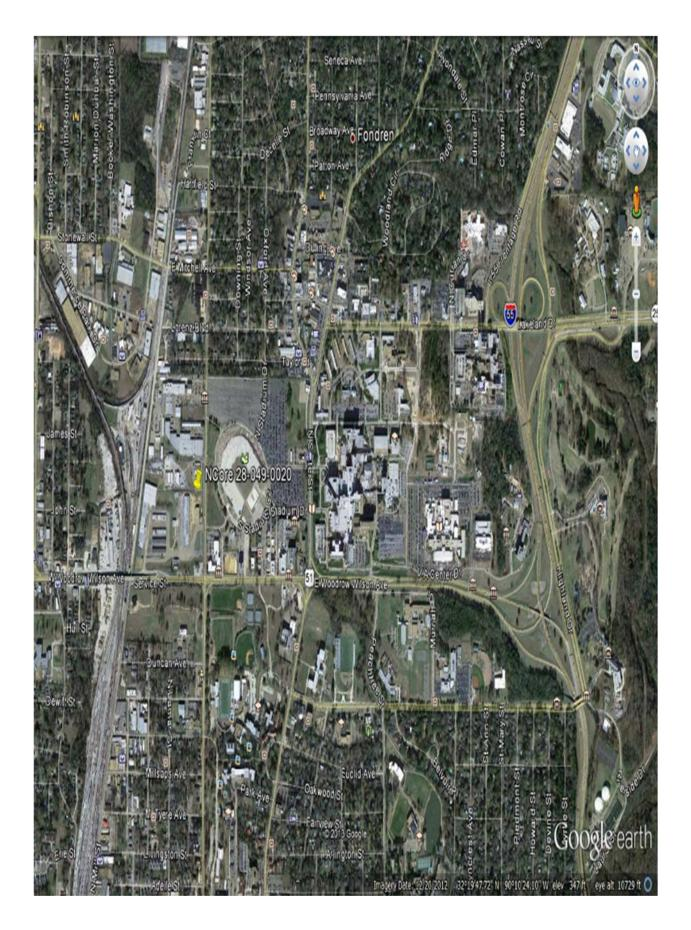


Ncore-West (2022)



Jackson Ncore-28-049-0020 (2022)





HINDS COMMUNITY COLLEGE (CC)



Hinds CC-North (2022)



Hinds CC-South (2022)

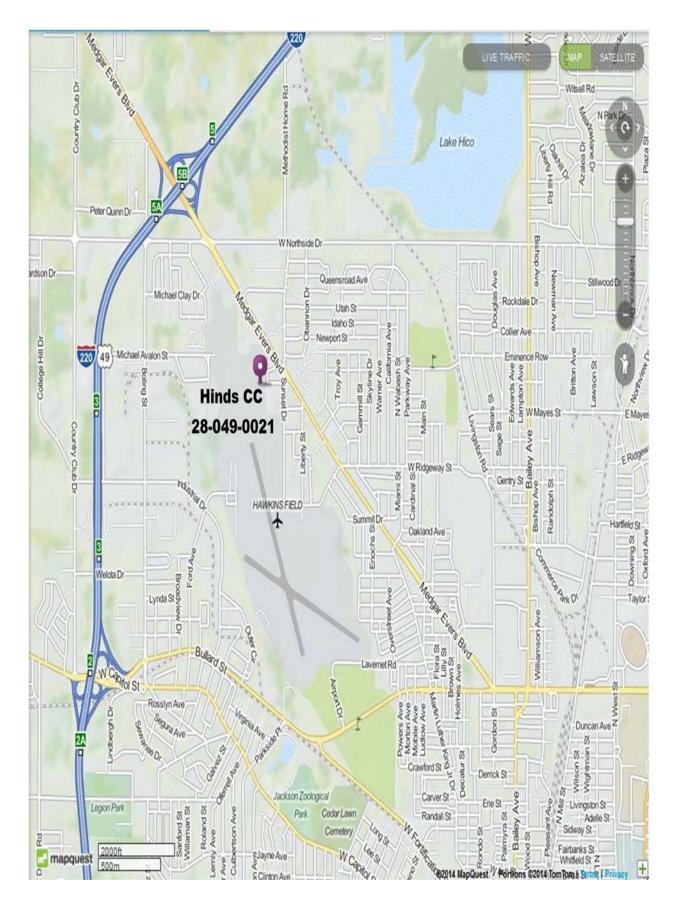


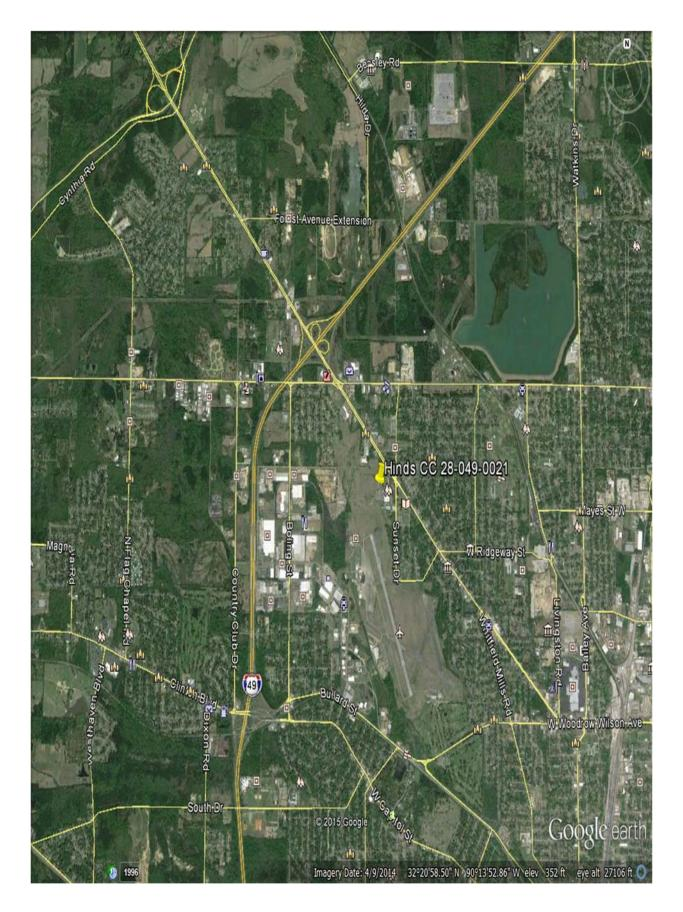
Hinds CC-East (2022)





Hinds CC-28-049-0021 (2022)





GULFPORT



Gulfport-North (2022)



Gulfport-South (2022)



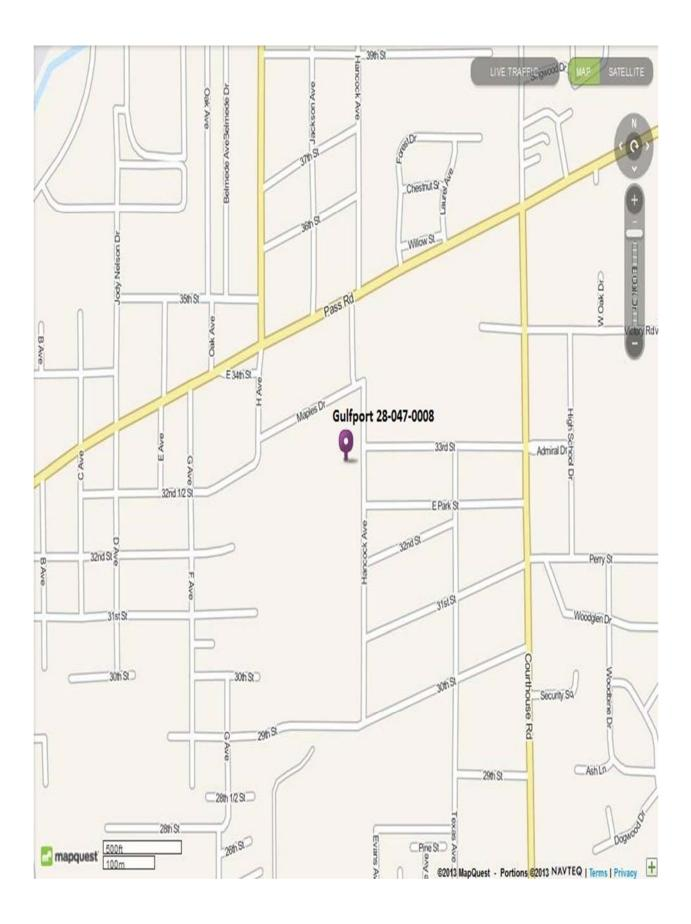
Gulfport-East (2022)

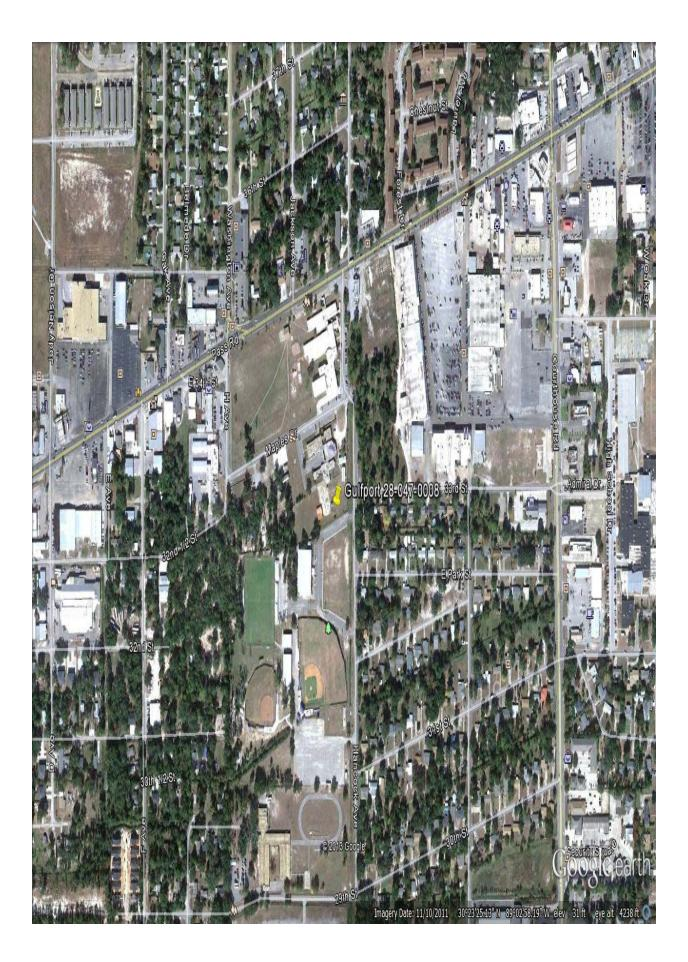


Gulfport-West (2022)



Gulfport-28-047-0008 (2022)





WAVELAND



Waveland-North (2022)



Waveland-South (2022)



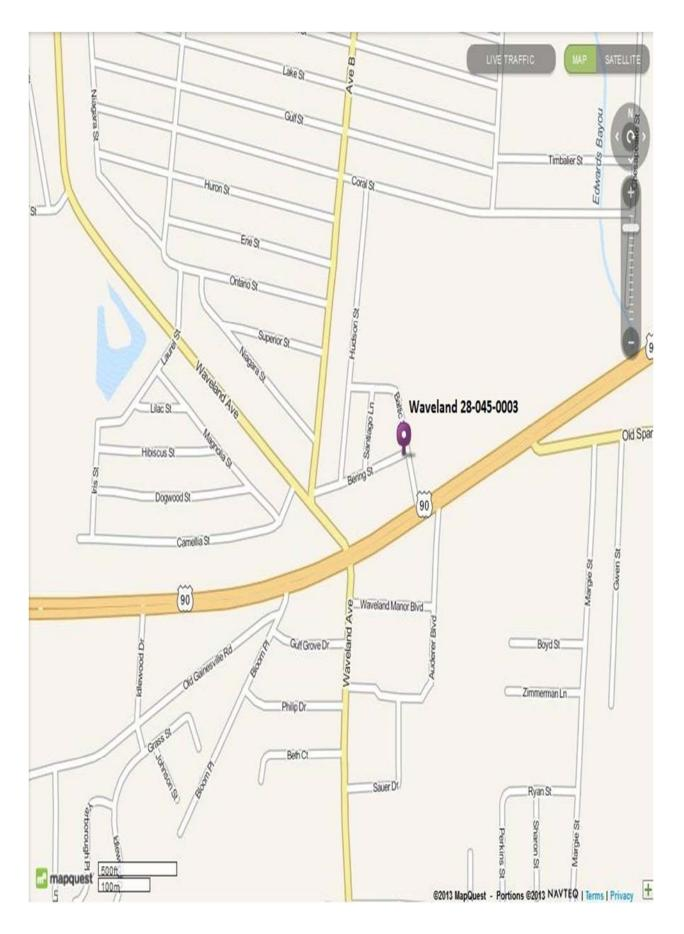
Waveland-East (2022)

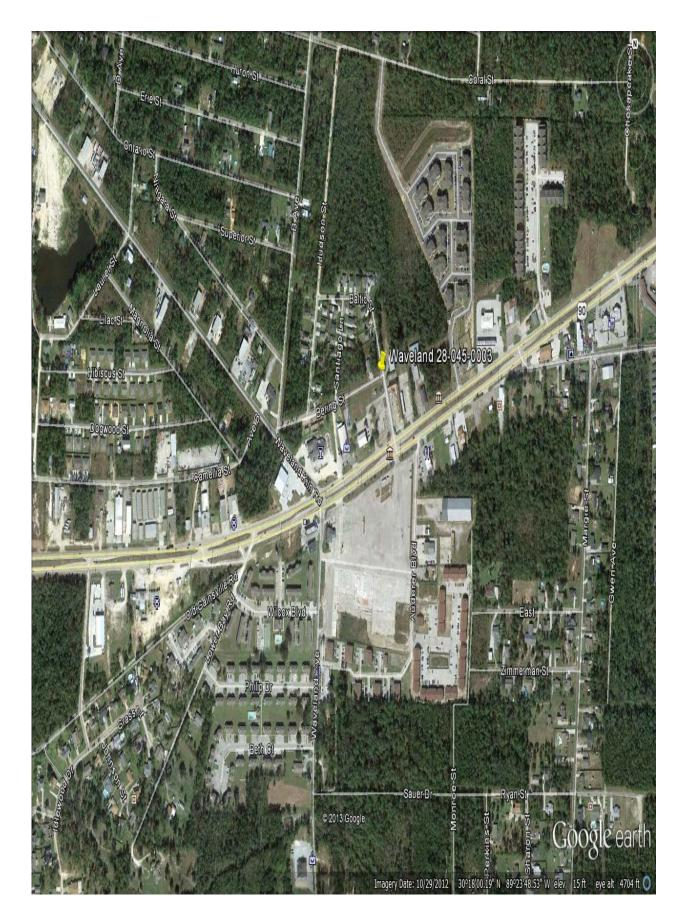


Waveland-West (2022)



Waveland-28-045-0003 (2022)






PASCAGOULA



Pascagoula-North (2022)



Pascagoula-South (2022)



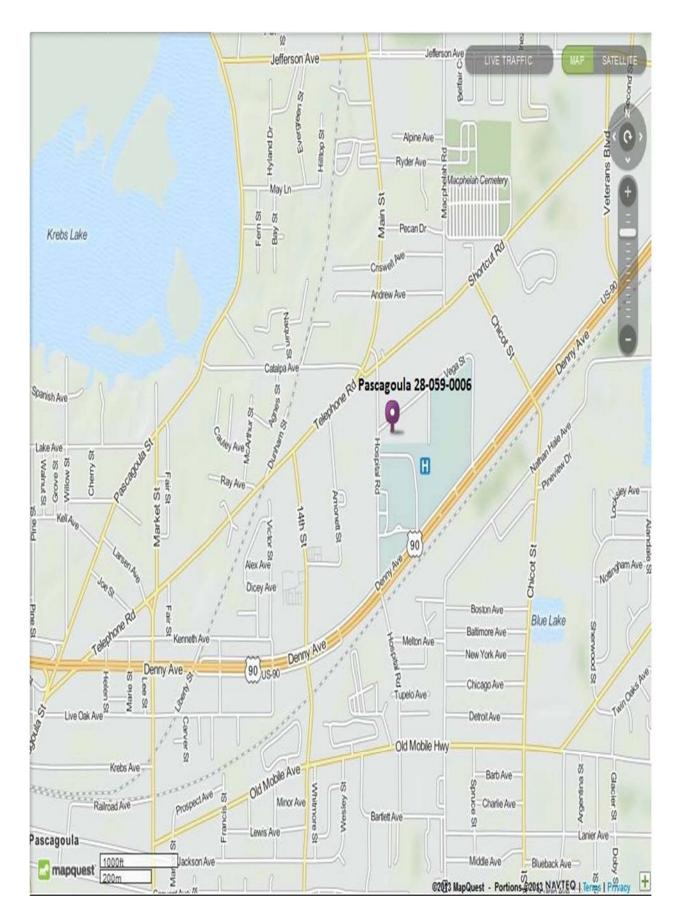
Pascagoula-East (2022)

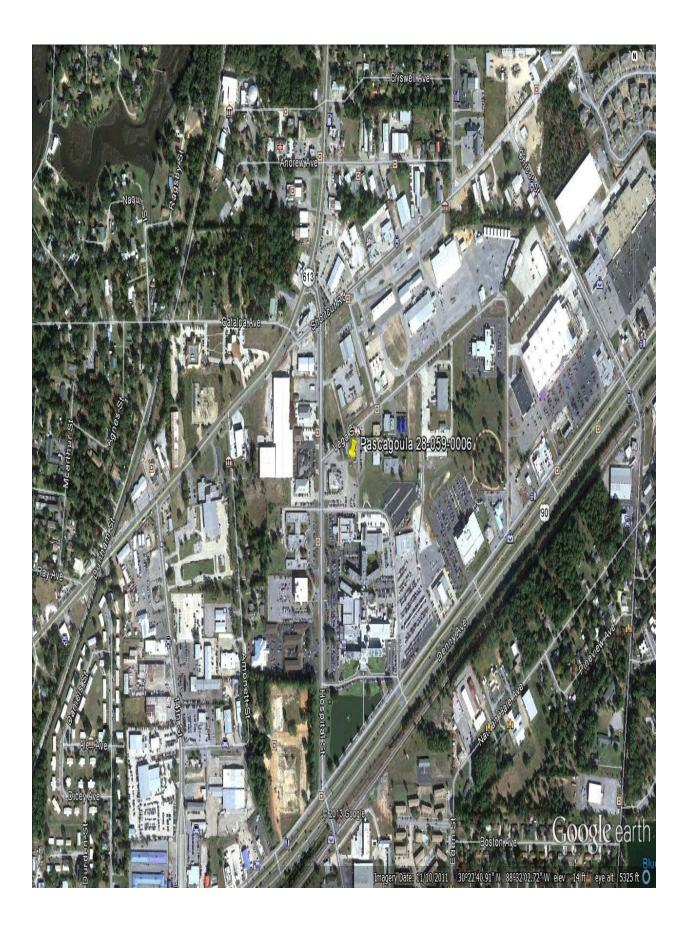


Pascagoula-West (2022)



Pascagoula-28-059-0006 (2022)





HATTIESBURG



Hattiesburg-North (2022)



Hattiesburg-South (2022)



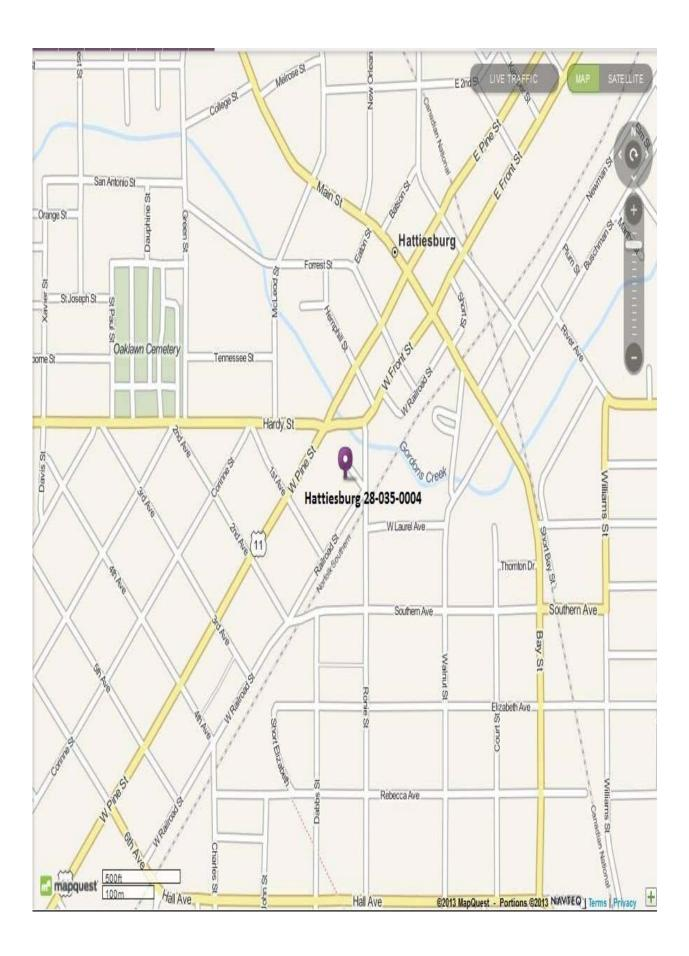
Hattiesburg-East (2022)

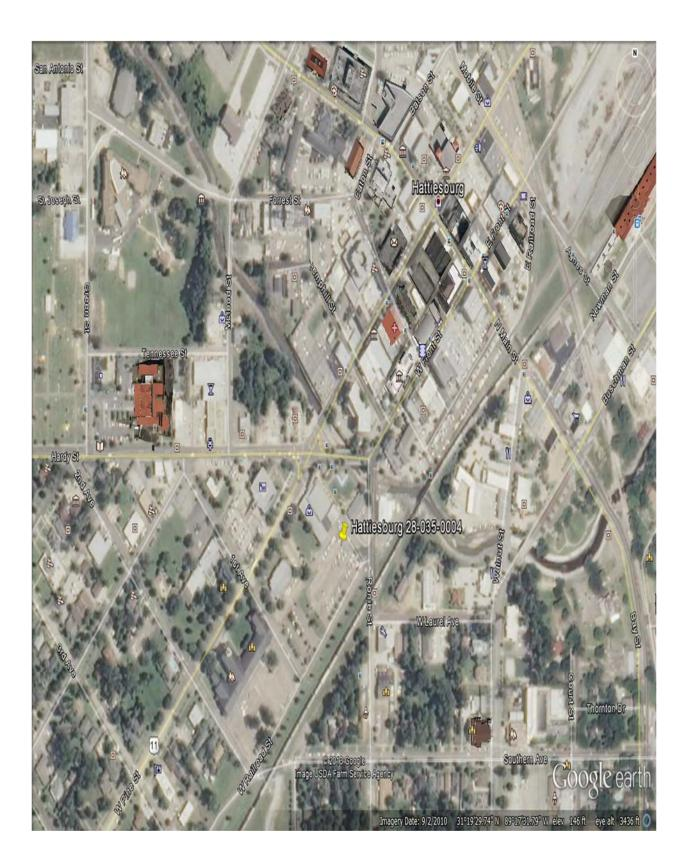


Hattiesburg-West (2022)



Hattiesburg-28-035-0004 (2022)





10.0 US Census Information

Geographic Area	April 1, 2020 Estimates Base	Population Estimate (as of July 1)			
Geographic Area	April 1, 2020 Estimates Dase	2020	2021		
Jnited States	331,449,281	331,501,080	331,893,745		
Gulfport-Biloxi, MS Metro Area	416,259	416,312	418,082		
Hattiesburg, MS Metro Area	172,231	172,287	173,078		
Jackson, MS Metro Area	591,978	590,626	587,202		
Memphis, TN-MS-AR Metro Area	1,337,779	1,337,311	1,336,103		

Note: The estimates are developed from a base that incorporates the 2020 Census, Vintage 2020 estimates, and (for the U.S. only) 2020 Demographic Analysis estimates. For population estimates methodology statements, see http://www.census.gov/programs-surveys/popest/technical-documentation/methodology.html. The estimates feature geographic boundaries from the Vintage 2020 estimates series; the geographic boundaries for these 2021 population estimates are as of January 1, 2020. The Office of Management and Budget's statistical area delineations for metropolitan, micropolitan, and combined statistical areas, as well as metropolitan divisions, are those issued by that agency in March 2020.

Suggested Citation:

Annual Estimates of the Resident Population for Metropolitan Statistical Areas in the United States and Puerto Rico: April 1, 2020 to July 1, 2021 (CBSA-MET-EST2021-POP)

Source: U.S. Census Bureau, Population Division

Release Date: March 2022

11.0 Regional Monitoring Agreement





SHELBY COUNTY

LEE HARRIS MAYOR

May 2nd, 2022

MICHELLE A. TAYLOR, MD, DRPH, MPA HEALTH DIRECTOR

BRUCE RANDOLPH, MD, MPH HEALTH OFFICER



Ms. Michelle Walker Owenby, Air Director Tennessee Department of Environment and Conservation Air Pollution Control Division William R. Snodgrass Tennessee Tower 312 Rosa L. Parks Ave., 15th Floor Nashville, TN 37243-1531

Ms. Melissa Fortenberry, Air Division Chief Mississippi Department of Environmental Quality Office of Pollution Control, Air Division P.O. Box 2261 Jackson, MS 39201

Mr. David Witherow, P.E., Associate Director Office of Air Quality Arkansas Department of Energy and Environment 5301 Northshore Dr. North Little Rock, AR 72118-5317

Dear All,

In accordance with the provisions of the Memorandum of Agreement (MOA) signed in May and June of 2008 between the Shelby County Health Department (SCHD), Mississippi Department of Environmental Quality (MDEQ) and the Arkansas Department of Environmental Quality (ADEQ), this letter serves as a notification that each respective agency in the MOA have been contacted by the SCHD and no changes have been made in the current monitoring network. With this MOA, all agencies are meeting EPA monitoring requirements.

If changes to the network will or will not be made in the future, please notify the respective agencies of your intent.

If you have any questions, please call me at (901) 222-9599.

Sincerely 1

Larry Smith, Technical Manager Pollution Control Section Shelby County Health Department

Mission

To promote, protect and improve the health and environment of all Shelby County residents. 1826 Sycamore View Memphis, TN 38134 \$901 222-9000 \$www.shelbytnhealth.com

MEMORANDUM OF AGREEMENT ON AIR QUALITY MONITORING FOR CRITERIA POLLUTANTS FOR THE MEMPHIS, TN- MS- AR METROPOLITAN STATISTICAL AREA (MSA)

Participating Agencies:

Shelby County Health Department (SCHD) Air Pollution Control Program

Mississippi Department of Environmental Quality (MDEQ) Office of Pollution Control, Air Division

Arkansas Department of Energy and Environment Division of Environmental Quality (ADEQ)

PURPOSE / OBJECTIVE / GOALS

The purpose of this Memorandum of Agreement (MOA) is to inform the entities of the Memphis, Tennessee-Mississippi-Arkansas Metropolitan Statistical Area of monitoring network changes. The MOA between SCHD, MDEQ, and ADEQ is to collectively meet United States Environmental Protection Agency (EPA) minimum monitoring requirements for particles of an aerodynamic diameter of 10 micrometers and less (PM_{2.5}), and ozone; as well as other criteria pollutants air quality monitoring deemed necessary to meet the needs of the MSA as determined reasonable by all parties. This MOA will formalize and reaffirm the collective agreement in order to provide adequate criteria pollutant monitoring for the Memphis, TN-MS-AR MSA as required by 40 CFR 58 Appendix D, Section 2, (e).

PM_{2.5} MSA monitoring network include:

<u>County</u>	Federal Referenced <u>Method</u> <u>PM_{2.5}</u>	Federal Equivalent <u>Method</u> <u>PM_{2.5}</u>	Continuous PM _{2.5}	Speciation PM _{2.5}	Collocated PM _{2.5}
Shelby County, TN SCHD	2 (includes FRMs at Alabama and Near Road sites)	1		2	1
Crittenden County, AR ADEQ	1		1		
DeSoto County, MS MDEQ		1			

Criteria Air Pollutant MSA monitoring network include:

County	<u>PM₁₀</u>	PM_10-2.5	<u>O</u> ₃	NO _x /NOy/NO/NO ₂	<u>co</u>	<u>SO2</u>
Shelby County, TN SCHD	2 (TEOM at Alabama Ave. and T640x at NCore)	1	3	3 (includes 1 NO _x /NO ₂ at the Near Road Station, 1 NO/NO _y at NCore/PAMS, 1 true NO ₂ at NCore/PAMS)	2 (includes 1 trace at NCore and 1 at the Near Road Station)	1 (trace at NCore)
Crittenden County, AR ADEQ			1	1		
DeSoto County, MS MDEQ			1			

RESPONSIBILITIES / ACTIONS

Each of the parties to this Agreement is responsible for ensuring that its obligations under the MOA are met. As conditions warrant, the affected agencies may conduct telephone conference calls, meetings, or other communications to discuss monitoring activities for the MSA. Each affected agency shall inform the other affected agencies via telephone or email of any monitoring changes occurring within its jurisdiction of the MSA at its earliest convenience, after learning of the need for the change or making the changes. Such unforeseen changes may include evictions from monitoring sites, destruction of monitoring sites due to natural disasters, or any occurrences that result in an extended (greater than one quarter) or permanent change in the monitoring network.

LIMITATIONS

- All commitments made in this MOA are subject to the availability of appropriated funds and each agency's budget priorities. Nothing in this MOA obligates SCHD, MDEQ, or ADEQ to expend appropriations or to enter into any contract, assistance agreement, interagency agreement or other financial obligation.
- This MOA is neither a fiscal nor a funds obligation document. Any endeavor involving reimbursement or contribution of funds between parties to this agreement will be handled in accordance with applicable laws, regulations, and procedures, and will be subject to separate agreements that will be affected in writing by representatives of the parties.
- This MOA does not create any right or benefit enforceable by law or equity against SCHD, MDEQ, or ADEQ, their officers or employees, or any other person. This MOA does not apply to any entity outside SCHD, MDEQ, or ADEQ.
- No proprietary information or intellectual property is anticipated to arise out of this MOA.

TERMINATION

This Memorandum of Agreement may be revised upon the mutual consent of SCHD, MDEQ and ADEQ. Each party reserves the right to terminate this MOA. A thirty (30) day written notice must be given prior to the date of termination.

Inventory Number	Item	Manufacturer	Туре	Serial Number	Condition	Purchase Date
			OZONE			
89589	OZONE ANALYZER	API	400E	159	Poor/Parts	6/1/2003
90741	OZONE ANALYZER	API	400E	1099	Fair	9/1/2006
90743	OZONE ANALYZER	API	400E	1101	Poor/Parts	9/1/2006
91211	OZONE ANALYZER	API	400E	1563	Fair	12/31/2007
91212	OZONE ANALYZER	API	400E	1098	Fair	9/1/2006
92174	OZONE ANALYZER	API	T400	131	Good	6/14/2011
92175	OZONE ANALYZER	API	T400	132	Good	6/14/2011
93180	OZONE ANALYZER	API	T400	1858	Good	6/17/2015
93181	OZONE ANALYZER	API	T400	1857	Good	6/17/2015
93182	OZONE ANALYZER	API	T400	1856	Good	6/17/2015
93493	OZONE ANALYZER	API	T400	3304	Good	6/16/2017
93494	OZONE ANALYZER	API	T400	3305	Good	6/16/2017
93495	OZONE ANALYZER	API	T400	3306	Good	6/16/2017
93846	OZONE ANALYZER	API	T400	4206	Good	8/20/2018
93847	OZONE ANALYZER	API	T400	4207	Good	8/20/2018
94581	OZONE ANALYZER	API	T400	6771	Good	3/16/2022
94580	OZONE ANALYZER	API	T400	6772	Good	3/16/2022
			SO2			
90923	SO2 ANALYZER	API	100E	68	Poor/Parts	6/1/2007
92019	SO2 ANALYZER	API	100EU	128	Fair	6/15/2010
93620	SO2 ANALYZER	API	T100U	279	Good	7/12/2017
93621	SO2 ANALYZER	API	T100U	280	Good	7/12/2017

			NOy/NO2/NOx/NO			
92990	NOx ANALYZER	API	T200	1655	Fair	10/31/2014
93194	NOy ANALYZER	API	T200U	235	Fair	10/21/2015
			со			
93615	CO ANALYZER	API	T300U	379	Good	6/22/2017
			PARTICULATE SAMPLERS			
91054	SEQUENTIAL AIR SAMPLER	Thermo	2025	2025B220020708	Fair	9/14/2007
91055	SEQUENTIAL AIR SAMPLER	Thermo	2025	2025B220030708	Fair	9/14/2007
91056	SEQUENTIAL AIR SAMPLER	Thermo	2025	2025B220040708	Fair	9/14/2007
91057	SEQUENTIAL AIR SAMPLER	Thermo	2025	2025B220050708	Fair	9/14/2007
91142	SEQUENTIAL AIR SAMPLER	Thermo	2025	2025B22026	Fair	11/14/2007
91143	SEQUENTIAL AIR SAMPLER	Thermo	2025	2025B2202679	Fair	11/14/2007
91144	SEQUENTIAL AIR SAMPLER	Thermo	2025	2025B220270709	Fair	11/14/2007
91794	SEQUENTIAL AIR SAMPLER	Thermo	2025	2025B225390905	Good	6/12/2009
92143	SEQUENTIAL AIR SAMPLER	Thermo	2025	2025B227831104	Good	4/15/2011
92144	SEQUENTIAL AIR SAMPLER	R&P	2025	2025B227481104	Good	4/15/2011
93390	CONTINUOUS PARTICULATE SAMPLER	API	T640	105	Good	1/20/2017
93391	CONTINUOUS PARTICULATE SAMPLER	API	T640	111	Good	1/20/2017
93392	CONTINUOUS PARTICULATE SAMPLER	API	T640	107	Good	1/20/2017
93393	CONTINUOUS PARTICULATE SAMPLER	API	T640	108	Good	1/20/2017
93394	CONTINUOUS PARTICULATE SAMPLER	API	T640	110	Good	1/20/2017
93395	CONTINUOUS PARTICULATE SAMPLER	API	T640	109	Good	1/20/2017

93396	CONTINUOUS PARTICULATE SAMPLER	API	T640	106	Good	1/20/2017
93397	CONTINUOUS PARTICULATE SAMPLER	API	T640	104	Good	1/20/2017
93808	CONTINUOUS PARTICULATE SAMPLER	API	T640	60-S	Good	Jun-18
93676	CONTINUOUS PARTICULATE SAMPLER	API	T640X	286	Good	12/11/2017
-	CONTINUOUS PARTICULATE SAMPLER	API	T640X	-	Good	2020
			FLOW DEVICES			
91790	FLOW METER	BGI	Deltacal	781	Good	6/12/2009
92220	FLOW METER	BGI	Deltacal	1052	Good	9/15/2011
93370	FLOW METER	BIOS	220-Н	151292	Good	9/27/2016
93371	FLOW METER	BIOS	220-L	146603	Good	9/27/2010
93652	FLOW METER	BGI	Tetracal	156675	Good	10/24/201
93674	FLOW METER	BGI	Deltacal	158052	Good	1/9/2018
N/A	FLOW METER	BGI	Tetracal	600	Good	10/31/200
N/A	FLOW METER	BGI	Tetracal	603	Good	10/31/200
94036	FLOW METER	Alicat	Whisper	208693	Good	1-22-202
94037	FLOW METER	Alicat	Whisper	208694	Good	1-22-202
			DATA LOGGERS			
91050	DATA LOGGER	ESC	8832	A2059	Fair	9/14/200′
91051	DATA LOGGER	ESC	8832	A2058	Fair	9/14/200
91134	DATA LOGGER	ESC	8832	A2020	Fair	11/14/200
91135	DATA LOGGER	ESC	8832	A2021	Fair	11/14/200
91136	DATA LOGGER	ESC	8832	A2040	Fair	11/14/200
91137	DATA LOGGER	ESC	8832	A2041	Fair	11/14/200
91788	DATA LOGGER	ESC	8832	A3222K	Good	6/12/2009
91789	DATA LOGGER	ESC	8832	A3223K	Good	6/12/2009

92942	DATA LOGGER	ESC	8832	A4838K	Good	7/1/2014
92943	DATA LOGGER	ESC	8832	A4837K	Good	7/1/2014
92944	DATA LOGGER	ESC	8832	A4836K	Good	7/1/2014
92945	DATA LOGGER	ESC	8832	A4839K	Good	7/1/2014
92949	DATA LOGGER	ESC	8832	4838	Good	-
94072	DATA LOGGER	Agilaire	8872	0923	Good	7-24-201
94077	DATA LOGGER	Agilaire	8872	0924	Good	7-24-201
94078	DATA LOGGER	Agilaire	8872	0925	Good	7-24-20
94234	DATA LOGGER	Agilaire	8872	1011	Good	4/30/202
94233	DATA LOGGER	Agilaire	8872	1110	Good	4/30/202
94235	DATA LOGGER	Agilaire	8872	1009	Good	4/30/202
			CALIBRATORS			
92084	CALIBRATOR	API	T700U	55	Good	10/31/20
92849	CALIBRATOR	API	T700U	167	Fair	3/1/201
92850	CALIBRATOR	API	T700	814	Fair	3/1/201
93385	CALIBRATOR	API	T703U	122	Good	12/27/20
93386	CALIBRATOR	API	T703U	123	Good	12/27/20
93387	CALIBRATOR	API	T703U	3010	Good	12/30/20
93490	CALIBRATOR	API	T703U	180	Good	6/17/201
93491	CALIBRATOR	API	T703U	181	Good	6/17/201
93492	CALIBRATOR	API	T703U	182	Good	6/17/201
93656	CALIBRATOR	API	T703U	190	Good	11/17/20
93675	CALIBRATOR	API	T703U	194	Good	12/5/201
93677	CALIBRATOR	API	T700	3732	Good	1/8/201
93852	CALIBRATOR	API	T703U	230	Good	8/8/2018

93853	CALIBRATOR	API	T703U	231	Good	Aug-18
94470	CALIBRATOR	API	T703U	359	Good	7/12/202
94471	CALIBRATOR	API	T703U	360	Good	7/12/202
94474	CALIBRATOR	API	T700U	694	Good	7/12/202
			ZERO AIR UNITS			
83371	ZERO AIR UNIT	Sabio	2020	5930537	Poor/Parts	5/1/1993
89694	ZERO AIR UNIT	Sabio	2020	2440703	Fair	8/1/2003
91623	ZERO AIR UNIT	API	701-Н	2839	Good	12/12/200
92435	ZERO AIR UNIT	Sabio	2020	-	Fair	8/17/201
92436	ZERO AIR UNIT	Sabio	2020	-	Fair	8/17/201
92437	ZERO AIR UNIT	Sabio	2020	-	Fair	8/17/2012
92486	ZERO AIR UNIT	Sabio	2020	-	Fair	8/17/201
92487	ZERO AIR UNIT	Sabio	2020	-	Fair	8/17/2012
93388	ZERO AIR UNIT	API	701H	1653	Good	1/20/201
93389	ZERO AIR UNIT	API	701H	1654	Good	1/20/201
93496	ZERO AIR UNIT	API	701H	1684	Good	6/16/201
93848	ZERO AIR UNIT	API	701H	1744	Good	8/1/2018
93849	ZERO AIR UNIT	API	701H	1745	Good	8/1/2018
93916	ZERO AIR UNIT	API	701	1611	Good	2/1/2019
93917	ZERO AIR UNIT	API	701	1610	Good	2/1/2019
93915	ZERO AIR UNIT	API	701	1609	Good	2/1/2019
			Meteorology Equipment			

Inventory Number	Item	Manufacturer	Туре	Serial Number	Condition	Purchase Date
MISCELLANEOUS						
89684	WEATHER STATION	-	-	C1735	Fair	5/1/2003
91632	WEATHER STATION	Auto Met	-	H10447	Fair	1/15/2009
91633	WEATHER STATION	Metone	-	H10709	Fair	1/15/2009
91634	WEATHER STATION	Metone	466A	H10448	Fair	1/15/2009

APPENDIX A:

			2	JUZZ SILI		u nesiuein				
AQS #	Site Name:	Parameter	Probe Tubing and Fittings	Probe Rain Shield Material	Height of Probe from ground to Inlet (meters)	Residence Time Seconds	Nearest Road/ Meters	Obstructions < 10 Meters	Tree Drip Line < 10 Meters	270 Degrees Unrestricted Airflow (yes/no)
28-011-0002	Cleveland	Ozone	Teflon	Stainless	4.5 m	4.42 s	Shumate Circle / 63.2 m	No	No	Yes
28-011-0002	Cleveland	PM	N/A	N/A	4.2 m	N/A	Shumate Circle / 62.2 m	No	No	Yes
28-033-0002	Hernando	Ozone	Teflon	Stainless	4.5 m	4.80 s	Vaiden Dr / 72.5 m	No	No	Yes
28-033-0002	Hernando	PM	N/A	N/A	4.2 m	N/A	Vaiden Dr / 71.5 m	No	No	Yes
28-045-0003	Waveland	Ozone	Teflon	Stainless	5.18 m	4.18 s	Bering St / 16.92 m	No	No	Yes
28-045-0003	Waveland	PM	N/A	N/A	4.83 m	N/A	Bering St / 14.5 m	No	No	Yes
28-047-0008	Gulfport YC	Ozone	Teflon	Stainless	4.57 m	4.12 s	Hancock AVE / 29.72 m	No	No	Yes
28-047-0008	Gulfport YC	PM	N/A	N/A	3.96 m	N/A	Hancock AVE / 29.72 m	No	No	Yes
28-049-0021	Hinds CC	Ozone	Teflon	Stainless	4.5 m	4.97 s	Medgar Evers Dr / > 300 m	No	No	Yes
28-049-0021	Hinds CC	PM	N/A	N/A	4.0 m	N/A	Medgar Evers Dr / > 300 m	No	No	Yes
28-075-0003	Meridian	Ozone	Teflon	Stainless	4.5 m	3.91 s	53rd Ave / 22 m	No	No	Yes
28-035-0004	Hattiesburg	PM	N/A	N/A	3.5 m	N/A	Ronie St. / 13.72 m	No	No	Yes
28-081-0005	Tupelo	Ozone	Teflon	Stainless	4.35 m	4.33 s	W. Jackson St / 4.63 m	No	No	Yes
28-049-0020	NCore	Ozone	Teflon	Stainless	4.5 m	4.87 s	N. West St./ 42 m	No	No	Yes
28-049-0020	NCore	SO2	Teflon	Stainless	4.5 m	6.17 s	N. West St./ 42 m	No	No	Yes
28-049-0020	NCore	CO	Teflon	Stainless	4.5 m	2.46 s	N. West St./ 42 m	No	No	Yes
28-049-0020	NCore	PM	N/A	N/A	4.0 m	N/A	N. West St./ 42 m	No	No	Yes
28-059-0006	Pascagoula	Ozone	Teflon	Stainless	4.57 m	4.08 s	LT Eugene J Majure Dr./ 12.95 m	No	No	Yes
28-059-0006	Pascagoula	SO2	Teflon	Stainless	4.57 m	5.48 s	LT Eugene J Majure Dr./ 12.95 m	No	No	Yes
28-059-0006	Pascagoula	NOx	Teflon	Stainless	4.57 m	7.52 s	LT Eugene J Majure Dr./ 12.95 m	No	No	Yes
28-059-0006	Pascagoula	PM	N/A	N/A	4.42 m	N/A	LT Eugene J Majure Dr./ 12.95 m	No	No	Yes

2022 Siting Criteria and Residence Time Summary