enSearch » Agency Interest Do

Page 1 of 2 \*

Master AI ID: 1				ILSO	058
Agency Interes	t <b>Type:</b> Mining and Solid	d Waste Manage		Start Date: 5	/23/2003
SIC 1:		- Waste Manageme	nt Branch	End Date:	
County: Harrison					
AI Basin:					
			F	File Copy	
Alternate/Histori	CAI Identifican				
Alt/Hist ID	Alternate/Historic N				
18002	W. C. Fore Trucking	Name	User Group	Start	E. J
	W. C. Fore Trucking, I	nc., Harreld Pit	Official Site Name	5/23/2003	End
Regulatory Progra				, ==, 2005	
Program	ins				
AI Location and Ma Physical Address (F 33rd Street and 34th Gulfport, MS 39505	rimary)	Sub-Pro Mailing A PO Box 30	ddress		
33rd Street and 34th Gulfport, MS 39505	<b>rimary)</b> Avenue	Mailing A	ddress		
33rd Street and 34th Gulfport, MS 39505	rimary) Avenue	<b>Mailing A</b> PO Box 30 Gulfport, N	ddress		
33rd Street and 34th Gulfport, MS 39505	<b>rimary)</b> Avenue	<b>Mailing A</b> PO Box 30 Gulfport, N	ddress		
33rd Street and 34th Gulfport, MS 39505 Location Information	rimary) Avenue	<b>Mailing A</b> PO Box 30 Gulfport, N	ddress		
33rd Street and 34th Gulfport, MS 39505 Location Information Section - Township -	rimary) Avenue	<b>Mailing A</b> PO Box 30 Gulfport, N	ddress		
Section - Township - Telecommunications	rimary) Avenue	<b>Mailing A</b> PO Box 30 Gulfport, N	<b>ddress</b> 58 1S 39505		
Section - Township - Telecommunications	rimary) Avenue	<b>Mailing A</b> PO Box 30 Gulfport, N	<b>Address</b> 158 15 39505 <b>Phone</b>		
33rd Street and 34th Gulfport, MS 39505 Location Information Section - Township - Telecommunications ype	<b>rimary)</b> Avenue <b>Range:</b> 033 - 075 - 11	Mailing A PO Box 30 Gulfport, N W Address or	<b>Address</b> 158 15 39505 <b>Phone</b>		
Section - Township - Telecommunications Type /ork phone number	rimary) Avenue Range: 033 - 07S - 11	Mailing A PO Box 30 Gulfport, N W Address or (228) 863-1:	<b>Address</b> 158 15 39505 <b>Phone</b>		
Section - Township - Telecommunications ype /ork phone number aff to AI Assignment reson Name	Avenue Range: 033 - 075 - 11 s Assig	Mailing A PO Box 30 Gulfport, N W Address or (228) 863-1:	Address 158 15 39505 Phone 314		
33rd Street and 34th Gulfport, MS 39505 Location Informatio	Avenue Avenue Range: 033 - 07S - 11 s Assig Permi	Mailing A PO Box 30 Gulfport, N W Address or (228) 863-1:	<b>Address</b> 58 4S 39505 <b>Phone</b> 314		

		Start	End
Organization	Relationship		
Related Organizations			
		7/16/200	3
	Is Water Permit Contact For		
Fore, W.	Is Application Signatory for	5/23/200	
Fore, W.	Is General Permit Contact For	5/23/200	
Fore, W.	Relationship	Start	End
Person			
Related People	$\checkmark$		
			Page 2 o

MDEQ OPC

	$\bigcirc$	f2
Revised 12/2000		For EPD use only
	MULTIMEDIA	303 d List
		Not Listed +RC
1. <u>Discharge Point Location</u>	ON / INVESTIGATION FORM	Monitored Evaluated
County <u>Harrison</u>		ALC
	South Regional Office	× ×
Section <u>33</u> Township <u>7S</u> Range GPS Location Latitude:	11W River De l	20 (***)
GPS Location Latitude:	Coastal S	Streams
Longitude:	DegreesMinutes	Seconda
Elevation: Method of Collection	feet	Seconds
	feet n G3 – Differential G5 – Autonomia	
Description of Point: Quad Map Title <b>Gulfport North</b>		
Travel directions from the poor to	BASIN Coastal Stream	ns
Travel directions from the nearest town:	North Gulfport	
and information		
Name of Facility, Developer or Owner	W.C. Foro	
Name of Development W. C. Fore		
3. <u>Type of Facility</u>	Trucking, Inc.	
Air N/A		
Animal Waste Facility Title V	Minor Synthesis and	
Is the proposed	Minor Synthetic Minor Chickens Others(specify) construction already installed	
	The second secon	
NPDES Municipal	when did the operation begin? es or buildings are on site and whe ?	n were
Industrial		
Commercial		
Stormwater – General Baseline X	mini	
·	ector Raun Wetzel	
Requested by Michaelta Mi		
4. <u>Mailing Addresses</u> Signa	ture	

De	<u>veloper/Owner</u>	0	
Name	W. C. Fore		Engineer
Address	P. O. Box 3058		
City/St/Zip	Biloxi, MS 39505		
Phone Cell Fax	(228) 863-1314 (228) 806-1025	·	)
гах	(228) 864-0013		
a. b. c. d.	2. Lay of the land in and an —— Flat —— Sloping one direct —— Steeply —— Gently	g what method? Higher than surroundi Lower than surroundings Same as surroundings ound site is: ion slope is down to .)	ngs ngs
	Concrete		
6. <u>Water Rec</u>	eiving Stream Information:		
Name of Streams 2	in the discharge flow route	urkey Creek or Bricky	ard Bayou

,				
				Yes [] No [ <b>X</b> ] Inches, etc.) <u>specify in</u>
Water in strea	eiving stream: de m ft. wie	pth of banks dth of stream	ft. width of ba	nks ft. depth of
lf Yes is If Yes is Describe the r <u>flowing strea</u>	iving stream appo s it intermittent or eceiving stream. <u>n</u>	ear on quadran continuous flov (Dry ditch, Beav	gle map Yes [ <b>X</b> ] ving stream? ver Dams, Ponds	No [] <u>Continuous</u> , flowing stream, etc.)
excessive alga	am, describe the blooms, or other	water conditior nuisance condi	is. (water color-cl	arity, dead fish.
If not, what is th	e distance to the	the property of	the applicant?	Yes [] No [ <b>X</b> ]
*0.			dioahan	
If yes, describe:	Both flow	through section	lated areas?	Yes [ <b>X</b> ] No []
	eral land use of th Site Field Monite	ne area and dov	vnstream of the c	lischarge.
Dissolved Oxygen ppm	Discharge Point	Upstream	Downstrea	m
pH units Temperature °F Conductivity ppm				
Indicate on quadrar				

dicate on quadrangle map location where samples were taken.

### 8. <u>Site Information</u>

7

Has the sewer authority been contacted for a possible connection? Yes [] No [X]Are any water wells located near the development? If Yes, How Far? What is the distance from the facility (Air or Water) discharge to the nearest property line?\_\_\_\_ What is the distance from the (Air or Water) facility to all occupied dwelling within the buffer zone?\_\_\_\_\_ Will this facility discharge be tidally influenced? Are any of the named streams classified as recreational streams ? Yes [] No [X]Proposed Method of WW Treatment \_\_\_\_\_ Design Flow\_\_\_\_ Yes [] No [X] Certified Operator for WW Treatment System 9. Are there any factors not listed earlier which should be considered prior to issuing a permit for this facility(example: other pollution sources)? Additional Remarks or Comments: <u>On June 18, 2003 I investigated the mining</u> Auditional Remains of Comments. <u>On Sume 10, 2003 (investigated the mining</u> site and spoke with the owner, W. C. Fore. At the south edge of his property is Site and spoke with the owner, w. c. Fore. At the south edge of this property is a ridge along 33<sup>rd</sup> St. that forces water to the north into Turkey Creek and water a nume around so of that forces water to the north into runney creen and water to the south into Brickyard Bayou. Mr. Fore explained that he is willing to do to the south must blockyard bayou. Int. Fore explained that he is whill to do either plan (see quad map). Stormwater will flow approximately 2 miles from his offen before entering. The way Greek and 4 mile before entering Briefmard Beijer. Site before entering Turkey Creek and 1 mile before entering Brickyard Bayou. Both drainage plans run through residential areas. He plans on constructing a sediment pond 100 X 100 ft. and 10 ft. in depth. <u>W. C. Fore can be contacted at 228-863-1314 for further communication.</u> IMPORTANT INFORMATION TO INCLUDE FOR AIR RELATED FACILITIES: Show surroundings for at least one block on all sides for Urban and Suburban . Show surroundings out to at least a ½ mile radius for Rural Sites. 4

Identify any building, hill, and/or vegetation which is likely to be taller than the point(s) of emission and which intervene between the site and other identified surroundings. Buffer zone for air sources must be at least 150 feet from the nearest residential Asphalt plants utilizing best management technology must be at least 600 feet from the nearest residential, recreational or light commercial area. If the first three bullets are addressed the last two bullets will be answered. IMPORTANT INFORMATION TO INCLUDE FOR WATER RELATED FACILITIES: Include photographs of the receiving stream at the discharge point, Upstream, and Downstream and of any notable features of the development and receiving stream and any unusual features of the stream. Copy the quad map and highlight the discharge point, receiving streams, and any recreational areas. If necessary, provide a list of property owners that must provide an easement to the developer for the effluent pipeline to go underground on their property. Provide a list of other wastewater treatment facilities within one-mile radius of the Prepare a detailed scaled sketch of the effluent flow route and indicate all nearby houses, churches, buildings, water wells, and roads, within a radius on one mile. Note: A suitable discharge point is in definable state waters. There should be well-defined banks and a clearly defined naturally occurring streambed.

Roadside ditches and man made drainage paths are not typically suitable discharge points. Generally, discharges may not flow into private ponds or into a

Note: Buffer Zones for Commercial facilities are 150 from the edge of the water to the nearest adjoining property line. For underground package treatment units below 1500 gallons, rock reed systems and sand filters the buffer zone is 10 feet from the nearest adjoining property line.

# Animal Waste facilities:

.\*

Make special note of property lines closer than 300 feet and list names of owners of dwellings or public buildings closer than 1000 feet from the proposed facility.

This waste management facility will serve \_\_\_\_ New facility \_\_\_\_\_ an existing

facility in continuous operation or \_\_\_\_\_ an existing structure (barn) which has

Does this operation or process involve State Waters such as the removal of materials from sandbars, banks, or bottom of streams?

What is the total area of the property, which will be developed, not only with the current venture but also with on going developments on the current property.

Identify public facilities within 3-mile radius of the proposed facility.

A public facility can be defined as: State parks, hospitals, nursing homes, community centers, day care, or Public housing.

### **Special Note:**

. . . 5

The number of animals, number of homes, or number of individual units serviced in the development should be addressed in the plans and specs which are submitted to project engineer in the initial stage of the permitting process.

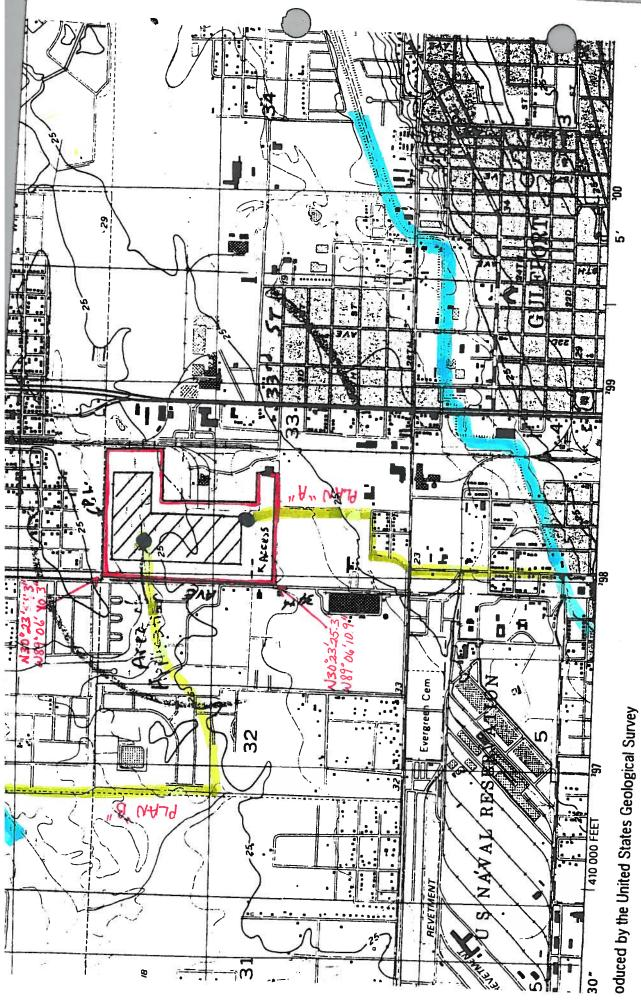
The official submitted copy of this report will keep blank spaces to a minimum. Field/Rough copies of this form will contain many extra spaces, which will allow for additional notes and filling in the form in longhand. Once this form has been approved by all of Field Services and ECED the blank form will be made available in an electronic format in MS Word for all interested parties. This form will make all previous versions of any previous Site Inspect Forms VOID, so please make every effort to discard all

# Procedures for completing this inspection:

The individual requesting the project (developer, owner, or contract engineer) should contact the Environmental Permitting Section and request permitting information and application.

The role of the Regional office in this process is the following:

Meet with the person knowledgeable about the property where the development or facility and treatment facility is to be constructed. The Regional Office Inspector physically visits the site and reviews structures present associated with the project. Evaluates the facility and the distances that apply to the buffer zones. They take photos of the area that may be of question; they measure the depth and width of the receiving stream and collect water samples from existing impacted streams. This is a visual inspection of the area to supply the dimension to this evaluation that cannot be collected any other way than to physically visit the site. Routinely there are no other visits to the site prior to construction.



ē

· \			
· · · · ·	$\bigcirc$	$\frown$	
		$\bigcirc$	
Revised 12/2000		-	For EPD use only
	٨		
		MULTIMEDIA	303 d List Not Listed
	SITE INSPECTIC	ON / INVESTIGATION FORM	Monitored
1. Discharge	Deluci	THE HEATION FORM	Evaluated
stonarge	Point Location		
County Harris	Son		
		South Regional Office	
Section 33 Tou	wnship 78 Barre	<u>11W</u> River Basin <u>Coastal s</u>	
CDO	Range	11W River Basin Coastal	24
	Latitude: N30	Des	btreams
*Southwest corner	Longitude: W89	Degrees <u>23</u> Minutes <u>25</u> .	3 Second
of property	Elevation:	Minutes 10	
	Method of Collection	reet G3 – Differential	Oeconas
	-	G5 Aut	
Quad Map Title	Description of Point:	G5 – Autonomous/SA Off	
	Guifport North	BASIN	
Travel directions from	m the	BASIN Coastal Stream	ns
	m the nearest town:	North Gulfport	
2. <u>Facility Inform</u>	mation	eanpoil	
			_
Name of Facility, Dev	eloper or Owner		
Nome	-per of Owner	W. C. Fore	
Name of Developmen	t W. C. Fora 7		
3. Type of Faile		rucking, Inc.	
3. <u>Type of Facilit</u>	Ϋ́		
Air <b>N/A</b>			
Animal Waste Facility	Title V	Mipor	
a radie radiity	Swine	Minor Synthetic Minor Chickens Others(specify)	
	is the proposed of	Uners(specify)	
	operating? If so	when did the operation begin?	
	How many house	s or buildings are on site and whe	
NPDES Municipal	they constructed?	s or buildings are on site and whe	en were
Industrial			
Commerci	al		
Stormwater – General B	aseline <b>x</b>		
		$\bigcirc$	
Date of the Inspection	6-18-03 Inspe	ctor D	
		ctor Raun Wetzel	
Requested byMichel	l <b>le Vinson</b> Signat	ture	
	3.121		

	723	
• .	1.	
	4. <u>Ma</u> De	<u>illing Addresses</u> veloper/Owner
	Name	W. C. Fore
	Address	P. O. Box 3058
		Biloxi, MS 39505
	Phone	(228) 000 404
	Cell	(228) 863-1314
		(228) 806-1025
	Fax	(228) 864-0013
	5. Air li	
		nformation: N/A
	а.	Site is: Urban
	b.	
		Distance and diffections to all here in the second se
		nursing homes, day care centers, roadways and functions, schools,
		site: site:
	С.	Distances were measured using what method?
	d.	Site Terrain:
		1. Site Elevation is: Higher than aurous it
		Lower than surroundings
		Flat
		Sloping one direction
		Steeply
		Gently
		Direction of slope is down to
		Rolling (small hills)
		Hilly (steen hills)
	3	B. Comments on terrain:
	е. 5	Site Access:
	1	<ul> <li>Describe intersection and route of existing and/or proposed access roads to site:</li> </ul>
	_	roads to site:
	2	Type (construction) of roads:
		Unpaved
		Gravel
		Native soil
		Paved
		Asphait
		Concrete
-		
2		2.7

### Water Receiving Stream Information: 6.

Do recreational activities occur in the vicinity of the discharge? (such as local swimming/fishing holes, sand beaches, boat launches, etc.) specify in

Describe receiving stream: depth of banks \_\_\_\_\_ ft. width of banks \_\_\_\_\_ ft. depth of water in stream \_\_\_\_\_\_ ft. width of stream \_\_\_\_\_ ft.

Does the receiving stream appear on quadrangle map Yes [X] No [] If Yes is it intermittent or continuous flowing stream? Describe the receiving stream. (Dry ditch, Beaver Dams, Ponds, flowing stream, etc.) \_ flowing stream

If a flowing stream, describe the water conditions. (water color-clarity, dead fish, excessive alga blooms, or other nuisance conditions) \_\_\_\_\_ brown tinted water

Is the discharge point located on the property of the applicant? Yes [] No [X]

If not, what is the distance to the first suitable discharge point? ----- ft.

\*Turkey Creek discharge pt. – approx. 2 miles List the names of the property owners the discharge crosses.

\*Brickyard Bayou discharge pt. – approx. 1 mile

Does the receiving stream flow through any populated areas? Yes [X] No []

If yes, describe: \_\_\_\_\_ Both flow through sections of residential areas.

Describe the general land use of the area and downstream of the discharge.

### 7. Water On Site Field Monitoring Data : N/A

Discut	D	ischarge Point	Upstream	Downstream
Dissolved				
Oxygen	ppm			
рН	units			
Temperatu				
Conductivit	y ppm			

Indicate on quadrangle map location where samples were taken.

### 8. <u>Site Information</u>

Where is the nearest sewer collection and treatment system and w this development ? 4-5 miles	hat is the distance to
Has the sewer authority been contacted for a possible connection?	
Are any water wells located near the development?	Yes [] No [X]
If Yes, How Far?	ft.
What is the distance from the facility (Air or Water) discharge to the line?	
What is the distance from the (Air or Water) facility to all occupied dy buffer zone?	welling within the
Will this facility discharge be tidally influenced?	Yes [] No [ <b>X</b> ]
Are any of the named streams classified as recreational streams?	/es [] No [ <b>X</b> ]
Proposed Method of WW Treatment Design Flow	
Certified Operator for WW Treatment System	
9. <u>Inspectors Report</u>	
Are there are factor to the second	

Are there any factors not listed earlier which should be considered prior to issuing a permit for this facility(example: other pollution sources)? \_\_\_\_\_N/A

Additional Remarks or Comments: <u>On June 18, 2003 I investigated the mining</u> site and spoke with the owner, W. C. Fore. At the south edge of his property is a ridge along 33<sup>rd</sup> St. that forces water to the north into Turkey Creek and water to the south into Brickyard Bayou. Mr. Fore explained that he is willing to do either plan (see quad map). Stormwater will flow approximately 2 miles from his site before entering Turkey Creek and 1 mile before entering Brickyard Bayou. Both drainage plans run through residential areas. He plans on constructing a sediment pond 100 X 100 ft. and 10 ft. in depth.

W. C. Fore can be contacted at 228-863-1314 for further communication.

# **IMPORTANT INFORMATION TO INCLUDE FOR AIR RELATED FACILITIES:**

- Show surroundings for at least one block on all sides for Urban and Suburban Sites.
- Show surroundings out to at least a ½ mile radius for Rural Sites. Identify any building, hill, and/or vegetation which is likely to be taller than the point(s) of emission and which intervene between the site and other identified surroundings.
- Buffer zone for air sources must be at least 150 feet from the nearest residential or recreational area.
- Asphalt plants utilizing best management technology must be at least 600 feet from the nearest residential, recreational or light commercial area.
- If the first three bullets are addressed the last two bullets will be answered.

# **IMPORTANT INFORMATION TO INCLUDE FOR WATER RELATED FACILITIES:**

Include photographs of the receiving stream at **the discharge point**, **Upstream**, **and Downstream** and of any notable features of the development and receiving stream and any unusual features of the stream.

- .\* Copy the quad map and highlight the discharge point, receiving streams, and any recreational areas.
- \* If necessary, provide a list of property owners that must provide an easement to the developer for the effluent pipeline to go underground on their property.
- \* Provide a list of other wastewater treatment facilities within one-mile radius of the proposed facility.
- \* Prepare a detailed scaled sketch of the effluent flow route and indicate all nearby houses, churches, buildings, water wells, and roads, within a radius on one mile.

Note: A suitable discharge point is in definable state waters. There should be well-defined banks and a clearly defined naturally occurring streambed. Roadside ditches and man made drainage paths are not typically suitable discharge points. Generally, discharges may not flow into private ponds or into a Net of the state of the s

Note: Buffer Zones for Commercial facilities are 150 from the edge of the water to the nearest adjoining property line. For underground package treatment units below 1500 gallons, rock reed systems and sand filters the buffer zone is 10 feet from the nearest adjoining property line.

### Animal Waste facilities:

Make special note of property lines closer than 300 feet and list names of owners of dwellings or public buildings closer than 1000 feet from the proposed facility.

This waste management facility will serve \_\_\_\_ New facility \_\_\_\_\_ an existing facility in continuous operation or \_\_\_\_\_ an existing structure (barn) which has been reactivated.

Does this operation or process involve State Waters such as the removal of materials from sandbars, banks, or bottom of streams?

What is the total area of the property, which will be developed, not only with the current venture but also with on going developments on the current property.\_\_\_

Identify public facilities within 3-mile radius of the proposed facility.

A public facility can be defined as: State parks, hospitals, nursing homes, community centers, day care, or Public housing.

### **Special Note:**


The number of animals, number of homes, or number of individual units serviced in the development should be addressed in the plans and specs which are submitted to project engineer in the initial stage of the permitting process.

The official submitted copy of this report will keep blank spaces to a minimum. Field/Rough copies of this form will contain many extra spaces, which will allow for additional notes and filling in the form in longhand. Once this form has been approved by all of Field Services and ECED the blank form will be made available in an electronic format in MS Word for all interested parties. This form will make all previous versions of any previous Site Inspect Forms VOID, so please make every effort to discard all previous versions.

# Procedures for completing this inspection:

The individual requesting the project (developer, owner, or contract engineer) should contact the Environmental Permitting Section and request permitting information and application.

The role of the Regional office in this process is the following: Meet with the person knowledgeable about the property where the development or facility and treatment facility is to be constructed. The Regional Office Inspector physically visits the site and reviews structures present associated with the project. Evaluates the facility and the distances that apply to the buffer zones. They take photos of the area that may be of question; they measure the depth and width of the receiving stream and collect water samples from existing impacted streams. This is a visual inspection of the area to supply the dimension to this evaluation that cannot be collected any other way than to physically visit the site. Routinely there are no other visits to the site prior to construction.



Photograph #1: 33<sup>rd</sup> St. looking west, forms the southern boundary of the property.



Photograph #3: 34th Ave. looking south.



Photograph #2: 34<sup>th</sup> Ave. looking north, forms the western boundary of the property



Photograph #4: Brickyard Bayou looking westward.



Photograph #5: Turkey Creek looking westward



Photograph #1: 33<sup>rd</sup> St. looking west, forms the southern boundary of the property.



Photograph #3: 34<sup>th</sup> Ave. looking south.



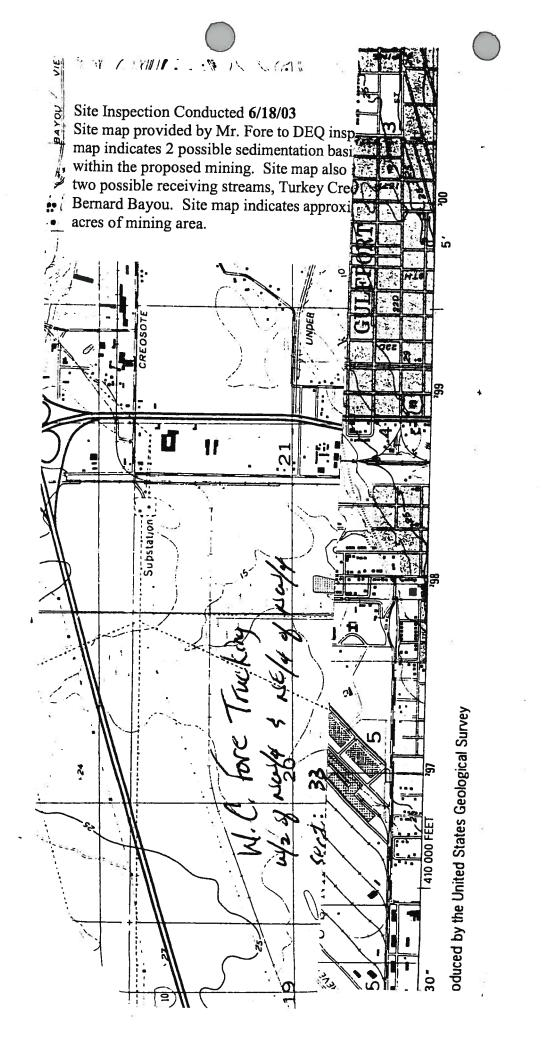
Photograph #2: 34<sup>th</sup> Ave. looking north, forms the western boundary of the property

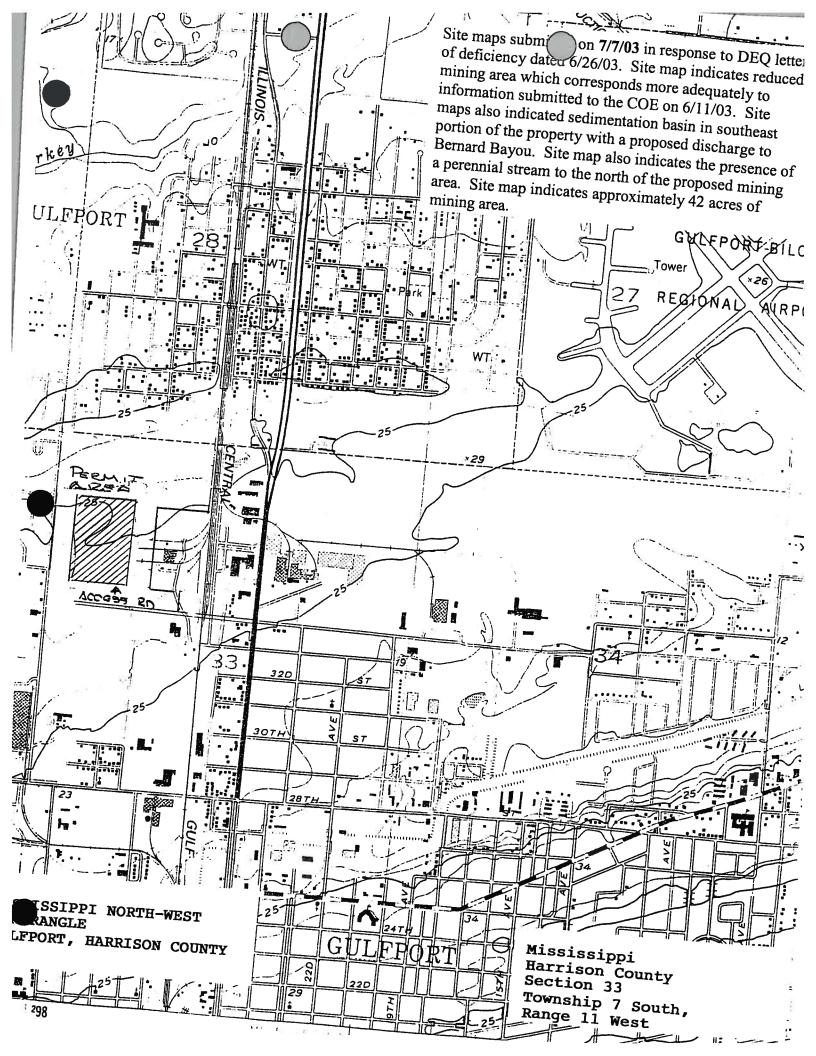


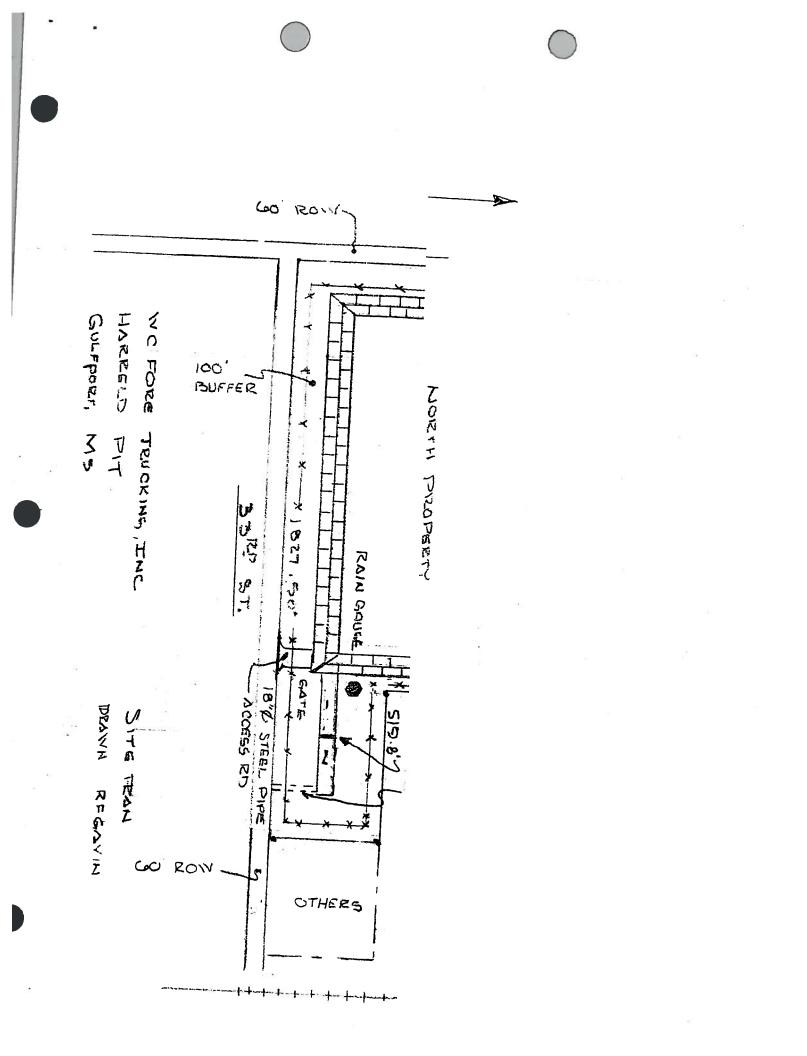
Photograph #4: Brickyard Bayou looking westward.



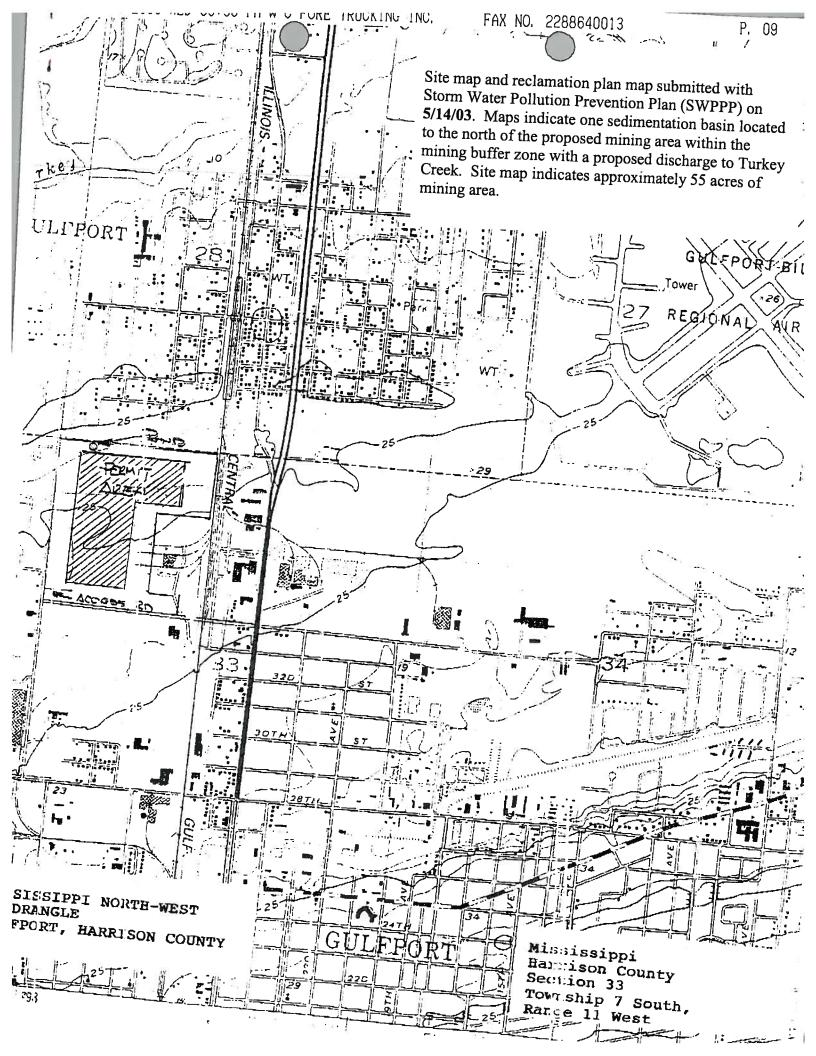
Photograph #5: Turkey Creek looking westward

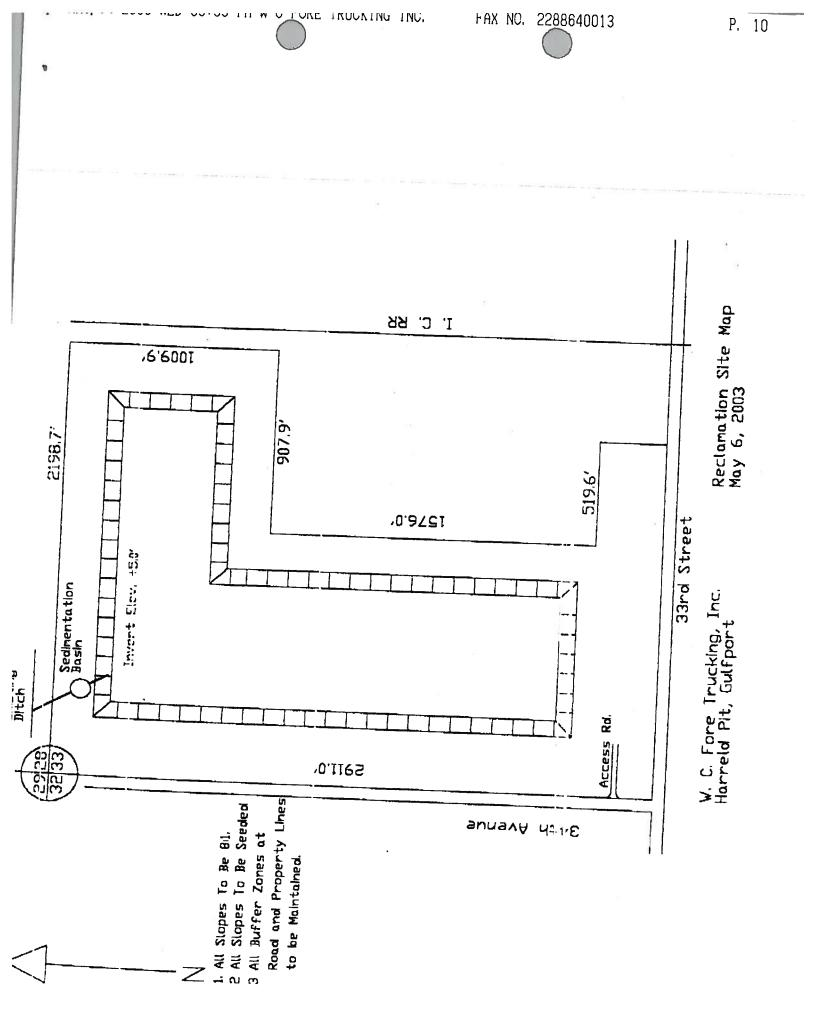


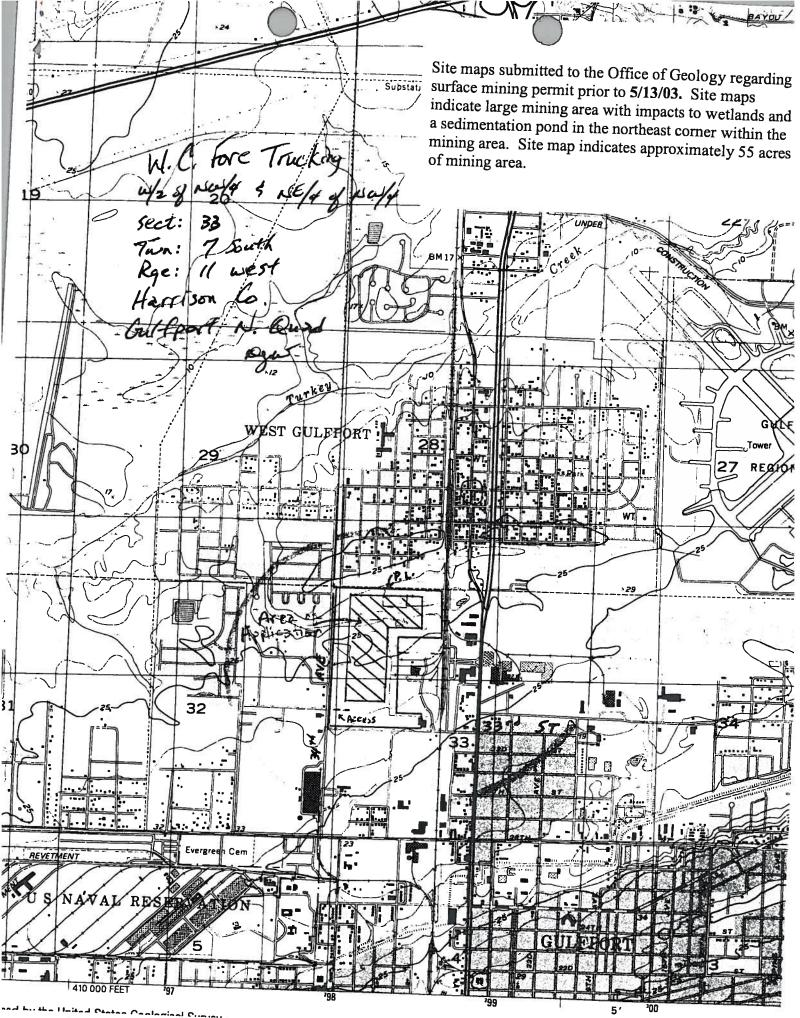


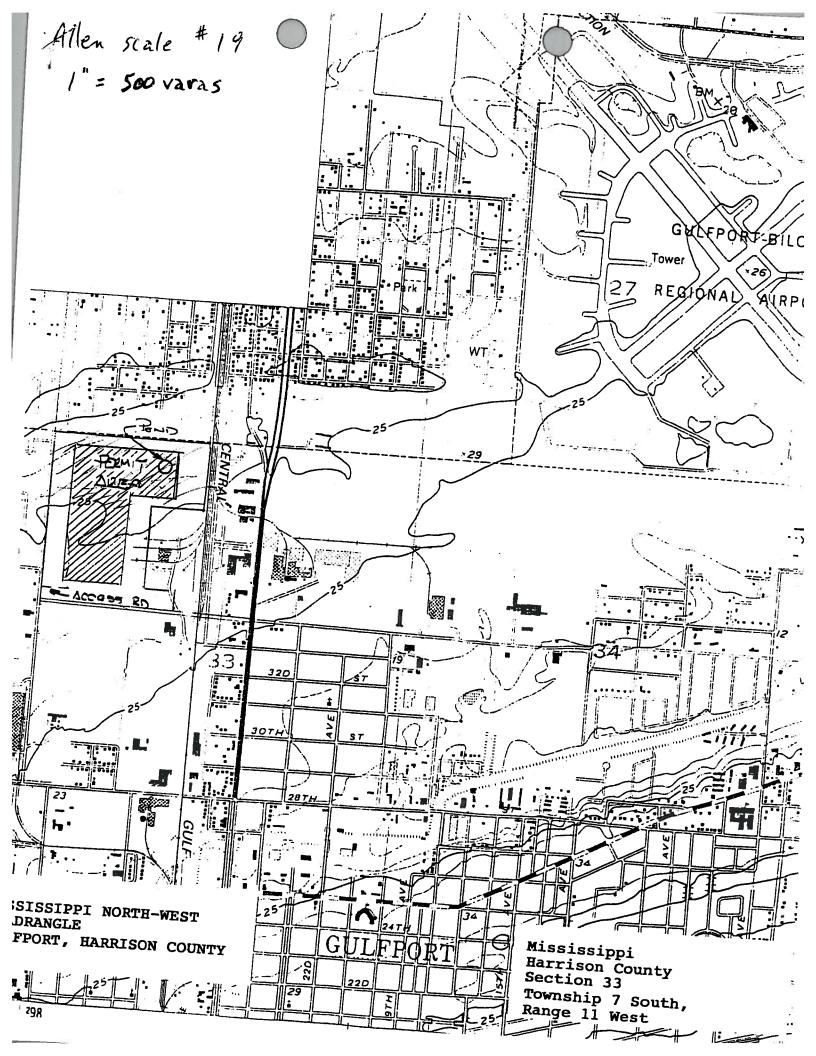


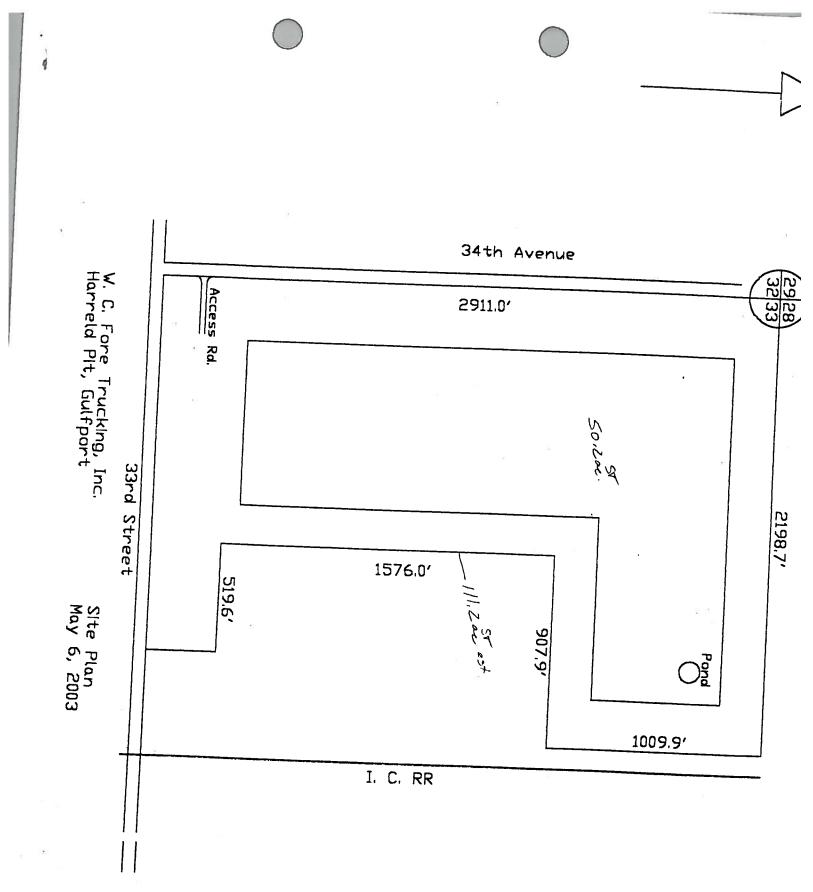
Site may revised Nov 6,2002 Ð Ester Tire WE ₹£ tle Intry P 5 kop Ŝ R. Church B comit Ð auna ų, P 6 B Ð P Ø  $\Box$ Guin Beream P Ð ß Ø Baptist al (P) tate Church Ð Ś Ð Ø .2ml Her 6 P B animol Clinic 4201 (2) dots denote Ø P residences P P P 8 P 48017 truck repair 17 Prove Ð (S<sup>a</sup> Ð 00 P G P Ð roposed Field te Ria X Ż 10'5 201 y G 6 **S** R •6 ð 74310 top П. 686' ( stack 4 P hoase 6861 Ó 725.4 Ø 9 TAL Ð (D.C 0 P Ø Stone Co. Carpet 6 Ø P 0 Wood Hilltop Sleep shop treatment 9 T Ø 3 area Ø Ø Ø P 3 S P P Numbers' indicate GPS \$ P woods locations - see next page. B RIANA R-2 AND N1.+ + He n

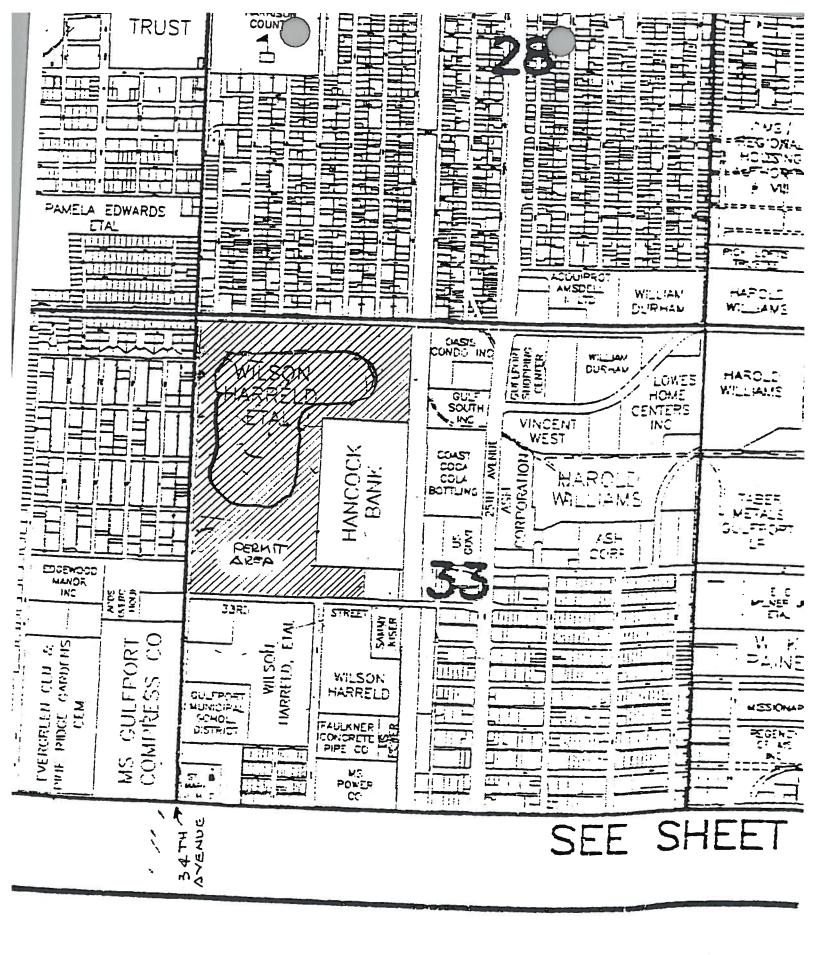




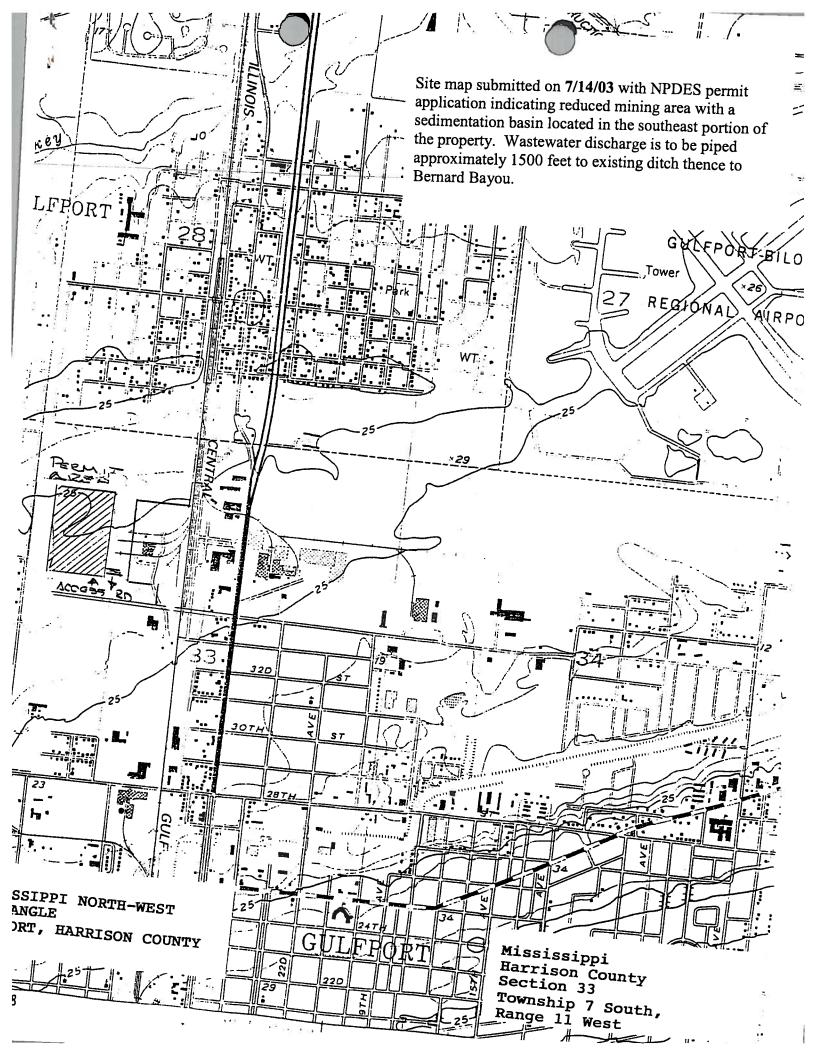


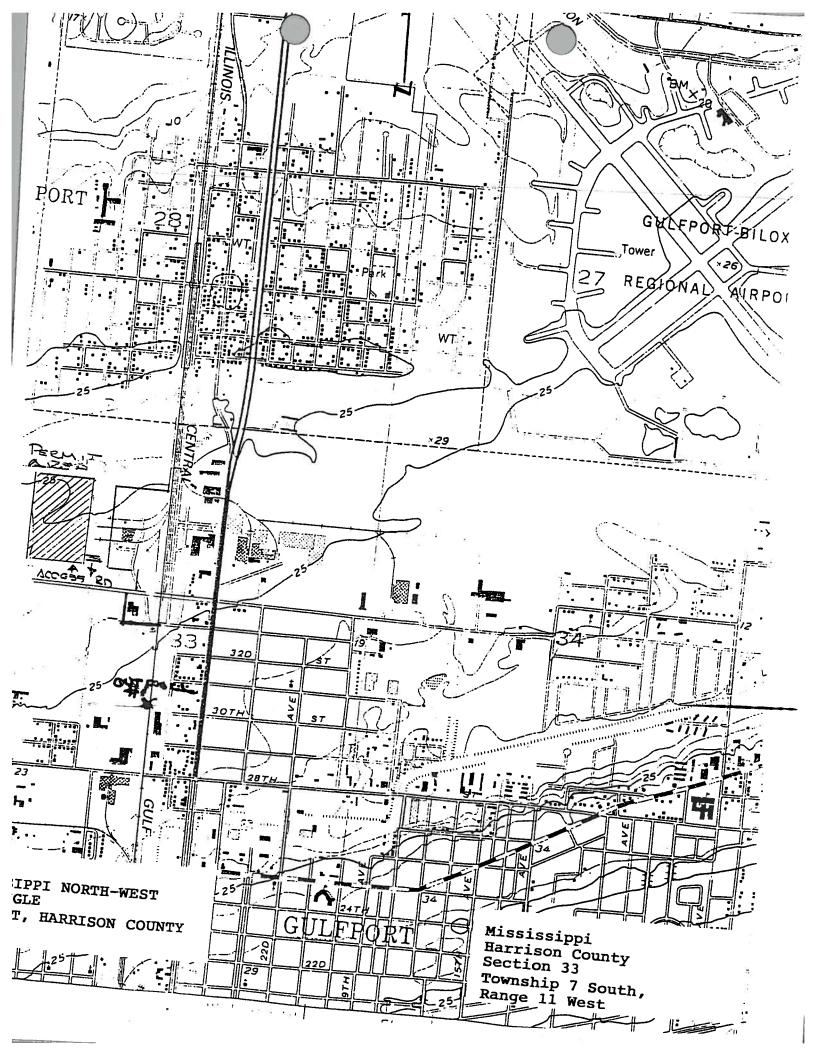




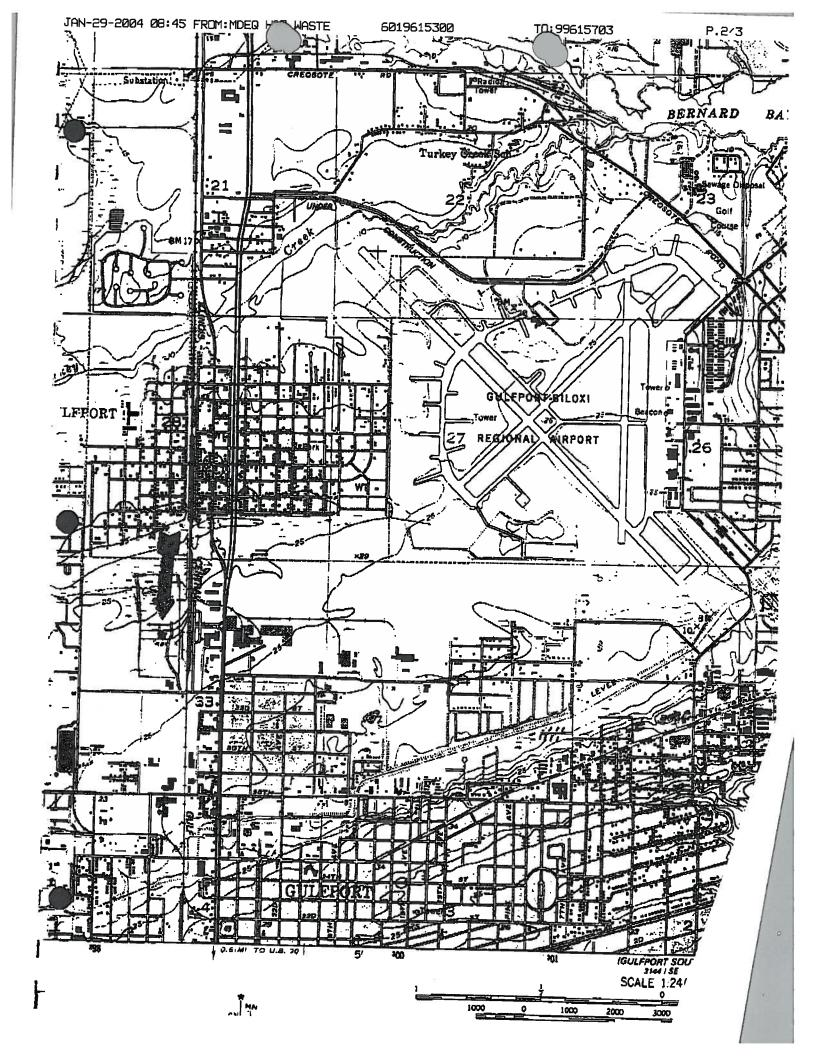


.






AN-29-2004 08:45 FROM:MDEQ WASTE	60196153	80	TD: 99615703	P-1	
Г	FAX				W 2 g ZN
TO: JERRY CAIN	From:		Jerry D Office of Pollution C P. O. Box	ontrol 10385	Ja la
	MISSISSIPPI DEF		Jackson, N 39289-03		
Phone: ()- $961-5073$ Fax: ()- $961-5703$	Phone: Fax:		961- <u>577 /</u> 961-5300		-
Messages: Jerry see an	this one:	<u>33 a</u>	no s,te), T,	afgers, mat	0
					*****
AX_FORM.wpg					
z					











ni denin Anni de ini d





Tony Russell 01/29/2004 01:02 PM To: Billy Warden/GW/OPC/DEQ@DEQ Subject: Re: gulf port fertilizer

Billy,

Talked to Penny and her email is attached.

The contamination does extend onto the neighboring property to the north and west of the northwest corner of the property. GW contamination has not been defined for arsenic. Lead contamination has been determined to be confined to the GP Fertilizer property.

We can get you copies of maps showing extent of soil contamination, just let me know.

Tony Russell Mississippi Department of Environmental Quality Assessment Remediation Branch Chief 101 West Capitol Street Jackson, MS 39201 Phone 601-961-5318 Fax 601-961-5300

----- Forwarded by Tony Russell/HW/OPC/DEQ on 01/29/2004 12:17 PM -----

Penelope Johnston 01/29/2004 12:22 PM

To: Tony Russell/HW/OPC/DEQ@DEQ cc: Subject: Re: gulf port fertilizer

The soil contamination and the groundwater plume extend onto the neighboring property. They have not determined the extent of the groundwater contamination, but the soil contamination encompasses approximately 15 acres of the neighboring property. I will copy the map depicting the location of the soil contamination if you would like. Tony Russell

**Tony Russell** 01/29/2004 11:43 AM ندام.

To: Penelope Johnston/HW/OPC/DEQ@DEQ cc: Subject: gulf port fertilizer

need info on GW plume and soil contamination.

there is a request in to do gravel and sand mining to the west of the site

Tony Russell Mississippi Department of Environmental Quality Assessment Remediation Branch Chief 101 West Capitol Street Jackson, MS 39201 Phone 601-961-5318 Fax 601-961-5300



Captain Austin M. Lindsey, USN (Ret) 2201 Bullis Avenue Gulfport, MS 39501 January 21, 2004

Mr. Ken McCarley Office of Geology PO Box 20307 Jackson, MS 39289-1307

Dear Mr. McCarley,

I noticed in the local newspaper that a mining permit for Mr. W. C. Fore is being considered for 115acres in Gulfport, MS located west of the railroad and North of 33<sup>rd</sup> Street. The excavated material is to be used as fill for a port expansion and the resulting excavation would become a lake and dedicated to the city. I have not seen anything describing what went on at the site other than it was a fertilizer plant. My concern for this project is the possibility of exposing toxic waste during excavation. I cannot, with certainty; tell you that there are toxic wastes products there but I can tell you what went on at the site and perhaps you could address my concerns appropriately. Perhaps the past 50 years have changed the qualities of this property. Although my concerns are health related, I see no reason for the city to have an unusable hole in the ground within the city limits.

The Fertilizer Plant was erected in 1904 and was the first industrial plant in Gulfport. The plant encompassed an area bounded on the south by what would have been 34<sup>th</sup> Street, on the east by the railroad and on the west by 34<sup>th</sup> Avenue. The plant was located on the northern portion of this property.

I was born in 1931 and my parents lived on this property for about five years. My father worked for the plant for as bookkeeper. I also worked there in the 1940s while attending High School

My comments refer to the attached photographs. Along the northern edge of the property (A) there were about six homes allocated to black employees permanently employed by the plant. Just south and slightly west was a sulfuric acid plant. This was a large facility. There were about 24 large furnaces (B) that burned sulfurous rocks carried to Gulfport as ballast by sailing ships. Later, when pure sulfur became available, only two furnaces were needed. The sulfur dioxide gas produced by burning the sulfur was collected in lead pipes and conveyed to the adjacent acid production facility (C). This section had a number of large lead tanks about 15 to 20 feet high. All of the pipes, tanks and vats were made of lead. There were craftsmen employed by the company who specialized in welding the soft lead. They were very skilled and repaired the plant as needed. At the time the plant closed it had been making acid for well over forty years.

Then next building south (D) was a large storage shed for machinery and equipment and a steam plant that provided power for the conveyers and hoists.

The next building (E) was the fertilizer production facility. This large building stored bulk phosphate, potash, and sand on the ground. When a batch was to be run, railroad tank cars would bring in ammonia. These ingredients would then be mixed to make the fertilizer. The ammonia smell was very strong during this process. The wet fertilizer mixture was stored on the ground under cover in large piles for curing. The cured fertilizer piles would become very hard and dynamite was used to loosen the mixture for grinding and bagging. The dynamite was kept in case lots in a small shed in the field between the office and the plant. One of my jobs was to dynamite the piles. This required one or two sticks each time. The piles were very hard but cracked well enough so the fertilizer could be moved to the grinder.

The next building (F) was a storage facility for bags of Chili Nitrate also known as ammonia nitrate.

The remaining property, south of the plant, contained an office, some garages, homes for white employees and a cotton gin.

South of the plant's property but not in the tract under consideration was the Gulfport Airport. The airport property was bounded, east and west by the railroad and 34<sup>th</sup> Avenue and north and south from where 34<sup>th</sup> Street would have been to about 29<sup>th</sup> Street. Today, 33<sup>rd</sup> Street cuts through the old airport property and connects 34<sup>th</sup> Avenue with 25<sup>th</sup> Avenue.

I remember that the property west of the plant was always desolate in appearance but I never knew of any specific reasons why this was the case. There were drainage ditches which ran east and west toward 34<sup>th</sup> Avenue.


I hope this will assist you in making an appropriate decision on the usage of this property.


Sincerely yours,

Austin M. Lindsey


Attachment: Photographs

CC: Mayor Ken Combs Councilwoman Ella Holmes Hines





Gulfport Fertilizer Plant 1904 to Circa 1950





STATE OF MISSISSIPPI RONNIE MUSCROVE, GOVERNOR MISSISSIPPI DEPARTMENT OF ENVIRONMENTAL QUALITY CHARLES H. CHISOLM, EXECUTIVE DIRECTOR

January 27, 2004

Mr. W. C. Fore, President W. C. Fore Trucking, Inc. Post Office Box 3058 Gulfport, Mississippi 39505

Dear Mr. Fore:

Re:

W C Fore Trucking Inc, Harreld Pit Harrison County Water Ref. No. MS0058912 Mining Permit P03-021

On January 13, 2004, the Environmental Quality Permit Board (Permit Board) considered your application for the above referenced National Pollutant Discharge Elimination System (NPDES) permit and amendment to the above referenced mining permit. Department of Environmental Quality (Department) staff briefly discussed the technical aspects of the proposed project and the public participation involved during the permit review process. Furthermore, Department staff discussed the local authorizations, permits and/or exemptions required for the proposed project. The Permit Board voted, unanimously, to table a decision on the proposed project until all local approvals are obtained.

If you have any questions or comments, please contact this office at 601-961-5171.

Sincerely,

Tichelle Vina

Michelle Vinson Environmental Permits Division

cc: Michael Bograd, Geology





STATE OF MISSISSIPPI RONNIE MUSGROVE, GOVERNOR MISSISSIPPI DEPARTMENT OF ENVIRONMENTAL QUALITY CHARLES H. CHISOLM, EXECUTIVE DIRECTOR

January 13, 2004

Ms. Ella Holmes-Hines Councilwoman, City of Gulfport Post Office Box 10183 Gulfport, Mississippi 39505-0183

Dear Ms. Holmes-Hines:

Pursuant to your request, please find the enclosed Environmental Justice Study prepared by Department staff. If you have any questions or comments, please contact me at 601-961-5073.

Re:

Sind

erelv

Jerry W. Cain, P. E., DEE Chief, Environmental Permits Division

W. C. Fore Trucking, Inc.

Environmental Justice Study

Enclosure





STATE OF MISSISSIPPI RONNIE MUSGROVE, GOVERNOR MISSISSIPPI DEPARTMENT OF ENVIRONMENTAL QUALITY CHARLES H. CHISOLM, EXECUTIVE DIRECTOR

January 13, 2004

Representative Frances Fredricks Mississippi House of Representatives New Capital Building Jackson, Mississippi 39209

Honorable Ms. Fredricks:

Re: W. C. Fore Trucking, Inc. Environmental Justice Study

Pursuant to your request, please find the enclosed Environmental Justice Study prepared by Department staff. If you have any questions or comments, please contact me at 601-961-5073.

Sinderely,

Jerry W. Chin, P. E., DEE Chief, Environmental Permits Division

Enclosure



FILE COPY

January 6, 2004

Mr. W. C. Fore W. C. Fore Trucking, Inc. Post Office Box 3058 Gulfport, Mississippi 39505

Dear Mr. Fore:

Re: W C Fore Trucking Inc, Harreld Pit Harrison County Water Ref. No. MS0058912 Surface Mining Permit P03-021

The Department of Environmental Quality (Department) intends to present the above referenced ) project to the Environmental Quality Permit Board on Tuesday, January 13, 2004 at 10:00 AM in the Commission Hearing Room of the Department. The original notification, issued December 18, 2003, indicated that the Permit Board meeting would begin at 9:00AM. The Permit Board will begin at 9:00AM, however, the proposed project is on the agenda for presentation at 10:00AM to accommodate interested parties, as requested.

If you have any questions or comments regarding the Permit Board meeting or the proposed project, please contact me at 601-961-5703.

Sincerely,

Jerry W. Cain, P. E., DEE Chief, Environmental Permits Division

2

18002 PER20030001

/



FILE COPY

December 18, 2003

Ms. Deborah McGee 2807 Palmer Drive Gulfport, Mississippi 39507

Dear Ms. McGee:

Re: W C Fore Trucking Inc, Harreld Pit Harrison County Water Ref. No. MS0058912

Pursuant to your request presented during the September 30, 2003 public hearing regarding the above referenced proposed project, the Department of Environmental Quality (Department) intends to present the project application to the Mississippi Environmental Quality Permit Board on Tuesday, January 13, 2004 for their consideration. The Permit Board meeting is scheduled to begin at 9:00 AM in the Commission Hearing Room of the Department. The central office of the Department is located at 2380 Highway 80 West, Jackson, Mississippi (map enclosed).

Please be aware that the above scheduled Permit Board meeting is not a public hearing. The decision made by the Permit Board will be based on the technical record generated from the permit application, comments received during the public notice and public hearing and Department response to those comments. Please note that the comment period was extended to October 14, 2003 and comments received during this period are included. Generally, the Permit Board will allow one (1) representative from each side approximately five (5) to ten (10) minutes to address the Permit Board concerning the proposed permit action.

If you have any questions or comments regarding the Permit Board meeting or the proposed project, please contact me at 601-961-5073.

Sir berely. Jerry W. Cain, P.E., DEE Chief, Environmental Permits Division

Enclosure



STATE OF MISSISSIPPI RONNIE MUSGROVE, GOVERNOR MISSISSIPPI DEPARTMENT OF ENVIRONMENTAL QUALITY CHARLES H. CHISOLM, EXECUTIVE DIRECTOR

December 18, 2003

Councilwoman Ella Holmes-Hines City of Gulfport 2309 15<sup>th</sup> Street Gulfport, Mississippi 39501

Dear Mrs. Holmes-Hines:

Re: W C Fore Trucking Inc, Harreld Pit Harrison County Water Ref. No. MS0058912

Pursuant to your request presented during the September 30, 2003 public hearing regarding the above referenced proposed project, the Department of Environmental Quality (Department) intends to present the project application to the Mississippi Environmental Quality Permit Board on Tuesday, January 13, 2004 for their consideration. The Permit Board meeting is scheduled to begin at 9:00 AM in the Commission Hearing Room of the Department. The central office of the Department is located at 2380 Highway 80 West, Jackson, Mississippi (map enclosed).

Please be aware that the above scheduled Permit Board meeting is not a public hearing. The decision made by the Permit Board will be based on the technical record generated from the permit application, comments received during the public notice and public hearing and Department response to those comments. Please note that the comment period was extended to October 14, 2003 and comments received during this period are included. Generally, the Permit Board will allow one (1) representative from each side approximately five (5) to ten (10) minutes to address the Permit Board concerning the proposed permit action.

If you have any questions or comments regarding the Permit Board meeting or the proposed project, please contact me at 601-961-5073.

Sincerely Cain, P.E., DEE Chief, Environmental Permits Division

Enclosure



FILE COPY

December 18, 2003

Mr. W. C. Fore W. C. Fore Trucking, Inc. Post Office Box 3058 Gulfport, Mississippi 39505

Dear Mr. Fore:

#### Re: W C Fore Trucking Inc, Harreld Pit Harrison County Water Ref. No. MS0058912

The Department of Environmental Quality (Department) intends to present the project application to the Mississippi Environmental Quality Permit Board on Tuesday, January 13, 2004 for their consideration. The Permit Board meeting is scheduled to begin at 9:00 AM in the Commission Hearing Room of the Department. The central office of the Department is located at 2380 Highway 80 West, Jackson, Mississippi (map enclosed).

Please be aware that the above scheduled Permit Board meeting is not a public hearing. The decision made by the Permit Board will be based on the technical record generated from the permit application, comments received during the public notice and public hearing and Department response to those comments. Please note that the comment period was extended to October 14, 2003 and comments received during this period are included. Generally, the Permit Board will allow one (1) representative from each side approximately five (5) to ten (10) minutes to address the Permit Board concerning the proposed permit action.

If you have any questions or comments regarding the Permit Board meeting or the proposed project, please contact me at 601-961-5073.

cerely Cain, P.E., DEE ie₽∕ Environmental Permits Division

Enclosure



FILE COPY

December 18, 2003

Senator Deborah J. Dawkins Mississippi State Senate 22383 Meadowlark Drive Pass Christian, Mississippi 39571

Honorable Ms. Dawkins:

Re: W C Fore Trucking Inc, Harreld Pit Harrison County Water Ref. No. MS0058912

Pursuant to your request presented during the September 30, 2003 public hearing regarding the above referenced proposed project, the Department of Environmental Quality (Department) intends to present the project application to the Mississippi Environmental Quality Permit Board on Tuesday, January 13, 2004 for their consideration. The Permit Board meeting is scheduled to begin at 9:00 AM in the Commission Hearing Room of the Department. The central office of the Department is located at 2380 Highway 80 West, Jackson, Mississippi (map enclosed).

Please be aware that the above scheduled Permit Board meeting is not a public hearing. The decision made by the Permit Board will be based on the technical record generated from the permit application, comments received during the public notice and public hearing and Department response to those comments. Please note that the comment period was extended to October 14, 2003 and comments received during this period are included. Generally, the Permit Board will allow one (1) representative from each side approximately five (5) to ten (10) minutes to address the Permit Board concerning the proposed permit action.

If you have any questions or comments regarding the Permit Board meeting or the proposed project, please contact me at 601-961-5073.

Sincerely Cain, P.E., DEE hef, Bnvironmental Permits Division

Enclosure



FILE COPY

December 18, 2003

Representative Frances Fredricks Mississippi House of Representatives Post Office Box 2305 Gulfport, Mississippi 39505

Honorable Ms. Fredricks:

Re: W C Fore Trucking Inc, Harreld Pit Harrison County Water Ref. No. MS0058912

Pursuant to your request presented during the September 30, 2003 public hearing regarding the above referenced proposed project, the Department of Environmental Quality (Department) intends to present the project application to the Mississippi Environmental Quality Permit Board on Tuesday, January 13, 2004 for their consideration. The Permit Board meeting is scheduled to begin at 9:00 AM in the Commission Hearing Room of the Department. The central office of the Department is located at 2380 Highway 80 West, Jackson, Mississippi (map enclosed).

Please be aware that the above scheduled Permit Board meeting is not a public hearing. The decision made by the Permit Board will be based on the technical record generated from the permit application, comments received during the public notice and public hearing and Department response to those comments. Please note that the comment period was extended to October 14, 2003 and comments received during this period are included. Generally, the Permit Board will allow one (1) representative from each side approximately five (5) to ten (10) minutes to address the Permit Board concerning the proposed permit action.

If you have any questions or comments regarding the Permit Board meeting or the proposed project, please contact me at 601-961-5073.

cerely. Cain, P.E., DEE Chief, Environmental Permits Division

Enclosure

To: Charles Chisolm

From: Jerry W. Cain

Date: November 25, 2003

Re: W. C. Fore Trucking, Inc.

EPD and Office of Geology staff have identified issues presented during the public hearing on September 30, 2003 to address prior to presenting the request for modification of the Geology surface mining permit and issuance of the individual NPDES wastewater discharge permit. Many of these issues have been addressed satisfactorily; however, there are two issues that require additional study by Department staff and additional information from other state and local agencies.

• Flooding of Brickyard Bayou and surrounding residential and commercial areas: Department staff has reviewed a drainage improvement study completed by an independent engineering firm for the city of Gulfport and compared the information contained in that document to the maximum discharge anticipated from the proposed mining site. Department staff does not anticipate flooding conditions in Brickyard Bayou from the discharge from the proposed mining site.

The city of Gulfport has designated the area south and southeast of the proposed mining area and surrounding Brickyard Bayou as a Special Flood Plain and has enacted ordinances governing the discharge into Brickyard Bayou. This city ordinance requires proposals to discharge into Brickyard Bayou to demonstrate a "no rise" impact to Brickyard Bayou. The Mississippi Emergency Management Agency is currently involved in a \$33 million dollar buy-out of residences impacted by the flooding of Brickyard Bayou. Mr. Al Goodman, State Flood Plain Coordinator for MEMA, intends to meet with the city's Flood Plain Coordinator on Monday, December 1, 2003. Department staff understands that MEMA will request that the city require Mr. Fore to complete a study to ensure no rise conditions related to the proposed discharge prior to granting approval of Mr. Fore's activity.

Environmental Justice:

Department staff is preparing an environmental justice review emphasizing the number of mining sites within residential communities in Harrison County and other counties within the state having similar populations based on 2000 census data for comparison with the racial distribution in the area of study. Additional information to be included in this review are the number of industrial discharges permitted within Harrison County and the location compared to majority non-white communities. This review is not complete nor has internal coordination with the Department's Environmental Justice Coordinator been completed.

• Adequate Notice to Interested Parties: The Department committed, at the public hearing regarding this project, that we would give interested parties adequate notice of the date this matter would be before the Permit Board. Typically, adequate notice has been interpreted as ten working days.

Because of the foregoing, we don't believe the staff can be adequately prepared to present the project to the Permit Board at their January meeting.

# Proposed sand mine riles Gulfport residents

#### By MIKE CUMMINGS THE SUN HERALD

**GULFPORT** — Residents filled the gymnasium at the 28th Street Elementary School in Gulfport on Tuesday to say they don't want sand taken from a nearby property.

W.C. Fore, a local construction contractor, has applied for permits from the state Department of Environmental Quality to mine sand from 49 acres of a 115-acre tract of land he owns off 34th Avenue and 33rd Street.

Fore has an \$18 million contract to expand the State Port at Gulfport, and he wants to mine the property to provide fill for the expansion project. The mining project is scheduled to last three years.

At a City Council meeting in May, Fore proposed to transform the property into a lake with an adjoining park and donate it to the city once the material is excavated.

During Tuesday's public hearing, attended by more than 200, residents spoke against the park proposal and the excavation, saying the project will endanger their children and disrupt their community.

"I would like to say that we do not want this hole, we do not want this death trap," neighborhood resident Mary Wilson said to applause. "You can call it a lake or a pond, but it's a death trap for our children."

Residents expressed concern that the surface mine could cause flooding.

According to plans Fore submitted to the DEQ, the mine would drain an estimated 2 million gallons of wastewater into Brickyard Bayou per day.

Jerry Cain, chief of the environmental permits division for the DEQ, said 2 million gallons is not an overwhelming amount of water for the bayou to handle. The excavation project must be approved by city zoning and planning boards before the state could issue mining and wastewater permits.

Last month, the Zoning Board of Adjustment and Appeals approved the project, but the Planning Commission denied it,

Councilwoman Ella Holmes-Hines said the City Council will hear appeals from Fore and neighbors at its Oct. 20 meeting.

Mike Cummings can be reached at 896-2393 or at mcummings@sunherald.com





STATE OF MISSISSIPPI David Ronald Musgrove, Governor MISSISSIPPI DEPARTMENT OF ENVIRONMENTAL QUALITY CHARLES H. CHISOLM, EXECUTIVE DIRECTOR



August 22, 2003

Ms. Celia Barrett, Head Librarian Gulfport Public Library 1300 21<sup>st</sup> Avenue Gulfport, Mississippi 39501-2081

Dear Ms. Barrett:

Re: W C Fore Trucking Inc, Harreld Pit Harrison County Water Ref No. MS0058912 Surface Mining Permit P03-021

Enclosed is a copy of the public notice for comment on the above referenced environmental permits. Please post this notice in your library.

Also, enclosed is a copy of information pertinent to the permits. This information should be kept on hand for review by the public until September 30, 2003, after which it may be discarded. The public may photocopy all or any portion of this information, but it should not leave the library.

Finally, enclosed please find a duplication of this letter with a place for your signature and the date acknowledging your receipt of the package and your agreement to carry out our request. A self-addressed stamped envelope is enclosed for your convenience.

We are attempting to better keep the public informed of and involved in this Office's actions regarding environmental permits. Since access to the public library is so convenient for so many we hope to use these facilities as often as possible. Your cooperation in this matter is greatly appreciated.

If you have any questions, please let me know at (601) 961-5040.

Sincerely,

NobelleDinon

Michelle Vinson Environmental Permits Division

Enclosure ah h Title: Head Librar on Received and Agreed to By: Date:

18002 PER20030001 OFFICE OF POLLUTION CONTROL POST OFFICE BOX 10385 • JACKSON, MISSISSIPPI 39289-0385 • TEL: (601) 961-5171 • FAX: (601) 354-6612 • www.deq.state.ms.us AN EQUAL OPPORTUNITY EMPLOYER





STATE OF MISSISSIPPI RONNIE MUSGROVE, GOVERNOR MISSISSIPPI DEPARTMENT OF ENVIRONMENTAL QUALITY CHARLES H. CHISOLM, EXECUTIVE DIRECTOR

#### August 22, 2003

Honorable Frances M. Fredericks Mississippi House of Representatives Post Office Box 2305 Gulfport, Mississippi 39505

Dear Representative Fredericks:

Re:

Notice of Hearing W. C. Fore Trucking, Inc. Water Ref No. MS0058912 Surface Mining Permit P03-021

Enclosed please find a copy of the proposed draft permit and public notice for the above referenced facility. This draft permit contains conditions that we intend to incorporate as part of the final permit.

If you have any comments concerning the contents of the draft permit, please notify this office in writing no later than September 30, 2003. If you would like to contact me to discuss any of these concerns, please call me at (601) 961-5040.

Sincerely,

NeulleVinan

Michelle Vinson **Environmental Permits Division** 



#### STATE OF MISSISSIPPI DAVID RONALD MUSGROVE, GOVERNOR MISSISSIPPI DEPARTMENT OF ENVIRONMENTAL QUALITY CHARLES H. CHISOLM, EXECUTIVE DIRECTOR

August 22, 2003

Ms. Celia Barrett, Head Librarian Gulfport Public Library 1300 21<sup>st</sup> Avenue Gulfport, Mississippi 39501-2081

Dear Ms. Barrett:

Re:

W C Fore Trucking Inc, Harreld Pit Harrison County Water Ref No. MS0058912 Surface Mining Permit P03-021

Enclosed is a copy of the public notice for comment on the above referenced environmental permits. Please post this notice in your library.

Also, enclosed is a copy of information pertinent to the permits. This information should be kept on hand for review by the public until September 30, 2003, after which it may be discarded. The public may photocopy all or any portion of this information, but it should not leave the library.

Finally, enclosed please find a duplication of this letter with a place for your signature and the date acknowledging your receipt of the package and your agreement to carry out our request. A self-addressed stamped envelope is enclosed for your convenience.

We are attempting to better keep the public informed of and involved in this Office's actions regarding environmental permits. Since access to the public library is so convenient for so many we hope to use these facilities as often as possible. Your cooperation in this matter is greatly appreciated.

If you have any questions, please let me know at (601) 961-5040.

Sincerely,

Nichellel Jinson

Michelle Vinson Environmental Permits Division





August 22, 2003

Ms. Celia Barrett, Head Librarian Gulfport Public Library 1300 21<sup>st</sup> Avenue Gulfport, Mississippi 39501-2081

Dear Ms. Barrett:

Re:

W C Fore Trucking Inc, Harreld Pit Harrison County Water Ref No. MS0058912 Surface Mining Permit P03-021

Enclosed is a copy of the public notice for comment on the above referenced environmental permits. Please post this notice in your library.

Also, enclosed is a copy of information pertinent to the permits. This information should be kept on hand for review by the public until September 30, 2003, after which it may be discarded. The public may photocopy all or any portion of this information, but it should not leave the library.

Finally, enclosed please find a duplication of this letter with a place for your signature and the date acknowledging your receipt of the package and your agreement to carry out our request. A self-addressed stamped envelope is enclosed for your convenience.

We are attempting to better keep the public informed of and involved in this Office's actions regarding environmental permits. Since access to the public library is so convenient for so many we hope to use these facilities as often as possible. Your cooperation in this matter is greatly appreciated.

If you have any questions, please let me know at (601) 961-5040.

Sincerely,

MobulleVinon

Michelle Vinson Environmental Permits Division

Enclosure Received and Agreed to By:\_\_\_\_ Date:

\_\_\_\_\_ Title:\_\_\_\_





August 22, 2003

Postmaster Gulfport, Mississippi 39505

Dear Postmaster:

Re: W C Fore Trucking Inc, Harreld Pit Harrison County Water Ref No. MS0058912 Surface Mining Permit P03-021

Please post the attached public notice in your post office on or before August 29, 2003.

If you are unable to do so or if you have any questions, please contact me at (601) 961-5040.

Sincerely,

Michelle Vinson

Michelle Vinson Environmental Permits Division



STATE OF MISSISSIPPI RONNIE MUSGROVE, GOVERNOR MISSISSIPPI DEPARTMENT OF ENVIRONMENTAL QUALITY CHARLES H. CHISOLM, EXECUTIVE DIRECTOR

August 22, 2003

The Sun Herald PO Box 4567 Biloxi, MS 39535

Dear Sir/Madam:

Re: W C Fore Trucking Inc, Harreld Pit Harrison County Water Ref No. MS0058912 Surface Mining Permit P03-021

Enclosed herewith is a legal notice to be published in your newspaper on or before August 29, 2003. Also, please furnish this office with statement and proof of publication in duplicate.

If there are questions concerning this legal notice, please contact this office at (601) 961-5040.

Sincerely,

Michelle Vina

Michelle Vinson Environmental Permits Division

Enclosure cc: Ms. Linda Stanford, OPC (9701) w/enclosures



#### STATE OF MISSISSIPPI RONNIE MUSGROVE, GOVERNOR MISSISSIPPI DEPARTMENT OF ENVIRONMENTAL QUALITY CHARLES H. CHISOLM, EXECUTIVE DIRECTOR

August 22, 2003

Mr. John T. McAdams Harrison County Chancery Clerk Post Office Drawer CC Gulfport, Mississippi 39502

Dear Mr. McAdams:

Re: W C Fore Trucking Inc, Harreld Pit Harrison County Water Ref No. MS0058912 Surface Mining Permit P03-021

Please post the attached public notice in your courthouse on or before August 29, 2003.

If you are unable to do so or if you have any questions, please contact me at (601) 961-5040.

Sincerely,

Michelle Dinson

Michelle Vinson Environmental Permits Division



STATE OF MISSISSIPPI RONNIE MUSGROVE, GOVERNOR MISSISSIPPI DEPARTMENT OF ENVIRONMENTAL QUALITY CHARLES H. CHISOLM, EXECUTIVE DIRECTOR

August 22, 2003

Mr. Chris Lagarde Congressman Taylor's Office 1314 Government Street Ocean Springs, Mississippi 39564

Dear Mr. Lagarde:

Re: Notice of Hearing W. C. Fore Trucking, Inc. Water Ref No. MS0058912 Surface Mining Permit P03-021

Enclosed please find a copy of the proposed draft permit and public notice for the above referenced facility. This draft permit contains conditions that we intend to incorporate as part of the final permit.

If you have any comments concerning the contents of the draft permit, please notify this office in writing no later than September 30, 2003. If you would like to contact me to discuss any of these concerns, please call me at (601) 961-5040.

Sincerely,

MichelleVinon

Michelle Vinson Environmental Permits Division



#### STATE OF MISSISSIPPI DAVID RONALD MUSGROVE, GOVERNOR MISSISSIPPI DEPARTMENT OF ENVIRONMENTAL QUALITY CHARLES H. CHISOLM, EXECUTIVE DIRECTOR

August 22, 2003

City of Gulfport Post Office Box 1780 Gulfport, MS 39502-1780

Honorable Mayor:

Re: W C Fore Trucking Inc, Harreld Pit Harrison County Water Ref No. MS0058912 Surface Mining Permit P03-021

Enclosed please find a copy of the proposed draft permit and public notice for the above referenced facility. This draft permit contains conditions that we intend to incorporate as part of the final permit.

If you have any comments concerning the contents of the draft permit, please notify this office in writing no later than September 30, 2003. If you would like to contact me to discuss any of these concerns, please call me at (601) 961-5040.

Sincerely,

Michelle Vinon

Michelle Vinson Environmental Permits Division







August 22, 2003

Mr. W. C. Fore, President W C Fore Trucking Inc. Post Office Box 3058 Gulfport, Mississippi 39505

Dear Mr. Fore:

Re: W C Fore Trucking Inc, Harreld Pit Harrison County Water Ref No. MS0058912 Surface Mining Permit P03-021

Enclosed is the public notice and draft of the above referenced permits. If you have not already done so, you are invited to submit written comments by no later than September 30, 2003. A decision regarding the proposed permit(s) will be made after all public comments have been duly considered.

If you have any questions, please contact me at (601) 961-5040.

Sincerely,

Michellelinson

Michelle Vinson Environmental Permits Division









2807 Palmer Drive Gulfport, MS 39507 August 22, 2003

Charles Chisolm Director of DEQ P. O. Box 10305 Jackson, MS 39289

Dear Charles Chisolm

Enclosed are the minutes to the meeting you attended on August 8th concerning W. C. Fore's "Harreld Pit" project and the August 18th community meeting concerns of the project.

A community meeting has been set for September 3rd at 6:30 p.m. at St. John Baptist Church. Your presence is requested at this meeting to inform the community of your department's role in overseeing the "Harreld Pit" project and they (the community)can get answers to their concerns. If you can not attend the meeting, please send a representative from your office.

Thank you for your continued support. Please do not hesitate to contact me at (228) 896-4582 for further information.

Sincerely,

Rep. Frances Fredericks Community Co-Chair

Deborah McGhee Sm Community Co-Chair



August 8, 2003

### Fore's Proposed Construction

Meeting called to order by Rep. Frances Fredericks. Invocation by Rev. Lawrence Collins. Chris Laganre, from Gene Taylor's office, told both sides to get together to work out differences. Correction by Deborah McGhee stating the purpose of this meeting is to hear Mr. Fore's plans for the construction and this group will conduct a larger community meeting to present today's proposes to.

Mr. Fore yielded the floor to Bobby Gavin to present his proposed construction. He stated Mr. Fore has made application for a permit to mine  $\pm$  48 acres. The project will be divided in three phases. Phase I will cut the pit. The water leaving its natural state mining a ditch. Currently 100% of the water in the site drains into Turkey Creek. Phase II and Phase III the water will stay in its natural state. In these phases the water will go through a limestone velocity break and will cross  $33^{rd}$  with discharge particles to natural ditch that runs parallel to the railroad track. The water will then go to Brickyard Bayou. They will clear right of way to the pit and install a 6' high safety fence with one access. Access to the mining area will be on  $33^{rd}$  with 2 - 12' fences with lockable gates. North existing wetlands will stay a minimum of 300 ft away from the wetlands. There will be a 100' buffer between  $33^{rd}$  and a 150' buffer between the burn centiment pond. He will clear only enough land around the perimeter to install a 6' ft. There will be environmental controls to prevent runoff. When this area is completed, he will then start Phases 2 and 3. The surface water will be taken in stillen basins that has a baffel in it, then the water will cross  $33^{rd}$  and follow Fore's property line and dump into the existing ditch. The distance to residential area is 900'. This project will pump 2 million gallons of water a day.

# Mr. Fore's plans for the park

open air pavilion fence will remain surface walking track landscaping

He will provide a Performance Bond to the city to guarantee this work will be performed.

He also stated he saved the city \$18 million. He was the only local company that bided on this project. The other company's bids were \$28 million and \$39 million.

### Questions from the floor:

Frank Hubiak, U. S. Army COE, asked the depth of the pit? Response: The depth of the pit will be 20', you will be able to walk all around before you get in deep water. It will be topsoil and grass to walk out to the pond.

Howard Page asked the depth of the natural water table. Response: 2-4'. All environment issues addressed to the Core of Engineers. It will take 3 to 4 years to complete the project, and at that time the property will be deeded to the City of Gulfport. The city has plans to use the area as a recreational park.

It was asked what will he (Mr. Fore) do with the remaining acreas? Response: The remaining 35 acres south of  $33^{rd}$ , and he emphasized that this is just a thought, but he's seen on the news that there's a great need for affordable housing in this area.

What material will go to the port? Response: All upland material will go to the port. Wetland material can't go to the port.

Rev. Collins asked the name of the project? Response: The "Harreld Pit"

Rep Fredericks asked how will the water get to Brickyard Bayou? Response: There's currently an elevation pipe by the railroad that's 25' with a difference of 9'. And with the difference he will connect at that point and redirect the water.

Chris Laganre asked has all permits been secured? Response: Currently has a permit from the COE and the permit from the DEQ is in limbo.

#### Permits

Ron Krizman stated the COE issued a permit to the city for expansion dirt to come from the uplands. They now will have to retract that letter and Fore has to explain that he can avoid using wetlands in this project. It was stated that the elevated dike 3' around the pit, then you are filling wetlands and need a permit. Mining permit was issued with conditions: local approval, other environmental approval and if the mining site is changed then the permit has to be modified. Mr. Fore needs to complete the water permit application. Permit with DEQ is conditioned upon completed application, public hearings and all appeals has to be addressed.

It was asked who oversees the project once all permits are acquired? Response: DEQ oversees everything in their permit, waste water and mining oversees their areas and the city will have to enforce safety.

Rep Fredericks asked who determines the value of the Performance Bond? Response: The bonding company determines the value of the bond depending on the work stated to be performed.

Meeting adjourned with prayer by Rev. Collins

August 18, 2003

#### Community Meeting

On the above date, the surrounding community that will be affected by the "Harreld Pit" met to discuss the previous meeting held on August 8<sup>th</sup> when the proposed project was presented to the community representatives. The community unanimously voted to oppose the project because of the following concerns:

• Safety of the children. The park will be surrounded by 6 residential areas, an elementary school, and churches. The facility will not be upkept or manned by the city. The City of Gulfport by its own admission can't support the parks it currently has.

• The future of the community. The area will become a haven for crime because the park is wooded and isolated. (Ex. The "Clower Thornton Park" has become a crime haven and the residents are trying to get it closed.)

• Will cause flooding in the Meadow Park Addition to the City of Gulfport.

- Health hazards from the dust in the area, ie, allergies, asthma
- There's currently no infrastructure in the area.
- Concerned about the water quality after the destruction of the wetlands.

• The water will be redirected to Brickyard Bayou and the city is currently having a \$14 million buyout for some of the areas surrounded by Brickyard Bayou because of flooding.

• Six feet fence not adequate to secure the lake from children.





2807 Palmer Drive Gulfport, MS 39507 August 22, 2003

Billy Warden DEQ P. O. Box 10385 Jackson, MS 39289

Dear Billy Warden

Enclosed are the minutes to the meeting you attended on August 8th concerning W. C. Fore's "Harreld Pit" project and the August 18th community meeting concerns of the project.

A community meeting has been set for September 3rd at 6:30 p.m. at St. John Baptist Church. Your presence is requested at this meeting to inform the community of your department's role in overseeing the "Harreld Pit" project and they (the community)can get answers to their concerns. If you can not attend the meeting, please send a representative from your office.

Thank you for your continued support. Please do not hesitate to contact me at (228) 896-4582 for further information.

Sincerely,

Rep. Frances Fredericks Community Co-Chair

Deborah McGhee

August 8, 2003

# Fore's Proposed Construction

Meeting called to order by Rep. Frances Fredericks. Invocation by Rev. Lawrence Collins. Chris Laganre, from Gene Taylor's office, told both sides to get together to work out differences. Correction by Deborah McGhee stating the purpose of this meeting is to hear Mr. Fore's plans for the construction and this group will conduct a larger community meeting to present today's proposes to.

Mr. Fore yielded the floor to Bobby Gavin to present his proposed construction. He stated Mr. Fore has made application for a permit to mine  $\pm 48$  acres. The project will be divided in three phases. Phase I will cut the pit. The water leaving its natural state mining a ditch. Currently 100% of the water in the site drains into Turkey Creek. Phase II and Phase III the water will stay in its natural state. In these phases the water will go through a limestone velocity break and will cross  $33^{rd}$  with discharge particles to natural ditch that runs parallel to the railroad track. The water will then go to Brickyard Bayou. They will clear right of way to the pit and install a 6' high safety fence with one access. Access to the mining area will be on  $33^{rd}$  with 2 - 12' fences with lockable gates. North existing wetlands will stay a minimum of 300 ft away from the wetlands. There will be a 100' buffer between  $33^{rd}$  and a 150' buffer between the burn centiment pond. He will clear only enough land around the perimeter to install a 6' ft. There will be a 100' buffer between  $33^{rd}$  and a 150' buffer between the burn centiment pond. He will clear only enough land around the perimeter to install a 6' ft. There will be 2 and 3. The surface water will be taken in stillen basins that has a baffel in it, then the water will cross  $33^{rd}$  and follow Fore's property line and dump into the existing ditch. The distance to residential area is 900'. This project will pump 2 million gallons of water a day.

# Mr. Fore's plans for the park

open air pavilion fence will remain surface walking track landscaping

He will provide a Performance Bond to the city to guarantee this work will be performed.

He also stated he saved the city \$18 million. He was the only local company that bided on this project. The other company's bids were \$28 million and \$39 million.

# Questions from the floor:

Frank Hubiak, U. S. Army COE, asked the depth of the pit? Response: The depth of the pit will be 20', you will be able to walk all around before you get in deep water. It will be topsoil and grass to walk out to the pond.





Howard Page asked the depth of the natural water table. Response: 2-4'. All environment issues addressed to the Core of Engineers. It will take 3 to 4 years to complete the project, and at that time the property will be deeded to the City of Gulfport. The city has plans to use the area as a recreational park.

It was asked what will he (Mr. Fore) do with the remaining acreas? Response: The remaining 35 acres south of 33<sup>rd</sup>, and he emphasized that this is just a thought, but he's seen on the news that there's a great need for affordable housing in this area.

What material will go to the port? Response: All upland material will go to the port. Wetland material can't go to the port.

Rev. Collins asked the name of the project? Response: The "Harreld Pit"

Rep Fredericks asked how will the water get to Brickyard Bayou? Response: There's currently an elevation pipe by the railroad that's 25' with a difference of 9'. And with the difference he will connect at that point and redirect the water.

Chris Laganre asked has all permits been secured? Response: Currently has a permit from the COE and the permit from the DEQ is in limbo.

#### Permits

Ron Krizman stated the COE issued a permit to the city for expansion dirt to come from the uplands. They now will have to retract that letter and Fore has to explain that he can avoid using wetlands in this project. It was stated that the elevated dike 3' around the pit, then you are filling wetlands and need a permit. Mining permit was issued with conditions: local approval, other environmental approval and if the mining site is changed then the permit has to be modified. Mr. Fore needs to complete the water permit application. Permit with DEQ is conditioned upon completed application, public hearings and all appeals has to be addressed.

It was asked who oversees the project once all permits are acquired? Response: DEQ oversees everything in their permit, waste water and mining oversees their areas and the city will have to enforce safety.

Rep Fredericks asked who determines the value of the Performance Bond? Response: The bonding company determines the value of the bond depending on the work stated to be performed.

Meeting adjourned with prayer by Rev. Collins

August 18, 2003

# **Community Meeting**

On the above date, the surrounding community that will be affected by the "Harreld Pit" met to discuss the previous meeting held on August 8<sup>th</sup> when the proposed project was presented to the community representatives. The community unanimously voted to oppose the project because of the following concerns:

• Safety of the children. The park will be surrounded by 6 residential areas, an elementary school, and churches. The facility will not be upkept or manned by the city. The City of Gulfport by its own admission can't support the parks it currently has.

• The future of the community. The area will become a haven for crime because the park is wooded and isolated. (Ex. The "Clower Thornton Park" has become a crime haven and the residents are trying to get it closed.)

- Will cause flooding in the Meadow Park Addition to the City of Gulfport.
- Health hazards from the dust in the area, ie, allergies, asthma
- There's currently no infrastructure in the area.
- Concerned about the water quality after the destruction of the wetlands.

• The water will be redirected to Brickyard Bayou and the city is currently having a \$14 million buyout for some of the areas surrounded by Brickyard Bayou because of flooding.

• Six feet fence not adequate to secure the lake from children.





#### STATE OF MISSISSIPPI David Ronald Musgrove, Governor Mississippi Department of Environmental Quality Charles H. Chisolm, Executive Director

August 21, 2003

Mr. W. C. Fore W C Fore Trucking Inc, Harreld Pit PO Box 3058 Gulfport, Mississippi 39505

Dear Mr. Fore

Re: W C Fore Trucking Inc, Harreld Pit Harrison County Water Ref. No. MS0058912 (Revised Application)

This letter is to acknowledge receipt of your application on August 8, 2003. Within forty-five days after the date of receipt of the application, you will be notified either the submitted application is complete or of the major components required to complete the processing of your permit application.

If any of these actions involve construction activities, please notify us of your projected schedule for commencement of construction and completion of construction if this information is not already contained in the submitted application.

If you have any questions regarding the application or the permitting process, please contact Michelle Vinson at (601) 961-5171.

Sincerely,

Teresa Dennington Environmental Permits Division

cc:





#### August 21, 2003

Ms. Phillis Bourn, Principal 28<sup>th</sup> Street Elementary School 3810 34<sup>th</sup> Avenue Gulfport, Mississippi 39501

Dear Ms. Bourn:

#### Re: Facility Utilization Request Public Hearing

Pursuant to our telephone conversation of August 21, 2003, the Department of Environmental Quality (Department) requests the use of the school auditorium for the purpose of a public hearing to solicit comments from the public regarding a proposed project requiring environmental permits on Tuesday, September 30, 2003. The following items were discussed during our telephone conversation:

- 1. The public hearing is scheduled for Tuesday, September 30, 2003 at 7:00 P. M. Registration will begin at 6:00 P.M.
- 2. Department staff will have access to the school auditorium at 3:00 P.M.
- 3. The school will set-up 300 folding chairs on the auditorium floor.
- 4. The school will allow the Department to utilize the sound system in place in the auditorium.
- 5. The school will provide a table located in the foyer outside of the auditorium with seating for two persons.
- 6. The school will allow the Department to utilize the school podium which will be located on the main floor of the auditorium.
- 7. The school will provide two tables to be located on either side of the podium with seating for four.
- 8. The school will provide an additional table with seating to be located near the front of the auditorium for the court reporter.

Furthermore, the Department will require a minimum of four (4) microphones to be placed within the audience seating area. One microphone should be placed at the front of audience seating facing the podium. Once microphone should be placed in the center aisle near the middle of the seating area. The remaining two (2) microphones should be placed in the outside aisles placed near the middle of the seating area. Additionally, a microphone should be placed on the podium and one microphone on each of the tables located beside the podium.

Thank you for your assistance in this matter. If you have any questions please call this office at 601-961-5040 or you may discuss any concerns with Mr. Ross Williams.

Sincerely,

Michelle Viron

Michelle Vinson Environmental Permits Division



STATE OF MISSISSIPPI David Ronald Musgrove, Governor MISSISSIPPI DEPARTMENT OF ENVIRONMENTAL QUALITY CHARLES H. CHISOLM, EXECUTIVE DIRECTOR

#### MEMORANDUM

Date:	August 21, 2003
From:	Louis Lavallee Id
Through:	Chris Sanders
То:	Michelle Vinson
Subject:	Draft Permit for W. C. Fore, Harreld Pit Sand Washing and Storm Water Discharges Harrison County

Below are some comments and suggestions:

1. Outfall description is needed on page 2. You told me it was wash water and storm water.

2.  $BOD_5$ , COD and Oil & Grease may be inappropriate parameters. They should not be present and, therefore, an unreasonable expense for the permittee. The  $BOD_5$ , COD and Oil & Grease values may be low, yet the discharge impact receiving waters with high TSS and turbidity.

3. I would recommend adding turbidity monitoring of the discharge and stream at upstream and downstream locations. Limits in accordance with the State Water Quality Standards should be included. If the stream is already impaired for turbidity, stricter limits may be warranted.

4. Since you mentioned the receiving stream is impaired, I would suggest we require a nodischarge operation, if possible. Many mines operate in this manner.

Let me know if you have any questions. Thanks.

- AUG-12-2003 TUE 02:24	PM W RE TRUCKING INC.	FAX NO. 1040013	P. 01		
W. C. FORE TRUCKING, INC.					

P. O. Box 3058 . Gulfport, MS 39505 . (228) 863-1314 . fax (228) 864-0013

VIA FACEIMILE

August 12, 2005

State of Mississippi Office of the Governor P. O. Box 139 Jackson, Mississippi 39205

Fax 601-359-3741

Attention: Mr. Michael Boyd

Reference: Surface Mining Permit 03-021 Harreid Pit Gulfport, Harrison County, Mississippi

Dear Mike:

Pursuant to our telephone conversation this afternoon regarding the above captioned mining permit, attached for your review are the following documents.

- Letter foorm the City of Gulfport, Planning, dated August 4, 2003.
- Page 5 of a letter from Mr. Jerry Cain, dated July 30, 2003, namely item 23. · Copy of Supplementary Application for Case Review dated July 7, 2003. Copy of the motion of Councilman Savant, Gulfport City Council, to approve

If you have any questions, please do not hesitate to call our office.

Sincerely R. F. Gavin



(2002 60:23

AUG-12-2003 TUE 02:25 PM W

FAX NO. 2

10013

2 003

P. 02



"Where your ship comes in"

KEN COMBS Mayur

Jimmie Jenkins Councilmun. Ward One

Richard Rose Councilman, Ward Two

Ella Holmes-Hines Councilitoman. Ward Three

Kim & Savant Councilinan. Ward Four

Ricky Dombrowski Councilman. Wurd Five

Charles E. "Chuck" Teston Conncilinan. Ward Siz

**Billy Hewes** Councilman. Ward Seven

#### DEPARTMENT OF URBAN DEVELOPMENT

SANDY BAYLOR Director

Community/Economic Development Division 228-864-3657 Fax: 778-214-4187

Planning Division 228/868-5710 Fax: 778-868-5708

Building Code Services 228.868-5715 Fax: 228-868-5716

1410 24th Ave. Gulfport, MS 39501

P.O. Box 59 Sulfport. MS 39502

# CITY of GULFPORT

August 4, 2003

Mickey Bellande W. C. Fore Trucking, LLC 192 B Seal Ave Biloxi, MS 39530

TRUCKING INC.

RE: Case File Number: 0308ZB114 Mickey J. Bellande for W. C. Fore, LLC, property owner, requests Special Exception Use Permit to allow the extraction of sand (strip-mine) in a I-I district located on tax parcel number 0810L-01-004.000, 98.3 AC(C) THAT PART OF N 1039 FT OF NE1/4 OF NW1/4 LYING W OF RAIL-ROAD; ALSO THAT PART OF W1/2 OF NW1/4 LYING E OF 34TH AVE SEC 33-7-1 and tax parcel number 0810M-03 002, BEG AT N W COR OF S W 1/4 RUN E 25 FT TO REG TH RUN E 1829 FT S 378 FTW 1829 FT N 370 FT TO BEG PARCEL Containing 15.4 AC(C) SEC 33-07-11. (Located south of Washington Street, north of and adjacent to 33" Street, east of and adjacent to 34th Avenue and west of Highway 49

Dear Mr. Bellande,

This letter is to inform you that your application will not make the August Special Exception Hearings before the Zoning Board and Plauning Commission. A review of your application led us to this

- 1. Information provided by you was found to be incomplete after review i.e. the surface mining permit did not include the actual application and reclamation plans which are considered integral parts of the permit as stated in permit number P03-021.
- 2. It was discovered "All necessary permits" were not obtained as specified in the City Council motion allowing the mine to operate. This was confirmed via a letter from DEQ dated July 30, 2003.

Our office and all response agencies (Public works, Engineering, etc) will continue to review your submittal since you are in the process of

FAX NO. 2 0013

P. 03

securing the required permits but retain the sight to return your application to you if this is not completed in a timely manner.

If you need any further assistance please contact me at 228-868-5710.

### Respectfully,

Department of Urban Planning, Planning Division

Kel Jackson Planner I

Enclosure

CC Sandy Baylor Kay Eaton Ronald Jones Bill Powell, City Engineer Kris Riemann, Public works City attorney's office W.C. Fore

10013

P. 04

Furthermore, if W.C. Fore Trucking, Inc., believes that the currently proposed planting frequency is adequate, please provide a narrative explanation that supports the current planting frequency. However, mulching of the site is a necessary activity for the establishment of vegetative cover and must be included in the planting proposal for this site.

- 21. W.C. Fore Trucking, Inc., has indicated that the cost of reclamation for this site is \$300.00 per acre. The Geology Regulations require a minimum bond of \$500.00 per acre. Although W.C. Fore Trucking, Inc., has provided an adequate bond for this mining site above the \$500.00 per acre requirement, please update the cost of reclamation listed to reflect compliance with the established regulations.
- 22. Geology requires the re-submittal of a scaled site map. The site map should include the mining permit boundary (all impacted areas as identified in Item #18 above), the mining/excavation acreage, north direction arrow, and all other pertinent information related to the development of this proposed mining site. The site map submitted should match all other map/drawing submittals to other offices of the Department.

23. Please provide a copy of the issued or executed special exceptions and other required City of

24. Since the original application to Geology for a surface mining permit was submitted, the applicant has made changes in the mining and reclamation plans, the location of the pit, and the acreage affected. Because of these proposed changes, the surface mining permit issued by Geology will have to be presented to the Permit Board for modification and reissuance. Pursuant to the Geology regulations, a modification fee of \$50.00 is required for any modification or reissuance of a surface mining permit.

### From the Water Quality Management Branch:

25. The Water Quality Management Branch staff has discussed the proposed project as currently presented with the Mobile District Corps of Engineers (COE). Based on this discussion, the COE has confirmed that a Section 404 (Dredge and Fill) permit is not required. Therefore, a Section 401 Water Quality Certification from the Department is not required. However, the Department is concerned about the relationship of your project to the State Port at Gulfport expansion project. The Port project's Section 404 Permit only allows for fill material from an upland source. The Mobile COF has written Mr. John Webb of the Mississippi State Port Authority (and provided you a copy dated July 22, 2003) regarding this issue. The COE advises that if additional wetlands impacts are proposed by the Port expansion, a re-evaluation of the project will be required. This would result in a modification of the COE permit to the State Port, including wetlands mitigation, and therefore, a delay in implementation of the project.

The required process for the issuance of an individual NPDES such as this involves an application review for completeness as well as a review for technical deficiencies in the information provided. The Department has conducted both the completeness and technical review and the comments outlined above are a result of those reviews. Once the application for permit issuance is deemed

18002 PER20030001

- AUG-12-2003 TUE 02:26 PM W	E TRUCKING INC. FAX I	NO. 2 0013 P. 05
*	CITY OF GULFPORT Urban Development - Planning Divis (228) 368-5710 1410 24th Avenue, Room 206 Gulfport, MS 39501	Case Date
1 TUDE OD C	APPLICATION FOR CASE REVI GENERAL APPLICATION	Saft
I. TYPE OF CASE (MARK AI.I. TH	AT APPLY):	
() ZONING- MAP AMENDMENT () ZONING- TEXT AMENDMENT () SPRCIAL EXCEPTION USE () VARIANCE () PLANNING COMMISSION APPRO () HOME OCCUPATION	() OTHER	NERAL PLAN NAL PLAT
I. ADVALOREM TAX PARCEL NUR (Parcel Number available from Horrison		
ILGENERAL LOCATION OF PROPI	ERTY INVOLVED: SOUTH BY	33rd STREET, WEST BY 34th
ALENDE, LAST BY CSX RAIL	LROAD, NORTH BY RESIDE	NTTAT
ADDRESS OF PROPERTY INVOL	VED: VACANT_LUT	
Lot, Blockand	d Subdivision SEP PLOT PI	Г. Э. Nr
IV. GENERAL DESCRIPTION OF RE( (If necessary, sumch a separate piece of pa	QUEST: aper detailing the purpose of the request	il)
WE ARE REQUESTING A SPI	ECIAL EXCEPTION TO THE	PROPERTY FOR THE PURPOSE
DE BUILDING A DEDICATED	) PARK AND LAKE	THE FURPONE
V. REQUIRED ATTACHMENTS:	·	
E. PROOF OF OWNERSHI F. IF APPLICABLE, PROC	INI PROPERTY OWNERS stances/dimensiona, buildings, property YABLE TO THE CITY OF GULFFOR IP (COPY OF DEED(S)) OF OF AUTHORITY TO ACT AS AN	T IN THE AMOUNT OF SLOGA
VL OWNERSHIP AND CERTIFICATION	N:	
I hereby certify that I have read attachments are true and correct. ordinances and state lows Fills	d and understand this application an I also certify that I agree to comply w iy, I certify that I am the owner of th owner's agent for herein described requ	ILA QUI QUIDUCADIE FINI ANDAN

DE OPORE ( PRESIDENT )	NAME OF AGENT (PRINT)
1292 CRESOTE RD.	192 B BEAL AVE
SULFPORT, MISS	BILOXI, MISS 39530 CITY STATE ZD
06 0025 363-1314 NE#(H) PHONE #(W)	297-0090 863-1314 MIXINE # (H) PHONE # (MA

SIGNATURE OF OWNER (IF APPLICABLE)

17-7-2003 \$50 00 PEE PAID 7-7-03 17

AUG-12-2003 TUE 02:20 PM W RE TRUCKING INC.

P. 00

| |-

r

P. 2

Councilman Savant moved to authorize administration to proceed with negotiations and allow W. C. Fore Tracking. Inc. to start mining of sund after obtaining the necessary permits. The motion was duly seconded by Councilman Jenkins and put to the following vote:

YEAS: Jenkins Savant Hewes Noimes-Hines

<u>ABSENT:</u> Dombruwski Rose Teston <u>NAYS:</u> Noue

Whereupon the President declared the motion carried,





STATE OF MISSISSIPPI DAVID RONALD MUSGROVE, GOVERNOR MISSISSIPPI DEPARTMENT OF ENVIRONMENTAL QUALITY CHARLES H. CHISOLM, EXECUTIVE DIRECTOR

#### July 30, 2003

Mr. W. C. Fore, President W. C. Fore Trucking Inc. Post Office Box 3058 Gulfport, Mississippi 39505

Dear Mr. Fore:

Re: W. C. Fore Trucking Inc., Harreld Pit Harrison County Water Ref. No. MS0058912

The Department of Environmental Quality (Department) Environmental Permits Division (EPD) staff has reviewed your applications for coverage under the Mining Storm Water Discharge National Pollutant Discharge Elimination System (NPDES) General Permit and an individual NPDES permit for the discharge of process wastewater. Additionally, EPD staff has completed a review of your response to a Letter of Deficiency (LOD) issued by the Department on June 26, 2003. EPD has met internally with other Department divisions associated with this project; therefore, the following comments incorporate the regulatory requirements for permit issuance managed by the Environmental Permits Division, the Office of Geology, and the Water Quality Management Branch and represent a full review of the proposed project. The Department does not anticipate issuing any additional letters of deficiency regarding the currently proposed project, unless your response to the issues outlined herein requires further clarification.

The Department is aware of recent conversations between the Mobile District Corps of Engineers (COE) and W. C. Fore Trucking, Inc., regarding the avoidance of the wetlands located within the planned excavation area to address the COE concerns regarding the Port expansion project. Please be aware that any change in the proposed operations or project footprint currently on file with the Department, resulting in a modification of the project currently being considered by the Department for permit issuance, may result in an additional LOD to address the proposed modifications. Furthermore, regardless of whether a COE 404, Dredge and Fill permit is required by the COE, the Department has concerns regarding the protection of the wetlands and secondary adverse impacts to those wetlands on site, which must be adequately addressed prior to completing the permitting process.

18002 PER20030001

Department comments are separated into the distinct office, division or branch from which the issue originated. Your response should be detailed and address every aspect of the offered comment. The comments may be related to completeness of the application or technical aspects of the required information.

Environmental Permits Division:

- 1. EPA Form 1 and Form 2D require the signature of a responsible official. A duly authorized representative signature is not acceptable as established by Chapter 1, Section II.C.1.a of the Mississippi Wastewater Regulations and 40 CFR 122.22(a)(1). Therefore, please complete and have the appropriate responsible official sign the enclosed Form 1 and Form 2D. The responsible official may be the president or vice-president of the company.
- 2. Section VII of EPA Form 1 requires the Standard Industrial Classification (SIC) Codes for the company and facility. Please add SIC code 1442 as a secondary code to represent the mining operation proposed at this location.
- 3. Section VIII of EPA Form 1 requires the name, as it is legally referred to, of the company or firm that operates the proposed facility. Please provide the full business name "W. C. Fore Trucking, Inc." in this section.
- 4. Section XI of EPA Form 1 requires the submittal of a topographic map that includes the following:
  - a. the area extending at least one (1) mile from the property boundary;
  - b. the legal boundaries of the property;
  - c. the boundaries of the mining operation;
  - d. location of the sedimentation/retention basin;
  - e. the process water discharge point to the receiving stream;
  - f. the route the discharged process water will flow from the basin to the discharge point.
- 5. Section I of EPA Form 2D requires the latitude and longitude of the discharge point. If the information provided does not refer to the discharge point from pipe to receiving stream, please provide that latitude and longitude.
- 6. Section III.A of EPA Form 2D requires the expected amount of process water to be discharged from each outfall. The values provided do not appear to include storm water. Please include the expected storm water to be collected and discharged from the basin. If you expect the amount from storm water to be negligible, please indicate that in this section.
- Section III.B of EPA Form 2D requires a line drawing of the facility and proposed operations. This line drawing should include the route taken by water in the proposed facility from intake to discharge. The drawing should also include all sources of wastewater including process/production areas, and storm water run-on/run-off.

18002 PER20030001

- 2 -

The following comments refer to your response of July 7, 2003, to the LOD issued June 26, 2003:

- 8. Based on your response regarding the proposed location of the sedimentation/retention basin and the associated outfall/discharge point, a pipe will be installed from the basin to the receiving stream, an existing ditch located east of the railroad and south of your property. The installation of the pipe appears to involve the burrowing of the pipe under two (2) public roads. Please provide a copy of an authorization for this proposed activity from the City of Gulfport. Furthermore, it appears that this will also impact the railroad and/or the associated right-of-way. Please provide a copy of an authorization from the railroad owner for the proposed activity.
- 9. EPD staff requested that W.C. Fore Trucking acknowledge and accept the required buffer distances from the perennial stream located on this property. As indicated in the LOD issued June 26, 2003, this perennial stream runs first south to north and thence east to west, bisecting your property, including the proposed mining area, as determined by a review of the topographic map for this area. According to your response, the perennial stream runs east to west and is located north of the mining area in its entirety. Please provide a stream mapping report as prepared and certified by an independent consultant, such as a wetlands consultant, that indicates the actual location and flow direction of the perennial stream. Enclosed please find a copy of the topographic map that indicates the location of the stream for your information and review.
- 10. Your response indicated that an 8-inch (8") submersible pump will be utilized to maintain a low fluid level in the mining area so that a track hoe may be utilized for the mining method of operation. Please provide the manufacturer details related to the pump proposed, specifically the pumping rate.
- 11. Based on the scale provided on the survey map, the sedimentation basin does not meet the 150 foot buffer requirement on the southern edge. The measurement is made from the outer edge of the basin to the property line. Please confirm that the basin will be designed/constructed such that the 150-foot buffer requirement will be complied with or provide a letter of authorization for a reduction to the buffer distance from the City of Gulfport.
- 12. A review of the revised Storm Water Pollution Prevention Plan (SWPPP) states: "Storm water shall drain from the site through existing natural watercourses." The SWPPP also states: "The receiving waters will be Brickyard Bayou to the south of the project." Furthermore, you have indicated that all wastewaters will be collected and discharged to Brickyard Bayou. But "existing natural watercourses" will, apparently, flow to Turkey Creek. As indicated in the previous LOD, Turkey Creek is on the 303(d) list as an impaired waterbody. Therefore, the SWPPP should be updated and the management of all storm water originating from disturbed areas modified to address more adequately the prevention of adverse impacts to Turkey Creek.
- 13. The submitted SWPPP does not indicate anticipated storm water flow direction/patterns, storm water control methods, control method implementation schedule specific to the operation of this site, installation methods, and planned location of said control methods. The nature of this site requires the SWPPP to be very specific when addressing these issues. Furthermore, the scaled site map provided does not include the planned control methods or planned locations of the

18002 PER20030001

control methods. Please revise the SWPPP and site map to address these issues. Again, because of the number of environmental concerns at this location, it is necessary that the SWPPP be very specific in addressing storm water control and groundwater flow control.

14. The final receiving stream for the anticipated wastewater is Bernard Bayou. A Total Maximum Daily Load study has been completed for this receiving stream. While the proposed discharge does not, apparently, have an immediate impact to Bernard Bayou, the confluence between Brickyard Bayou and Bernard Bayou may be impacted. Therefore, W.C. Fore Trucking, Inc., may be required to sample the groundwater and analyze the same for certain metals and/or toxics to ensure no further adverse impacts to Bernard Bayou. The Department will endeavor to complete this aspect of the permit review process in the very near future and provide you with guidance related to this possible groundwater sampling and analysis.

The following comments are related to the permit and associated application from the Office of Geology (Geology):

- 15. Geology staff has indicated that the proposed method of operation outlined in the surface mining application (open pit) does not appear to be a manageable operation method for this site because of the depth of the mining operation and the expected level of groundwater. Please address the planned method of operation for the proposed site. An adequate response may be similar to your response to Item #10 above.
- 16. Geology regulations require a 100-foot buffer distance between mining operations and any public road. The buffer zone distance is measured from the property boundary to the outer edge of the road right-of-way. Please confirm that the required buffer distance will be met or provide a letter from the City of Gulfport allowing a reduced buffer distance.
- 17. Geology regulations require a 300-foot buffer distance between the property and all occupied dwellings. An occupied dwelling is a dwelling occupied on a consistent basis by someone other than the permit applicant. Please confirm that the site complies with this criteria and that all dwellings that meet the aforementioned definition are considered.
- 18. Please provide the total acreage to be disturbed or otherwise impacted by the proposed mining operation. This acreage should include, but is not limited to, wastewater control measures, storage areas, stockpile areas, equipment staging areas, excavation areas, sedimentation/retention basin, and all site security measures to be installed. Please be aware that the aforementioned activities cannot be planned within the required buffer zones as established by the Geology Regulations. Please also provide the exact acreage to be mined and/or excavated.
- 19. Please provide an updated reclamation plan. This plan should detail the final planned condition of the excavated areas as well as the surrounding impacted areas. Please ensure that no high-walls are intended for the site and that the maximum slope of the banks and bed of the planned lake/pond is no greater than 3:1.
- 20. Currently, the planting frequency is once/year. Based on the information currently available regarding this proposed site, this frequency appears to be inadequate. Please increase the planting frequency and include a mulching rate during the planting and maintenance of the area. 18002 PER20030001

Furthermore, if W.C. Fore Trucking, Inc., believes that the currently proposed planting frequency is adequate, please provide a narrative explanation that supports the current planting frequency. However, mulching of the site is a necessary activity for the establishment of vegetative cover and must be included in the planting proposal for this site.

- 21. W.C. Fore Trucking, Inc., has indicated that the cost of reclamation for this site is \$300.00 per acre. The Geology Regulations require a minimum bond of \$500.00 per acre. Although W.C. Fore Trucking, Inc., has provided an adequate bond for this mining site above the \$500.00 per acre requirement, please update the cost of reclamation listed to reflect compliance with the established regulations.
- 22. Geology requires the re-submittal of a scaled site map. The site map should include the mining permit boundary (all impacted areas as identified in Item #18 above), the mining/excavation acreage, north direction arrow, and all other pertinent information related to the development of this proposed mining site. The site map submitted should match all other map/drawing submittals to other offices of the Department.
- 23. Please provide a copy of the issued or executed special exceptions and other required City of Gulfport permits.
- 24. Since the original application to Geology for a surface mining permit was submitted, the applicant has made changes in the mining and reclamation plans, the location of the pit, and the acreage affected. Because of these proposed changes, the surface mining permit issued by Geology will have to be presented to the Permit Board for modification and reissuance. Pursuant to the Geology regulations, a modification fee of \$50.00 is required for any modification or reissuance of a surface mining permit.

From the Water Quality Management Branch:

25. The Water Quality Management Branch staff has discussed the proposed project as currently presented with the Mobile District Corps of Engineers (COE). Based on this discussion, the COE has confirmed that a Section 404 (Dredge and Fill) permit is not required. Therefore, a Section 401 Water Quality Certification from the Department is not required. However, the Department is concerned about the relationship of your project to the State Port at Gulfport expansion project. The Port project's Section 404 Permit only allows for fill material from an upland source. The Mobile COE has written Mr. John Webb of the Mississippi State Port Authority (and provided you a copy dated July 22, 2003) regarding this issue. The COE advises that if additional wetlands impacts are proposed by the Port expansion, a re-evaluation of the project will be required. This would result in a modification of the COE permit to the State Port, including wetlands mitigation, and therefore, a delay in implementation of the project.

The required process for the issuance of an individual NPDES such as this involves an application review for completeness as well as a review for technical deficiencies in the information provided. The Department has conducted both the completeness and technical review and the comments outlined above are a result of those reviews. Once the application for permit issuance is deemed

18002 PER20030001





complete and technically correct, a draft permit and permit rationale will be prepared by EPD staff. You will have the opportunity to review this draft permit and rationale. Once your review is complete, the Department will provide the Environmental Protection Agency (EPA) with a copy of the proposed permit and rationale. The EPA must accept the draft permit and the requirements therein. The EPA has a minimum of thirty days to review the draft permit. Upon EPA approval of the draft permit, the Department will issue a 30-day Notice of Public Hearing to solicit comments regarding the proposed project and permit from the general public, prior to preparing any recommendation for the Mississippi Environmental Quality Permit Board (Permit Board). All comments received during the public comment period or the public hearing will be considered by Department staff, and modifications made to the draft permit as necessary will be completed, prior to presentation to the Permit Board. Please be aware that mining operations cannot be initiated until all required permits have been issued.

As you have been previously informed, an evidentiary hearing has been requested related to the mining permit issued to W.C. Fore Trucking, Inc. The requested hearing will not be scheduled until the Permit Board has acted on the NPDES application currently under review. Any evidentiary hearings necessary at that time concerning this project then will be consolidated into one formal hearing.

Please be aware that the Department does not intend to present this application for Permit Board consideration until such time as all local government approvals, variances and/or exceptions have been issued.

If you have any questions regarding the application or the permitting process, please contact Michelle Vinson of my staff at 601-961-5040.

Sincerely,

Jerry W. Cain, P.E., DEE Chief, Environmental Permits Division

cc: Kelvin Jackson, City of Gulfport Ken McCarley, Office of Geology Robert Seyfarth, Water Quality Management Branch

18002 PER20030001

WC Fore Trucking Company, Inc. July 22, 2003

r

5/13/03 – The Office of Geology issues Public Notice #1454 for a 55.53 acre mining site to a depth of 25 feet indicating WC Fore Trucking as the applicant.

The application submitted to the Office of Geology indicates:

- Site located in Section 33, Township 7 South, Range 11 West, Harrison County
- Open pit mining operation
- 53.6 total mined acreage producing 50,000 tons/year of dirt/sand
- Settling ponds will be used to control erosion
- Mined area to be reclaimed through grass establishment on pile without highwalls
- Topo map indicates wetlands on-site.

5/14/03 - Geology and Fore notified to the required MNOI coverage by EPD

5/14.03 - EPD received generic SWPPP from Fore by fax. SWPPP included:

- Construction of berms
- Construction of sedimentation basins
- Construction of diversion dikes
- Sedimentation basin to be located on northern boundary
- Indicated a pond/lake at mining completion

5/14/03 – WQMB indicates a 401 Certification not required based on determination made by Corps of Engineers (COE).

5/23/03 - EPD receives NOI for mining stormwater coverage.

- 6/3/03 Geology issues mining permit.
- 6/13/03 COE issues determination. COE determination included:
  - 45 acres to be mined
  - 42% of the 85 acre property is wetland
  - 404 not required provided wetland is excavated and all material removed is deposited in upland area and confined
  - all remaining wetlands will be avoided
  - all clearing activities will be done without the use of heavy equipment
- 6/18/03 Geology permit appealed.
- 6/18/03 SRO conducted inspection. Inspection indicates the following:
  - Stormwater discharge to Turkey Creek (303d)
  - Stormwater discharge to Brickyard Bayou
  - Discharge flows through residential areas.

• Perennial stream bisects the mining area.

6/19/03 – Inspection by WQMB indicates some land clearing by heavy equipment (apparently). Wetland impact not determined.

- 6/24/03 DEQ Legal responds to request for evidentiary hearing.
- 6/26/03 EPD issues a letter of deficiency to Fore.

£

- 7/7/07 EPD staff conducts site inspection and meets with Fore Trucking.
- 7/7/03 Fore submits response to LOD. Response includes:
  - Sedimentation basin in southeast corner meeting 150 foot buffer requirement.
  - Outfall pipe will be 18 inch HPDE
  - Site perimeter will be secured by chain link fence
  - No dredging operations
  - Indicates that perennial stream does not run through mining area.
  - 55.5 acres to be mined
  - Construction of chain link fence around site.
  - Mining operations to be south to north 1/3 of the area at a time
  - Berms to be constructed around mining area to control run-on
  - Diversion dikes to be constructed around mining area to control run-on
  - Site will be converted to lake and deeded to City of Gulfport
  - Letter from Covington and Associates to COE indicating 40 acres to be mined and avoiding 35 acres of wetlands
- 7/10/03 Fore submitted surveys of the area
- 7/14/03 Fore submitted NPDES Application





July 21, 2003

Billy Warden:

I received this packet of information this morning from the City of Gulfport; this copy is for your files. It documents their efforts to obtain the information they need from W. C. Fore for his Special Exception approval for the proposed surface mine in the city. Included is a map of the proposed route of the port connector road that would pass through part of the site. I first heard about this road in a telephone conversation with Kelvin Jackson of Gulfport last week.

I looked at the site from 34<sup>th</sup> Avenue and from 33<sup>rd</sup> Street on Saturday, July 19. The site is wooded, but not thickly, with pine trees up to about 30-40 feet and thick undergrowth. Two access "roads" have been cleared into the site from 33<sup>rd</sup> Street on the south. I did not go into the site to determine their extent. The area is sparsely developed with industrial buildings and some houses. The building close to the proposed sedimentation ponds at the southeast corner of the site is a trucking company and warehouse.

There is a roadbed cleared through the undeveloped land south of the site that runs three or four blocks north-south. It might be part of Mr. Fore's plan to use this route to the south with the trucks, with a zig-zag to 30<sup>th</sup> Avenue, which is a designated truck route that runs directly to the west pier of the Port of Gulfport.

Michael B. E. Bograd MDEQ Office of Geology



"Where your ship comes in"

KEN COMBS Mayor

Jimmie Jenkins Councilman, Ward One

Richard Rose Councilman, Ward Two

Ella Holmes-Hines Councilwoman, Ward Three

Kim B. Savant Councilman, Ward Four

Ricky Dombrowski Councilman, Ward Five

Charles E. "Chuck" Teston Councilman, Ward Six

Billy Hewes Councilman, Ward Seven

#### DEPARTMENT OF URBAN DEVELOPMENT

SANDY BAYLOR Director

Community/Economic Development Division 228-864-5657 Fax: 228-214-4487

Planning Division 228/868-5710 Fax: 228-868-5708

Building Code Services 228-868-5715 Fax: 228-868-5716

1410 24th Ave. Gulfport, MS 39501

P.O. Box 59 Gulfport, MS 39502





July 11, 2003

Mike Bograd Mississippi Office of Geology Post Office Box 20307 Jackson, MS 39289

Dear Mr. Bograd,

On July 7, 2003, Mr. Mickey Bellande turned in an application for Special Exception approval for his proposed development of a strip mine in side of the City of Gulfport. This was a major step in getting local approval for his proposed development. When I spoke to you last, we both were concerned that all the appropriate local, state, and federal required permits were not obtained as stipulated by Gulfport's City Council and the DEQ permit issued by your office.

Mr. Ray Eaton, the Planning Administrator for the City of Gulfport, and I reviewed the submitted application for Special Exception approval. We had several concerns, which prompted our call to your office for assistance in resolving the matter. I was present during your telephone conversation with Mr. Eaton when you mentioned your efforts to co-ordinate the many different requirements from the myriad of response agencies. Enclosed are two letters addressed to Mr. Mickey Bellande requesting an application for Special Exception approval and detailing the requirements for application for Special Exception approval. A copy of a MDOT map detailing the preferred alternate route for the connector road to the port is enclosed also. Mr. Eaton and I hope these letters will help in your efforts.

Please contact me at 228-868-5710 if you have any questions or if you come across something you think may help us. Thank you for all your help.

Respectfully, Department of Urban Planning, Planning Division

Kelvin L. Jackson Planner I Encl. CC Sandy Baylor Ray Eaton Ronald Jones



"Where your ship comes in"

KEN COMBS Mayor

Jimmie Jenkins Councilman, Ward One

Richard Rose Councilman, Ward Two

Ella Holmes-Hines Councilwoman, Ward Three

Kim B. Savant Councilman, Ward Four

Ricky Dombrowski Councilman, Ward Five

Charles E. "Chuck" Teston Councilman, Ward Six

Billy Hewes Councilman, Ward Seven

#### DEPARTMENT OF URBAN DEVELOPMENT

SANDY BAYLOR Director

Community/Economic Development Division 228-864-5657 Fax: 228-214-4487

Planning Division 228/868-5710 Fax: 228-868-5708

Building Code Services 228-868-5715 Fax: 228-868-5716

1410 24th Ave. Gulfport. MS 39501

P.O. Box 59 Gulfport, MS 39502





July 2, 2003

Mickey Bellande 192 B Seal Ave Biloxi, MS 39530

Dear Mr. Bellande,

On May 16, 2003, we met to discuss your Map Amendment application. When that meeting ended, I mentioned your sand mining operation on 34<sup>th</sup> Ave, pointing out to you that the City Council approval of the project was contingent on you securing the required permits. This applies to appropriate local, state, and federal permits. A Special Exception approval is the first step in the approval process for any mining activity.

You were given an application for Special Exception approval with a deadline of June 3, 2003, for the July group of hearings. We discussed your plans to start expeditiously. I am concerned that we did not receive your application. That fact seriously delays your plans. We need this time to review the application and meet the publication deadlines prescribed by the zoning ordinance. The next deadline for the Special Exception approval is rapidly approaching. That date is July 8, 2003.

Since we last met, we have had two other discussions about the application for Special Exception approval; the last one was June 23, 2003. You stated your employer's position. Please keep in mind that the City Council's approval of the project was contingent on you securing the required permits. The required local permits included Special Exception approval and a tree permit. I have enclosed a copy of the chart of permitted uses as well as relevant sections of the Tree Protection section of the City of Gulfport's Code of ordinance.

On June 30, 2003 I talk to Mike Bograd at Mississippi Department of Environmental Quality. Mr. Bograd informed me that you were awarded a DEQ permit for surface mining. He pointed out that your DEQ Permit is contingent on you securing the required permits. I also contacted the Department of Marine resources on that same day and was informed that you only filed a letter of intent. Although the property is located in an Uplands area, three of the five soil types (Ponzer, Plummer, and Atmore) on the site are hydric soils indicative





of wetlands. These soil types force the application of a DMR permit and may force the Army Corps to revisit your approval as well.

If you need any further assistance please contact me at 228-868-5710. Your submittal will assist us in trying to accommodate your case and time table as soon as legally possible.

Respectfully,

Department of Urban Planning, Planning Division

Kelvin L. Jačkson Planner I Encl. CC Sandy Baylor Ray Eaton Ronald Jones W.C. Fore



"Where your ship comes in"

KEN COMBS Mayor

Jimmie Jenkins Councilman, Ward One

Richard Rose Councilman, Ward Two

Ella Holmes-Hines Councilwoman, Ward Three

Kim B. Savant Councilman, Ward Four

Ricky Dombrowski Councilman, Ward Five

Charles E. "Chuck" Teston Councilman, Ward Six

Billy Hewes Councilman, Ward Seven

#### DEPARTMENT OF URBAN DEVELOPMENT

SANDY BAYLOR Director

Community/Economic Development Division 228-864-5657 Fax: 228-214-4487

Planning Division 228/868-5710 Fax: 228-868-5708

Building Code Services 228-868-5715 Fax: 228-868-5716

1410 24th Ave. Gulfport, MS 39501

P.O. Box 59 Gulfport, MS 39502



July 9, 2003

Mickey Bellande 192 B Seal Ave Biloxi, MS 39530

Dear Mr. Bellande,

Thank you for your quick response to my July 2, 2003 letter. When you called on July 7, 2003 you acknowledged that you did not have every thing but wanted turn in as much as possible. Your expression of a willingness to work and obtain all appropriate local, state, and federal required permits was greatly received. I sent via facsimile the section detailing what the ordinance requires for Special Exception approval.

On July 7, 2003, we met to discuss your Special Exception application as you submitted. You gave this office proof of ownership; proof of authority; site plan and payment. In return, you received a copy of you cover sheet with the words "need to turn in supplemental application." You agreed to this quite readily.

This should included:

- We need copies of all appropriate local, state, and federal required permits with their respective conditions on file as called for by the City Council.
- Section VIII (A)(2)(c) requires a site plan, drawn to scale, showing the location and dimensions of existing and proposed structures with supporting open facilities, the ground area to be maintained for the proposed structure or structures.
- Section VIII (B)(2)(b)(4) requirements with close attention being paid to ingress and egress, circulation, and parking to name a few of the requirements. You received this section via facsimile.
- Fencing as we discussed in the context of site security.
- Verification that you contacted and received approval for any roads, drainage, etc. from public works and City Engineering. This along with permits must be accomplished before any work activity begins.

This information submittal will aid you in applying for the various permits you will need.

It is now understood that this Special Exception application <u>solely</u> applies to the Strip Mining activity. The recreation portion of the overall project will be accomplished at a later time through another permit process. This would involve a zoning change and Planning Commission Approval.

The required supplemental application information requested herein must be submitted to this office by July 21, 2003. If this is not met, you will be rescheduled for the September meetings. If you do not meet the deadline for the September Meetings August 5, 2003. You will need to reapply.

If you need any further assistance please contact me at 228-868-5710.

Respectfully, Department of Urban Planning, Planning Division

Kelvin L. Jackson Planner I Encl. CC Sandy Baylor Ray Eaton Ronald Jones W.C. Fore

÷

1.1.1

-

....

.1

.

12.

14

15



"Where your ship comes in"

KEN COMBS Mayor

Jimmie Jenkins Councilman, Ward One

Richard Rose Councilman, Ward Two

Ella Holmes-Hines Councilwoman, Ward Three

Kim B. Savant Councilman, Ward Four

Ricky Dombrowski Councilman, Ward Five

Charles E. "Chuck" Teston Councilman, Ward Six

Billy Hewes Councilman, Ward Seven

DEPARTMENT OF URBAN DEVELOPMENT

> SANDY BAYLOR Director

Community/Economic Development Division 228-864-5657 Fax: 228-214-4487

Planning Division 228/868-5710 Fax: 228-868-5708

Building Code Services 228-868-5715 Fax: 228-868-5716

1410 24th Ave. Gulfport, MS 39501

P.O. Box 59 Gulfport, MS 39502

# CITY of GULFPORT

December 19, 2003



Mr. W. C. Fore W. C. Fore Trucking P. O. Box 3058 Gulfport, MS 39505

Re: Sand Mine Project, 33<sup>rd</sup> Street Impact on Floodplain and Base Flood Elevation of Brickyard Bayou

Dear Mr. Fore:

You currently have an application of file under consideration by the Department of Environmental Quality. After inquiries from DEQ, Mississippi Emergency Management Agency and consultation with Department of Homeland Security, FEMA Region IV, as the floodplain coordinator for the City of Gulfport, a professional judgement will need to be rendered by a professional engineer stating that the project will not have any effect on the floodplain elevation and will not cause any additional flooding in that drainage basin i.e. Brickyard Bayou. Documentation and supporting data must be submitted as well.

If you have any questions or comments, you may contact this office at 228-868-5715.

Sincerely,

ł

Ronald R. Jones, CBO Building Official/Floodplain Coordinator





\*

December 19, 2003

Mr. W. C. Fore W. C. Fore Trucking P. O. Box 3058 Gulfport, MS 39505

Re: Sand Mine Project, 33<sup>rd</sup> Street Impact on Floodplain and Base Flood Elevation of Brickyard Bayou

Dear Mr. Fore:

You currently have an application on file under consideration by the Department of Environmental Quality. After inquiries from DEQ, Mississippi Emergency Management Agency and consultation with Department of Homeland Security, FEMA Region IV, as the floodplain coordinator for the City of Gulfport, a professional judgement will need to be rendered by a professional engineer stating that the project will not have any effect on the floodplain elevation and will not cause any additional flooding in that drainage basin i.e. Brickyard Bayou. Documentation and supporting data must be submitted as well.

If you have any questions or comments, you may contact this office at 228-868-5715.

Sincerely,

Ronald R. Jones, CBO Building Official/Floodplain Coordinator





P. O. Box 3058 • Gulfport, MS 39505 • (228) 863-1314 • fax (228) 864-0013

October 9, 2003

Mississippi Department of Environmental Quality Office of Pollution Control Post Office Box 10385 Jackson, Mississippi 39289-0385

Attention: Mr. Jerry W. Cain, PE

#### Reference: Surface Mining Permit Number 03-021 Harreld Pit, 55.5 Acres, Harrison County, Mississippi

MECEIVEL OCI 14 2003

Dear Mr. Cain,

Pursuant to the various comments that were made during the public meeting held by the DEQ on September 30, 2003, the following is being offered in repudiation.

- There will be no pumped water discharge from the mining pit during the periods of a hurricane.
- Our Transportation Plan outlines that our delivery units will not travel any streets in the North Gulfport community. Part of our haul route includes 26<sup>th</sup> Avenue. There are no businesses on 26<sup>th</sup> Street. Our haul route also includes 28<sup>th</sup> Street and 30<sup>th</sup> Avenue. These roadways are part of truck route system in Gulfport. There are a few residences and businesses along 30<sup>th</sup> Avenue.
- A water truck, dedicated to the mining site, with a pump and five discharge nozzles, for dust control will minimize the dust generated by our mining and trucking activities. The only dirt road that will be traveled by our delivery units is the on-site haul road.
- Our hours of operation shall be:
  - Monday through Friday 6:00 am to 5:00 pm.
  - Saturday
     Sunday

- 7:00 am to noon.
- Sunday:
- No hauling

Also attached, for your information is a copy of a drawing depicting the cross-sections of the unnamed outfall ditch to the South, maintained by the City of Gulfport.

If you have any questions at all, please do not hesitate to call our office.

Sincerely,

W. C. Fore Non President

Encl: As-Noted

, \* ANE CANTER

## TRANSPORTATION PLAN

For Use With The Surface Mining Pit Known As

Harreld Pit S33, T7S, R11W 33<sup>rd</sup> Street And 34<sup>th</sup> Avenue Gulfport,

Harrison County,

Mississippi

UCI 1 4 2003 MDEQ

W. C. Fore Trucking, Inc. Post Office Box 3058 Gulfport, MS 39505 (228) 863-1314

#### **INTRODUCTION**

This document is the Transportation Plan for W. C. Fore Trucking, Inc., Post Office Box 3058, Gulfport, Mississippi 39505, for the surface (sand) mining pit known as **"Harreld Pit**", a 48.3-acre site located at 33<sup>rd</sup> Street and 34<sup>th</sup> Avenue in Gulfport, Harrison County, Mississippi.

#### **OBJECTIVE**

The Purpose of this Transportation Plan is to meet the trucking regulations of the State of Mississippi, City of Gulfport, Mississippi and the safety of; the motoring public, the public in general and for other traffic related activities associated with this surface mining operation for sand and it's safe delivery to the Mississippi State Port at Gulfport.

### General Requirements

This Traffic Control Plan consists of certain major activities and controls appropriate for surface mining activities.

A stabilized construction entrance shall be installed on 33<sup>rd</sup> Street for ingress and egress of all construction traffic. The use of this crushed limestone construction entrance will minimize mud and debris from the pit area to tracked on the streets of Gulfport. A 6-0" high security fence 'perimeter shall be installed around the perimeter of the site to control entrance to the site. Adequate <u>Warning</u> notice signs shall be placed at strategic locations to warn and inform the public.

Transportation Plan W. C. Fore Trucking, Inc.

If the situation dictates, the services of a flagman will be utilized at the point of egress from the mining pit.

### TRAFFIC ROUTNG

The following truck routing is respectively submitted to the City of Gulfport for it's review and approval. It is our objective to route the legally loaded transport units

- Exit the surface mining site through the stabilized construction entrance and east on 33<sup>rd</sup> Street.
- East to 26<sup>th</sup> Avenue, turning south.
- South to 28<sup>th</sup> Street
- West on 28<sup>th</sup> Street to 30<sup>th</sup> Avenue.
- South on 30<sup>th</sup> Avenue to the main gate of the Mississippi Stat Port.

The delivery units will return to the Harreld pit by reversing the above sequence of travel.

### POST CONSTRUCTION

Upon completion of mining activities, after proper post construction measures have completed, those warning devices that were placed prior to construction activities commenced shall be removed.

#### **TERMINATION**

Upon successful completion of all mining activities, the proper authorities with the City of Gulfport shall be notified.



# **PROOF OF PUBLICATION**

18002 PER20030001 Notice of Public Hearing Mississippi Environmental Quality Permit Board P. O. Box 10385 within all within all State and Federal environ-mental laws and standards. However, before proceeding further with the staff evaluation, public com-Mississippi Jackson, 39289-0385 ments are being 39289-0385 Telephone No. (601) 961-5171 August 29, 2003 W.C. Fore Trucking inc., Post Office Box 3058, Guilport, Misclesjing hos solicited. The Mississippi, has applied to the Mississippi Department of Environmental Quality for the Quality for the following permitting actions: issuance of Vietne Bergio MSO059912 and the amendment of Office of Ge-ology Surface Mining permit number PO3-021 for the development and operation of the Harreld Pit located at the intersection of Intersection of 33rd Street and 34th Avenue, Gulfport, Mississippi. The ap-plicant's operations fall within SIC Codes 1629 and 1442. The Permit Board will hold Permit Board will hold a public hearing on this matter at 7:00 P. M. on Tuesday, September 30, 2003, at the 28th Street El-ementary School, 2810 34th Avenue, Gulfport, Mississippi 39501. The applicant proposes the open pit mining of approxi-mately 48,3 acres of material to a maximum depth of 25 feet below natural grade. The mining The mining operation will also encompass approximately 0.34 acres of impacted areas, release of impacted areas, which are not within the pro-posed mining area and ex-clude the required buffer distances. The acreage to be mined has been reduced from approximately 55 acres as originally permitted by the Of-fice of Geology on June 3, 2003. Furthermore, the open pit method of mining proposed by the applicant will result in the dis-charge of process wast-ewater. In this instance process wastewater. for the retention of the process wastewater and storm water prior to discharge. The applicant pro-poses to discharge the wastect and to poses to discharge the wast-ewater through an ehoicsed system from the sedimentation basin to an un-named ditch located southeast of the mining area and thence to Brickyard Bayou. The wastewater will travel approximately 1500 feet from the sedimentation basin to the basin to the actual point of discharge through the enclosed piping; through the enclosed piping, therefore, additional sediment or ero-sion problems are not antici-pated between the sedimentation basin and the secumentation basin and the initial receiving stream. "The environmental impact of this project has been evalu-ated and the staff of the Permit Board believes that, with proper environ-mental constraints and illinitiations on the secili and limitations on the appli-cant, this project will operate Board. However, because a large number of people often

from

solicited. The staff rec-ommendation to the Board, as well as the Board decision, will be made only af-ter a thorough consideration of all public comments. staff rec-Persons wishing to comment upon or object to the proposed determinations are-laylted to submit com-ments in withing to Michelle Vinson at the Permit Board's address shown above, no later than Sept-ember 30, 2003. All comments received by this date will be considered in the formulation of Persons wishing to comment formulation of final determinations regarding the applications. Any com-ments relative to zoning or economic and social impacts are within the jurisdic-tion of local zoning and planning auth-orities and should be ad-dressed to them. dressed to them. The Permit Board is created by Mississippi Law for the pur-pose of issuing or denying, under such con-ditions and limitations as it may prescribe, environmental protection per-mits to control or prevent the release of contaminants into the air and waters of the State. By law, the Board is the Board is composed of the Chief of the Bureau of Environmental Health within the State Department of Health; the Director of the Department of Wildlife, Fisheries, and Parks; the Director of the Office of Land and Water and Water Resources within the Depart-ment of Environmental Qua-ity; the Supervisor of the State Oil and Gas Board; the Director of the Department of Marine. of Marine Resources; the Director of the Office of Geology within the Department of Environmental Quality; and the Commental Quality; and the Commerce. The purpose of this hearing is to explain the proposed proj-ect and to ect and to receive comments from the public regarding the project and particularly the draft permit. Upon arrival at the public hearing, everyone will be asked Will be asked to register and noter if they ex-pect to make a statement. Statements will be received in the order of registration (i.e., first to register will be the first to give public comthe first to give public com-ment). However, everyone will be given an opportunity to comment in-cluding those who indicated during registration that they did not expect to comment. Persons comment-ing will not be limited to any specific time so iong as the comments are reasonably concise and relate, at least generally, to the reasonsibilities of the Permit Board. However, because a

STATE OF MISSISSIPPI COUNTY OF HARRISON

Before me, the undersigned Notary Public of Harrison County, Mississippi, personally appeared ///arkell 'les who, being by me first duly sworn, did depose and say that she is a clerk of \_\_\_\_\_The Sun Herald \_\_\_\_\_, a newspaper published in the city <u>Gulfport</u>, in Harrison County, Mississippi, and that publication of the notice, a copy of which is hereto attached, has been made in said paper \_\_\_\_\_ times in the following numbers and on the following dates of such paper, viz:

Vol. 119	_ No., _3	Le dated	ay of An	mot 20 03
Vol	_ No.,	dated	day of	.20
Vol	_ No.,	dated	day of	20
Vol	_ No.,	dated	day of	
Vol	_ No.,	dated	day of	
Vol	- No.,	dated	day of	. 20
Vol	. No.,	dated	day of	. 20

Affiant further states on oath that said newspaper has been established and published continuously in said county for a period of more than twelve months next prior to the first publication of said notice.

Marlall Mil

Sworn to and subscribed before me this \_\_\_\_\_\_ day of A.D., 20 My Commission Expires April 30, 2005 Notary Public 11110

Printer's Fee	s[[].60	
Furnishing proof of publication		_
TOTAL	\$123.60	



6 . . .


.

٠

Wish to speak, comments should be as brief as reasonably possible. Com-ments can be presented in writing if pre-terred. In order to help facili-tata

terred. In order to neup taxar-tate understanding between citi-zens and the Permit Board staff, the staff will attempt to answer questions at the hearing. However, such interchances

at the hearing. However, such interchanges should be as brief as possible so that everyone who wants to speak has the opportunity as promptly as possible. All comments made during this public hearing will be tran-scribed and made a part of the Permit Board file in this matter. Before making any decision, the Board will consider all is-sues and concerns raised re-garding



a , , , , ,

# **PROOF OF PUBLICATION**

18002 PER20030001 Notice of Public Hearing Mississippi Environmental Quality Permit Board P. O. Box 10385 Horbora cant, this project will operate State and Federal environ-mental laws and standards. However, before proceeding further with the staff evaluation, public com-Jackson, 39289-0385 Mississippi 39289-0380 Telephone No. (601) 961-5171 August 29, 2003 W. C. Fore Tracking Inc., Post Office Box. 3058, Guitport, stan evaluation, public com-ments are being solicited. The staff rec-ommendation to the Board, as well as the Board decision, will be made only af-ter a thorough consideration of all public Mississippi, has applied to the Mississippi Deof all public or all public comments. Persons wishing to comment upon or object to the proposed (determinations are, invited to submit comapplied to the Mississippi De-partment of Environmental Quality for the following permitting actions: following permitting actions: MS0058912 and the amendment of Office of Ge-ology Surface Mining permit number P03-021 for the development and method the are, invited to submit com-ments in writing to Michelle Vinson at the Permit Board's address shown above, no later than Sept-ember 30, 2003, All comments received by this date will be considered in the formulation of development and operation of the Harreld Pit located at the intersection of 33rd Street and 34th Avenue, Gulfport, Mississippi. The apfinal determinations regarding the applications. Any com-ments relative to plicants operations fall within SIC Codes 1629 and 1442. The Permit Board with hold Codes 1629 and 1442. The Permit Board will hold a public hearing on this matter at 7:00 P. M. orr Tuesday, September 30, 2003, at the 28th Street El-ementary School, 2810 34th Avenua, Guifport, Mississippi 39501. The applicant proposes the open pit mining of approxi-material to a maximum depth of 25 feet below natural grade. The mining operation will also encompass approximately 0.34 acres of impacted areas, which are not within the pro-posed mining area and ex-clude the regulard buffer distances. The acreage to be mined has been reduced from zoning or economic and social impacts are within the jurisdic-tion of local zoning and planning auth-orities and should be addressed to them. The Permit Board is created by Mississippi Law for the pur-pose of issuing or denying, under such con-ditions and limitations as it may prescribe, environmental protection per-mits to control or prevent the release of release of contaminants into the air and waters of the State. By law, the Board is composed of the Chief of the Bureau of Environmental Health within the State Department of Health; the Director of the Department of Wildlife to be mined has been reduced from approximately 55 acres as originally permitted by the Of-fice of Geology on June 3, 2003. Furthermore, the open pit method of mining of Wildlife. Fisheries, and Parks; the Di-rector of the Office of Land and Water Resources within the Depart-ment of Environmental Qua-ity; the Supervisor of the State Oil and Gas Board; the open pit method of mining proposed by the applicant will result in the dis-charge of process wast-ewater. In this instance, progess wastewater Consists of proimdwate.pro-ed with storm water and the construction of a sedimentation beam the Director of the Department the Director of the Department of Marine. Aresoftces: the Director of the-Office of Geology within the Department of Environmental Quality; and the Commissioner of Agricul-ture and Commerce. The purpose of this hearing is to explain the proposed proj-ect and to receive comments from the sedimentation basin for the retention of the process wastewater and storm water wastewater and storm water prior to discharge. The applicant pro-poses to discharge the wast-ewater through an enclosed system from the eedimentation basin to an un-named ditch located southeast of the mining area and thence to Brickyard receive comments from the public regarding the project and particularly the draft permit. Upon arrival at the public hearing, everyone will be asked to register and note if they ex-part to make as southeast of the mining area and thence to Brickyard Bayou. The wastewater will travel approximately 1500 feet from the sedimentation basin to the actual point of discharge through the enclosed piping; therefore. pect to make a statement. Statements will be received in the order of registration (i.e., first to regis-ter will be the first to give public com-ment). However, everyone will be given an opportunity to comment in-cluding those who indicated during registration that they did not expect to comment. Persons comment-ing will not be limited to any specific time so long as the comments are reasonably concise and relate, at least generally, to the responsibilities of the registration (I.e., first to registhrough the enclosed piping; therefore, additional sediment or ero-sion problems are not antici-pated between the sedimentation basin and the initial receiving stream. The environmental impact of this project has been evoluthis project has been evaluated and the staff of the Permit Board believes that, with proper environ-mental constraints and limitations on the appli-

plicant's

STATE OF MISSISSIPPI COUNTY OF HARRISON

Before me, the undersigned Motary Public of Harrison County, Mississippi, personally appeared \_\_\_\_\_\_ IV/1005 who, being by me first duly sworn, did depose and say that she is a clerk of \_\_\_\_\_ The Sun Herald \_\_\_\_\_, a newspaper published in the city <u>Gulfport</u>, in Harrison County, Mississippi, and that publication of the notice, a, copy of which is hereto attached, has been made in said times in the following numbers and on the following dates paper\_ of such paper, viz:

Vol. //9	No., <u>324</u>	dated 29	- day of August	-20 03
Vol	No.,	dated	_ day of	_,20
Vol	No.,	dated	. day of	20
Vol	No.,	dated	. day of	20
Vol	No.,	dated	. day of	
Vol	No.,	dated	. day of	
Vol	No.,	dated	day of	-,20

Affiant further states on oath that said newspaper has been established and published continuously in said county for a period of more than twelve months next prior to the first publication of said notice.

ahull W/ho Clerk

Sworn to and subscribed before me this day of A.Q., 20 My Commission Expires April 30, 2005 Notary Public Printer's Fee ..... 

TOTAL.....\$ 123.60

**k**a.

, the second second

•

.

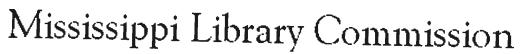


Permit Board. However, because a large number of people often wish to speak, comments should be as brief as reasonably possible. Com-ments can be presented in writing if pre-ferred. In order to help facili-tate tate understanding between cit-zens and the Permit Board staff, the staff will attempt to answer questions at the hearing. However, such interchanges should be as brief as possible so that everyone who wants to speak has the operfully as promitiy as possible. All comments made during this public hearing will be tran-scribed and made a part of the Permit Board file in this matter. Before making any decision, the Board will consider all is-sues and concerns raised re-garding environmental protection. Any interested party ag-grieved by the decision of the Permit Board may file a written reguest for a formal hearing, after which the Permit Board will make its final decision in the matter. Any person aggrieved by that de-cision may appeal to the chan-cery court in the county of the proposed proj-ect. Additional details about the applications, including a copy of the draft arm available by writ-ing or calling Debble Pridgen at the above Permit Board address and telephone number. This infor-mation is also available for review at the fol-lowing locations during nor-mai business Mississippi Department of En-wironmental Quality Gulfport Public Library Office of Poliution Control 1300 214 Avenue Southport Center Building Gulfport, Mississippi 39501-2081 2380 Highway 80.West Jackson, Mississippi 39204 Please bring the foregoing to the attention of persons whom you know will be interested. Y8564v28,1x -708089

-708089

.





Home | Site Map | Site Search | Contact Us

## Directory of MS Libraries Public Libraries

System: <u>Harrison County Library System</u> Gulfport Public Library

1300 21st Avenue Gulfport, MS 39501 -2081

**Phone**: 228-863-6411 **Fax**: 228-868-8413

Director: Ms. Celia Barrett, Head Librarian

Hours: M-TH 9-8, FS 9-5, , , ,

County: Harrison

Return to top of page

Recommend this page to a friend

Submit corrections/updates at: Libraries Correction Form

For questions about the contents of this web page, contact: Ethel Ewing at 601-961-4039 e-mail: <u>eewing@mlc.lib.ms.us</u>

Copyright © 1996-2003, Mississippi Library Commission

Home

Directory of Mi Librarie

> Academic Lit Public Libri School Libr Special Libr











Twenty-Eighth Street Elementary Phillis Bourn, Principal Charlotte Taylor, Asst. Principal 2810 34th Street Gulfport, MS 39501 228.865.4662 Fax: 228.865.4672 E-mail: teselem@gulfport.k12.ms.us



28th Street Elementary School



**Children First** 

School Colors: Royal Blue and White Mascot: Buccaneers Grades K-5 Student Population: 323

> 2810 34th Avenue Gulfport, MS 39501 Office Phone: (228) 865-4662 Office Fax: (228) 865-4672

Gulfport School District Mississippi Department of Education Feedback

Principal

**Assistant Principal** 

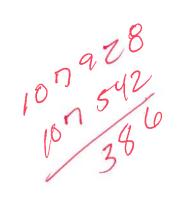
Faculty

Library

Phillis Mrs. Bourne, Principal

228-865-4662

Ross, be sure to the inspect to the ditch and railroad accer at the discharge pant to verify whether on west or east of RR. M.



Pre-Hearing Check List


4



Public Hearing Checklist

<u>9-30</u> Date Loca	ation - 28th St. Elementer		
	e Sure Jerry's Schedule is clear an eresa is the Contact.	nd the Court Reporter is Reserved.	
	inge for Security if necessary		
Rese	erve the Vehicles for Staff transpor	tation to the hearing	
Coor	rdinate with Teresa if overnight ac	commodations are required	3
Rese	erve Sound Equipment through Lot	tus Notes	
Find	a place to eat!!!		
Siting Check List		Comments:	
Adeq	uate space		
	uate outlets		
Podiu		ð.	
Restr	icted entrance and exit		
Day of the Hearing	Check List		
Peave	ey Amplifier/Control Center		
	Recorder	2	
Casse	ttes		
	dless Lapel Microphone		
9 Volt	t Battery for Lapel Microphone		
	phone Cords		
3 Gray	y Cord Microphone Cases (5 micro	ophones)	
4 I all	Microphone Stands		
2 Tabi	e Microphone Stands		
2 Spea	aker Stands		
2 Spea Marke			
	ration Cards		
	Cords/Extension Cords		
	outlet Power Cord		
	nd Pencils		
Mark-c	off Tape (colored ribbon)		
	ng Tape		
Podium	n (if one is not available)		
	Tags for DEQ Staff		
	of the Draft Permits		
Paper		_	





# STATE OF MISSISSIPPI WATER POLLUTION CONTROL PERMIT

TO DISCHARGE WASTEWATER IN ACCORDANCE WITH THE NATIONAL POLLUTANT DISCHARGE ELIMINATION SYSTEM

## THIS CERTIFIES THAT

W C Fore Trucking Inc, Harreld Pit 33rd Street and 34th Avenue Gulfport, Mississippi Harrison County

has been granted permission to discharge wastewater into

## An Unnamed Tributary thence to Brickyard Bayou

in accordance with effluent limitations, monitoring requirements and other conditions set forth in Parts I, II, and III hereof. This permit is issued in accordance with the provisions of the Mississippi Water Pollution Control Law (Section 49-17-1 et seq., Mississippi Code of 1972), and the regulations and standards adopted and promulgated thereunder, and under authority granted pursuant to Section 402(b) of the Federal Water Pollution Control Act.

## MISSISSIPPI ENVIRONMENTAL QUALITY PERMIT BOARD

## **AUTHORIZED SIGNATURE**

# **MISSISSIPPI DEPARTMENT OF ENVIRONMENTAL QUALITY**

**Issued:** 

Permit No. MS0058912

**Expires:** [Permit Expiration Date]

18002 PER20030001

DRAFT

Page 2 of 16 Permit No. MS0058912

# Part I.

# **EFFLUENT LIMITATIONS AND MONITORING REQUIREMENTS** ×.

discharge from outfall serial number 001 (Discharge consists of process wastewater and storm water. Process wastewater, as defined for the purposes of this permit, means groundwater mixed with storm water only and does not include wastewater During the period beginning upon permit issuance, and lasting until [Permit Expiration Date], the permittee is authorized to from any industrial process.) Γ.

Such discharges shall be limited and monitored by the permittee as specified below:

		DISCHARGE LJ	SCHARGE LIMITATIONS		MONITORING REQUIREMENTS	RING MENTS
PARAMETER	kg/day (lbs/day)	kg/day (lbs/day) kg/day (lbs/day)	Other Units (Specify)	s (Specify)	Moonwont	
	Monthly Avg.	Daily Max.	Monthly Avg.	Daily Max.	Frequency	Sample Type
Flow-M <sup>3</sup> /Day (MGD)			Report	Report	Twice/Month	Grab
Biochemical Oxygen Demand (5-day)			Report (mg/L)	Report (mg/L)	Twice/Month	Grab
Total Suspended Solids			30 (mg/L)	60 (mg/L)	Twice/Month	Grab
Oil and Grease			Report (mg/L)	Report (mg/L) Report (mg/L) Twice/Month	Twice/Month	Grab

The pH shall not be less than 6.5 standard units nor greater than 9.0 standard units and shall be monitored twice per month. i,

There shall be no discharge of floating solids or visible foam in other than trace amounts. З.

The discharge shall not cause the occurrence of a visible sheen on the surface of the receiving waters. 4.

7

	2	
<ol> <li><sup>5</sup> The discharge shall be free form substances attributable to municipal, industrial, agricultural or otherwise objectional studge deposits pursuant to Section II.1 of the Mississippi Water Youality Criteria for MNS0058912 agricultural or other discharges shall be free from floating debris, oil, seum, and other floating materials attributable to municipal, industrial, agricultural or other discharges that will settle to form Quality Criteria for Intrastate. Interstate, Interstate and Coastal Waters.</li> <li><sup>6</sup> The discharge shall be free from floating debris, oil, seum, and other floating materials attributable to municipal, industrial, agricultural or other discharges that will settle to form Quality Criteria for Intrastate. Interstate and Coastal Waters.</li> <li><sup>7</sup> The discharge shall be free from materials attributable to municipal, industrial, agricultural or other discharges producing of solved solids, sediment, unbidity, or other conditions in such a degree as to create a nuisance, render the vaters injurious to public health, increation or to aquatic life and wildlife or adversely affect the palatability of fish, aesthetic quality criteria for Intrastate. Interstate and Coastal Waters.</li> <li><sup>8</sup> The discharge shall be free from substances attributable to municipal, industrial, agricultural or other discharges producing color, odd or impair the waters for any designated use pursuant to Section II.3 of the Mississippi Water Quality Criteria for Intrastate. Interstate and Coastal Waters.</li> <li><sup>9</sup> The discharge shall be free from substances attributable to municipal, industrial, agricultural or other discharges producing color, odd or impair the waters for any designated to manicipal, industrial, agricultural or other discharges producing color, odd or discharge shall be free from substances attributable, industrial, agricultural or other discharges producing color, odd or discharge shall be free from substances attributable to municipal, industrial, agricultural or o</li></ol>		DRAFT





Page 4 of 16 Permit No. MS0058912

## **B.** SCHEDULE OF COMPLIANCE

- 1. The permittee shall achieve compliance with the effluent limitations specified for discharge in accordance with the following schedule:
- a. Upon permit issuance.
- b. Permittee shall implement the submitted Storm Water Pollution Prevention Plan (SWPPP), with the Best Management Practices for the prevention of storm water contamination during development and operation of the mining area and associated buffer zones.
- 2. Within 14 days after either an interim or final date of compliance specified in Part I. B.1., the permittee shall provide the Permit Board with written notice of his compliance or noncompliance with the requirements or conditions specified to be completed by that date.

## C. **DEFINITIONS**

- 1. "Monthly average" means the average of "daily discharges" over a calendar month, calculated as the sum of all "daily discharges" measured during a calendar month divided by the number of "daily discharges" measured during the month. The monthly average for fecal coliform bacteria is the geometric mean of "daily discharges" measured during the calendar month. In computing the geometric mean for fecal coliform bacteria, the value one (1) shall be substituted for sample results of zero.
- 2. "Daily discharge" means the "discharge of a pollutant" measured during a calendar day or any 24-hour period that reasonably represents the calendar day for purposes of sampling. For pollutants with limitations expressed in units of mass, the "daily discharge" is calculated as the total mass of the pollutant discharged over the day. For pollutants with limitations expressed in other units of measurements, the "daily average" is calculated as the average measurement of the discharge of the pollutant over the day.
- 3. "Daily maximum" means the highest "daily discharge" over a calendar month.
- 4. "Toxic pollutants" include, but are not limited to: (a) any toxic substance listed in Section 307(a)(1) of the Clean Water Act (CWA), any chemical listed in Section 313(c) of the Superfund Amendments and Reauthorization Act of 1986; and (b) any substance (that is not also a conventional or nonconventional pollutant) for which EPA or the State has published an acute or chronic toxicity criterion.
- 5. "Hazardous substances" are defined in 40 CFR 116.4.



## D. MONITORING AND REPORTING

1. Representative Sampling

Samples and measurements taken as required herein shall be representative of the volume and nature of the monitored wastewater.

#### 2. Reporting

a) Monitoring results obtained during the previous month shall be summarized and reported on a Discharge Monitoring Report Form (EPA No. 3320-1) POSTMARKED NO LATER THAN THE 28TH DAY OF THE MONTH FOLLOWING THE COMPLETED REPORTING PERIOD. THE FIRST REPORT IS DUE ON [month day, year] AND REPORTED MONTHLY THEREAFTER. Copies of these, and all other reports required herein, shall be signed in accordance with Chapter One Sections II.C. and II.E. of the Mississippi Wastewater Permit Regulations, and shall be submitted to the Mississippi Environmental Quality Permit Board at the following address.

# MISSISSIPPI DEPARTMENT OF ENVIRONMENTAL QUALITY OFFICE OF POLLUTION CONTROL

### P. O. Box 10385

## Jackson, Mississippi 39289-0385

- b) If the results for a given sample analysis are such that any parameter (other than fecal coliform) is not detected at or above the minimum level for the test method used, a value of zero will be used for that sample in <u>calculating</u> an arithmetic mean value for the parameter. If the resulting calculated arithmetic mean value for that reporting period is zero, the permittee shall <u>report</u> "NODI = B" on the DMR. For fecal coliform, a value of 1.0 shall be used in <u>calculating</u> the geometric mean. If the resulting fecal coliform mean value is 1.0, the permittee shall <u>report</u> "NODI = B" on the DMR. For each quantitative sample value that is not detectable, the test method used and the minimum level for that method for that parameter shall be attached to and submitted with the DMR. The permittee shall then be considered in compliance with the appropriate effluent limitation and/or reporting requirement.
- c) If the permittee monitors any pollutant as prescribed in the permit more frequently than required by the permit using test procedures approved under 40 CFR Part 136 or, in the case of sludge use or disposal, approved under 40 CFR Part 136 unless otherwise specified in 40 CFR Part 503, or as specified in the permit, the results of this monitoring shall be included in the calculation and reporting of the data submitted in the DMR or sludge reporting form specified by the Permit Board.



- d) Calculations for all limitations which require averaging of measurements shall utilize an arithmetic mean unless otherwise specified by the Permit Board in the permit.
- 3. Test Procedures

Test procedures for the analysis of pollutants shall conform to regulations published pursuant to Section 304(h) of the Federal Water Pollution Control Act, as amended or alternative procedures approved and/or promulgated by EPA. For those parameters listed in Exhibit D of the Mississippi Wastewater Permit Regulations, the permittee shall use approved methods with minimum quantification levels as sensitive as those found in Exhibit D of the regulations.

4. Recording of Results

For each measurement or sample taken pursuant to the requirements of this permit, the permittee shall maintain records of all information obtained from such monitoring including:

- a) The exact place, date, and time of sampling;
- b) The dates the analyses were performed;
- c) The person(s) who performed the analyses;
- d) The analytical techniques, procedures or methods used; and
- e) The results of all required analyses.
- 5. Records Retention

All records and results of monitoring activities required by this permit, including calibration and maintenance records, shall be retained by the permittee for a minimum of three (3) years, unless otherwise required or extended by the Permit Board, copies of which shall be furnished to the Department upon request.

6. Falsifying Reports

Any permittee who falsifies, tampers with, or knowingly renders inaccurate any monitoring device or method required by the Permit Board to be maintained as a condition in a permit, or who alters or falsifies the results obtained by such devices or methods and/or any written report required by or in response to a permit condition, shall be deemed to have violated a permit condition and shall be subject to the penalties provided for a violation of a permit condition pursuant to Section 49-17-43 of the Code.

Page 7 of 16 Permit No. MS0058912

## Part II.

# **A**.

1.

1

# MANAGEMENT REQUIREMENTS Facility Expansion and/or Modification

Any facility expansion, production increases, process modifications, changes in discharge Any facincy expansion, production increases, process mountations, changes in uncreased volume or location or other changes in operations or conditions of the permittee which mountains is a new or increased discharge of wheth shall be remarked to the Domit Domit may result in a new or increased discharge of waste, shall be reported to the Permit Board by submission of a new application for a permit pursuant to Section II.A. of the Mississippi Wastewater Regulations, or if the discharge does not violate effluent limitations specified in the permit, by submitting to the Permit Board a notice of a new

2. Duty to Comply 40 CFR 122.41(a)

The permittee must comply with all conditions of this permit. Any permit

- noncompliance constitutes a violation of the Clean Water Act and is grounds for enforcement action; for permit termination, revocation and reissuance, or modification; or denial of a permit renewal application. Noncompliance Notification 3.

  - a)
- Twenty-Four Hour Reporting
  - (1)

The permittee shall report any noncompliance which may endanger health or the environment. Any information shall be provided orally within 24 hours from the time the permittee becomes aware of the circumstances. A written submission shall also be provided within 5 days of the time the permittee becomes aware of the circumstances. The written submission shall contain a description of the noncompliance and its cause; the period of noncompliance, including exact dates and times, and if the noncompliance has not been corrected, the anticipated time it is expected to continue; and steps taken or planned to reduce, eliminate, and/or prevent recurrence of the noncompliance.

(2)

within 24 hours under this paragraph.

- The following shall be included as information which must be reported Any unanticipated bypass which exceeds any effluent limitation in the
- ii. Any upset which exceeds any effluent limitation in the permit.

iii. Violation of a maximum daily discharge limitation for any of the pollutants listed by the Permit Board in the permit to be reported within

# DRAFT



8

#### Permit No. MS0058912

- iv. The Executive Director may waive the written report on a case-by-case basis for reports under paragraph a. of this section if the oral report has been received within 24 hours.
- b) Other Noncompliance

The permittee shall report all instances of noncompliance not reported under paragraph (a)., at the time monitoring reports are submitted or within 30 days from the end of the month in which the noncompliance occurs. The reports shall contain the information listed in paragraph (a).

c) Other Information

Where the permittee becomes aware that it failed to submit any relevant facts in a permit application, or submitted incorrect information in a permit application or in any report to the Permit Board, it shall promptly submit such facts or information.

4. Proper Operation, Maintenance and Replacement

The permittee shall at all times properly operate, maintain, and when necessary, promptly replace all facilities and systems of collection, treatment and control (and related appurtenances) which are installed or used by the permittee to achieve compliance with the conditions of this permit. Proper operation and maintenance includes adequate laboratory controls and appropriate quality assurance procedures. Proper replacement includes maintaining an adequate inventory of replacement equipment and parts for prompt replacement when necessary to maintain continuous collection and treatment of wastewater. This provision requires the operation of back-up or auxiliary facilities or similar systems that are installed by a permittee only when the operation is necessary to achieve compliance with the conditions of the permit

5. Duty to Mitigate

The permittee shall take all reasonable steps to minimize or prevent any discharge or sludge use or disposal in violation of the permit that has a reasonable likelihood of adversely affecting human health or the environment.

6. Bypassing

The permittee shall comply with the terms and conditions regarding bypass found in 40 CFR 122.41(m).



Page 9 of 16 Permit No. MS0058912

7. Upsets

Permittee shall meet the conditions of 40 CFR 122.41(n) regarding "Upsets" and as follows:

- a) Definition. "Upset" means an exceptional incident in which there is unintentional and temporary noncompliance with technology based permit effluent limitations because of factors beyond the reasonable control of the permittee. An upset does not include noncompliance to the extent caused by operational error, improperly designed treatment facilities, inadequate treatment facilities, lack of preventive maintenance, or careless or improper operation.
- b) Effect of an upset. An upset constitutes an affirmative defense to an action brought for noncompliance with such technology based permit effluent limitations if the requirements of paragraph c) of this section are met. Any determination made during administrative review of claims that noncompliance was caused by upset, and before an action for noncompliance, shall not constitute final administrative action subject to judicial review.
- c) Conditions necessary for demonstration of upset. A permittee who wishes to establish the affirmative defense of upset shall demonstrate, through properly signed contemporaneous operating logs, or other relevant evidence that:
  - (1) An upset occurred and that the permittee can identify the cause(s) of the upset;
  - (2) The permitted facility was at the time being properly operated; and
  - (3) The permittee submitted notice of the upset as required in 40 CFR 122.41(L)(6)(ii)(B)(24-hour notice of noncompliance).
  - (4) The permittee complied with any remedial measures required under 40 CFR 122.41(d) (Duty to Mitigate).
- d) Burden of proof. In any enforcement proceeding the permittee seeking to establish the occurrence of an upset has the burden of proof.
- 8. Removed Substances

Solids, sludges, filter backwash, or other residuals removed in the course of treatment or control of wastewater shall be disposed of in a manner such as to prevent such materials from entering State waters and in a manner consistent with the Mississippi Solid Waste Disposal Act, the Federal Resource Conservation and Recovery Act, and the Mississippi Water Pollution Control Act.



Page 10 of 16 Permit No. MS0058912

9. Power Failures

If electric power is required, in order to maintain compliance with the conditions and prohibitions of the permit, the permittee shall either:

- a) Provide an alternative power source to operate the wastewater control facilities; or, if such alternative power source is not in existence, and no date for its implementation appears in the permit,
- b) Halt, reduce, or otherwise control production and/or all wastewater flows upon reduction, loss, or failure of the primary source of power to the wastewater control facilities.

## **B. RESPONSIBILITIES**

1. Inspection and Entry

The permittee shall allow any authorized Commission representative to enter the permittee's premises at any reasonable time, to have access to and copy any applicable records, to inspect process facilities, treatment works, monitoring methods or equipment or to take samples, as authorized by Section 49-17-21 of the Code. In the event of investigation during an emergency response action, a reasonable time shall be any time of the day or night. Follow-up investigations subsequent to the conclusion of the emergency event shall be conducted at reasonable times.

2. Transfer of Ownership or Control

This permit is not transferable to any person except after proper notice and approval by the Permit Board. In the event of any change in control or ownership of facilities from which the authorized discharges emanate, the permittee shall notify the Mississippi Environmental Quality Permit Board at least thirty (30) days in advance of the proposed transfer date. The notice should include a written agreement between the existing and new permittees containing a specific date for the transfer of permit responsibility, coverage, and liability.

3. Signatory Requirements 40 CFR 122.41(k)

All applications, reports, or information submitted to the Permit Board shall be signed and certified.

- a) All permit applications shall be signed as follows:
  - (1) For a corporation: by a responsible corporate officer. For the purpose of this Section, a responsible corporate officer means: (1) a president, secretary, treasurer or vice president of the corporation in charge of a principal business function, or any other person who performs similar policy or decision-making function for the corporation, or (2) the manager of one or more manufacturing, production, or operating facilities employing more than





#### Permit No. MS0058912

250 persons or having gross annual sales or expenditures exceeding 25 million (in second quarter 1980 dollars), if authority to sign documents has been assigned or delegated to the manager in accordance with corporate procedures.

- (2) For a partnership or sole proprietorship: by a general partner or the proprietor, respectively; or
- (3) For a municipality, State, Federal, or other public agency: by either a principal executive officer or ranking elected official.
- b) All reports required by the permit and other information requested by the Permit Board shall be signed by a person described above or by a duly authorized representative of that person. A person is a duly authorized representative only if:
  - (1) The authorization is made in writing by a person described above;
  - (2) The authorization specifies either an individual or a position having responsibility for the overall operation of the regulated facility or activity, such as the position of plant manager, operator of a well or a well field, superintendent, position having overall responsibility for environmental matters for the company. (A duly authorized representative may thus be either a named individual or any individual occupying a named position.); and
  - (3) The written authorization is submitted to the Permit Board.
- c) Changes to authorization. If an authorization under paragraph b) of this section is no longer accurate because a different individual or position has responsibility for the overall operation of the facility, a new authorization satisfying the requirements of paragraph b) of this section must be submitted to the Permit Board prior to or together with any reports, information, or applications.
- d) Certification. Any person signing a document under paragraphs a) or b) of this section shall make the following certification:

"I certify under penalty of law that this document and all attachments were prepared under the direction or supervision in accordance with a system designed to assure that qualified personnel properly gather and evaluate the information submitted. Based on my inquiry of the person or persons who manage the system, or those persons directly responsible for gathering the information, the information submitted is, to the best of my knowledge and belief, true, accurate, and complete. I am aware that there are significant penalties for submitting false information, including the possibility of fine and imprisonment for knowing violations."





## Page 12 of 16 Permit No. MS0058912

1

4. Availability of Records

Except for data determined to be confidential under the Mississippi Water Pollution Control Law, all reports prepared in accordance with the terms of this permit shall be available for public inspection at the office of the Mississippi Department of Environmental Quality Office of Pollution Control.

5. Duty to Provide Information

The permittee shall furnish to the Permit Board within a reasonable time any relevant information which the Permit Board may request to determine whether cause exists for modifying, revoking and reissuing, or terminating the permit, or to determine compliance with the permit.

6. Toxic Pollutants

The permittee shall comply with any toxic effluent standard or prohibition (including any schedule of compliance specified in such effluent standard or prohibition) established under Section 307(a) of the Federal Water Pollution Control Act.

7. Toxic Pollutants Notification Requirements

The permittee shall comply with the applicable provisions of 40 CFR 122.42.

- 8. Civil and Criminal Liability
  - a) Any person who violates a term, condition or schedule of compliance contained within this permit or the Mississippi Water Pollution Control Law is subject to the actions defined by law.
  - b) Except as provided in permit conditions on "Bypassing" and "Upsets" (Part II. A.6 and 7), nothing in this permit shall be construed to relieve the permittee from civil or criminal penalties for noncompliance.
  - c) It shall not be the defense of the permittee in an enforcement action that it would have been necessary to halt or reduce the permitted activity in order to maintain compliance with the conditions of this permit.
- 9. Oil and Hazardous Substance Liability

Nothing in this permit shall be construed to preclude the institution of any legal action or relieve the permittee from any responsibilities, liabilities, or penalties to which the permittee is or may be subject to under Section 311 of the Federal Water Pollution Control Act and applicable provisions under Mississippi Law pertaining to transportation, storage, treatment, or spillage of oil or hazardous substances.



10. Property Rights

The issuance of this permit does not convey any property rights in either real or personal property, or any exclusive privileges, nor does it authorize any injury to private property or any invasion of personal rights, nor any infringement of Federal, State, or local laws or regulations.

11. Severability

The provisions of this permit are severable. If any provision of this permit, or the application of any provision of this permit to any circumstances, is challenged or held invalid, the validity of the remaining permit provisions and/or portions thereof or their application to other persons or sets of circumstances, shall not be affected thereby.

12. Expiration of Permit

At least 180 days prior to the expiration date of this permit pursuant to the State law and regulation, the permittee who wishes to continue to operate under this permit shall submit an application to the Permit Board for reissuance. The Permit Board may grant permission to submit an application later than this, but no later than the expiration date of the permit.

- 13. Protection of Confidential Information
  - a) Pursuant to Miss. Code Ann. '49-17-39 and 40 CFR 123.41, the Permit Board shall make available to the public all information contained on any form and all public comments on such information. Effluent data and information concerning air or water quality shall also be made available to the public. Information that is determined by the Commission to be trade secrets shall not be disclosed to the public without prior consent of the source of such information. When a claim of confidentiality is made by a person in accordance with the provisions of Miss. Code Ann. '49-17-39, a recommendation on the questions of confidentiality shall be made by the Commission and forwarded to the Regional Administrator (or his/her designee) of EPA for his concurrence in such determination of confidentiality.
  - b) A copy of a State, UIC, or NPDES permit application, public notice, fact sheet, draft permit and other forms relating thereto, including written public comment and other reports, files and information relating to the application not classified as confidential information by the Commission pursuant to Part II. B.13.a), shall be available for public inspection and copying during normal business hours at the office of the Department in Jackson, Mississippi.
  - c) Upon determination by the Commission that information submitted by a permit applicant is entitled to protection against disclosure as trade secrets, the information shall be so labeled and otherwise handled as confidential. Copies of the information and a notice of the Commission's action shall be forwarded to the Regional Administrator (or his/her designee). In making its determination of entitlement to protection as a trade secret, the Commission shall follow the procedure set forth in





Page 14 of 16 Permit No. MS0058912

Miss. Code Ann. '49-17-39. In the event the Commission denies the claim of confidentiality, the applicant shall have, upon notification thereof, the right to appeal the Commission's determination in the same manner provided for other orders of the Commission. No disclosure, except to EPA, shall be allowed until any appeal from the determination of the Commission is completed.

14. Spill Prevention and Best Management Plans

Any permittee which has above ground bulk storage capacity, of more than 1320 gallons or any single container with a capacity greater than 660 gallons, of materials and/or liquids (including but not limited to, all raw, finished and/or waste material) with chronic or acute potential for pollution impact on waters of the State and not subject to Mississippi Hazardous Waste Management Regulations or 40 CFR 112 (Oil Pollution Prevention) regulations shall provide secondary containment as found in 40 CFR 112 or equivalent protective measures such as trenches or waterways which would conduct any tank releases to a permitted treatment system or sufficient equalization or treatment capacity needed to prevent chronic/acute pollution impact.





## Part III.

## A. **REOPENER CLAUSE**

This permit shall be modified, or alternately, revoked and reissued, to comply with any applicable effluent standard, limitation or storm water regulation issued or approved under Section 301(b)(2)(C), and (D), 304(b)(2), 307(a)(2) and 402(p) of the Federal Water Pollution Control Act if the effluent standard, limitation or regulation so issued or approved:

- 1. Contains different conditions or is otherwise more stringent than any effluent limitation in the permit; or
- 2. Controls any pollutant not limited in the permit.

## **B. CLOSURE REQUIREMENTS**

Should the permittee decide to permanently close and abandon the premises upon which it operates, it shall provide a Closure Plan to the Permit Board no later than 90 days prior to doing so. This Closure Plan shall address how and when all manufactured products, by-products, raw materials, stored chemicals, and solid and liquid waste and residues will be removed from the premises or permanently disposed of on site such that no potential environmental hazard to the waters of the State will be presented. Closure plan(s) submitted to and approved by Mississippi Department of Environmental Quality for compliance with other environmental regulations will satisfy the closure requirements for those items specifically addressed in the closure plan(s) as long as the closure does not present a potential for environmental hazard to waters of the State.

## C. REQUIREMENTS REGARDING COOLING AND BOILER WATER ADDITIVES

Notification shall be made to the permitting authority in writing not later than sixty (60) days prior to initiating the addition of any chemical product to the cooling water and/or boiler water which is subject to discharge, other than those previously approved and/or used. Such notification should include, but not be limited to:

- 1. Name and composition of the proposed additive,
- 2. Proposed discharge concentration,
- 3. Dosage addition rates,
- 4. Frequency of use,
- 5. EPA registration, if applicable, and
- 6. Aquatic species toxicological data.

Written approval must be received from the permitting authority prior to initiating use.

## DRAFT





Page 16 of 16 Permit No. MS0058912

## **D.** OTHER CONDITIONS

- 1. The Permittee shall comply with all other local and federal laws, ordinances, regulations and permit conditions.
- 2. The Permittee shall install security measures as proposed within the submitted application and SWPPP upon initial development of the site.
- 3. The Permittee shall regularly inspect the areas surrounding the discharge point for erosion, sediment accumulation in the ditch and other possible adverse impacts and shall immediately remediate or otherwise repair all impacted areas.
- 4. The Permittee shall maintain and regularly update the approved Storm Water Pollution Prevention Plan (SWPPP) for the site and all associated areas. The permittee shall evaluate the applicability of the SWPPP for each change in operation at the site and all associated areas.
- 5. A buffer zone shall be maintained between the edge of the mining activity and the highest point of the top bank of the stream. The buffer zone widths shall be the same as those set forth in Section IV.C3.a(1), (2) and (3) of Chapter Three of the State of Mississippi Wastewater Regulations. The buffer zone shall not be disturbed by any of the facility's activities.





"Where your ship comes in"

KEN COMBS Mayor

Jimmie Jenkins Councilman, Ward One

Richard Rose Councilman, Ward Two

Ella Holmes-Hines Councilwoman, Ward Three

Kim B. Savant Councilman, Ward Four

Ricky Dombrowski Councilman, Ward Five

Charles E. "Chuck" Teston Councilman, Ward Six

Billy Hewes Councilman, Ward Seven

DEPARTMENT OF URBAN DEVELOPMENT

> SANDY BAYLOR Director

Community/Economic Development Division 228-864-5657 Fax: 228-214-4487

Planning Division 228/868-5710 Fax: 228-868-5708

Building Code Services 228-868-5715 Fax: 228-868-5716

1410 24th Ave. Gulfport. MS 39501

P.O. Box 59 Gulfport. MS 39502

# CITY of GULFPORT



URBAN DEVELOPMENT DEPARTMENT PLANNING DIVISION

August 27, 2003

Mr. Mickey Bellande C/o W. C. Fore Trucking Co., Inc. P. O. Box 3058 Gulfport, MS 39505

RE: Case File No. 0308ZB114/0308PC115 – Sand Pit project

Dear Mr. Bellande:

As several of us discussed in Sandy Baylor's office a short time ago, it was agreed that Urban Development would accept the information your group presented for review and passed it on to the other appropriate City departments for their review and comments. This step was accomplished, and a meeting/telephone conversation was held between appropriate City departments August 26, 2003.

It was agreed by all those involved on August 26, 2003 that a <u>conditional</u> special exception use regarding your strip mining project would be recommended to the Zoning Board and Planning Commission at the special meetings of both boards on September 9, 2003. The Zoning Board will meet at 3:00 P.M. and the Planning Commission will meet at 5:30 >

 $\bigcirc$ 

P.M. I want to again reiterate that this conditional use is being recommended so the State of Mississippi, Department of Environmental Quality can begin their review process which was specifically outlined in their July 30, 2003 letter to Mr. Fore with a copy to the Urban Development Department.

In addition, this Department called DEQ at the request of Ms. Baylor, and asked if a <u>conditional</u> special exception use would be acceptable to begin their process. The answer was that a <u>conditional</u> special exception use would be acceptable, and upon receiving this information from the Zoning Board and Planning Commission, they could begin their process.

Your ability to proceed will be evidenced by your applying for and obtaining a City construction permit through the Building Code Service Division. Until this step is completed, no work of any kind is to begin on this project until the Urban Development Department receives all necessary and approved permits from appropriate State and Federal agencies and you have complied with the following requests from the various City departments a result of our joint review meeting of your information received to date. The joint departments' comments are outlined as follows:

> 1. The proposed location of the highway project which will possibly cut across the southwest corner of your project shall be shown on your site plan as previously requested. Even though this thoroughfare is not completely official at this point, there has been enough field work and various investigations to show that this highway could very possibly be located in this area.

The City does not want to approve any project that could interfere with the Highway Department, City Engineering, Public Works, etc. until this important situation is properly coordinated. Due to this situation, the Planning and Zoning Division will call MDOT and request their comments in letter form. This information will be forwarded to you and others. As you know, the location of a highway in this area would not only affect your pit area but would affect the City's water, sewer and related infrastructure facilities, roadway/right-ofway, drainage conditions, existing homes, etc.

- 2. The City's Engineering Department forwarded a letter to Mr. W. C. Fore on August 5, 2003. This was a very important and technical letter requesting various engineering inputs, drawings, etc. which must be submitted, reviewed and approved by the Engineering Department. A copy of this August 5, 2003 letter to Mr. Fore is enclosed.
- 3. The August 27, 2003 letter to Mr. W. C. Fore from the Building Code Services division within the Urban Development Department is enclosed. This letter outlines the last permit you must obtain before you start your project.
- 4. Also enclosed is a copy of a July 22, 2003 letter to Mr. Webb from Mr. Ronald Krismann, Chief of the Regulatory Branch, Operations Division (COE), requesting coordination between your project and his office. This needs to be addressed unless it has already been accomplished. Two points in this letter specifically states: "If you wish to proceed with the Gulfport borrow pit proposed by Mr. Fore, please advise at the earliest so we can issued a public notice and begin our re-evaluation

Also, be advised that of your DOA permit. additional impacts to wetlands will require mitigation." It further states: appropriate "Pending our evaluation and permit modification, the Gulfport site shall not be used as a source of fill for the port expansion." I am assuming that the proper coordination has been completed regarding this July 22, 2003 letter to Mr. Webb, however, this office has received no further information other than a copy of the enclosed letter as to the Please provide us with your present status. response.

5. Mr. Fore stated during our previous meeting that within the 100 to 150-foot buffer strips around the pit area, a road with a structure and possibly some recreational facilities was being considered for construction within this area. You should check with DEQ or other appropriate agencies to find out whether this type of development can take place within these buffer areas. Also, your site plan shows a 100-foot buffer strip on the 34<sup>th</sup> Avenue side and a 150-foot buffer along the sediment basins. Please re-check and make sure that all buffer strips, as shown, meet DEQ requirements.

This letter outlines that the review process has taken place, a special meeting was called between City agencies, review comments have been addressed accordingly, a special Zoning Board and Planning Commission meeting has been established for September 9, 2003 as set forth in this letter, and it is the general consensus of all City departments involved that a recommendation will be made for the issuance of a <u>conditional</u> Special Exception Use permit. This will enable the State Department of procedure Environmental Quality to begin their review process as set

4

forth in their July 30, 2003 letter to Mr. Fore (copy enclosed).

The City wants to thank Mr. W. C. Fore for his quick response and working with Mr. Brion Capo, the City's tree advisor. The tree permit application has been approved.

If any additional information is needed, please do not hesitate to contact us and we will be more than happy to meet at your convenience.

Sincerely,

Ray Éaton Planning Administrator

Encls.

CC: Mayor Ken Combs Mr. Kris Riemann Mr. George DeCoux Mr. Jerry Smith Mr. Harry Hewes Mr. W. C. Fore Mr. Kelvin Jackson Ms. Sandy Baylor Mr. Ronald Jones Ms. Paula Doyle Mr. Bill Powell Mr. Jerry Cain, PE & DEE, Chief, Environmental Permits Div., DEQ Mr. Ken McCarley, Office of Geology Mr. Robert Seyfarth, Water Quality Management Branch

# ATTACHMENTS

(These attachments do not include several letters from Mr.

Kelvin Jackson – Urban Development Department)



DEPARTMENT OF THE ARMY MOBILE DISTRICT, CORPS OF ENGINEERS P.O. BOX 2288 MOBILE, ALABAMA 36628-0001

July 22, 2003

REPLY TO ATTENTION OF:

Regulatory Branch Operations Division

SUBJECT: Department of the Army (DOA) Permit Application Number MS96-02828-U, Mississippi State Port Authority

Mississippi State Port Authority Attention: Mr. John Webb Post Office Box 40 Gulfport, Mississippi 39502

Dear Mr. Webb:

Reference is made to your DOA permit to expand the State Port at Gulfport, Harrison County, Mississippi.

It has come to our attention that Mr. W. C. Fore proposes to open a borrow pit (Harreld Pit) located in Gulfport to provide fill for the Port's expansion. It appears that wetlands comprise approximately 42 percent of borrow pit property.

Please be advised that the evaluation of your permit to expand the port was based on borrow material being obtained only from "upland sources", that is, <u>no impact to wetlands</u>. The utilization of the new borrow pit proposed by Mr. Fore, or any other borrow pit which impacts wetlands will require additional coordination and evaluation of your DOA permit prior to use.

If you wish to proceed with the Gulfport borrow pit proposed by Mr. Fore, please advise at the earliest so we can issue a public notice and begin our reevaluation of your DOA permit. Also be advised that additional impacts to wetlands will require appropriate mitigation.

Pending our evaluation and permit modification, the Gulfport site shall not be used as a source of fill for the Port expansion.

If I can be of further assistance, please contact me or Mr. John McFadyen at (251) 690-3261.

Sincerely,

Ronald <sup>(</sup>A. Krizman Chief, Regulatory Branch Operations Division

#### Copy Furnished:

Brown and Mitchell 521 34th Street Gulfport, Mississippi 39507

Mr. W. C. Fore Post Office Box 3958 Gulfport, Mississippi 39505

Mississippi Department of Environmental Quality Office of Pollution Control Post office Box 10385 Jackson, Mississippi 39289-0385

Mississippi Department of Marine Resources 1141 Bayview Avenue, Suite 101 Biloxi, Mississippi 39530

City of Gulfport Department of Urban Development Planning Division 1410 24th Avenue, Room 206 Gulfport, Mississippi 39501

Mr. Chris Lagarde 2424 14th Street Gulfport, Mississippi 39501



STATE OF MISSISSIPPI David Ronald Musgrove, Governor MISSISSIPPI DEPARTMENT OF ENVIRONMENTAL QUALITY CHARLES H. CHISOLM, EXECUTIVE DIRECTOR

July 30, 2003

Mr. W. C. Fore, President W. C. Fore Trucking Inc. Post Office Box 3058 Gulfport, Mississippi 39505

Dear Mr. Fore:

Re: W. C. Fore Trucking Inc., Harreld Pit Harrison County Water Ref. No. MS0058912

The Department of Environmental Quality (Department) Environmental Permits Division (EPD) staff has reviewed your applications for coverage under the Mining Storm Water Discharge National Pollutant Discharge Elimination System (NPDES) General Permit and an individual NPDES permit for the discharge of process wastewater. Additionally, EPD staff has completed a review of your response to a Letter of Deficiency (LOD) issued by the Department on June 26, 2003. EPD has met internally with other Department divisions associated with this project; therefore, the following comments incorporate the regulatory requirements for permit issuance managed by the Environmental Permits Division, the Office of Geology, and the Water Quality Management Branch and represent a full review of the proposed project. The Department does not anticipate issuing any additional letters of deficiency regarding the currently proposed project, unless your response to the issues outlined herein requires further clarification.

The Department is aware of recent conversations between the Mobile District Corps of Engineers (COE) and W. C. Fore Trucking, Inc., regarding the avoidance of the wetlands located within the planned excavation area to address the COE concerns regarding the Port expansion project. Please be aware that any change in the proposed operations or project footprint currently on file with the Department, resulting in a modification of the project currently being considered by the Department for permit issuance, may result in an additional LOD to address the proposed modifications. Furthermore, regardless of whether a COE 404, Dredge and Fill permit is required by the COE, the Department has concerns regarding the protection of the wetlands and secondary adverse impacts to those wetlands on site, which must be adequately addressed prior to completing the permitting process.

18002 PER20030001

Department comments are separated into the distinct office, division or branch from which the issue originated. Your response should be detailed and address every aspect of the offered comment. The comments may be related to completeness of the application or technical aspects of the required information.

Environmental Permits Division:

- 1. EPA Form 1 and Form 2D require the signature of a responsible official. A duly authorized representative signature is not acceptable as established by Chapter 1, Section II.C.1.a of the Mississippi Wastewater Regulations and 40 CFR 122.22(a)(1). Therefore, please complete and have the appropriate responsible official sign the enclosed Form 1 and Form 2D. The responsible official may be the president or vice-president of the company.
- 2. Section VII of EPA Form 1 requires the Standard Industrial Classification (SIC) Codes for the company and facility. Please add SIC code 1442 as a secondary code to represent the mining operation proposed at this location.
- 3. Section VIII of EPA Form 1 requires the name, as it is legally referred to, of the company or firm that operates the proposed facility. Please provide the full business name "W. C. Fore Trucking, Inc." in this section.
- 4. Section XI of EPA Form 1 requires the submittal of a topographic map that includes the following:
  - a. the area extending at least one (1) mile from the property boundary;
  - b. the legal boundaries of the property;
  - c. the boundaries of the mining operation;
  - d. location of the sedimentation/retention basin;
  - e. the process water discharge point to the receiving stream;
  - f. the route the discharged process water will flow from the basin to the discharge point.
- 5. Section I of EPA Form 2D requires the latitude and longitude of the discharge point. If the information provided does not refer to the discharge point from pipe to receiving stream, please provide that latitude and longitude.
- 6. Section III.A of EPA Form 2D requires the expected amount of process water to be discharged from each outfall. The values provided do not appear to include storm water. Please include the expected storm water to be collected and discharged from the basin. If you expect the amount from storm water to be negligible, please indicate that in this section.
- 7. Section III.B of EPA Form 2D requires a line drawing of the facility and proposed operations. This line drawing should include the route taken by water in the proposed facility from intake to discharge. The drawing should also include all sources of wastewater including process/production areas, and storm water run-on/run-off.

18002 PER20030001

The following comments refer to your response of July 7, 2003, to the LOD issued June 26, 2003:

- 8. Based on your response regarding the proposed location of the sedimentation/retention basin and the associated outfall/discharge point, a pipe will be installed from the basin to the receiving stream, an existing ditch located east of the railroad and south of your property. The installation of the pipe appears to involve the burrowing of the pipe under two (2) public roads. Please provide a copy of an authorization for this proposed activity from the City of Gulfport. Furthermore, it appears that this will also impact the railroad and/or the associated right-of-way. Please provide a copy of an authorization from the railroad owner for the proposed activity.
- 9. EPD staff requested that W.C. Fore Trucking acknowledge and accept the required buffer distances from the perennial stream located on this property. As indicated in the LOD issued June 26, 2003, this perennial stream runs first south to north and thence east to west, bisecting your property, including the proposed mining area, as determined by a review of the topographic map for this area. According to your response, the perennial stream runs east to west and is located north of the mining area in its entirety. Please provide a stream mapping report as prepared and certified by an independent consultant, such as a wetlands consultant, that indicates the actual location and flow direction of the perennial stream. Enclosed please find a copy of the topographic map that indicates the location of the stream for your information and review.
- 10. Your response indicated that an 8-inch (8") submersible pump will be utilized to maintain a low fluid level in the mining area so that a track hoe may be utilized for the mining method of operation. Please provide the manufacturer details related to the pump proposed, specifically the pumping rate.
- 11. Based on the scale provided on the survey map, the sedimentation basin does not meet the 150 foot buffer requirement on the southern edge. The measurement is made from the outer edge of the basin to the property line. Please confirm that the basin will be designed/constructed such that the 150-foot buffer requirement will be complied with or provide a letter of authorization for a reduction to the buffer distance from the City of Gulfport.
- 12. A review of the revised Storm Water Pollution Prevention Plan (SWPPP) states: "Storm water shall drain from the site through existing natural watercourses." The SWPPP also states: "The receiving waters will be Brickyard Bayou to the south of the project." Furthermore, you have indicated that all wastewaters will be collected and discharged to Brickyard Bayou. But "existing natural watercourses" will, apparently, flow to Turkey Creek. As indicated in the previous LOD, Turkey Creek is on the 303(d) list as an impaired waterbody. Therefore, the SWPPP should be updated and the management of all storm water originating from disturbed areas modified to address more adequately the prevention of adverse impacts to Turkey Creek.
- 13. The submitted SWPPP does not indicate anticipated storm water flow direction/patterns, storm water control methods, control method implementation schedule specific to the operation of this site, installation methods, and planned location of said control methods. The nature of this site requires the SWPPP to be very specific when addressing these issues. Furthermore, the scaled site map provided does not include the planned control methods or planned locations of the

control methods. Please revise the SWPPP and site map to address these issues. Again, because of the number of environmental concerns at this location, it is necessary that the SWPPP be very specific in addressing storm water control and groundwater flow control.

14. The final receiving stream for the anticipated wastewater is Bernard Bayou. A Total Maximum Daily Load study has been completed for this receiving stream. While the proposed discharge does not, apparently, have an immediate impact to Bernard Bayou, the confluence between Brickyard Bayou and Bernard Bayou may be impacted. Therefore, W.C. Fore Trucking, Inc., may be required to sample the groundwater and analyze the same for certain metals and/or toxics to ensure no further adverse impacts to Bernard Bayou. The Department will endeavor to complete this aspect of the permit review process in the very near future and provide you with guidance related to this possible groundwater sampling and analysis.

The following comments are related to the permit and associated application from the Office of Geology (Geology):

- 15. Geology staff has indicated that the proposed method of operation outlined in the surface mining application (open pit) does not appear to be a manageable operation method for this site because of the depth of the mining operation and the expected level of groundwater. Please address the planned method of operation for the proposed site. An adequate response may be similar to your response to Item #10 above.
- 16. Geology regulations require a 100-foot buffer distance between mining operations and any public road. The buffer zone distance is measured from the property boundary to the outer edge of the road right-of-way. Please confirm that the required buffer distance will be met or provide a letter from the City of Gulfport allowing a reduced buffer distance.
- 17. Geology regulations require a 300-foot buffer distance between the property and all occupied dwellings. An occupied dwelling is a dwelling occupied on a consistent basis by someone other than the permit applicant. Please confirm that the site complies with this criteria and that all dwellings that meet the aforementioned definition are considered.
- 18. Please provide the total acreage to be disturbed or otherwise impacted by the proposed mining operation. This acreage should include, but is not limited to, wastewater control measures, storage areas, stockpile areas, equipment staging areas, excavation areas, sedimentation/retention basin, and all site security measures to be installed. Please be aware that the aforementioned activities cannot be planned within the required buffer zones as established by the Geology Regulations. Please also provide the exact acreage to be mined and/or excavated.
- 19. Please provide an updated reclamation plan. This plan should detail the final planned condition of the excavated areas as well as the surrounding impacted areas. Please ensure that no high-walls are intended for the site and that the maximum slope of the banks and bed of the planned lake/pond is no greater than 3:1.
- 20. Currently, the planting frequency is once/year. Based on the information currently available regarding this proposed site, this frequency appears to be inadequate. Please increase the planting frequency and include a mulching rate during the planting and maintenance of the area.

Furthermore, if W.C. Fore Trucking, Inc., believes that the currently proposed planting frequency is adequate, please provide a narrative explanation that supports the current planting frequency. However, mulching of the site is a necessary activity for the establishment of vegetative cover and must be included in the planting proposal for this site.

- 21. W.C. Fore Trucking, Inc., has indicated that the cost of reclamation for this site is \$300.00 per acre. The Geology Regulations require a minimum bond of \$500.00 per acre. Although W.C. Fore Trucking, Inc., has provided an adequate bond for this mining site above the \$500.00 per acre requirement, please update the cost of reclamation listed to reflect compliance with the established regulations.
- 22. Geology requires the re-submittal of a scaled site map. The site map should include the mining permit boundary (all impacted areas as identified in Item #18 above), the mining/excavation acreage, north direction arrow, and all other pertinent information related to the development of this proposed mining site. The site map submitted should match all other map/drawing submittals to other offices of the Department.
- 23. Please provide a copy of the issued or executed special exceptions and other required City of Gulfport permits.
- 24. Since the original application to Geology for a surface mining permit was submitted, the applicant has made changes in the mining and reclamation plans, the location of the pit, and the acreage affected. Because of these proposed changes, the surface mining permit issued by Geology will have to be presented to the Permit Board for modification and reissuance. Pursuant to the Geology regulations, a modification fee of \$50.00 is required for any modification or reissuance of a surface mining permit.

From the Water Quality Management Branch:

25. The Water Quality Management Branch staff has discussed the proposed project as currently presented with the Mobile District Corps of Engineers (COE). Based on this discussion, the COE has confirmed that a Section 404 (Dredge and Fill) permit is not required. Therefore, a Section 401 Water Quality Certification from the Department is not required. However, the Department is concerned about the relationship of your project to the State Port at Gulfport expansion project. The Port project's Section 404 Permit only allows for fill material from an upland source. The Mobile COE has written Mr. John Webb of the Mississippi State Port Authority (and provided you a copy dated July 22, 2003) regarding this issue. The COE advises that if additional wetlands impacts are proposed by the Port expansion, a re-evaluation of the project will be required. This would result in a modification of the COE permit to the State Port, including wetlands mitigation, and therefore, a delay in implementation of the project.

The required process for the issuance of an individual NPDES such as this involves an application review for completeness as well as a review for technical deficiencies in the information provided. The Department has conducted both the completeness and technical review and the comments outlined above are a result of those reviews. Once the application for permit issuance is deemed

complete and technically correct, a draft permit and permit rationale will be prepared by EPD staff. You will have the opportunity to review this draft permit and rationale. Once your review is complete, the Department will provide the Environmental Protection Agency (EPA) with a copy of the proposed permit and rationale. The EPA must accept the draft permit and the requirements therein. The EPA has a minimum of thirty days to review the draft permit. Upon EPA approval of the draft permit, the Department will issue a 30-day Notice of Public Hearing to solicit comments regarding the proposed project and permit from the general public, prior to preparing any recommendation for the Mississippi Environmental Quality Permit Board (Permit Board). All comments received during the public comment period or the public hearing will be considered by Department staff, and modifications made to the draft permit as necessary will be completed, prior to presentation to the Permit Board. Please be aware that mining operations cannot be initiated until all required permits have been issued.

As you have been previously informed, an evidentiary hearing has been requested related to the mining permit issued to W.C. Fore Trucking, Inc. The requested hearing will not be scheduled until the Permit Board has acted on the NPDES application currently under review. Any evidentiary hearings necessary at that time concerning this project then will be consolidated into one formal hearing.

Please be aware that the Department does not intend to present this application for Permit Board consideration until such time as all local government approvals, variances and/or exceptions have been issued.

If you have any questions regarding the application or the permitting process, please contact Michelle Vinson of my staff at 601-961-5040.

Sincerely.

Jerry W. Cain, P.E., DEE Chief, Environmental Permits Division

cc: Kelvin Jackson, City of Gulfport Ken McCarley, Office of Geology Robert Seyfarth, Water Quality Management Branch

KEN COMBS Mayor CITY of GULFPORT

WILLIAM W. POWELL, P.E. Director of Engineering

ENGINEERING DEPARTMENT 4050 Hewes Avenue Gulfport, Mississippi 39507 Telephone (228) 868-5815 Fax (228) 868-5822



WHERE YOUR SHIP COMES IN-

Mayor-Council Form of Government

August 5, 2003

Jimmie Jenkins Councilman, Ward One

Richard Rose Councilman. Ward Two

Ella Holmes-Hines Councilwoman, Ward Three

Kim B. Savant Councilman, Ward Four

Ricky Dombrowski Councilman, Ward Five

Charles E. Teston Councilman, Ward Six

Billy Hewes Councilman, Ward Seven

Mr.W.C. Fore W.C. Fore Trucking P. O. Box 3058 Gulfport MS 39505

Re: Request for Outfall Discharge W. C. Fore Strip Mine, 33<sup>rd</sup> Street

Dear Mr. Fore:

On August 4, 2003 you came by my office to request a letter from the City granting you permission to utilize the existing ditch on the west side of the KCS railroad right-of-way as an outfall for the effluent from your sedimentation basin/detention pond. According to the Clifford Crosby survey dated June 3, 2003, the location of this discharge point is noted as "OUTFALL" on the drawing, and is located in an apparent City easement, at the southeast corner of Parcel "C". You provided me with a copy of the Clifford Crosby survey.

You stated that you planned to pipe the entirety of the outfall from the sedimentation basin to the outfall ditch, and that W.C. Fore Trucking, Inc., would be the owner of this line and therefore responsible for all operation and maintenance.

Your request is approved, contingent on the following understandings, terms and conditions:

- 1. All effluent from your outfall must meet all requirements of your Stormwater Pollution Prevention Plan, and must be in conformance with all water quality requirements of the City ordinances and the Mississippi Department of Environmental Quality.
- 2. W. C. Fore Trucking, Inc. will be the owner of the outfall line in its entirety, from the sedimentation basin north of 33<sup>rd</sup> Street to its discharge, and will be responsible for all operation and maintenance of the outfall line.
- 3. Engineering drawings showing all proposed work in City easements and public rights-of-way must be submitted for approval by the Engineering Department and

Public Works Department prior to beginning construction. These drawings should be prepared by a Registered Professional Engineer and should show all relevant data, including but not limited to grades, elevations, topographic features, existing utilities, erosion control methods, pavement repair materials and specifications for all work.

- 4. For work within the City right-of-way, only reinforced concrete pipe is permitted. For the discharge point at the KCS railroad ditch, permanent erosion control must be provided.
- 5. Any improvements to the existing City storm drainage required as a result of the proposed outfall discharge will be done by W.C. Fore Trucking, Inc. at its cost. The engineer for W. C. Fore Trucking shall provide to the City the estimated flow volumes at the discharge point.

6. Following the completion of the work, W. C. Fore Trucking will submit as-built record drawings to the Engineering Department.

The purpose of this letter is solely to provide approval in principle of the proposed discharge to the City storm drainage system. Approval to construct will be granted only after all of the above requirements have been met. Failure to comply with the terms and conditions of this letter, including all reasonable requirements of the City, will result in the invalidation of this contingent approval.

Sincerely.

William W. Powell, P.E. Director of Engineering

WWP/cb

Attachment: Clifford Crosby Survey, signed 6/3/03

cc: (w/o attachments) Mayor Combs Harry Hewes Kris Riemann Sandy Bayor George DeCoux Jerry Smith

Received By:

Date: 3-5-03



"Where your ship comes in"

KEN COMBS Mayor

Jimmie Jenkins Councilman, Ward One

Richard Rose Councilman, Ward Two

Ella Holmes-Hines Councilwoman, Ward Three

Kim B. Savant Councilman, Ward Four

Ricky Dombrowski Councilman, Ward Five

Charles E. "Chuck" Teston Councilman, Ward Six

Billy Hewes Councilman, Ward Seven

DEPARTMENT OF URBAN DEVELOPMENT

> SANDY BAYLOR Director

Community/Economic Development Division 228-864-5657 Fax: 228-214-4487

Planning Division 228/868-5710 Fax: 228-868-5708

Building Code Services 228-868-5715 Fax: 228-868-5716

1410 24th Ave. Gulfport, MS 39501

P.O. Box 59 Gulfport, MS 39502





August 27, 2003

Mr. W. C. Fore W. C. Fore Trucking, Inc. P. O. Box 3058 Gulfport, MS 39505

Re: Harreld Pit; SXU Permit Application Case File Number0308ZB114/0208PC115

Dear Mr. Fore:

After obtaining the Special Exception Use Permit from the City of Gulfport and the other federal and/or state permits, you must obtain a permit from the Building Code Services office for the site improvements and the excavation of sand at the above referenced location in accordance with Ordinance #2331 and Section 7-5 (e) of the Code of Ordinances, City of Gulfport, MS. The permit fee shall be based on the value of the project.

If you have any questions or comments, you may contact this office at 228-868-5715.

Sincerely,

. Jones

Ronald R. Jones, CBO Building Official





# PERMIT RATIONALE FOR ISSUANCE W C Fore Trucking Inc., Harreld Pit Harrison County Gulfport, Mississippi Water NPDES No. MS0058912 August 20, 2003

# I. FACILITY INFORMATION

Facility Name: W C Fore Trucking Inc, Harreld Pit Facility Address: 33rd Street and 34th Avenue Gulfport, MS 39505

Permit No.: MS0058912 SIC: 1629 Permit Writer: Michelle Vinson EPD Branch: Mining and Solid Waste Management Branch

# II. NATURE OF BUSINESS

The applicant has proposed the surface mining of approximately 49 acres of materials to a depth of 25 feet below natural grade in Section 33, Township 7 South, Range 11 West, Harrison County.

# III. EFFLUENT AND RECEIVING STREAM FLOW DATA

There is one proposed outfall from this site. Wastewater will be discharged to an unnamed tributary thence to Brickyard Bayou.

# IV. 303(d) ISSUES

Neither the unnamed tributary nor Brickyard Bayou are listed on the 2002 State of Mississippi 303 (d) list of impaired waterbodies. However, Bernard Bayou is listed and Brickyard Bayou ultimately discharges to Bernard Bayou.

# V. TYPE OF WASTEWATER TREATMENT:

The applicant proposes the construction of a sedimentation basin to allow settling time prior to discharge from the site.

# VI. EPA APPLICABLE CATEGORICAL GUIDELINES

None.

# VII. DATA FROM APPLICATION FORM 2D

Parameter	Maximum Daily Value
None	

# VIII. WATER QUALITY LIMITATIONS BASED ON WASTELOAD ALLOCATION

Parameter	Average
None	

# IX. CATEGORICAL GUIDELINE LIMITATIONS CALCULATIONS

Not Applicable

X. TOXICITY SCREENING

Not Applicable

# XI. PROPOSED FINAL LIMITATIONS

#### 1. Average Permit Limitations

			Water	Present	Proposed	
		Categorical	Quality	Permit	Permit	
Outfall	Parameter	Limitation	Limitation	Limitation	Limitation	Basis
001	Flow	None	None	None	Report	BPJ
001	BOD <sub>5</sub>	None	None	None	Report	BPJ
001	TSS	None	None	None	Report 30MS	BPJ
001	Oil & Grease	None	None	None	Report	BPJ

### 2. Maximum Permit Limitations

			Water	Present	Proposed	
		Categorical	Quality	Permit	Permit	
Outfall	Parameter	Limitation	Limitation	Limitation	Limitation	Basis
001	Flow	None	None	None	Report	BPJ
001	BOD <sub>5</sub>	None	None	None	Report	BPJ
001	TSS	None	None	None	Report 60 N	BPJ
001	Oil & Grease	None	None	None	Report	BPJ

Sampling must be conducted twice per month and reported montly.

# XII. BPJ STATEMENT:

It is our Best Professional Judgement that the foregoing limitations represent BPJ.

# Mississippi Department of Environmental Quality Office of Pollution Control Environmental Permits Division

# **Project Awareness Checklist**

The primary purpose of this checklist is to allow early identification of "big picture" items that could affect EPD's permitting decisions. The checklist will be filled out by the permit manager, with input from the permit applicant as needed. Many of the questions will be answered after the pre-application meeting. The applicable portions of the checklist should be filled out prior to developing the draft permit. The checklist should be attached to the permit action form (PAF).

This checklist does not establish or affect legal rights or obligations. This checklist does not establish or affect procedural requirements for the development or issuance of permits. MDEQ is under no obligation to complete any or all of this checklist.

References to web sites or other sources external to MDEQ are intended for informational purposes only and do not imply any official MDEQ endorsement of, or responsibility for, the opinions, ideas, reliability, data or products presented at those locations, or guarantee the validity of the information provided.

# Name of facility

W C Fore Trucking Inc, Harreld Pit

# **AI #**

18002

# **Permit type**

☑ Issuance

□ Reissuance without Modification

ModificationReissuance with Modification

 $\square$  Routine  $\square$  Priority

# Critical path

🛛 Air

🗹 Water

□ Hazardous Waste

□ Solid Waste

**Notes/Comments** 

	B3.	Are there <u>universal waste</u> considerations? (Examples: used oil, car batteries, fluorescent tubes.)		
C. Solid	Waste	Section Not Applicable 🗹		
	C1.	<ul> <li>Is this a new or existing solid waste management facility?</li> <li>These projects may have opposition.</li> <li>Does the existing facility (or other facilities owned or operated by the applicant) have a history of non-compliance? □Yes / □No / □NA</li> <li>Has a disclosure statement been filed? □Yes / □No / □NA</li> <li>Is the application a result of enforcement action by ECED? □Yes / □No / □NA</li> </ul>		
	C2.	<ul> <li>Will solid waste be sent to a third-party landfill?</li> <li>Contact the landfill owner to verify that the landfill can and will accept the waste.</li> <li>Does the County Solid Waste Management Plan need to be modified? □Yes / □No / □NA</li> </ul>		
D. Water		Section Not Applicable		
	D1.	<ul> <li>Will the facility discharge wastewater to a third-party wastewater treatment plant (WWTP)?</li> <li>Is the WWTP willing and able to accept the discharge?</li> <li>Yes / □No / □NA</li> <li>Is a pretreatment permit needed? □Yes / □No / □NA</li> </ul>		
	D2.	<ul> <li>Review Permit Board Policy on Suitable Points to Discharge Treated Wastewaters, January 2002 for acceptable locations of new discharges. (The document is located in the Knowledge Center.)</li> <li>Specific locations where wastewater discharges are prohibited or are strongly discouraged include: <ul> <li>Ross Barnett Reservoir and surrounding drainage basin</li> <li>Old Run Tombigbee River north of Fulton</li> <li>Pickwick Lake</li> <li>Mississippi Sound (including the coastal waters)</li> <li>Okatoma Creek</li> <li>Wolf Creek</li> <li>Red Creek</li> <li>Black Creek (located south of Hattiesburg)</li> </ul> </li> <li>Typically, lakes, reservoirs, bayous, ponds or other confined, low flushing waterbodies, and drainage ways leading to them, are not suitable points of discharge.</li> </ul>		

1 .

.

•		
		<ul> <li>Check with WQAB/Standards, Regional Offices, Mississippi Department of Wildlife, Fisheries, and Parks, and Mississippi Forestry Commission.</li> <li>Discharge is discouraged. Consider alternative receiving streams/locations or no-discharge systems.</li> <li>Have distances of actual water contact activity been evaluated? □Yes / ☑No / □NA</li> </ul>
	D9.	<ul> <li>Is the receiving stream classified as an ephemeral stream?</li> <li>Check with WQAB/Standards</li> <li>Alternate discharge points or no-discharge systems must be investigated before this stream is considered.</li> </ul>
	D10.	<ul> <li>Will the project violate water buffer zone requirements?</li> <li>How is the surrounding area zoned?</li> <li>Will there be a discharge near a state forest or park or other recreational area? □Yes / □No / □NA</li> </ul>
	D11.	<ul> <li>Has the stream been proposed for inclusion in the State Scenic Streams Stewardship Program (Section 51-4 et seq., Mississippi Code)?</li> <li>As of March 12, 2003, the streams include <ul> <li>Chunky Creek in Newton County from the confluence of Chunky Creek and Tallasher Creek.</li> <li>Chunky River in Newton, Lauderdale and Clarke Counties to the junction with the Chickasawhay River in Clarke County.</li> <li>Magee's Creek in Walthall County from the confluence of Varnell Creek to the Bogue Chitto River.</li> <li>Tangipahoa River in Pike County beginning at U.S. Highway 51 and extending to the Mississippi-Louisiana state line.</li> <li>Wolf River in Pearl River, Hancock, Stone and Harrison Counties from Highway 26 in Pearl River County to the Bay of St. Louis in Harrison County.</li> </ul> </li> <li>Discharge is discouraged. Consider alternative receiving streams/locations or no-discharge systems.</li> </ul>
	D12.	<ul> <li>Will the facility obtain water from an existing Public Water System (PWS)?</li> <li>Does the PWS have adequate capacity? □Yes / □No / □NA Contact MSDH/Division of Water Supply if needed.</li> <li>Check with OLWR if the water use will be ≥300,000 gpd or if the PWS will need a permit modification.</li> </ul>
		<ul> <li>Will the facility use surface water or build a dam?</li> <li>Check with OLWR for permit requirements.</li> <li>Check with WQMB for requirements regarding intake structures or wetlands issues.</li> </ul>

-

1

.

١





- What is the nature of the historical compliance problems (if applicable)?
- Are there any pending agreed orders? □Yes / □No / □NA

 $\square$   $\square$  F4. Are there EJ considerations?

- Review demographic maps and per capita income information.
- Does the area around the site appear to be a low-income or minority area?

ØYes / □No / □NA

- Is there a significant amount of industrial activity? ☑Yes / □No / □ NA
- Are there indications that there is a significant population of non-English-speaking people near the site? □Yes / ☑No / □NA
- Are we aware of any variances or violations in local zoning?
   ☑ Yes / □No / □NA
- Are there quality of life issues? ☑ Yes / □No / □NA
- Contact the EJ coordinator if there appear to be EJ concerns.
- Determine what kind of additional public information activities need to be done.
- $\square$   $\square$  F5. Has it been determined that there is public interest in this project?
  - Is there organized public opposition? □Yes / ☑No / □NA
  - Who is the opposition?
     Representative Francis Fredricks
  - Has there been media coverage or the possibility of media coverage?
     ☑Yes / ☑No / □NA
  - Are there regulation changes on the horizon that would result in more stringent requirements for the project? □Yes / ☑No / □NA
  - Are there actual, potential, or alleged human health or environmental impacts? ☑Yes / □No / □NA

If yes, explain.

Area is surrounded by residential area with a number of children. The site will be re-claimed through creating a lake which may endanger the children. The project also involves the excavation of approximately 7 acres of wetlands.

- $\square$   $\square$   $\square$  F6. Are there cumulative
  - Are there cumulative impact issues?
    - Is there a concentration of emissions in the area? □Yes / ☑No / □NA
    - Research by reviewing files, etc. for effects of past projects, the effects of current projects, and the effects of probable future projects. It includes the effects of other projects which interact with this project and, together, are considerable.
    - Is GIS information available? □Yes / ☑No / □NA Has it been used? □Yes / □No / ☑NA

8/20/05 m



# ANTIDEGRADATION POLICY REVIEW CHECKLIST

#### Facility/Waterbody ID

- 1. Facility Name: LOC Fore Trucking Inc Harreld Pit
- 2. NPDES Permit No.: MS00 5891 Outfall Serial No.: 001
- 3. County: Heerism
- Name of Receiving Waterbody R.M.
   Use Classification: Fight Cold life
- body R.M. of Brideyed Bayon

Applicability of Antidegradation Policy

- 6. Is this a new or expanding discharge? If yes, continue.
- 7. Does background water quality exceed Criteria? Yes\_\_\_\_ No \_\_\_\_ If yes, continue.
- 8. Does discharge lower water quality from background levels? Yes \_\_\_\_\_ No \_\_\_\_ If yes, continue.

Comments: New discharge - no data available

### Alternatives Analysis

Comments: <u>alternative discharge pt chasen to</u> auptid 303(d) verenning stream

Socio-Economics vs. Water Quality Issues

10. Are there any socio-economic or environmental/public health issues which would justify the proposed degradation. Yes <u>X</u> No <u>X</u> If yes, continue.

Comments: Site is located playedy to revislated acia and light industrial. Site will motall securely force,

# DRAFT

#### Public Review/Input

11. Was notice published indicating that an antidegradation policy review had been conducted for this discharge and was available for review? Yes \_\_\_\_\_ No \_\_\_\_\_ Were comments/input received? Yes \_\_\_\_\_ No \_\_\_\_ If yes, note below.

Comments: <u>caticlegration should be included</u>

### Final Action

- 12. Were comments on antidegradation significant? Yes \_\_\_\_\_ No \_\_\_\_\_ If yes, redraft permit. If no, continue.
- 13. Permit issued as drafted. Yes \_\_\_\_ No \_\_\_ Date: \_\_\_\_\_

Since no chaliptical data is available at this time, antidegratin review may be conducted after premit issuace.

28 TH ST ELE

#### VIII. Rental Schedule - Cost Per Hour

<ul> <li>A. Auditoriums</li> <li>1. Gulfport High School</li> <li>2. BVMS/GCMS</li> <li>3. Elementary Schools</li> </ul>	Non-Charging \$50.00 25.00 25.00	Charging \$100.00 50.00 50.00
<ul> <li>B. Gymnasiums *</li> <li>1. B. Frank Brown</li> <li>2. BVMS/GCMS/GHS</li> <li>3. Elementary Schools</li> </ul>	\$50.00 25.00 25.00	\$100.00 50.00 50.00

\* Long term (seasonal) use of gymnasiums may be arranged at reduced rates of \$20.00 per two hour blocks.

<ul> <li>C. Classrooms</li> <li>1. GHS</li> <li>2. BVMS/GCMS</li> <li>3. Elementary Schools</li> </ul>	\$15.00 15.00 15.00	\$ 30.00 30.00 30.00
<ul> <li>D. Cafeterias *</li> <li>1. GHS</li> <li>2. BVMS/GCMS</li> <li>3. Elementary Schools</li> </ul>	\$25.00 20.00 15.00	\$ 50.00 40.00 30.00

\* School kitchens are not to be rented. Banquets or special food service needs are charged according to the cost of food prepared and hours of labor required. (The school administration and/or school principal must schedule these events with the school food service department.)

IX. School facility to be rented. Please complete after reading the other side of form.

School 28th St. Elementary	_Facility and toring
Type of Program Rublit Hearing	
Program Date 9-30-03	Program Time 6.00 pm
Fee(s) to be charged \$	-10:00 pm
Approved by	Date
(Principal)	

I/We hereby certify that I/We shall be personally responsible, on behalf of my/our organization, for any damage or unnecessary abuse of school buildings, grounds, or equipment growing out of

the occupancy of said facility by our organization.

I/We further agree to abide by and enforce the rules and regulations of the Gulfport School District governing the non-school use of school facilities.

Name of Person or Organization <u>Ms. Dept.</u>	OF ENVIRONMENTAL QUALTY
Address 2380 Huy 80W	Business Phone
JACKSON, MS 39204	Residence Phone
Signature of Authorized Agent_ Charles	chin h
Title Executive	

# **GULFPORT SCHOOL DISTRICT** 2010 15TH STREET GULFPORT, MISSISSIPPI 39501

# RENTAL AGREEMENT FOR USE OF SCHOOL FACILITIES

### TERMS AND CONDITIONS

The Gulfport School District shall grant non-school use of school buildings/facilities to civic groups or organizations according to prescribed school board policy. The following policy is set forth by the Board of Irustees:

- School facilities may be used only when they are not needed for instructional or I. – school related activities.
- II. School facilities may be used by the public in accordance with Board policy, local codes, state and federal laws.

III. Any individual group or organization using school facilities shall protect, defend, indemnify and hold the Gulfport School District, its governing board and all district officers and employees free and harmless from any loss, damage, liabilities, cost or expense that may arise during or be caused in any way by such use or occupancy of school property. The Gulfport School District in its sole discretion, may require such group or organization to furnish proof of liability insurance and/or other evidences of its financial ability to satisfy this requirement.

- IV. Person(s) renting buildings or facilities shall be responsible for the protection of school property and/or the welfare/safety and security of person(s) using the school facility. Included in these responsibilities are the following:
  - A. Behavior and conduct of person(s) in attendance;

  - B. Enforcement of "No Smoking" policy;
    C. Prohibiting the possession or consumption of alcoholic beverages;
  - D. Prohibiting the consumption of food or beverage in auditoriums;
  - E. Prohibiting the use or possession of drugs; and,
  - F. Prohibiting the possession of weapons or explosive materials and/or devices.
- V. No group or organization may sublet the use of building or facilities to any other group or organization.
- VI. Any time a group or organization outside the school district is renting/leasing buildings or facilities, a paid school district employee must be on site to open, close and assist in cleaning and maintaining building/facility security.
- VII. A rental fee must be paid to the principal prior to facility use (see rental schedule). The rental fee is based on the following:
  - A. Payment of school personnel for opening and closing of school facilities.
  - B. Payment of custodial services required.
  - C. Payment for utilities (electricity, gas, and water) required.

# PLEASE COMPLETE THE BACK SIDE OF THIS FORM AFTER READING THE ABOVE INFORMATION.



"Where your ship comes in"

KEN COMBS Mayor

Jimmie Jenkins Councilman, Ward One

Richard Rose Councilman, Ward Two

Ella Holmes-Hines Councilwoman, Ward Three

Kim B. Savant Councilman, Ward Four

Ricky Dombrowski Councilman, Ward Five

Charles E. "Chuck" Teston Councilman, Ward Six

Billy Hewes Councilman, Ward Seven

#### DEPARTMENT OF URBAN DEVELOPMENT

SANDY BAYLOR Director

Community/Economic Development Division 228-864-5657 Fax: 228-214-4487

Planning Division 228/868-5710 Fax: 228-868-5708

Building Code Services 228-868-5715 Fax: 228-868-5716

1410 24th Ave. Gulfport, MS 39501

P.O. Box 59 Gulfport, MS 39502 CITY of GULFPORT URBAN DEVELOPMENT DEPARTMENT PLANNING DIVISION

August 13, 2003

Mr. Mickey Bellande C/O W. C. Fore Trucking Co., Inc. P. O. Box 3058 Gulfport, MS 39505

RE: Case File Nos. 0308ZB114 & 0308PC115

Dear Mr. Bellande:

Pursuant to your request, and based on our conversation yesterday, this letter contains additional information still needed by this office in order to properly review everything and pass it on to the other City response agencies, such as, Engineering, Public Works, etc.

Depending on when you can return this material, it is possible that a conditional special exception use could be considered by the Zoning Board and Planning Commission at specially called meetings. Once the Planning Division receives all of the aforementioned requested materials and this information is passed on to the response agencies (Engineering, Public Works, etc.), the Planning Division will submit their findings to both the Zoning Board and Planning Commission. Our response agencies may request more technical documents after reviewing the items currently requested. Whatever the recommendation will be from the Planning Division regarding the special exception use, the Planning Commission and Zoning Board will make the final decision.

If these Boards grant a conditional use, it shall be expressly understood that no work of any kind is to begin on this project until all necessary permits are approved by the appropriate local, state and federal agencies. Upon the Planning Division





receiving all permits and our requested material, the conditions will be met and the project can proceed ahead.

The reason the Planning Division could not complete its review of your project is all the material that was requested was never submitted to the Planning Division. The items that are still needed based on my past letters (which are enclosed), and current discussions, include:

- 1. A current project site plan (same as submitted to other agencies) is needed, if it differs from what has been submitted.
- 2. Only the cover sheet of the permit was submitted. We need the rest of the permit and related documents, as indicated in the letter to you dated August 4, 2003.
- 3. The current site plan does not show the proposed pit area in relationship to the proposed possible highway location. This is needed.
- 4. The utility crossing which you are proposing under 33<sup>rd</sup> Street should be shown in detail.
- Submit the most recent information requested from D.E.Q., which outlines 25<u>+</u> items you must accomplish in order to meet different criteria from state and/or federal agencies.
- Show "supporting open facilities" in letter dated July 9, 2003. This includes drainage and/or swales, which are not shown.
- 7. Show detailed parking arrangements on site plan.
- 8. All buffers should comply with D.E.Q. requirements.
- 9. A tree permit application has not been submitted.

Since you cannot meet the Zoning Board and/or Planning Commission meetings in August, either a special meeting for both Boards may be considered for September or, you can be placed on the regularly scheduled September meeting dates which are September 18th for the Zoning Board and September





25th for the Planning Commission. This situation depends on when you return the requested information.

Even though the City Council has given their approval for the project, it was with the understanding that all needed permits would be secured by you from the necessary agencies and that the appropriate City departments would review the material.

The Urban Development Department is doing everything possible to assist you based on the enclosed letters that you have received from me. If you have any questions, please contact our office and we will meet at your convenience.

Siricefely

Kelvin Jackson Planner I

KJ:ap

Encls.

CC: Sandy Baylor, Director, Urban Development Ray Eaton, Planning Administrator Ronald Jones, Building Official Bill Powell, City Engineer Kris Rieman, Director, Public Works Harry Hewes, City Attorney Jerry Smith, CAO, City of Gulfport Michelle Vinson, D.E.Q. W. C. Fore

3



"Where your ship comes in"

KEN COMBS Mayor

Jimmie Jenkins Councilman. Ward One

Richard Rose Councilman. Ward Two

Ella Holmes-Hines Councilwoman. Ward Three

Kim B. Savant Councilman, Ward Four

Ricky Dombrowski Councilman. Ward Five

Charles E. "Chuck" Teston Councilman, Ward Six

Billy Hewes Councilman. Ward Seven

#### DEPARTMENT OF URBAN DEVELOPMENT

SANDY BAYLOR Director

Community/Economic Development Division 228-864-5657 Fax: 228-214-4487

Planning Division 228/868-5710 Fax: 228-868-5708

Building Code Services 228-868-5715 Fax: 228-368-5716

1410 24th Ave. Gulfport. MS 39501

P.O. Box 59 Gulfport, MS 39502



# CITY*of*GULFPORT

July 2, 2003

Mickey Bellande 192 B Seal Ave Biloxi, MS 39530

Dear Mr. Bellande,

On May 16, 2003, we met to discuss your Map Amendment application. When that meeting ended, I mentioned your sand mining operation on 34<sup>th</sup> Ave, pointing out to you that the City Council approval of the project was contingent on you securing the required permits. This applies to appropriate local, state, and federal permits. A Special Exception approval is the first step in the approval process for any mining activity.

You were given an application for Special Exception approval with a deadline of June 3, 2003, for the July group of hearings. We discussed your plans to start expeditiously. I am concerned that we did not receive your application. That fact seriously delays your plans. We need this time to review the application and meet the publication deadlines prescribed by the zoning ordinance. The next deadline for the Special Exception approval is rapidly approaching. That date is July 8, 2003.

Since we last met, we have had two other discussions about the application for Special Exception approval; the last one was June 23, 2003. You stated your employer's position. Please keep in mind that the City Council's approval of the project was contingent on you securing the required permits. The required local permits included Special Exception approval and a tree permit. I have enclosed a copy of the chart of permitted uses as well as relevant sections of the Tree Protection section of the City of Gulfport's Code of ordinance.

On June 30, 2003 I talk to Mike Bograd at Mississippi Department of Environmental Quality. Mr. Bograd informed me that you were awarded a DEQ permit for surface mining. He pointed out that your DEQ Permit is contingent on you securing the required permits. I also contacted the Department of Marine resources on that same day and was informed that you only filed a letter of intent. Although the property is located in an Uplands area, three of the five soil types (Ponzer, Plummer, and Atmore) on the site are hydric soils indicative of wetlands. These soil types force the application of a DMR permit and may force the Army Corps to revisit your approval as well.

If you need any further assistance please contact me at 228-868-5710. Your submittal will assist us in trying to accommodate your case and time table as soon as legally possible.

Respectfully,

Department of Urbar Planning, Planning Division

Kelvin L. Jačkson Planner I Encl. CC Sandy Baylor Ray Eaton Ronald Jones W.C. Fore



"Where your ship comes in"

KEN COMBS Mayor

Jimmie Jenkins Councilman, Ward One

Richard Rose Councilman, Ward Two

Ella Holmes-Hines Councilwoman, Ward Three

Kim B. Savant Councilman. Ward Four

Ricky Dombrowski Councilman, Ward Five

Charles E. "Chuck" Teston Councilman, Ward Six

Billy Hewes Councilman, Ward Seven



SANDY BAYLOR Director

Community/Economic Development Division 228-864-5657 Fax: 228-214-4487

Planning Division 228/868-5710 Fax: 228-868-5708

Building Code Services 228-868-5715 Fax: 228-868-5716

1410 24th Ave. Gulfport, MS 39501

P.O. Box 59 Gulfport, MS 39502

# CITY of GULFPORT

July 9, 2003

Mickey Bellande 192 B Seal Ave Biloxi, MS 39530

Dear Mr. Bellande,

Thank you for your quick response to my July 2, 2003 letter. When you called on July 7, 2003 you acknowledged that you did not have every thing but wanted turn in as much as possible. Your expression of a willingness to work and obtain all appropriate local, state, and federal required permits was greatly received. I sent via facsimile the section detailing what the ordinance requires for Special Exception approval.

On July 7, 2003, we met to discuss your Special Exception application as you submitted. You gave this office proof of ownership; proof of authority; site plan and payment. In return, you received a copy of you cover sheet with the words "need to turn in supplemental application." You agreed to this quite readily.

This should included:

- We need copies of all appropriate local, state, and federal required permits with their respective conditions on file as called for by the City Council.
- Section VIII (A)(2)(c) requires a site plan, drawn to scale, showing the location and dimensions of existing and proposed structures with supporting open facilities, the ground area to be maintained for the proposed structure or structures.
- Section VIII (B)(2)(b)(4) requirements with close attention being paid to ingress and egress, circulation, and parking to name a few of the requirements. You received this section via facsimile.
- Fencing as we discussed in the context of site security.
- Verification that you contacted and received approval for any roads, drainage, etc. from public works and City Engineering. This along with permits must be accomplished before any work activity begins.

This information submittal will aid you in applying for the various permits you will need.

It is now understood that this Special Exception application <u>solely</u> applies to the Strip Mining activity. The recreation portion of the overall project will be accomplished at a later time through another permit process. This would involve a zoning change and Planning Commission Approval.

The required supplemental application information requested herein must be submitted to this office by July 21, 2003. If this is not met, you will be rescheduled for the September meetings. If you do not meet the deadline for the September Meetings August 5, 2003. You will need to reapply.

If you need any further assistance please contact me at 228-868-5710.

Respectfully, Department of Urban Planning, Planning Division

=

Kelvin L. Jackson Planner I Encl. CC Sandy Baylor Ray Eaton Ronald Jones W.C. Fore

į,

/ [2.

. 4

: 1

ч.





STATE OF MISSISSIPPI DAVID RONALD MUSGROVE, GOVERNOR MISSISSIPPI DEPARTMENT OF ENVIRONMENTAL QUALITY CHARLES H. CHISOLM, EXECUTIVE DIRECTOR

July 30, 2003

Mr. W. C. Fore, President W. C. Fore Trucking Inc. Post Office Box 3058 Gulfport, Mississippi 39505

Dear Mr. Fore:

Re: W. C. Fore Trucking Inc., Harreld Pit Harrison County Water Ref. No. MS0058912

The Department of Environmental Quality (Department) Environmental Permits Division (EPD) staff has reviewed your applications for coverage under the Mining Storm Water Discharge National Pollutant Discharge Elimination System (NPDES) General Permit and an individual NPDES permit for the discharge of process wastewater. Additionally, EPD staff has completed a review of your response to a Letter of Deficiency (LOD) issued by the Department on June 26, 2003. EPD has met internally with other Department divisions associated with this project; therefore, the following comments incorporate the regulatory requirements for permit issuance managed by the Environmental Permits Division, the Office of Geology, and the Water Quality Management Branch and represent a full review of the proposed project. The Department does not anticipate issuing any additional letters of deficiency regarding the currently proposed project, unless your response to the issues outlined herein requires further clarification.

The Department is aware of recent conversations between the Mobile District Corps of Engineers (COE) and W. C. Fore Trucking, Inc., regarding the avoidance of the wetlands located within the planned excavation area to address the COE concerns regarding the Port expansion project. Please be aware that any change in the proposed operations or project footprint currently on file with the Department, resulting in a modification of the project currently being considered by the Department for permit issuance, may result in an additional LOD to address the proposed modifications. Furthermore, regardless of whether a COE 404, Dredge and Fill permit is required by the COE, the Department has concerns regarding the protection of the wetlands and secondary adverse impacts to those wetlands on site, which must be adequately addressed prior to completing the permitting process.

Department comments are separated into the distinct office, division or branch from which the issue originated. Your response should be detailed and address every aspect of the offered comment. The comments may be related to completeness of the application or technical aspects of the required information.

Environmental Permits Division:

- 1. EPA Form 1 and Form 2D require the signature of a responsible official. A duly authorized representative signature is not acceptable as established by Chapter 1, Section II.C.1.a of the Mississippi Wastewater Regulations and 40 CFR 122.22(a)(1). Therefore, please complete and have the appropriate responsible official sign the enclosed Form 1 and Form 2D. The responsible official may be the president or vice-president of the company.
- 2. Section VII of EPA Form 1 requires the Standard Industrial Classification (SIC) Codes for the company and facility. Please add SIC code 1442 as a secondary code to represent the mining operation proposed at this location.
- 3. Section VIII of EPA Form 1 requires the name, as it is legally referred to, of the company or firm that operates the proposed facility. Please provide the full business name "W. C. Fore Trucking, Inc." in this section.
- 4. Section XI of EPA Form 1 requires the submittal of a topographic map that includes the following:
  - a. the area extending at least one (1) mile from the property boundary;
  - b. the legal boundaries of the property;
  - c. the boundaries of the mining operation;
  - d. location of the sedimentation/retention basin;
  - e. the process water discharge point to the receiving stream;
  - f. the route the discharged process water will flow from the basin to the discharge point.
- 5. Section I of EPA Form 2D requires the latitude and longitude of the discharge point. If the information provided does not refer to the discharge point from pipe to receiving stream, please provide that latitude and longitude.
- 6. Section III.A of EPA Form 2D requires the expected amount of process water to be discharged from each outfall. The values provided do not appear to include storm water. Please include the expected storm water to be collected and discharged from the basin. If you expect the amount from storm water to be negligible, please indicate that in this section.
- Section III.B of EPA Form 2D requires a line drawing of the facility and proposed operations. This line drawing should include the route taken by water in the proposed facility from intake to discharge. The drawing should also include all sources of wastewater including process/production areas, and storm water run-on/run-off.

The following comments refer to your response of July 7, 2003, to the LOD issued June 26, 2003:

- 8. Based on your response regarding the proposed location of the sedimentation/retention basin and the associated outfall/discharge point, a pipe will be installed from the basin to the receiving stream, an existing ditch located east of the railroad and south of your property. The installation of the pipe appears to involve the burrowing of the pipe under two (2) public roads. Please provide a copy of an authorization for this proposed activity from the City of Gulfport. Furthermore, it appears that this will also impact the railroad and/or the associated right-of-way. Please provide a copy of an authorization from the railroad owner for the proposed activity.
- 9. EPD staff requested that W.C. Fore Trucking acknowledge and accept the required buffer distances from the perennial stream located on this property. As indicated in the LOD issued June 26, 2003, this perennial stream runs first south to north and thence east to west, bisecting your property, including the proposed mining area, as determined by a review of the topographic map for this area. According to your response, the perennial stream runs east to west and is located north of the mining area in its entirety. Please provide a stream mapping report as prepared and certified by an independent consultant, such as a wetlands consultant, that indicates the actual location and flow direction of the perennial stream. Enclosed please find a copy of the topographic map that indicates the location of the stream for your information and review.
- 10. Your response indicated that an 8-inch (8") submersible pump will be utilized to maintain a low fluid level in the mining area so that a track hoe may be utilized for the mining method of operation. Please provide the manufacturer details related to the pump proposed, specifically the pumping rate.
- 11. Based on the scale provided on the survey map, the sedimentation basin does not meet the 150 foot buffer requirement on the southern edge. The measurement is made from the outer edge of the basin to the property line. Please confirm that the basin will be designed/constructed such that the 150-foot buffer requirement will be complied with or provide a letter of authorization for a reduction to the buffer distance from the City of Gulfport.
- 12. A review of the revised Storm Water Pollution Prevention Plan (SWPPP) states: "Storm water shall drain from the site through existing natural watercourses." The SWPPP also states: "The receiving waters will be Brickyard Bayou to the south of the project." Furthermore, you have indicated that all wastewaters will be collected and discharged to Brickyard Bayou. But "existing natural watercourses" will, apparently, flow to Turkey Creek. As indicated in the previous LOD, Turkey Creek is on the 303(d) list as an impaired waterbody. Therefore, the SWPPP should be updated and the management of all storm water originating from disturbed areas modified to address more adequately the prevention of adverse impacts to Turkey Creek.
- 13. The submitted SWPPP does not indicate anticipated storm water flow direction/patterns, storm water control methods, control method implementation schedule specific to the operation of this site, installation methods, and planned location of said control methods. The nature of this site requires the SWPPP to be very specific when addressing these issues. Furthermore, the scaled site map provided does not include the planned control methods or planned locations of the

18002 PER20030001

control methods. Please revise the SWPPP and site map to address these issues. Again, because of the number of environmental concerns at this location, it is necessary that the SWPPP be very specific in addressing storm water control and groundwater flow control.

14. The final receiving stream for the anticipated wastewater is Bernard Bayou. A Total Maximum Daily Load study has been completed for this receiving stream. While the proposed discharge does not, apparently, have an immediate impact to Bernard Bayou, the confluence between Brickyard Bayou and Bernard Bayou may be impacted. Therefore, W.C. Fore Trucking, Inc., may be required to sample the groundwater and analyze the same for certain metals and/or toxics to ensure no further adverse impacts to Bernard Bayou. The Department will endeavor to complete this aspect of the permit review process in the very near future and provide you with guidance related to this possible groundwater sampling and analysis.

The following comments are related to the permit and associated application from the Office of Geology (Geology):

- 15. Geology staff has indicated that the proposed method of operation outlined in the surface mining application (open pit) does not appear to be a manageable operation method for this site because of the depth of the mining operation and the expected level of groundwater. Please address the planned method of operation for the proposed site. An adequate response may be similar to your response to Item #10 above.
- 16. Geology regulations require a 100-foot buffer distance between mining operations and any public road. The buffer zone distance is measured from the property boundary to the outer edge of the road right-of-way. Please confirm that the required buffer distance will be met or provide a letter from the City of Gulfport allowing a reduced buffer distance.
- 17. Geology regulations require a 300-foot buffer distance between the property and all occupied dwellings. An occupied dwelling is a dwelling occupied on a consistent basis by someone other than the permit applicant. Please confirm that the site complies with this criteria and that all dwellings that meet the aforementioned definition are considered.
- 18. Please provide the total acreage to be disturbed or otherwise impacted by the proposed mining operation. This acreage should include, but is not limited to, wastewater control measures, storage areas, stockpile areas, equipment staging areas, excavation areas, sedimentation/retention basin, and all site security measures to be installed. Please be aware that the aforementioned activities cannot be planned within the required buffer zones as established by the Geology Regulations. Please also provide the exact acreage to be mined and/or excavated.
- 19. Please provide an updated reclamation plan. This plan should detail the final planned condition of the excavated areas as well as the surrounding impacted areas. Please ensure that no high-walls are intended for the site and that the maximum slope of the banks and bed of the planned lake/pond is no greater than 3:1.
- 20. Currently, the planting frequency is once/year. Based on the information currently available regarding this proposed site, this frequency appears to be inadequate. Please increase the planting frequency and include a mulching rate during the planting and maintenance of the area.

Furthermore, if W.C. Fore Trucking, Inc., believes that the currently proposed planting frequency is adequate, please provide a narrative explanation that supports the current planting frequency. However, mulching of the site is a necessary activity for the establishment of vegetative cover and must be included in the planting proposal for this site.

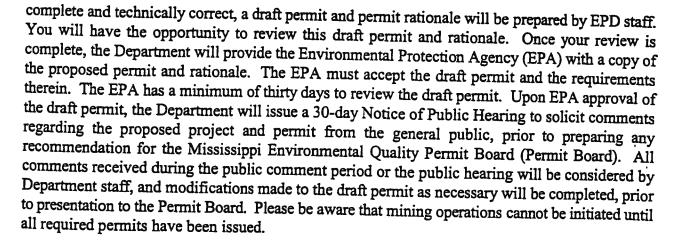
- 21. W.C. Fore Trucking, Inc., has indicated that the cost of reclamation for this site is \$300.00 per acre. The Geology Regulations require a minimum bond of \$500.00 per acre. Although W.C. Fore Trucking, Inc., has provided an adequate bond for this mining site above the \$500.00 per acre requirement, please update the cost of reclamation listed to reflect compliance with the established regulations.
- 22. Geology requires the re-submittal of a scaled site map. The site map should include the mining permit boundary (all impacted areas as identified in Item #18 above), the mining/excavation acreage, north direction arrow, and all other pertinent information related to the development of this proposed mining site. The site map submitted should match all other map/drawing submittals to other offices of the Department.
- 23. Please provide a copy of the issued or executed special exceptions and other required City of Gulfport permits.
- 24. Since the original application to Geology for a surface mining permit was submitted, the applicant has made changes in the mining and reclamation plans, the location of the pit, and the acreage affected. Because of these proposed changes, the surface mining permit issued by Geology will have to be presented to the Permit Board for modification and reissuance. Pursuant to the Geology regulations, a modification fee of \$50.00 is required for any modification or reissuance of a surface mining permit.

From the Water Quality Management Branch:

25. The Water Quality Management Branch staff has discussed the proposed project as currently presented with the Mobile District Corps of Engineers (COE). Based on this discussion, the COE has confirmed that a Section 404 (Dredge and Fill) permit is not required. Therefore, a Section 401 Water Quality Certification from the Department is not required. However, the Department is concerned about the relationship of your project to the State Port at Gulfport expansion project. The Port project's Section 404 Permit only allows for fill material from an upland source. The Mobile COE has written Mr. John Webb of the Mississippi State Port Authority (and provided you a copy dated July 22, 2003) regarding this issue. The COE advises that if additional wetlands impacts are proposed by the Port expansion, a re-evaluation of the project will be required. This would result in a modification of the COE permit to the State Port, including wetlands mitigation, and therefore, a delay in implementation of the project.

The required process for the issuance of an individual NPDES such as this involves an application review for completeness as well as a review for technical deficiencies in the information provided. The Department has conducted both the completeness and technical review and the comments outlined above are a result of those reviews. Once the application for permit issuance is deemed

. .



As you have been previously informed, an evidentiary hearing has been requested related to the mining permit issued to W.C. Fore Trucking, Inc. The requested hearing will not be scheduled until the Permit Board has acted on the NPDES application currently under review. Any evidentiary hearings necessary at that time concerning this project then will be consolidated into one formal hearing.

Please be aware that the Department does not intend to present this application for Permit Board consideration until such time as all local government approvals, variances and/or exceptions have been issued.

If you have any questions regarding the application or the permitting process, please contact Michelle Vinson of my staff at 601-961-5040.

Sincerely,

Jerry W. Cain, P.E., DEE Chief, Environmental Permits Division

cc: Kelvin Jackson, City of Gulfport Ken McCarley, Office of Geology Robert Seyfarth, Water Quality Management Branch

THIS IS A COPY OF EN AUGUST 4, 2003 (MAIL AGENT MICKEY BELLAND U.S. POSTAL SERVICE.		192 B Seal Av Biloxi, MS 395	Mickey W. C. F	Department of Urban Development PLANNING DIVISION 1410 24TH AVENUE • ROOM 206 GULFPORT, MS 39501	
THIS IS A COPY OF ENVELOPE CONTAINING LETTER DATED AUGUST 4, 2003 (MAILED AUGUST 7, 2003) ADDRESSED TO AGENT MICKEY BELLANDE, RETURNED TO SENDER BY THE U.S. POSTAL SERVICE.		192 B Seal Avr Biloxi, MS 395 BELLANDE 'MICKEY NO ADDRESS BELLANDE 'MICKEY NO ADDRESS UNABLE TO SENDER RETURN TO SENDER	Mickey Bellande W. C. Fore Trucking, LLC		

21 **a** 

.



"Where your ship comes in"

KEN COMBS Mayor

Jimmie Jenkins Councilman, Ward One

Richard Rose Councilman, Ward Two

Ella Holmes-Hines Councilwoman, Ward Three

Kim B. Savant Councilman, Ward Four

Ricky Dombrowski Councilman, Ward Five

Charles E. "Chuck" Teston Councilman, Ward Six

Billy Hewes Councilman, Ward Seven

#### DEPARTMENT OF URBAN DEVELOPMENT

SANDY BAYLOR Director

Community/Economic Development Division 228-864-5657 Fax: 228-214-4487

Planning Division 228/868-5710 Fax: 228-868-5708

Building Code Services 228-868-5715 Fax: 228-868-5716

1410 24th Ave. Gulfport, MS 39501

P.O. Box 59 Gulfport, MS 39502

# CITY of GULFPORT

August 4, 2003

Mickey Bellande W. C. Fore Trucking, LLC 192 B Seal Ave Biloxi, MS 39530

**RE: Case File Number: 0308ZB114** Mickey J. Bellande for W. C. Fore, LLC, property owner, requests Special Exception Use Permit to allow the extraction of sand (strip-mine) in a I-1 district located on tax parcel number 0810L-01-004.000, 98.3 AC(C) THAT PART OF N 1039 FT OF NE1/4 OF NW1/4 LYING W OF RAIL-ROAD; ALSO THAT PART OF W1/2 OF NW1/4 LYING E OF 34TH AVE SEC 33-7-1 and tax parcel number 0810M-03-002, BEG AT N W COR OF S W 1/4 RUN E 25 FT TO BEG TH RUN E 1829 FT S 378 FTW 1829 FT N 370 FT TO BEG PARCEL Containing 15.4 AC(C) SEC 33-07-11. (Located south of Washington Street, north of and adjacent to 33<sup>rd</sup> Street, east of and adjacent to 34<sup>th</sup> Avenue and west of Highway 49

Dear Mr. Bellande,

This letter is to inform you that your application will not make the August Special Exception Hearings before the Zoning Board and Planning Commission. A review of your application led us to this action based on the following:

- 1. Information provided by you was found to be incomplete after review i.e. the surface mining permit did not include the actual application and reclamation plans which are considered integral parts of the permit as stated in permit number P03-021.
- 2. It was discovered "All necessary permits" were not obtained as specified in the City Council motion allowing the mine to operate. This was confirmed via a letter from DEQ dated July 30, 2003.

Our office and all response agencies (Public works, Engineering, etc) will continue to review your submittal since you are in the process of

securing the required permits but retain the right to return your application to you if this is not completed in a timely manner.

If you need any further assistance please contact me at 228-868-5710.

Respectfully, Department of Urban Planning, Planning Division

. Jackson Ke Planner I

Enclosure

. "

CC Sandy Baylor Ray Eaton Ronald Jones Bill Powell, City Engineer Kris Riemann, Public works City attorney's office W.C. Fore



P. O. Box 3058 • Gulfport, MS 39505 • (228) 863-1314 • fax (228) 864-001

FORE TRUCKING,

August 6, 2003 Mississippi Department of Environmental Quality Office of Pollution Control Post Office Box 10385 Jackson, Mississippi 39289-0385

Attention: Mr. Jerry W. Cain, PE

Reference: Surface Mining Permit Number 03-021 Harreld Pit, 55.5 Acres, Harrison County, Mississippi

Dear Mr. Cain,

Pursuant to your letter of July 30,2003 regarding our Notice of Intent application and our revised package transmitted to Mr. Billy Warden on July 11, 2003 and page revisions sent to Mr. Ross Williams on July 14, 2003, members of your staff, you for the above captioned permit the following is offered to correct revise our NOI, EPA Form 1, EPA Form 2D and the obligatory drawing submittals that are required by regulations.

To avoid confusion, we are submitting a completely new EPA forms 1 and 2D. These forms have been corrected in accordance with the comments in your aforementioned letter.

In your letter you make reference to the Corps of Engineers, Mobile District and the project that we have at the State Port at Gulfport. Their requirement that all fill materials for this project shall come from an uplands source shall not be compromised. All wetlands excavated materials, mined according to the requirements set forth in the Tullock Rule and stockpiled on-site for other uses or moved to an uplands disposal area.

To address your specific concerns the following is offered:

Paragraphs 1 through 7 (inclusive) shall be addressed/corrected in the new EPA forms 1 and 2D and associated drawings, data sheets and attached correspondence.

Paragraph 8 addresses the mining pit and the outfall. The 24" diameter outfall to the receiving ditch affects only one public road. A City of Gulfport Drainage Easement abuts the east property line of Parcel C. This is west of the railroad right of way(row) and in no way affects railroad property. The outfall line and its terminus is depicted on the enclosed. Also attached for you information and use is a copy of Mr. William Powell's authorization letter dated August 5, 2003. Mr Powell is the Director of Engineering for the City of Gulfport.

Paragraph 9: We have attached a copy of a letter from Mr. Patrick Chubb, Senor Biologist with Covington and Associates, our wetlands consultant, regarding the perennial stream issue.

Mr. Jerry W. Cain Office of Pollution Control Page 2 August 6, 2003

10

We acknowledge the buffer zone requirement and locate a perennial stream bisecting the property t the most northern end of the property north of the mining area.

Paragraph 10 Attached is a copy of the pump data and the pump curves for the 8" centrifugal pump we intend to use to maintain the water level in the mining area.

Prior to commencement of any construction or mining activity silt fence shall be placed, erosion checks and other erosion control devices shall be installed and maintained along with the installation of the safety fence.

The surface mining pit shall be constructed in three phases. Each phase shall be approximately 400 feet in the south to north direction. Each phase will consist of the following activities:

- a. Clearing and stripping
- b. Construct containment levee
- c. Mining
- d. Groundwater/stormwater control
- f. Erosion control

While Phase One is being constructed, Phases Two and Three will remain in its natural, undisturbed state. Drainage from these undisturbed areas will follow its natural watercourse Subsequent phases of construction and mining shall be accomplished by the same method.

In the undeveloped state, for the most part, all storm water drains to the north of the property or to perimeter ditches paralleling 33<sup>rd</sup> Street to the south and 34<sup>th</sup> Avenue on the west. Ultimately this stormwater flow is in a northerly direction with the receiving stream being Turkey Creek.

With each phase of work, more of the stormwater will be redirected to the south, with the receiving body of water being Bayou Bernard.

The sedimentation basin site is located at the southeast corner of the mining permit area. The sedimentation basin has been configured to comply with the 150-foot buffer zone requirements at each property line. The sedimentation basin is divided into two ponds, Pond 1 and Pond 2. A treated timber baffle will divide Ponds 1 and 2. The installation of this baffle will allow more suspended particles to precipitate out allowing a cleaner discharge to the outfall from Pond 2. To preclude extensive silt buildup in Pond 1, monitoring activities shall be performed on a regular basis. Pond 2 shall be monitored at the same time as the Pond 1 activities. The outfall from Pond 2 shall be 24" diameter HDPE pipe. Any crossing of City of Gulfport property, rights of way etc require the use of reinforced concrete drainage pipe.

Paragraph 11: The proposed sedimentation basin will be so constructed to meet the criteria of a 150-foot buffer zone. This is reflected in the attached drawings.

Paragraph 12: This is addressed by Mr. Chubb's letter referenced in paragraph nine above.

Paragraph 13: Based upon observations made during and after severe weather conditions in the area we have determined the stormwater flow patterns. These flow patterns are depicted on the attached drawings.

The entire mining site shall be encompassed with silt fence and erosion checks as necessary.

Mr. Jerry W. Cain Office of Pollution Control Page 3 August 6, 2003

Locations of the silt fencing and the erosion checks are noted on the attached plans.

Paragraph 15: See response for paragraph 10 above,

Paragraph 16: Our attached referenced drawings indicate the required 100-foot buffer zone and this zone will be maintained.

Paragraph 17: Our attached referenced drawings indicate the required 300-foot buffer zone and occupied dwellings requirement. This buffer zone shall be maintained.

Paragraph 18: Total acreage disturbed	:
Mining Area	48.3127 acres
Sedimentation Basin	0.2689
Access Road	0.0689
Total	49.2669 acres

Paragraph 19: Revised Reclamation Plan dated August 5, 2003 provided.

Paragraph 20: As stated in our SWPPP disturbed areas shall be mulched and seeded as incidents occur. Maintenance seeding and mulching will be ongoing on a as needed basis.

Paragraph 21 The reclamation cost per acre of \$300.00 per acre is increased to \$500.00 per acre.

Paragraph 22: A scaled site map is submitted with this letter.

Paragraph 23: The City of Gulfport Planning Commission meets again August 28, 2003. This is the earliest meeting that we could get on the agenda. Upon approval of the Special Exception, a copy will be forwarded to you.

Paragraph 25: This item is addressed in at the opening of this letter .:

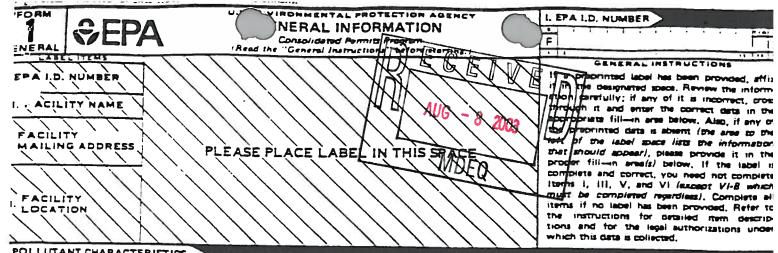
I have taken the liberty of enclosing an engineering report by Mr. Robert J. Knesal, PE, of Robert J. Knesal, Engineers / Land Surveyor, Gulfport, Mississippi regarding his site water evaporation analysis of the Harreld pit.

If you have any questions at all, please do not hesitate to call our office.

Sincerely,

Fine

W. C. Fore President



#### POLLUTANT CHARACTERISTICS

Ľ

NSTRUCTIONS: Complete A through J to determine whether you need to submit any permit application forms to the EPA. If you answer "yes" to any ivestions, you must submit this form and the supplemental form listed in the parenthesis following the question. Mark "X" in the box in the third column I the supplemental form is attached. If you answer "no" to each question, you need not submit any of these forms. You may answer "no" if your activity r excluded from permit requirements; see Section C of the instructions. See also, Section D of the instructions for definitions of bold-faced terms.

SPECIFIC QUESTIONS		MAR	K 'X'			1	MAR	K 'X'
the second s	the second s		ATTACHES		SPECIFIC QUESTIONS	785	and the second se	LATTAC
. Is this facility a publicly owned treatment works which results in a discharge to waters of the U.S.? (FORM 2A)		X		8.	Does or will this facility (afther existing or proposed) include a consentrated enimal feeding exaction or equatic animal production facility which results in a decharge to weters of the U.S.7 (FORM 28)		X	
. Is this a facility which currently results in discharges	1			D.	is this a proposed facility (other than shore seachbed	10		81
to waters of the ULS, other than those described in		X			in A or B above which will result in a discharge to	X I		V
A or B above? (FORM 2C)	22	21	34		waters of the U.S.7 (FORM 2D)	1	10	
Does or will this facility treat, store, or dispose of hazardous waster? (FORM 3)		$\times$	30	F.	Do you or will you inject at this facility industrial or municipal affluent below the lowermost stratum con- taining, within one quarter mile of the well bore, underground sources of drinking weter? (FORM 4)		X	
3. Do you or will you inject at this facility any produced				ы		1	- "	
ater or other fluids which are brought to the surface connection with conventional oil or natural gas pro- uction, inject fluids used for enhanced recovery of oil or natural gas, or inject fluids for storage of liquid hydrocarbons? (FORM 4)	м	X	31		Do you or will you inject at this facility fluids for spe- cial processes such as mining of sulfur by the Fresch process, solution mining of minerals, in situ combus- tion of fossil fuel, or recovery of geothermal energy? (FORM 4)		×	1.
. Is this facility a proposed stationary source which is one of the 28 industrial categories listed in the in-				٦.	is this facility a proposed stationary source which a			
structions and which will potentially emit 100 tons per year of any air pollutant regulated under the Clean Air Act and may affect or be located in an attainment area? (FORM 5)		×			NOT one of the 28 industrial categories.listed in the instructions and which will potentially emit 250 tons per year of any air pollutant regulated under the Clean- Air Act and may affect or be located in an attainment area? (FORM 5)		×	
NAME OF FACILITY						43	-	49
FACILITY CONTACT		1 1 •	· · · ·	Т 	· · · · · · · · · · · · · · · · · · ·	<u>.</u>	•	
TREILITT CONTACT								
A. NAME & TITLE flost, fin	11. d t	ille)			B. PHONE (are code à no.)			
W.C. FORE, FRESIDE	ч.	T	1 1 1	-	228 863 1314			
FACILITY MAILING ADDRESS		- 44)	20(22)				-	
A. STREET OR P.O.	OX	_						
POBOX 3058			<del></del>	-				
B. CITY OR TOWN		_	149		C.STATE D. ZIP CODE			
GULF PORT, 185		<u> </u>		1	MS 39503	ċ		
FACILITY LOCATION								
A. STREET, ROUTE NO. OR OTHER SP	FCIE							
33 20 STREET = 34 Th (	1	1	10E		· · · · · ·			•
B. COUNTY NAME				T	<u> </u>			
HARRISON	1 1	1	1 1 1					
C. CITY OR TOWN				1	D.STATE E. ZIP CODE   F. COUNTY CODE			
GULFPORT	· · ·	1		- <b>T</b> -	MS 39501			
Enm SEAR + IN- AR ANI		-					-	

ni: Sicobes 14 21 Con bran of brianty		Lawley - Columburg	Martine - 5	A CALL CALL
A. FIRST	)		BI BECON	
Signe (specify)	0	71442 0	SUSTRUCTION .	GLAND & GLANEL
1 1 1 1	EX BUILDINGS		D. POURT	the second se
C. THIRD				
(specify)		12pe	anı	
		TTUT BEAUER AND		
VIII. OPERATOR INFORMATION			:	*####
	A. NAME			Item Vill-A at
<u> </u>				owner?
IN CFORE TRUCK	ING. ID'	<u> </u>		YES U
14 78				
C. STATUS OF OPERATOR (Enter the appl	opnate letter into the an	wer boz. if "Other", spec	1fy.) D.	PHONE (ATTE COAL & NO.)
F = FEDERAL M = PUBLIC (other then ) S = STATE O = OTHER (apecify)	(ederal or state)	(specify)	AZ	28 863 1314
S = STATE O = OTHER (apecify) P = PRIVATE	1	•	19 10	10 10 - 21 21
E. STREET OF	R P.O. BOX		S	
D'5 364 2053				
F.O. 15th 2.30	<u></u>			
F. CITY OR TOW	N	Q.STATE H.	ZIP CODE IX. INDIA	and the second division of the second divisio
	1 1 1 1 1 1 1		· · · · · · · · · · · · · · · · · · ·	ty located on Indian lance?
BIGULFPORT	. <u></u>	MJ13	9 <u>595</u>	ES NO
18 90	· · · · · · · · · · · · · · · · · · ·		·····	/
X EXISTING ENVIRONMENTAL PERMITS				
A. NPDES (Discharges to Burface Weter) .	D.FED (AF Ender	ons from Proposed Service		
<u></u>				
9 N	9 P	and the second		
. UIC (Underground Injection of Faulds)		HER (specify) . T;	5	
<u>er+1+</u> 1 1 1 1 1 1 1 1 1 1 1 1 1 1 1 1 1 1	ETTI III		(specify)	
9 U 3	9			
C. RCRA (Hasardous Westes)	E. OT	HER (specify)		
	ETTI1 1 1 1	1 1 1 1 1 1 1 1	(specify)	
	9			
		- en anti-anti-anti-anti-anti-	a cond ano anti bau	denies. The man must show
Attach to this application a topographic mathematic the outline of the facility, the location of a	p of the area extending	g to at least one mile o	discharge structures.	each of its hazardous wast
treatment, storage, or disposal facilities, and	d aach well where it i	niects fluids undergrou	ind, Include all sprin	gs, rivers and other surface
water bodies in the map area. See instruction	s for precise requirem	्य हिंद <b>ं है । हो व</b>	N. C. State of State	• 12 ¥8
XIL NATURE OF BUSINESS (provide a brief descr	• •			•
		-		
- ANU	MINING F	TT.		
2°	·	•		
*				
				đ.
				•
XIII. CERTIFICATION (see instructions)		•		
I certify under penalty of law that I have p	ersonally examined an	d am familiar with the	information submitt	ed in this application and a
attachments and that, based on my inquir	<b>y</b> of those persons in	nmediately responsible	e for obtaining the in	formation contained in th
application, I believe that the information	is true, accurate and a	complete. I am aware :	that there are signific	ant penaities for submittin
false information, including the possibility o		and the second se		
A. NAME & OFFICIAL TITLE (Type or print)	B. SIGN	ATURE	-25034	C. DATE SIGNED
	In the	IN Ton		8-5-03
PRESIDENT	1 U	" Toll		
COMMENTS FOR OFFICIAL USE ONLY				8
		1 1 1 1 1 1 1 1	1 1 1 1 1 1 1	

EPA Form 3510-1 (Rev. 10-80) Reverse

	nt in the unshade	d areas				r (copy from hem 1 of For		· /	
2D	€ED/	<b>۱</b>			New	Sources and I	Vew Disc	hatal	
NPDES Outfall Locati	VEPA	A·A	ppli	catio	n for	Sources and I Permit to Disc	harne Pr	argers	G. P
For each ou	ion						indige 11	999\$S V	astev
Outfall Numbe	er Latitu	Houe at	io iong	itude, and pogitude	the name	of the receiving water.	. /	AU	C
(list)	Deg Mir		Deg	Min Se		ving Water (name)	1.	<	8 .
1	20 20							<del>\</del>	× 20
	30 23	12	89	5 44		EDIMEDT TO	HD C	TFALL	DEA
			· · ]					VIII	-
							BUTARY	•	$ \ge $
		┝──┤			B	LICKYARD P	UQ4A		
	1					0400 MER	NARD		
Discharge Day	10 /14/6								
	te (When do yo					15	,		
Flows, Sourc	es of Pollution	and T			logies			•	· · ·
	DUUMAII DEG					operations contributin ng water, and stormwa			
uted by	each operat	Sanita ion' ai	ary wa nd (3)	Stewate	er, coolii	operations contribution ng water, and stormwa received by the wast	iter runoff; (2)	to the efflue	ent, inclu
if necess.	ary. 🐰	, 0		ine ne	aimeni	ng water, and stormwa received by the wast	ewater. Cont	inue on addi	itional sh
Outfall				ributing FI					
Number			(list)		· ·	2. Average Flow (include units)	Descriptio	3. Treatme	nt
1							· · · ·	n or List Codes	from Table .
	5200	ND	~ C A			1. 1			
	GROU				•	4.36 MGD	SEDIME	GORATO	Pond
	STOR				•	· · ·			Pond
					· ·	4.36 MGD NEGLIGIBLE		GO MATCO	0
						· · ·			Pond
						· · ·			Pond
						· · ·			Pond
						· · ·			Pond
						· · ·			Pond
						· · ·			Pond
						· · ·			Pond
						· · ·			Pond
						· · ·			Pond
						· · ·			Pond
						· · ·			Pond
						· · ·			Pond
						· · ·			Pond
						· · ·			Pond
						· · ·			Pond
						· · ·			Pond
						· · ·			Pond
						· · ·			Pond
						· · ·			Pond

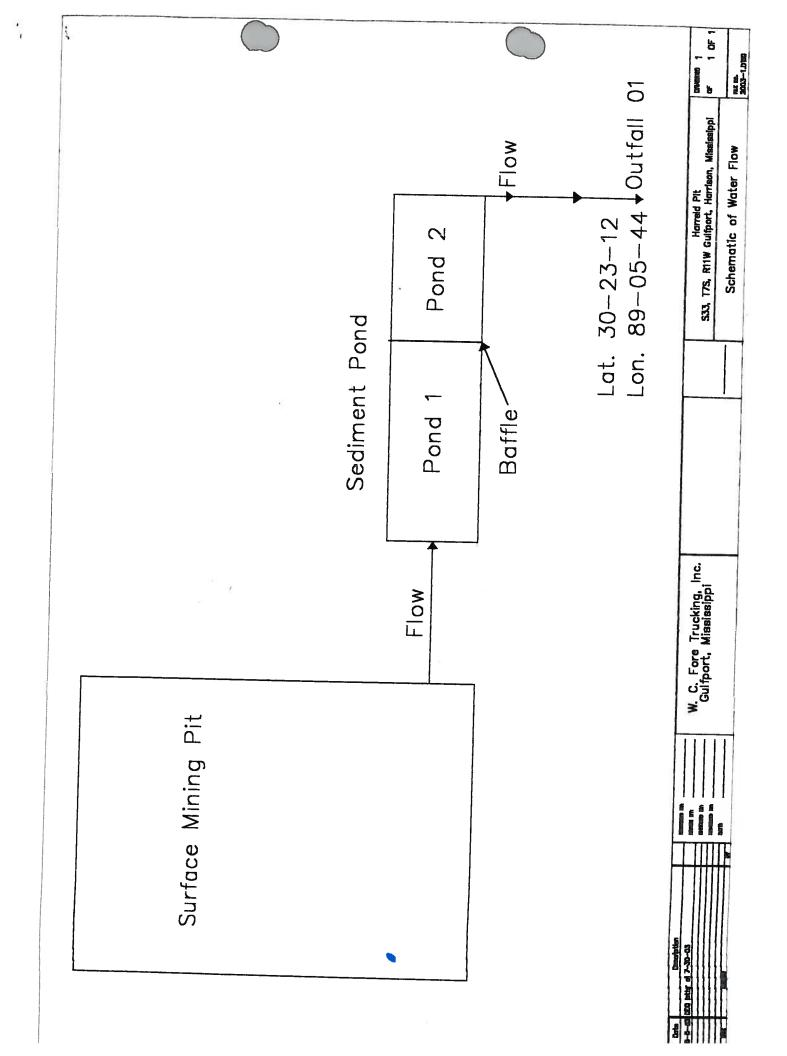
İ

۰.

.

B. Attach a line drawing showing the water flow through the facility. Indicate sources of intake water, operations contributing wastewater to the effluent, and treatment units labeled to correspond to the more detailed descriptions in Item III-A. Construct a water balance on the line drawing by showing average flows between intakes, operations, treatment units, and outfalls. If a water balance cannot be determined (e.g., for certain mining activities), provide a pictorial description of the nature and amount of any sources of water and Except for storm runoff, leaks, or spills, will any of the discharges described in item III-A be intermittent or C. Yes (complete the following table) No (go to item IV) 1. Frequency Outfall 2. Flow a. Days b. Months Number a. Maximum Daily Flow b. Maximum Per Week c. Duration Per Year Total Volume [specify (specily (specify with units) Rate average) average) (in days) (in mgd) PHASE 1 (1= 42) 12 2.18 Mgg 345 - Phose 1 = 2 ( ZND 42) 12 Phase 1, 2 \$ 3 (3 PP PR 12. IV. Production If there is an applicable production-based effluent guideline or NSPS, for each outfall list the estimated level of production (projection of actual production level, not design), expressed in the terms and units used in the applicable effluent guideline or NSPS, for each of the first 3 years of operation. If production is likely to vary, you may also submit alternative estimates (attach a separate sheet). a. Quantity b. Units of Year Per Day Measure c. Operation, Product, Material, etc (specify) 1700 NIPC RUGTIO 2 005 С 3 7 00 CY EPA Form 3510-2D (Rev. 8-90)

CONTINUE ON NEXT PAGE



CONTINUED FROM THE FRONT

EPA ID Number (copy from Item 1 of Form

Outfall Number

...

#### V. Effluent Characteristics

A, and B: These items require you to report estimated amounts (both concentration and mass) of the pollutants to be discharged from each of your outfalls. Each part of this item addresses a different set of pollutants and should be completed in accordance with the specific instructions for that part. Data for each outfall should be on a separate page. Attach additional sheets of paper if necessary. .

# General Instructions (See table 2D-2 for Pollutants)

Each part of this item requests you to provide an estimated daily maximum and average for certain pollutants and the source of information. Data for all pollutants in Group A, for all outfalls, must be submitted unless waived by the permitting authority. For all outfalls, data for pollutants in Group B should be reported only for pollutants which you believe will be present or are limited directly by an effluent limitations guideline or NSPS or indirectly through limitations on an indicator pollutant.

1. Pollutant	2. Maximum Daily Value (include units)	3. Average Daily Value (include units)	4. Source (see instructions)
JOTAL DUS PENDED JOLIDS	1/2 13	1/2 10	4
PH	6	6	4.
	· ÷		
	•		
		· · · · · · · · · · · · · · · · · · ·	•
		-	
•			-
PA Form 3510-2D (Rev. 8-90)			

CONTINUE ON REVERSE

EPA ID Number (copy from item one of Form 1) VII. Other Information (Optional) Use the space below to expand upon any of the above questions or to bring to the attention of the reviewer any other information you feel should be considered in establishing permit limitations for the proposed facility. AFTER EXCONNTION COMMENCES, NO RUNOFF FROM SURROOMDING TTA. UDISTORDED LOOD WILL ENTER EXCONNTION - HELM GLEVATED AbovE NATURAL GROOND. ATTOCHED IS ENGINEERS CALCULATION EVAPORATION RATE 111 C 1/3 OF THE SURFACE MINING PIT ONLY DHALL DE EXCOVATED AT I TIME ; SOUTH TO NORTH ... THE AVERAGE SHOUVA III C. Z. ex 10 INDICATES EXCAVATION , 2/3 EXCAVATION \$ 3/3 COMPLETE XCAVATION. HPON COMPLETION OF MIDING ACTIVITIES, FIT لمادف ALLOWED モニ NATURAL WATER TB BYEL THUS FORMING AKE, VIII. Certification I certify under penalty of law that this document and all attachments were prepared under my direction or supervision in accordance with a system designed to assure that qualified personnel properly gather and evaluate the information submitted. Based on my inquiry of the person or persons who manage the system, or those persons directly responsible for gathering the information, the information submitted is, to the best of my knowledge and belief, true, accurate, and complete. I am aware that there are significant penalties for submitting false information, including the possibility of fine and imprisonment for knowing violations. A. Name and Official Title (type or print) B. Phone No. <u>728</u>. ESIDENT C. Signature -1314 D. Date Signed EPA Form 3510-2D (Rev. 8-90) 8-5-03

CIVIL ENGINEER	- ROB	<u>BERT</u>	<u>J.</u>	KNESAL,	P.E.	- L	AND SURV	<b>EYOR</b>
107 BAY	OU CIRCLE	-	GUL	FPORT, MS 39507	-	228-868-9		

August 5, 2003

Mr. W. C. Fore 14270 Creosote Road Gulfport, MS 39503

Re: Evaporation Rate Calculation

Dear Mr. Fore:

Upon your request I have calculated the evaporation rate of water from a body of water. Based upon scientific data gathered for our area of the State I have determined the following.

Evaporation Rate: 1 inch per 7 days 52 inches per year

This determination is approximate and is based upon average annual weather conditions.

Our area experiences an average annual rainfall of approximately 65 inches per year.


I hereby certify this information was determined through calculations based upon engineering research gathered from historic data for this area.

Should you have any questions please do not hesitate to call.

Sincerely yours,

Robert J. Knesal, P. E.

RJK:pc





WILLIAM W. POWELL, P.E. Director of Engineering

**KEN COMBS** 

Mayor

## ENGINEERING DEPARTMENT

4050 Hewes Avenue Gulfport, Mississippi 39507 Telephone (228) 868-5815 Fax (228) 868-5822



"WHERE YOUR SHIP COMES IN"

Mayor-Council Form of Government

August 5, 2003

Mr.W.C. Fore W.C. Fore Trucking P. O. Box 3058 Gulfport MS 39505

Re: Request for Outfall Discharge W. C. Fore Strip Mine, 33<sup>rd</sup> Street

Dear Mr. Fore:

On August 4, 2003 you came by my office to request a letter from the City granting you permission to utilize the existing ditch on the west side of the KCS railroad right-of-way as an outfall for the effluent from your sedimentation basin/detention pond. According to the Clifford Crosby survey dated June 3, 2003, the location of this discharge point is noted as "OUTFALL" on the drawing, and is located in an apparent City easement, at the southeast corner of Parcel "C". You provided me with a copy of the Clifford Crosby survey.

You stated that you planned to pipe the entirety of the outfall from the sedimentation basin to the outfall ditch, and that W.C. Fore Trucking, Inc., would be the owner of this line and therefore responsible for all operation and maintenance.

Your request is approved, contingent on the following understandings, terms and conditions:

- 1. All effluent from your outfall must meet all requirements of your Stormwater Pollution Prevention Plan, and must be in conformance with all water quality requirements of the City ordinances and the Mississippi Department of Environmental Quality.
- 2. W. C. Fore Trucking, Inc. will be the owner of the outfall line in its entirety, from the sedimentation basin north of 33<sup>rd</sup> Street to its discharge, and will be responsible for all operation and maintenance of the outfall line.
- 3. Engineering drawings showing all proposed work in City easements and public rights-of-way must be submitted for approval by the Engineering Department and

Jimmie Jenkins Councilman, Ward One

Richard Rose Councilman, Ward Two

Ella Holmes-Hines Councilwoman, Ward Three

Kim B. Savant Councilman, Ward Four

Ricky Dombrowski Councilman, Ward Five

Charles E. Teston Councilman, Ward Six

Billy Hewes Councilman, Ward Seven Public Works Department prior to beginning construction. These drawings should be prepared by a Registered Professional Engineer and should show all relevant data, including but not limited to grades, elevations, topographic features, existing utilities, erosion control methods, pavement repair materials and specifications for all work.

- 4. For work within the City right-of-way, only reinforced concrete pipe is permitted. For the discharge point at the KCS railroad ditch, permanent erosion control must be provided.
- 5. Any improvements to the existing City storm drainage required as a result of the proposed outfall discharge will be done by W.C. Fore Trucking, Inc. at its cost. The engineer for W. C. Fore Trucking shall provide to the City the estimated flow volumes at the discharge point.

6. Following the completion of the work, W. C. Fore Trucking will submit as-built record drawings to the Engineering Department.

The purpose of this letter is solely to provide approval in principle of the proposed discharge to the City storm drainage system. Approval to construct will be granted only after all of the above requirements have been met. Failure to comply with the terms and conditions of this letter, including all reasonable requirements of the City, will result in the invalidation of this contingent approval.

Sincerely.

William W. Powell, P.E. Director of Engineering

WWP/cb

Attachment: Clifford Crosby Survey, signed 6/3/03

cc: (w/o attachments) Mayor Combs Harry Hewes Kris Riemann Sandy Bayor George DeCoux Jerry Smith

Received By:

Date:

# Covington & Associates Corporation

Environmental Engineers and Consultants

August 5, 2003

Mr. Jerry Cain, P.E. Chief, Environmental Permits Division Mississippi Department of Environmental Quality Post Office Box 10385 Jackson, Mississippi 39289-0385

RE: W.C. Fore Trucking Inc., Harreld Pit Application Harrison County, Mississippi Water Ref. No. MS0058912

Dear Mr. Cain:

Please accept this response relative to Items Number 9 and 12 referenced in a letter dated July 30, 2003 from your office to Mr. Fore. W.C. Fore Trucking Inc. retained Covington Associates Corporation (CAC) as a wetland consultant for the proposed project in April 2003. CAC conducted the assessment and provided subsequent permitting assistance relative to wetlands.

### Response to Item 9:

Based on our field investigations of the proposed site, along with other adjacent projects that CAC has been involved with in the past, I am inclined to disagree with the illustration provided on the USGS – Gulfport North Quadrangle (7.5 Minute Series) dated 1994. The "blue line" in question, running in a north-south orientation along the eastern property boundary cannot be classified as a "perennial stream". Historically, this may have been a straight-line ditch. In current times, there is a ditch running in this general area, however, it does not extend as far south as illustrated.

I have had communications with Mr. Frank Hubiak, US Army Corps of Engineers, regarding this issue. Mr. Hubiak has concurred that, at best, this would be considered a "ditch" and not a perennial stream, based on the straight-line illustration and the contour elevation data.

CAC and the Corps are in agreement that the only perennial stream located within the project area is one that runs in an east-to-west orientation across the northern part of the property. The distance of the proposed pit far exceeds the Department's requirements for buffering a perennial stream.



Page 2 W.C. Fore Trucking Inc., Harreld Pit Application August 5, 2003

## Response to Item 12:

The project will occur in three (3) phases. Starting in the southern third of the proposed pit, all surface water (rainfall) that falls within the pit as well as produced water from the pit (ground water) will be collected/pumped to the 2-phase sedimentation pond(s) located in the southeastern corner of the proposed project site. These waters will be treated and piped southward to a discharge point that will eventually empty to Brickyard Bayou. In the meantime, the northern 2/3rds of the pit will remain in a natural state. Thus, and runoff will follow its natural watercourse. When Phase 2 is initiated, all waters within this zone will be taken southward and the last phase will remain natural. Finally, Phase 3 will be initiated and all waters within the project area will be taken southward and discharged into Brickyard Bayou until a time when the excavation is complete and the pit is ready to be made into a City approved lake within a recreation area.

I hope that this information satisfies your need for additional information concerning Items 9 and 12 of your response letter. If you have further questions or comments, please contact me at anytime.

Respectfully, Covington Associates Corporation

Patrick Chubb Senior Biologist





No.6635 P.2

# PIONEER PRIME - END SUCTION CENTRIFUGAL PUMP SIZE 8" X 8"

ioneer Pump, Inc

Pump Specifications: Model: PP88S2-SAE, Fully Automatic Dry Priming, Vacuum Assisted, Run Dry, Heavy Duty Solids Handling Pump w/ S.A.E. Housing & Rubber Disc Drive

> Size: 8" X 8" w/3.0 inch Spherical Solids Handling Capability

Volute Casing: ASTM A48 Class 30 Gray Iron

Suction Cover: ASTM A48 Class 30 Gray Iron

Wear Ring: ASTM A48 Class 30 Gray Iron

Volute Cleanout: Handhole Type, O-Ring Mounted ASTM A48 Class 30 Gray Iron

Backplate: ASTM A48 Class 30 Gray Iron

Vacuum Pump: 50 CFM Air Flow Capacity, Diaphragm Style continuous Vacuum-Mechanically Driven <u>Materials of Construction</u>; Casing - Corrosion Resistant Aluminum Actuator - Corrosion Resistant Aluminum w/Buna-n Elastomer Drive Assembly - Cast Iron-Class 30 steel shaft & connecting rod oil lubricated

Bracket: ASTM A48 Class 30 Gray Iron - Enclosed w/ Lip Seal for Mechanical Seal Dry Running w/Oil level sight glass - bracket oil capacity 5/8 Gallon

Mechanical Seal: Single Type-2 Seal w/ Tungsten vs. Silicon Carbide Seal Faces, Viton Elastomers, 300 Series Stainless Hardware & Spring Seal System Designed for Indefinite Dry Running

Impeller: Enclosed Type Two Port Non-Clog w/3.0 Inch Spherical Solids Handling Capability - Construction of ASTM A536 Grade 65-45-12 Ductile Iron (other materials available including: 316 Stainless Steel, CD4-Mcu and Ductile Iron)

Bearing Housing: ASTM A48 Class 30 Gray Iron

Pump End Bearing: Single Row Ball - 6313-C3

Drive End Bearing: Single Row Ball - 6315-C3

Shaft: 1144 Stress Proof Steel (Other Metals Available including: 17-4 PH Corrosion Resistant)

Flanges: AISI 150 # Flanges Standard (250 # Flanges Available)


O-Rings: Buna-n Standard (Others available Including: Neoprene and Viton)


Lip Seals: Bracket - CR Type - Buna-n S.A.E./Bearing Cover - CR Type - Buna-n

Separator Specifications: Separator Spool: Double Chamber, Standard Steel Air/Water Chamber: Bolted to suction spool of centrifugal pump chamber-designed to separate air & water before entering the pump case. O-ringed sealed w/ vacuum pump isolation valve. Air/Separation Valve: Constructed of non-corrosive manganese bronze with 316 stainless steel (SS) valve stem & seat. Actuator assembly with float ball & hardware 316 SS. Discharge Check Valve: Swing Style, Cast Iron w/ Buna-n disc, (Viton disc Available) **Optional Equipment:** Special Metals: Including 316 Stainless

Steel, CD4-Meu & Ductile Iron

461 N.E. 3rd Ave. + Canby, OR 97013 + Ph. (503) 266-4115 + Fax (503) 266-4116





June 11, 2003

Quote 909-061103

W.C. Fore Trucking Inc. Attn: W.C. Fore P.O. Box 358 Gulf Port, MS Fax: 228-864-0013

Per our conversation yesterday, I am pleased to quote on your pump needs. Given the requirements of 4,000 GPM with a suction lift of approximately 18' and a downhill discharge of approximately 200-300', I am confident In recommending the Pioneer PP88S12L1-B 8" Vac-Assist Trash Pump with a 75 horsepower motor. As you requested the pump is direct driven on a skid mounted base. Pump will also be equipped with an auto float system and a lighting arrestor. Warranty for pump, parts and workmanship is two years, warranty is one year for labor.

\*As your salesman, I personally guaranty that this pump package will meet or exceed your required flow specifications.

# PRICE: \$18,985.00

Price does not include any applicable taxes, or freight charges of \$1,000.00 to deliver package to your place of business in Gulf Port.

Delivery: 2-3 weeks after receipt of order Terms: Net 30

If I can be of further assistance regarding this matter or any other please do not hesitate to contact me at 251-648-2863.

Thank you,

<sup>7</sup>Dan Wendling Sales Representative *Hertz Service Pump and Compressor* 

Pumps • Compressors • Wellpoint Systems • Generator Sets • Custom Fabrication

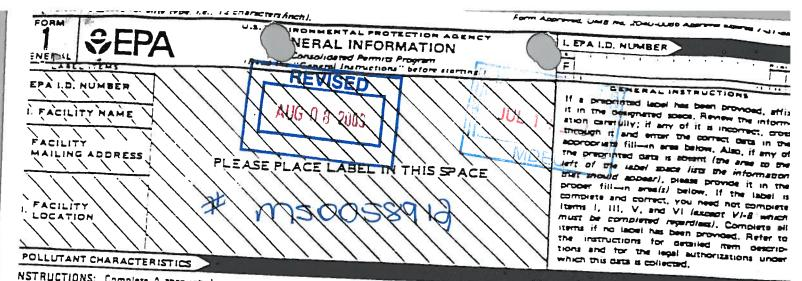
Storm Water Pollution Control Plan W. C. Fore Trucking, Inc. Revised 6-1-03

Harreld Pit Harrison County, Mississippi

# **POLLUTION PREVENTION PLAN CERTIFICATION**

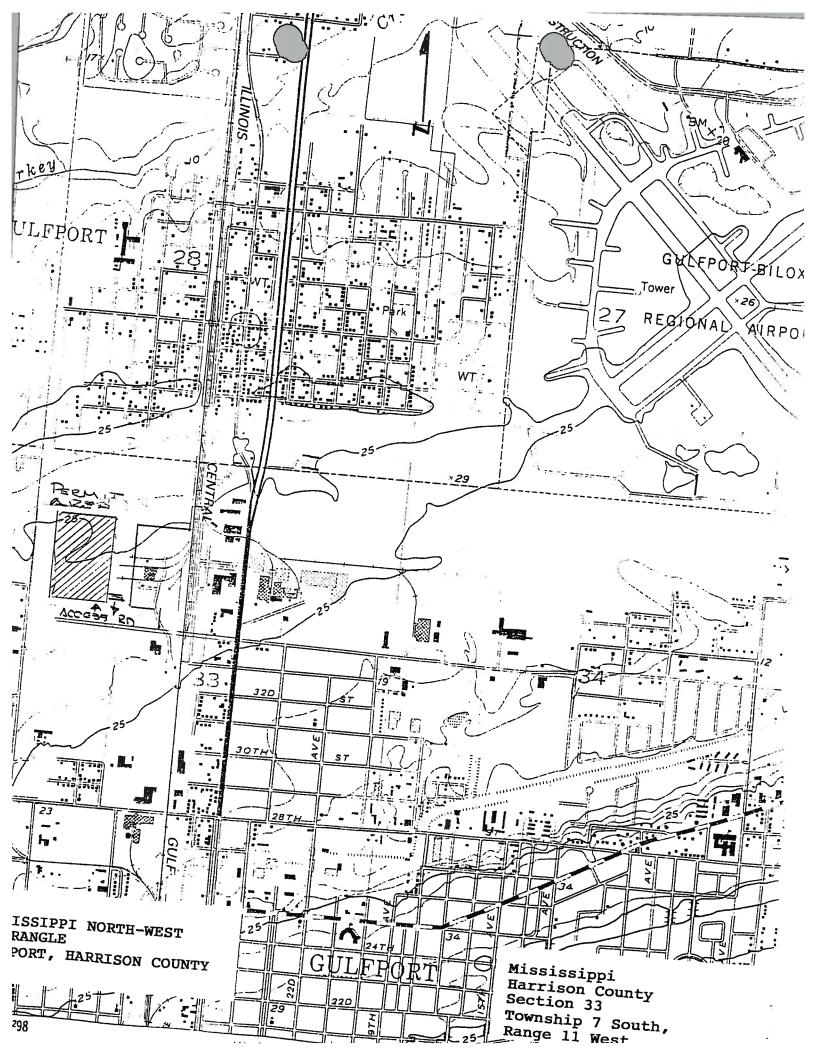
I certify under penalty of law that this document and all attachments were prepared under my direction or supervision in accordance with a system designed to assure that gualified personnel properly gatherered ad evaluated the information submitted. Based on my inquiry of the person or persons who manage the system, or those persons responsible for gathering the information, the information submitted, to the best of my knowledge and belief, true accurate and complete. I am aware that there are significant penalties for submitting false information, including the possibility of fine and imprisonment for knowing violations.

Signed: 1/07/00 Date: 8-5-03



NSTRUCTIONS: Complete A through J to determine whether you need to submit any permit application forms to the EPA. If you answer "yes" to any uestions, you must submit this form and the supplemental form listed in the parenthesis following the question. Mark "X" in the box in the third column I the supplemental form permit requirements; see Section C of the instructions. See also, Section D of the instructions for definitions of bold-faced terms.

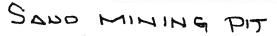
SPECIFIC QUESTIONS	M	LARK X				ns	
. Is this facility a publicity owned tractment wong which results in a discharge to be		HA ATTACH		SPECIFIC DUESTIONS	F	MAR	
(FORM 2A)		X	4	<ol> <li>Does or will this facility (a'ther exacting or processed) include a concentrated animal feeding operation or squeetic animal production facility which results in a discharge to service deal in a service of the life operation.</li> </ol>	***	X	ATTACH
A or B above? (FORM 2C)	Concession of the local division of the loca	X		Is this a processo facility (other than these described			
Does or will this facility treat, store, or discose of hazarbous waster? (FORM 3)     Jo vou or will you inject at this facility any produced water or other fluids which are brought to the surface in connection with committee and the surface.	>	×	1	Do you or will you inject at this facility industrial or municipal effluent below the lowermost stratum con- taining, within one quarter mile of the well bore, underground sources of drinking wear? (EORM 4)		X	- <u>r</u>
in connection with conventional oil or natural gas pro- duction, inject fluids used for ennanced recovery of oil or natural gas, or inject fluids for storage of liquid hvdrocarbons? (FORM 4)	X			. Do you or will you inject at this facility fluics for soe- cal processes such as mining of sultur by the Franch process, solution mining of minerals, in situ comput- tion of fossil fuel, or recovery of geothermal energy? (FORM 4)	31	יי א	
structions and which will potentially amit 100 tons per year of any air pollutant regulated under the Clean Air Act and may affect or be located in an attainment area? (FORM 5)	×	42		Is this facility a proposed stationary source which is NOT one of the 28 industrial estaporial listed in the instructions and which will potentially whit 250 tons per year of any air poliutant repulated under the Clean- Air Act and they affect or be located in an attainment area? (FORM 5)	<del>- 10</del>	x	30
FACILITY CONTACT	1 1						
			T be		<u>.                                    </u>		
A. NAME & TITLE / LOSE, /INTL.	_	, , , , ,		278 863 1314			
BOX 3053	× • • •	······································					
ACILITY LOCATION		1 1 1	-28	C.STATE D. ZIP CODE			
A. STREET. ROUTE NO, OR OTHER SPEC 320 STREET = 34TH B. COUNTY NAME	A V	VENU	1 1				•
RRIZICON		1 1 1					
ULFPORT	· · · · ·			MJ 39501			ļ



ALSICODES		and how		9 g
A. PIRST		The second second	HAR TO BECONDER THE CONTENT	
HILZ O, HEAVY POISSTEUC	TION EX BONDING	7		
C. THIRD	,		D. POURTH	
1 1 1 1 1 1 1 1 1 1 1 1 1 1		······································		
VIII. OPERATOR INFORMATION			Break Control of the second second	
	A. NAME		B. Is the ner	1. 9 0 C 4 5
IW.C.FORE				-A sec T
14   10				
C. STATUS OF OPERATOR (Enter the app	propriate letter into the enswer	boz ! if "Other", mecify.	D. PHONE (arta code & no.	
F - FEDÉRAL M = PUBLIC (orner men S = STATE O = OTHER (specify) P = PRIVATE	federal or state) P (sp)	eafy)	A 278 863 13	14
E. STREET O			[1] [10 · 11] [10 · 11 ]1	
PO BOX 3058				
F. CITY OR TON	/N **	G.STATE H. ZIP C	DE IX INDIAN LAND	
GULFPORT		MS 3950	Is the facility located on Indian land	87
a a	· · · · · · · · · · · · · ·		32	
C EXISTING ENVIRONMENTAL PERMITS				
A. NPDES (Discharges to Burface Wetter)		an Proposed Facing		:
	9 9			·
. UIC (Underground Injection of Fhuids)	E. OTHER	(specify) v	· · · · · · · · · · · · · · · · · · ·	
	911			
C. RCRA (Hazardous Westes)	E. OTHER	- se		
····	CITII I I I I I		pectfy)	
and the first of the state of the			· · · · ·	
(I. MAP)		30		

Attach to this application a topographic map of the area extending to at least one mile beyond property bounderies. The map must show the outline of the facility, the location of each of its existing and proposed intake and discharge structures, each of its hazardous waste treatment, storage, or disposal facilities, and each well where it injects fluids underground. Include all springs, rivers and other surface water bodies in the map area. See instructions for precise requirements. the state is

XIL NATURE OF BUSINESS (provide a brief description)

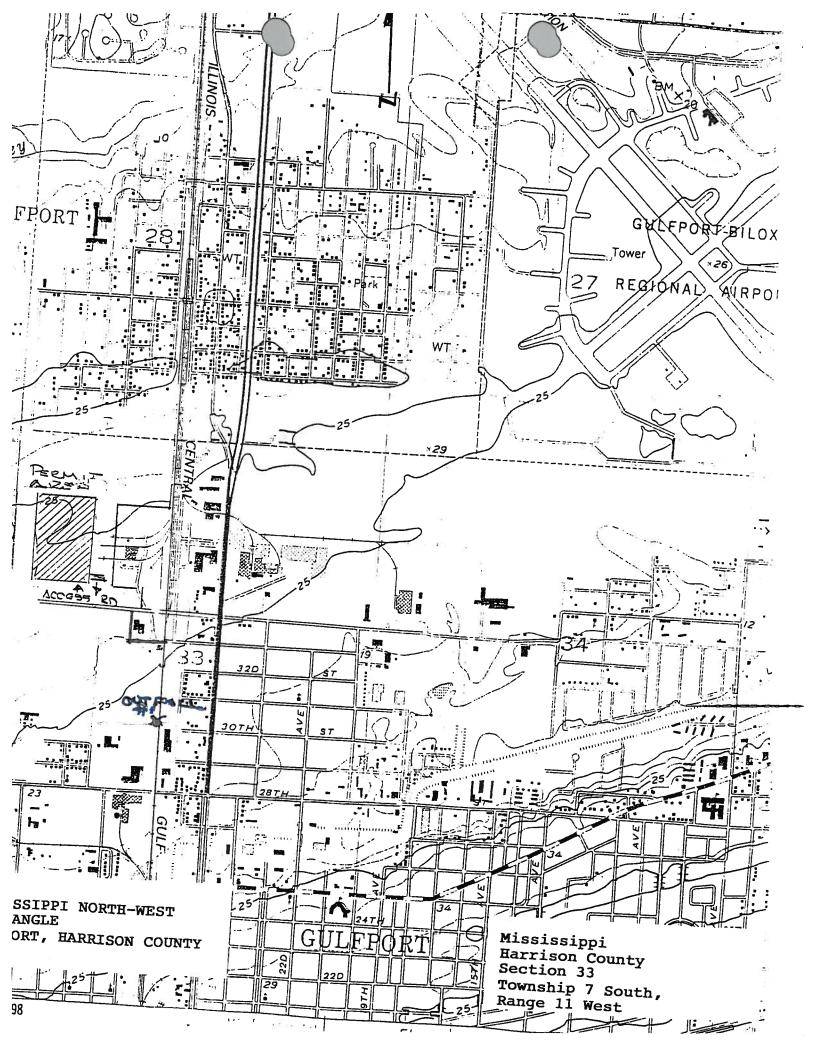


# (III. CERTIFICATION (and instructions)

I certify under penalty of law that I have personally examined and am familiar with the information submitted in this application and all attachments and that, based on my inquiry of those persons immediately responsible for obtaining the information contained in the application, I believe that the information is true, accurate and complete. I am aware that there are significant penalties for submitting false information, including the possibility of fine and imprisonment

AME & OFFICIAL TITLE (Type or print)		B. SIGNATURE			C. DATE SIGNED
	Monayor	K	+ This		7-11-03
ENTS FOR OFFICIAL USE ONLY		WHILE COLOR OF			
	1 1 1 1 1			1.1.1.1.1.1.1	1.1.1
m 3510-1 (B= 10.20) B====					

60) Reverse

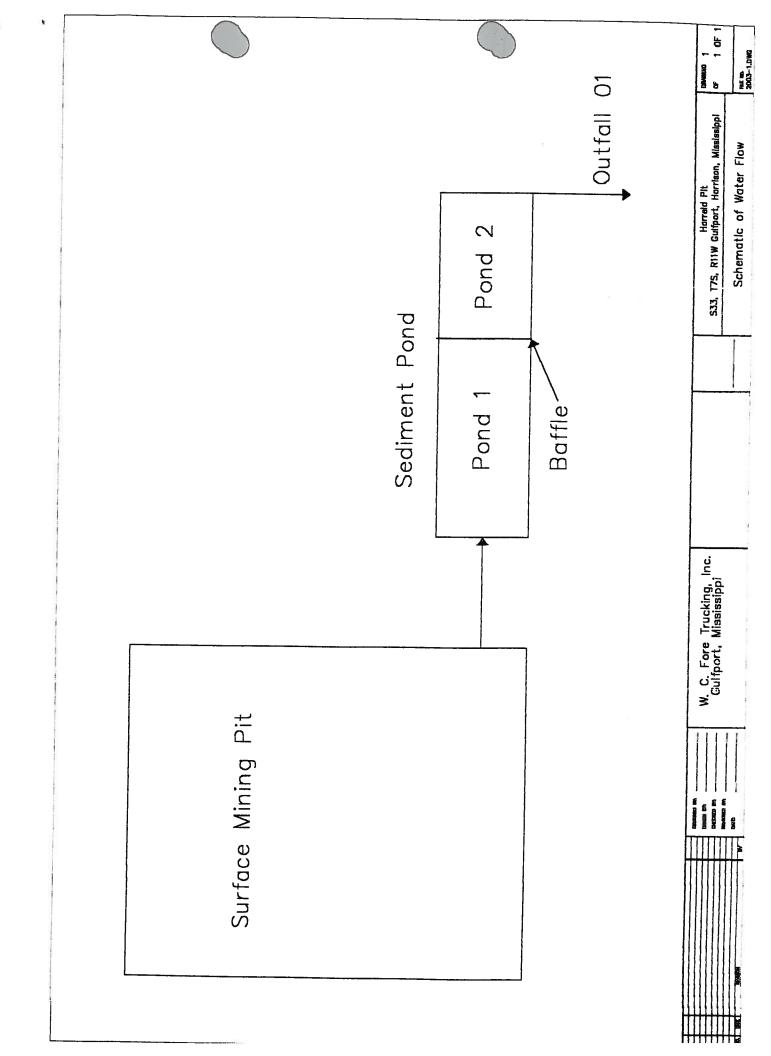


۲				~			; Form		040-0086. Approval expires 8-31-98
·	in the unsha	ded areas	only	T	PA ID	Number (	copy from Item 1 of Form 1)		
	_			icat	N	lew :	Sources and Ne Permit to Disch	w Discha	rgers
Outfall Locatio	n		- 1- 1- 1- 1- 1- 1- 1- 1- 1- 1- 1- 1- 1-			1011	ernit to Disch	arge Proc	ess Wastewate
For each outf Outfall Number	all, list the	latitude a					of the receiving water.		
(list)		lin Sec		ongitu Min	T	Receivi	ng Water <i>(name)</i> .		
)	30 2	312	89	5	44	SEI	DIMENT POND	OUTFA	
<u> </u>				•			AN CO TRIBUTA		
	<u></u>						ICK YARD P		
						BA	4400 BERNAR		REVISED
Discharge Day							· · ·	. ·	AUG 0 8 2003
Discharge Date	AU C	UST	- 7	00	3	•			
Flows, Source	s of Polluti	ion, and '	Treatm	ent Te	chaole	ogies	operations contributing	1	
Outfall Number	ary.	ation; Operation		ntribut			2. Average 'Flow	vater. Continue	on additional sheets
1	Gu	0000		·	ER		(include units) 4.36 MGD 2.1		List Codes from Table 2D-1)
					ER		3. OMIL GPD'9	JEDIME	CNOT NOITOR
				•					
·				:		• •			· · ·
·····		-				•		· · · · · · · · · · · · · · · · · · ·	·
• •								· ·	
·								· · ·	
		•							
			· · · · · · · · · · · · ·		•			· · · · · · · · · · · · · · · · · · ·	
				·					
			-						
			-					· · · · · · · · · · · · · · · · · · ·	
			· · · · · · · · · · · · · · · · · · ·	· · · · · · · · · · · · · · · · · · ·					
•					· · · · · · · · · · · · · · · · · · ·		•		
•			-						•

Attach a line drawing showing the water flow through the facility. Indicate sources of intake water, B. operations contributing wastewater to the effluent, and treatment units labeled to correspond to the more detailed descriptions in Item III-A. Construct a water balance on the line drawing by showing average flows between intakes, operations, treatment units, and outfalls. If a water balance cannot be determined (e.g., for certain mining activities), provide a pictorial description of the nature and amount of any sources of water and any collection or treatment measures. C. Except for storm runoff, leaks, or spills, will any of the discharges described in item III-A be intermittent or Yes (complete the following table) No (go to item IV) 1. Frequency 2. Flow Outfall a. Days Per Week b. Months Per Year a. Maximum Number b. Maximum . Daily Flow Rate c. Duration Total Volume (specify (specify (specify with units) (in days) average) average) (in mgd) 1ST PR) 12 2.18 mgd 2 12 IV. Production If there is an applicable production-based effluent guideline or NSPS, for each outfall list the estimated level of production (projection of actual production level, not design), expressed in the terms and units used in the applicable effluent guideline or NSPS, for each of the first 3 years of operation. If production is likely to vary, you may also submit alternative estimates (attach a separate sheet). a. Quantity b. Units of Year Per Day Measure c. Operation, Product, Material, etc (specify) 157 1700 110100 ANO 209 700 20 3 6051

EPA Form 3510-2D (Rev. 8-90)

CONTINUE ON NEXT PAGE



**CONTINUED FROM THE FRONT** 

EPA ID Number (copy from Item 1 of Form 1)

.

Outfall Number

#### V. Effluent Characteristics

A, and B: These items require you to report estimated amounts (both concentration and mass) of the pollutants to be discharged from each of your outfalls. Each part of this item addresses a different set of pollutants and should be completed in accordance with the specific instructions for that part. Data for each outfall should be on a separate page. Attach additional sheets of paper if necessary.

### General Instructions (See table 2D-2 for Pollutants)

Each part of this item requests you to provide an estimated daily maximum and average for certain pollutants and the source of information. Data for all pollutants in Group A, for all outfalls, must be submitted unless waived by the permitting authority. For all outfalls, data for pollutants in Group B should be reported only for pollutants which you believe will be present or are limited directly by an effluent limitations guideline or NSPS or indirectly through limitations on an indicator pollutant.

1. Pollutant	2. Maximum Daily Value (include units)	3. Average Daily Value (include units)	4. Source (see instructions)
TOTOL SUSPENDED	× .		
JOLIDS	1/215	1/200	4
pH	6	.6	4
	2	•	·
	•		
	÷		
	•		•••••••••••••••••••••••••••••••••••••••
		•	
	. <b>.</b>		
-			
			· · · · · · · · · · · · · · · · · · ·
		•	· · · · · · · · · · · · · · · · · · ·
			· · · · · · · · · · · · · · · · · · ·
			*
EPA Ferr 2540 00 (Dev 0.00)			

CONTINUED FROM THE FRONT

EPA ID Number (copy from Item 1 of Form 1)

C: Use the space below to list any of the pollutants listed in Table 2D-3 of the instructions which you know or have reason to believe will be discharged from any outfall. For every pollutant you list, briefly describe the reasons you believe it will be present.

1. Pollutant	2. Reason for Discharge
•	
<b>X X</b>	
None	
_	
•	
•	
•	
<u>.</u> *	
•	
ý -	
•	
· ·	-
· · · · · · · · · · · · · · · · · · ·	
· ·	
Engineering Report on Wastewater Treat	
If there is any technical evaluation con	ment
appropriate box below.	cerning your wastewater treatment, including engineering reports or pilot plant studies, check the
Report Available	
production facility with respect	of any existing plant(s) which, to the best of your knowledge, resembles this to production processes, wastewater constituents, or wastewater treatments.
ame	Location
None	
•	
•	
•	•

×

.

VII. Other Information (Optional)

PA ID Number (copy from item one of Form 1)

Use the space below to expand upon any of the above questions or to bring to the attention of the reviewer any other information you feel should be considered in establishing permit limitations for the proposed facility. Attach additional sheets if necessary. TEN  $\Pi I$ HE SURFACE MINING PIT WILL EXCONATED AT ONE TIME, SOUTH TO MORTH FLOW SHOWN IN TIT.C.Za DVEROGE 1/3 - 2/3 IND) LOES COMPLETE EXCLOSE TION, 500 1200 COMPLETION OF MINING ACTIVITIES, THE PIT WILL DE ALL OWED TO FILL TO NOTURAL NOTER LEVEL, T Trus FORMING & L loke. VIII. Certification I certify under penalty of law that this document and all attachments were prepared under my direction or supervision in accordance with a system designed to assure that qualified personnel properly gather and evaluate the information submitted. Based on my inquiry of the person or persons who manage the system, or those persons directly responsible for gathering the information, the information submitted is, to the best of my knowledge and belief, true, accurate, and complete. I am aware that there are significant penalties for submitting false information, including the possibility of fine and imprisonment for knowing violations. A. Name and Official Title (type or print) • • B. Phone No. GAVIN, 228 ·+-20160 MANAGER 863-1314 C. Signature D. Date Signed 7-11-03 EPA Form 3510-2D (Rev. 8-90) Page 5 of 5.

4				-( )	TE	PAID	Number (	copy from	n Item 1 d	L Form	O .bevar	MB No. 2040-008	6. Approval e	opires 8-31-g
Please type or prin Form	t in the un	ishaded	areas c	ying							Y			
	€E	PΑ	A·A	poli	icat	N tion	lew : for I	Sour	ces a it to		ew Di	scharge Process	rs	
I. Outfall Location	on			F F			1011	UIII		PISCI	larye	rocess	Wast	ewate
For each out	fall, list t	the lati	tude ai	nd long	itude,	and th	e name o	f the rece	eiving wa	ter.				
	۲ <b></b>	Latitud	je		ongitu			ng Water						-
(list)	Deg	Min	Sec	·Deg	Min	Sec		ı						
}	30	23	12	89	5	44	Sei	2116	fus	POND	0	TFALL		
; 				• .						RIDUT		•		
										· · · ·	307	- 00		
<u> </u>										RNA				
II. Discharge Da								• •						
II. Discharge Dat		C11	u expe	ci io be	egin di	scharg.	ing?j							
III. Flows. Source	es of Po	lution	and 7	<u>سنا</u> ۲۹۵۰-								• •		,
A. roreach	outfall	L prov	vide a	deer	rinti	on of	11 011				in the case		. acrt	
uted by: if necess	each o	vater, perati	sanii ion; a	ary wand (3	vaste 3) Th	water e trea	, coolin itment	g water receive	, and s d by th	tormwate e waste	er runoff; water. Co	(2) The aver ntinue on	rage flow additiona	contrib- l sheets
Outfall Number	<u> </u>	1. Op	peratio	ns Cor (list,		ing Flo	w		Average include u		(Descri	3. Trea iption or List Co	atment odes from 7	able 2D-1
1	$\downarrow G$	11201	000	> \\		er	· ·	30	MIL (	200		IMENTO		
				-	•		•							
									-					
	÷ <u>+</u>	<u> </u>				-								
	<u> </u>	•					· ·						·	
							•							
						RE	VISE	D			<u> </u>	· · ·		
					F	Rt	VISE	P 1						
			 			RE JUL	17 20	D	•					
					F	JUL	17 20	D 03	•				· · ·	
		•			I	JUL	17 20	D 03		•				
						JUL	17 20	D 03						
						JUL	17 20	D 03		•				
						JUL	17 20	03						•
				· ·		JUL	17 20	03		• •				•
						JUL	17 20	03						
						JUL	17 20	03			· · · · · · · · · · · · · · · · · · ·			
						JUL	17 20	03						•
						JUL	17 20	03						
						JUL	17 20	03						
						JUL	17 20	03						
						JUL	17 20	D 03						
·						JUL	17 20	D 03						

i

.

e

		copy from Item 1 of For	m 1) Outfall Number	
/. Effluent Characteristics				
A, and B: These items require you to be discharged from each of your out	o report estimate	ed amounts (both c	oncentration and mass) of the pollutant	
be completed in accordance with	the specific inst	ructions for that n	oncentration and mass) of the pollutant ises a different set of pollutants and sho art. Data for each outfall should be c	
separate page. Attach additional s	heets of paper if	necessary.		
General Instructions (See table 2)	D-2 for Pollutan	ts)		
Each part of this item requests your	to provide an est	impted do ile servici	num and average for certain pollutants	
the permitting authority. For all or	all pollutants in	Group A, for all out	full and average for certain pollutants falls, must be submitted unless waived b B should be reported only for polluta	
		ectly by an effluent	b B should be reported only for polluta limitations guideline or NSPS or indire	
through limitations on an indicator	r pollutant.			
1. Pollutant	2. Maximum 3. Average		· · · · · · · · · · · · · · · · · · ·	
	Daily Value (include units)	Daily Value (include units)	4. Source (see instructions)	
				NODE
			NONE	
		•10 20		
· · · · · · · · · · · · · · · · · · ·				
· · · · · · · · · · · · · · · · · · ·		•	•	
		·		
· ·		REVICED	7	
		REVISED		
	·	JUL 17 DAG		
			· .	
	-			
· .	· • ·			
			· · · · · · · · · · · · · · · · · · ·	
			•	
, <del>-</del> ·				
		· ·		
			• • •.	
			······	
	·		•	

٦

CONTINUE ON REVERSE

W. C. FORE TRUCKING, INC. JUL - 7 2003 July 7, 2003 Mississippi Department of Environmental Quality

Mississippi Department of Environmental Quality Office of Pollution Control Post Office Box 10385 Jackson, Mississippi 39289-0385

Attention: Mr. Jerry W. Cain

Reference: Surface Mining Permit Number 03-021 Harreld Pit, 55.5 Acres, Harrison County, Mississippi

Dear Mr. Cain,

Pursuant to your letter of June 28,2003 regarding our Notice of Intent application on the above captioned permit and the apparent inconsistencies, please accept my sincere apologies if our application has caused any confusion. It is my intent to clarify our intentions and remedy any inconsistencies.

The general configuration of the surface mining area has been modified to minimize any impact to the adjacent wetlands by increasing the buffer zones and to conform to the comments of your aforementioned letter and Mr. Patrick Chubb, Covington and Associates Corporation (our wetlands consultant) wetlands determination. Mr. Chubb's' report does not depict the north most wetlands. This acreage was omitted in his report that was transmitted to the Corps of Engineers office in Mobile, Alabama. Our revised site plan generally conforms to Mr. Chubb's site drawing. Our revised site plan includes the wetlands area to the north. Your comments and concerns will be addressed in this correspondence and our attached revised site plan.

To address your specific concerns the following is offered:

The sedimentation basin site submitted with our SWPPP has been relocated to the southeast corner of the permit area. The sedimentation basin has been configured to comply with the 150-foot buffer zone requirements. The sedimentation basin is divided into two ponds, Pond 1 and Pond 2. A treated timber baffle will divide Ponds 1 and 2. The installation of this baffle will allow a cleaner discharge from Pond 2. To preclude extensive silt buildup in Pond 1, monitoring activities shall be performed on a regular basis. Pond 2 shall be monitored at the same time as the Pond 1 activities. The outfall from Pond 2 shall be 18" diameter HDPE pipe.

For security, the entire perimeter of the pit site, including the sedimentation basin shall be enclosed by a 6'-0" high chain link security fence with three strands of barbed wire. Ingress and Egress to the site shall be through a pair of 12'-0" wide lockable gates.

Mr. Jerry W. Cain Office of Pollution Control Page 2 July 7, 2003

There will be no dredging performed at this pit location. All mining activities shall be accomplished with a tracked excavator with a 5 cubic yard bucket. Ground water and incidental rainwater shall be controlled by an 8" submersible pump with liquid level controls to maintain the water level. The infiltrated ground water will be pumped to the sedimentation ponds. Velocity breaks shall be installed as required.

Erosion controls, sediment controls and the reclamation of the site will be through the prudent use of best management practices, silt fencing and other control measures outlined in our Storm Water Pollution Prevention Plan for the control and mitigation of pollutants in storm water discharges.

Our permit application and our reclamation plan shall be amended to agree with the attached site plan and this correspondence.

We have reviewed your comments regarding The U. S. Army Corps of Engineers and their determination that we will not require a wetlands dredge and fill permit. On May 19, 2003 Messrs. Patrick Chubb of Covington and Associates (our wetlands consultant) and Mr. Bob Gavin, of my staff, met with Mr. Art Hosey of the Mobile District, U. S. Army Corps of Engineers and discussed the Harreld Pit project.

On June 11, 2003 Messrs. Patrick Chubb of Covington and Associates (our wetlands consultant) Frank Hubiak of the Mobile District, U. S. Army Corps of Engineers and myself met at the Harreld Pit site project concerning the proposed activities.

The outcome of these meetings resulted in the Jurisdictional Determination; Wetlands Determination report by Covington and Associates dated May 23, 2003. This report was then transmitted to the Mobile Corps office for review and approval. I have attached a copy of Covington's assessment of the Harreld pit for your review.

We received notification from Mr. Ronald Kriztman of the U. S. Army Corps of Engineers, Mobile District; via his letter of June 11, 2003 stating that a U. S. Army Corps of Engineers permit will not be required. All excavation performed at this site will be in accordance with the <u>Tullock Rule</u>. Runoff will be prevented from commingling by the use of erosion checks, hay bales and or silt fence. A copy of Mr. Kritzman's letter was conveyed to Mr. Stan Thieling, Mr. Robert Seyfarth and yourself on June 18, 2003.

As noted above, the entire site shall be encompassed with a 6'-0" chain link security fence. Warning notice signs shall be placed at strategic locations to warn and inform the public

Our investigations indicate that the receiving stream of the sedimentation pond discharges will be south to Brickyard Bayou. The perennial stream identified on the attached revised site plan is to be located approximately 565 feet north (buffer zone) of any mining activities. The observed flow of this stream is a westerly direction. Erosion and sediment controls shall be placed north of the surface mining pit, south of the perennial ditch. These controls, along with earthen berms comprised of the topsoil stripped overburden around the periphery of the excavated areas shall avert the mingling of the storm water and the groundwater from the excavation. Mr. Jerry W. Cain Office of Pollution Control Page 3 July 7, 2003

The northern boundary of the surface mining pit will be approximately 986 feet south of the north property line. The new arrangement outlined in the attached site plan also includes 100-foot buffer vegetative zones to the west, to the south and a 50-foot vegetative buffer on the east side.

These buffer zones shall remain in their natural state of vegetation. Storm water in the buffer zones will follow the natural watercourse. Only those trees and other vegetative growth shall be removed to enable the installation of the 6'-0" high security fence and certain construction events. Disturbed areas caused by construction or mining activities shall be temporarily or permanently seeded as the situation directs.

I have taken the liberty of enclosing an engineering report by Mr. John Oliver, PE, of Quality Engineering Services, Long Beach, Mississippi regarding his site analysis of the Harreld pit.

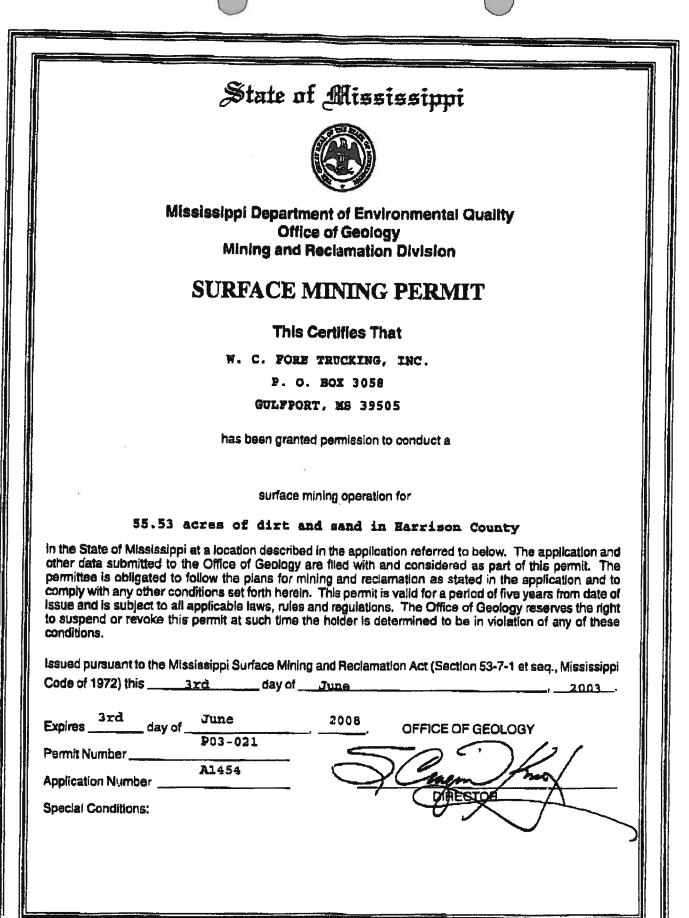
If you have any questions at all, please do not hesitate to call our office.

Sincerely,

" Forl,

W. C. Fore President

Cc: Mr. Charles Chisolm, MDEQ Michael Bograd, MDEQ Chuck D. Barlow, MDEQ Mr. James Simpson, Jr. Esq.



# STORM WATER POLLUTION PREVENTION PLAN (SWPPP)

Harreld Pit S33, T7S, R11W

Gulfport,

Harrison County,

Mississippi

W. C. Fore Trucking, Inc. Post Office Box Box 3058 Gulfport, MS 39505 (228) 863-1314 Storm Water Pollution Control Plan W. C. Fore Trucking, Inc. Revised 7-7-03

> Surface Roughening Level Spreaders

Harreld Pit Harrison County, Mississippi

> Figure 5 Figure 6

Storm Water Pollution Control Plan W. C. Fore Trucking, Inc. Revised 7-7-03

The Storm Water Permit shall be displayed in a conspicuous location to enable public review.

This Plan is the criteria for compliance with regulations set forth by the Environmental Protection Agency, 40 CFR, Parts 122, 123 and 124, <u>National Pollutant Discharge Elimination System Application Regulations for Storm Water Management for Construction Activities.</u>

## OBJECTIVE

The Purpose of this Storm Water Pollution Prevention Plan is to meet the requirements of the State of Mississippi and the Environmental Protection Agency for the control and mitigation of pollutants to storm water discharges associated with this surface mining operation for sand and clay.

## General Requirements

This Storm Water Pollution Prevention Plan consists of certain major activities and controls appropriate for surface mining activities.

## Implementation

- 1. Install stabilized construction entrance.
- 2. Install erosion control structures as needed.
- 3. Perform stripping activities. Topsoil and overburden shall be used to construct the berms around the perimeter of the mining site. Topsoil and overburden shall be used to construct the sedimentation pond. The sedimentation shall be located in the southeast area of the surface mining operation.
- 4. Clearing and stripping shall proceed in a northerly direction, clearing and stripping one-third of the mined area at a time.

Storm Water Pollution Control Plan W. C. Fore Trucking, Inc. Revised 7-7-03

Harreld Pit Harrison County, Mississippi

### **Erosion and Sediment Controls:**

Mine development will proceed in the planned sequence and every attempt will be made to prevent erosion. All disturbed areas will managed and revegetated as soon as practicable after construction activities Where applicable, disturbed areas will be stabilized by temporary seeding, permanent seeding, mulching and/or vegetative buffer strips.

## Structural Practices

In addition to vegetative practices referenced above, certain structural erosion control measures shall be implemented as needed. The measures include diverting flows from exposed soils, storing flows or otherwise limiting runoff from exposed areas. Other structural methods will include straw bale dikes, silt fences, earth dikes, brush barriers, drainage swales, check dams, outlet protection, detention/retention basins, sediment traps, temporary sediment basins or equivalent sediment controls.

- 1. Construct the sediment / detention pond with the spoils from the excavation to be used in berms.
- 2. Divert upslope surface water around disturbed areas of the site as shown in figure 1, Diversion Dikes.
- 3. Limit the exposure of the disturbed area to the shortest amount of time as practicable.
- 4. Minimize the amount of surface area that must be disturbed at one time.
- 5. Implement the best management practices to mitigate adverse impacts from storm water runoff. Shown in Figures 2, 3, 4, 5 and 6.

Harreld Pit Harrison County, Mississippi

Erosion and sediment controls consisting of vegetative and structural practices shall be designed to preserve vegetation or timely revegetated disturbed areas and divert from exposed soils or otherwise limit runoff from exposed areas.

Controls shall be placed to minimize off-site vehicle tracking of sediments.

Controls shall be implemented as needed to retain storm water in an on-site detention pond to prevent adverse impact to receiving streams. When work is not being performed in a disturbed area, appropriate temporary and / or vegetative and structural practices shall be initiated.

Any of the following erosion and sedimentation control measures may be used to control / reduce pollutants in storm water.

- Temporary Seeding
- Permanent Seeding
- Mulching
- Sod Stabilization
- Vegetative Buffer Strips
- Grassy Swales
- Modification of Contours
- Silt Fences
- Detention Basin

Sediment Traps

- Sedimentation Basin
- Check Dams
- Straw Bale Dikes
- Earth and/or Sandbag Dikes
- Brush Barriers
- Subsurface Drains
- Pipe Slope Drains
- Storm Drain Inlet Protection
- Drainage Swales
- Rock Outlet Protection

A rain gauge shall be set up on site during mining operations. The rain gauge shall be located in the vicinity of the sedimentation basin. Within twenty-four hours after commencement of a rainfall event greater than or equal to a Two Year 24 Hour Storm Event (6 inches), an inspection of all controls and other SWPPP requirements

Harreld Pit Harrison County, Mississippi

shall be performed during the permit coverage in compliance with Part IV.B of the permit.

Other controls of importance may include, but are not limited to:

- 1. Topsoil will be removed from the area to be mined and used to construct diversion dikes and berms.
- 2. Preserving existing vegetation and revegetating disturbed soil as soon as possible to limit the exposure time of the disturbed area.
- 3. Surface area that must be disturbed will be minimized.
- 4. Management practices to mitigate adverse impacts from storm water runoff are, but not limited to, interceptor dikes and swales, hay bales, brush barriers, silt fences and sediment traps. Figures 1, 2, 3, 4, 5 and 6.
- 5. Structurally sound dams and levees will be constructed for impoundments.
- 6. Encompassing various stockpiles such as fill or topsoil materials with hay bales or silt fence.
- 7. Properly maintaining, cleaning, repairing the site and erosion prevention controls.

## **INSPECTION REQUIREMENTS:**

Inspection of all temporary and vegetative, erosion and sediment controls and other protective measures and SWPPP requirements will be performed during the permit coverage.

After each significant rainfall, but not less than once a week all disturbed areas, erosion and sediment controls shall be inspected.

At least once every month:

1. Within twenty-four hours after commencement of a rainfall event greater than or equal to a Two Year 24 Hour Storm Event (6 inches).

Harreld Pit Harrison County, Mississippi

2. As often as necessary ensure that appropriate erosion and sediment controls have been properly constructed and maintained.

#### MAINTENANCE

- 1. All needed repairs shall be made within 24 hours.
- 2. Remove sediment from basin, inlet protection devices and silt fences when accumulated silt has attained 50 percent capacity.
- 3. Reseed, fertilize and mulch as needed.

## POST CONSTRUCTION

Upon completion of mining activities, after proper post construction measures have been taken the site shall be converted into a picnic area and lake for the citizens of Gulfport.. W. C. Fore Trucking, Inc. shall deed the property to the City of Gulfport, Mississippi and furnish and install the picnic equipment. The location of the picnic equipment shall be by others.

Post construction control measures shall include on-site infiltration, flow attenuation in vegetated swales and natural depressions and retention structures. Velocity dissipation devices may be required at the outfall of these structures and along the outfall channels provide non-erosive flows.

#### <u>REPORTING</u>

These inspections will be reported on copies of the forms provided. The report form shall be submitted semi-annually, postmarked not later than the 28<sup>th</sup> day of July or January for each six-month period. All records, reports and information resulting from activities required by this permit shall be re4tained of at least three years from the date of the MNOI, inspection or report. The inspection report is attached at the end of this SWPPP. Duplicate this form as necessary.

Harreld Pit Harrison County, Mississippi

#### NONCOMPLIANCE REPORTING

- <u>Anticipated Noncompliance</u>: The Mississippi Office of Pollution Control (OPC) will be given at least ten days advance notice, if possible, before any planned noncompliance with permit requirements.
- 2. <u>Unanticipated\_Noncompliance:</u> The Mississippi Office of Pollution Control (OPC) shall be notified orally within 24 hours from the time that W. C. Fore Trucking, Inc. becomes aware of the unanticipated noncompliance. A written report will be provided the OPC within five working days from the time the operator becomes aware of the circumstances. The report shall describe the cause, the exact dates and times, steps taken or planned to reduce, eliminate, or prevent reoccurrence and, if the noncompliance has not ceased, the anticipated time for correction.

## TERMINATION of REPORTING and PERMIT COVERAGE

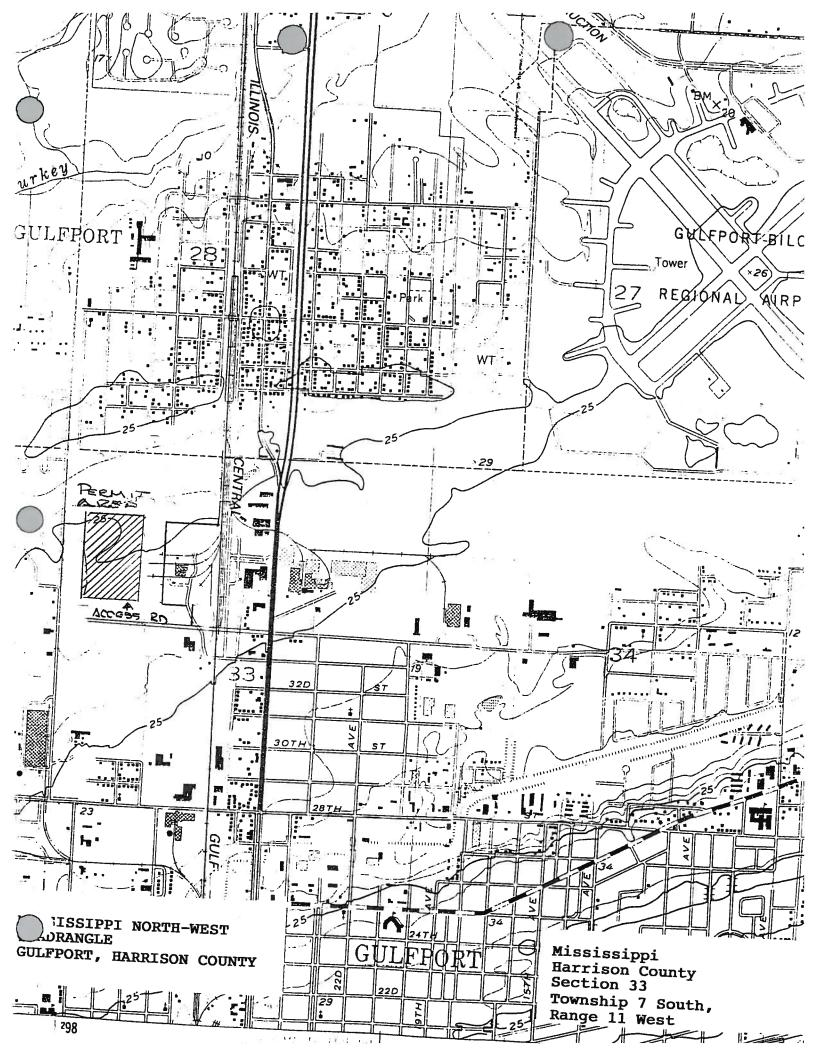
Upon successful completion of all permanent erosion control and sediment controls for a covered project, a certification of the same will be submitted to the Mississippi Office of Pollution Control. Inspections shall continue for at least two months beyond completion. If controls have been successful during these two months, reporting and permit coverage is automatically terminated unless notifies by OPC within thirty days of receiving the final inspection report.

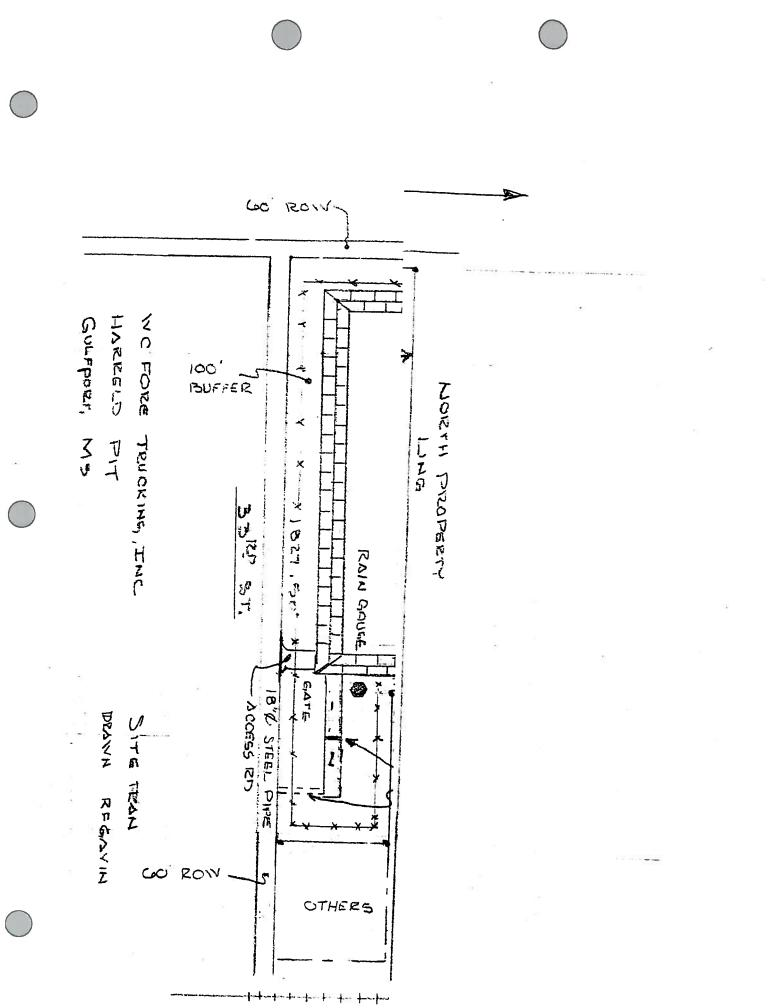
Harreld Pit Harrison County, Mississippi

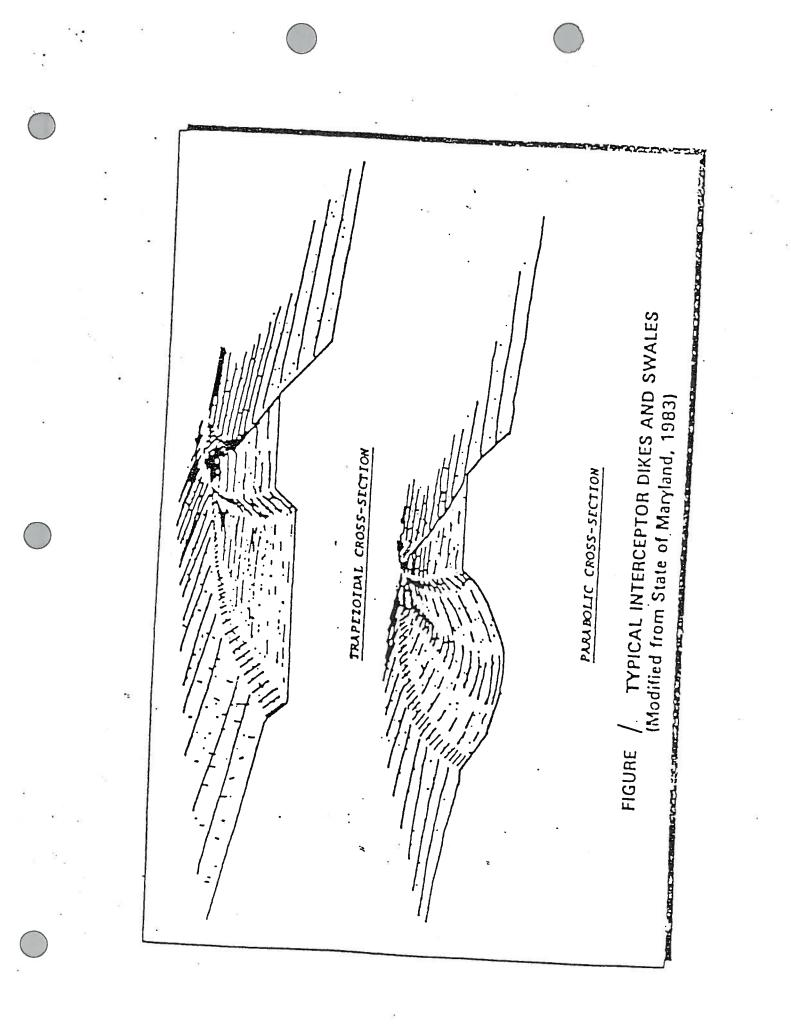
## ATTACHMENT 1 STORM WATER POLLUTION PREVENTION PLAN

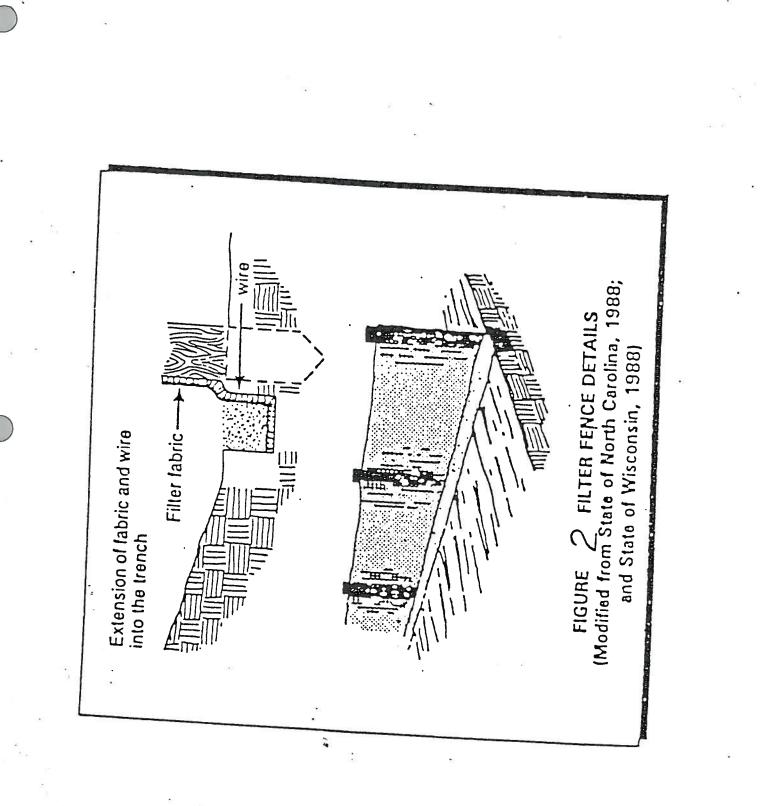
SITE LOCATION MAP

RECLAMATION SITE MAP



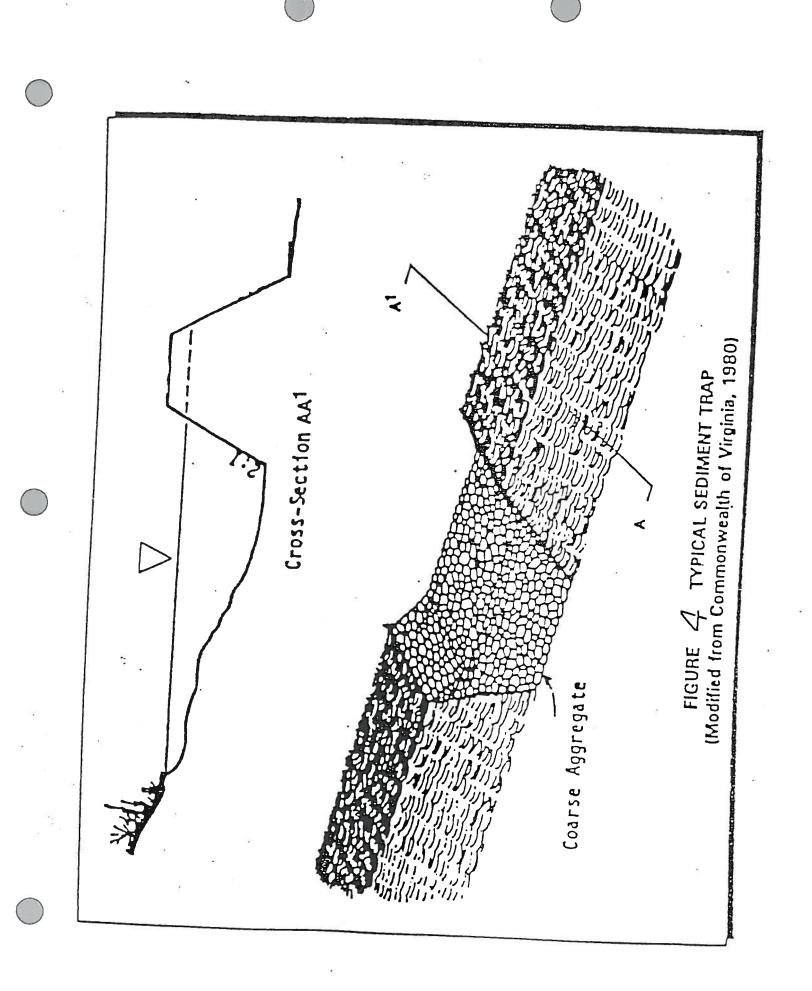


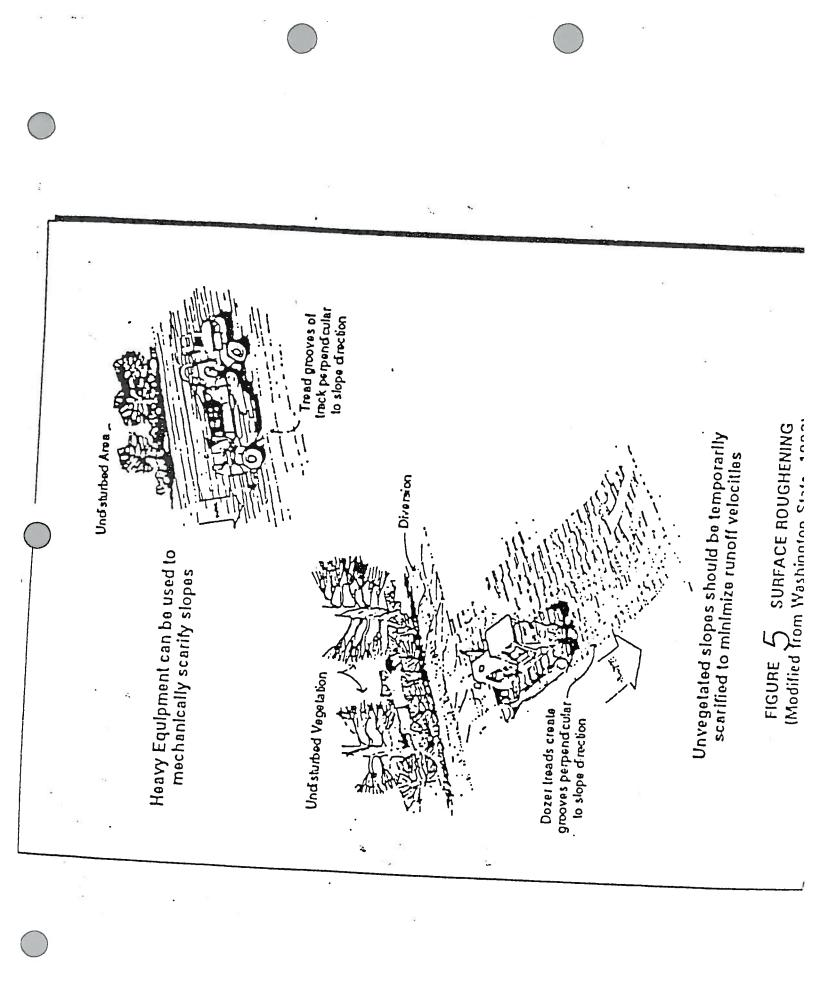


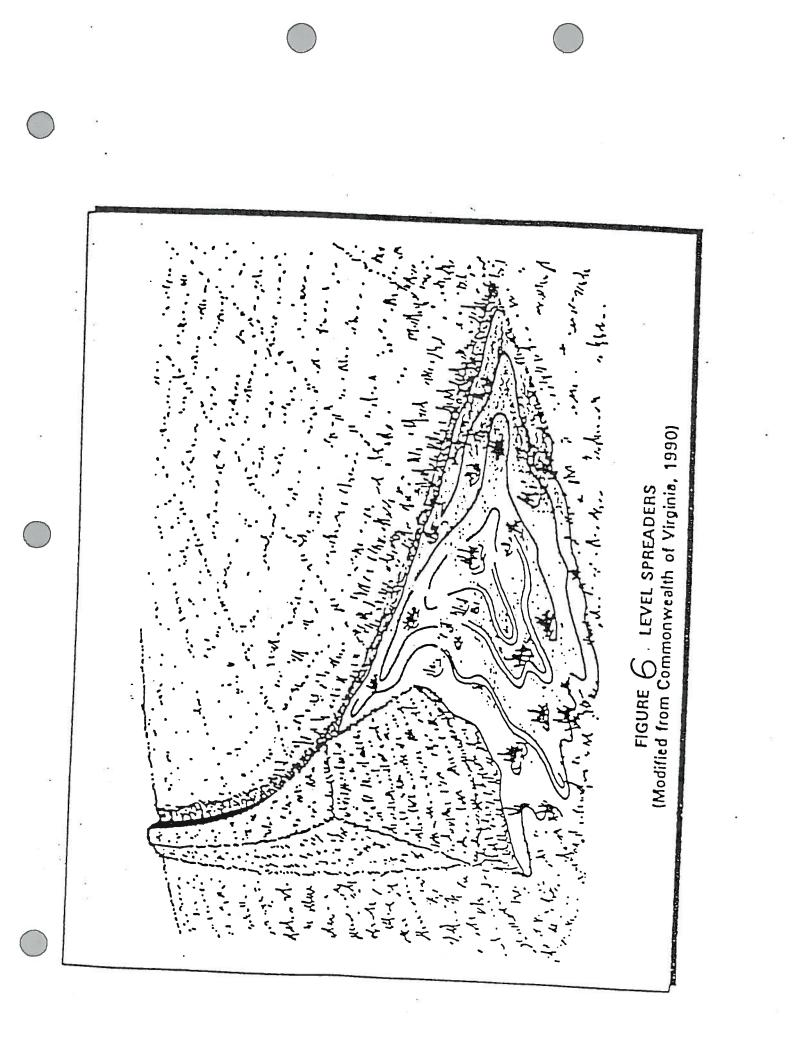


Fabric and States Frida 1 Erush Barrie 0 mag A CLON 104 FIGURE <u>S</u> BRUSH BARRIER (Modified from Washington State, 1992) BNIK -Vyolatire Ocbris/Burn Piled Unificaly in row to from Earrier Ì JUDE Orer Broch Pile Dia Scured in Trench w Compacted Backfill Filter Fabric 1 CTON . 2

3 X •









# DEPARTMENT OF THE ARMY

MOBILE DISTRICT, CORPS OF ENGINEERS P.O. BOX 2288 MOBILE, ALABAMA 36628-0001

REPLY TO ATTENTION OF: June 13, 2003

Regulatory Branch Operations Division

SUBJECT: Proposed Mining Operation (Harreld Pit) on 86-Acre Tract of Property Adjacent to 34th Avenue and 33rd Street, Gulfport, Mississippi - Jurisdictional Number MSJ03-01703-T

W. C. Fore Trucking, Inc. Attention: Mr. R. F. Gavin Post Office Box 3058 Gulfport, Mississippi 39505

Dear Mr. Gavin:

Reference is made to your the request for a jurisdictional determination and field review of a wetland delineation map via Covington and Associates Corporation, (consultant) concerning a proposed approximately 45-acre surface mining operation (Harreld Pit) on a 86-acre tract of property adjacent to 34th Avenue and 33rd Street, Gulfport, Mississippi (see enclosed copy of map). Specifically, the property is located in Section 33, Township 7 South, Range 11 West, Harrison County, Mississippi. Further reference is made to the on-site meeting of June 11, 2003, between Messrs. W. C. Fore (property owner) and Patrick Chubb (consultant) and Mr. Frank Hubiak, a member of my staff, concerning the proposed activity.

The review disclosed that a portion of the property is considered wetlands and is subject to our Federal permitting authority pursuant to Section 404 of the Clean Water Act of 1977 (33 USC 1344). See enclosed copy of Basis For Jurisdictional Determination form. Section 404 prohibits the placement of dredged or fill material into waters of the United States, including wetlands, unless the work has been authorized by a Department of the Army (DOA) permit.

It appears that Federally-regulated wetlands comprise approximately 42 percent of the property. This determination was based upon available soils data, aerial photographs, and a field review of your wetland delineation map. The wetland delineation map submitted to our office accurately depicts the wetlands located on the property. As discussed at the on-site meeting, a DOA permit <u>will not</u> be required from our office for an '<u>excavation</u>' (no fill in wetlands) mining activity performed in 7-acres of wetlands located within the project site <u>provided</u> all the excavated (mined) material is

-2-

deposited in a nonwetland (upland) area and properly confined. It is understood that the remaining wetlands will be avoided and best management practices as recommended by Mississippi Department Environmental Quality will be implemented and maintained during all work performed within this 'closed' mining pit operation.

Slab-on-grade construction, grading, landclearing with heavy equipment, some pile-supported structures, and constructing a built-up road are considered filling activities and will require a permit if located in wetlands. Handclearing, bushhogging and burning of vegetation (no fill) does not require a Section 404 permit.

This letter grants no property rights and does not obviate any obligation or responsibility for the compliance with the provisions of any other law or regulation of any local, State, or Federal authority.

Please be advised that this jurisdictional determination reflects current policy and is based upon criteria contained in the U.S. Army Corps of Engineers' Wetlands Delineation Manual dated January 1987. If after a 5-year period this jurisdictional determination has not been specifically revalidated by the U.S. Army Corps of Engineers, it shall automatically expire. Should you disagree with certain terms and/or conditions of this determination, the enclosed Notification of Applicant Options outlines the steps to take to file your objection.

Thank you for your cooperation with our permit program. If you have any questions concerning this matter, please contact Mr. Frank Hubiak of the Enforcement Section at (251)

Sincerely,

Id A. Kri chief, Regulatory Branch Operations Division

Enclosure



Quality \_\_ngineering Services, Inc ™

626-D West Railroad Long Beach, MS 39560-54

John P. Oliver, III PE

President

a consulting & construction materials testing firm

(228) 868-6618 voi (228) 868-2006 1 (888) 868-6618 toll fr QESinc@aol.cc

# **Engineering Report**

<b>REPORT NUM.:</b>	2003-0648	REPORT DATE:	15 April 2003
CLIENT NAME:	W.C. Fore Trucking	QES PROJECT #:	-
PROJECT NAME:	Proposed Borrow Pit/Lake	ARCH/ENG .:	N/A
PROJECT LOCATION:	Gulfport, MS	CONTRACTOR:	W.C. Fore Trucking

<u>TYPE OF</u> Engineering estimation of water level ranges within a proposed borrow INVESTIGATION: pit/lake.


**OBSERVATIONS:** The proposed site is located in the City of Gulfport, Mississippi. The property is bounded on the west by 34<sup>th</sup> Avenue, on the south by 33<sup>th</sup> Street, and on the east by railroad tracks. Exploratory trench excavations in January 2003 indicated varying ground water levels between 2 and 4 feet below the existing ground surface. Follow-up site visit in March 2003 indicated near surface water levels at various depths. Hand auger test holes on 15 April 2003 had a measured ground water level at approximately 22-inches below the existing ground surface.

**ANALYSIS:** It is our professional engineering opinion that if the borrow pit/lake is constructed, the average water level will fluctuate between 2 and 4 feet below the existing ground surface. Seasonal variations in rain fall, tide levels, etc. will also effect the level of the proposed lake excavation 100

 Report Distribution

 ORIGINAL TO:
 W.C. FORE

 COPY TO:
 QES File





Quality 🖾 gineering Services, Inc \*\*

626-D West Railroad St Long Beach, MS 39560-5427

(228) 868-2006 fax

QESinc@aol.com

(228) 868-6618 voice a consulting & construction materials testing firm (888) 868-6618 toll free

# **Engineering Report**

<b>REPORT NUM.:</b>	2003-0648	REPORT DATE:	15 April 2003
CLIENT NAME:	W.C. Fore Trucking	QES PROJECT #:	N/A
PROJECT NAME:	Proposed Borrow Pit/Lake	ARCH/ENG.:	N/A
PROJECT LOCATION:	Gulfport, MS	CONTRACTOR:	W.C. Fore Trucking

Engineering estimation of water level ranges within a proposed borrow TYPE OF **INVESTIGATION:** pit/lake.

- **OBSERVATIONS:** The proposed site is located in the City of Gulfport, Mississippi. The property is bounded on the west by  $34^{th}$  Avenue, on the south by  $33^{td}$  Street, and on the east by railroad tracks. Exploratory trench excavations in January 2003 indicated varying ground water levels between 2 and 4 feet below the existing ground surface. Follow-up site visit in March 2003 indicated near surface water levels at various depths. Hand auger test holes on 15 April 2003 had a measured ground water level at approximately 22-inches below the existing ground surface.
  - ANALYSIS: It is our professional engineering opinion that if the borrow pit/lake is constructed, the average water level will fluctuate between 2 and 4 feet below the existing ground surface. Seasonal variations in rain fall, tide levels, etc. will also effect the level of the proposed lake excavation.

John P. Oliver, III PE President



**Report Distribution** ORIGINAL TO: W.C. FORE COPY TO: **OES** File



## DEPARTMENT OF THE ARMY

MOBILE DISTRICT, CORPS OF ENGINEERS P.O. BOX 2288 MOBILE, ALABAMA 36628-0001

June 13, 2003

ATTENTION OF Regulatory Branch Operations Division

REPLY TO

SUBJECT: Proposed Mining Operation (Harreld Pit) on 86-Acre Tract of Property Adjacent to 34th Avenue and 33rd Street, Gulfport, Mississippi - Jurisdictional Number MSJ03-01703-T

W. C. Fore Trucking, Inc. Attention: Mr. R. F. Gavin Post Office Box 3058 Gulfport, Mississippi 39505

Dear Mr. Gavin:

Reference is made to your the request for a jurisdictional determination and field review of a wetland delineation map via Covington and Associates Corporation, (consultant) concerning a proposed approximately 45-acre surface mining operation (Harreld Pit) on a 86-acre tract of property adjacent to 34th Avenue and 33rd Street, Gulfport, Mississippi (see enclosed copy of map). Specifically, the property is located in Section 33, Township 7 South, Range 11 West, Harrison County, Mississippi. Further reference is made to the on-site meeting of June 11, 2003, between Messrs. W. C. Fore (property owner) and Patrick Chubb (consultant) and Mr. Frank Hubiak, a member of my staff, concerning the proposed activity.

The review disclosed that a portion of the property is considered wetlands and is subject to our Federal permitting authority pursuant to Section 404 of the Clean Water Act of 1977 (33 USC 1344). See enclosed copy of Basis For Jurisdictional Determination form. Section 404 prohibits the placement of dredged or fill material into waters of the United States, including wetlands, unless the work has been authorized by a Department of the Army (DOA) permit.

It appears that Federally-regulated wetlands comprise approximately 42 percent of the property. This determination was based upon available soils data, aerial photographs, and a field review of your wetland delineation map. The wetland delineation map submitted to our office accurately depicts the wetlands located on the property. As discussed at the on-site meeting, a DOA permit <u>will not</u> be required from our office for an '<u>excavation</u>' (no fill in wetlands) mining activity performed in 7-acres of wetlands located within the project site <u>provided</u> all the excavated (mined) material is deposited in a nonwetland (upland) area and properly confined. It is understood that the remaining wetlands will be avoided and best management practices as recommended by Mississippi Department Environmental Quality will be implemented and maintained during all work performed within this 'closed' mining pit operation.

Slab-on-grade construction, grading, landclearing with heavy equipment, some pile-supported structures, and constructing a built-up road are considered filling activities and will require a permit if located in wetlands. Handclearing, bushhogging and burning of vegetation (no fill) does not require a Section 404 permit.

This letter grants no property rights and does not obviate any obligation or responsibility for the compliance with the provisions of any other law or regulation of any <u>local</u>, <u>State</u>, or Federal authority.

Please be advised that this jurisdictional determination reflects current policy and is based upon criteria contained in the <u>U.S. Army Corps of Engineers' Wetlands Delineation</u> <u>Manual</u> dated January 1987. If after a 5-year period this jurisdictional determination has not been specifically revalidated by the U.S. Army Corps of Engineers, it shall automatically expire. Should you disagree with certain terms and/or conditions of this determination, the enclosed Notification of Applicant Options outlines the steps to take to file your objection.

Thank you for your cooperation with our permit program. If you have any questions concerning this matter, please contact Mr. Frank Hubiak of the Enforcement Section at (251) 690-3186.

Sincerely,

Α. chief, Regulatory Branch Operations pivision

Enclosure

Covington & Associates Corporation

and the second 
May 23, 2003

Mr. Art Hosey U.S. Army Corps of Engineers Jurisdiction and Enforcement P.O. Box 2288 Mobile, Alabama 36628

#### RE: Jurisdictional Determination Request Harreld Pit S33-T7S-R11W Harrison County, Mississippi

Dear Mr. Hosey:

On behalf of my client, *Mr. W.C. Fore*, please accept the following letter request for a jurisdictional determination.

Covington and Associates (CAC) conducted a wetlands delineation of the parcel in May 2003, in accordance with the 1987 Corps of Engineers Manual. Our findings indicate that approximately 35.5 acres of the 86-acre parcel are wetlands. Mr. Fore has applied for a dirt mine permit from the Mississippi Department of Environmental Quality. In support of this permit application, this wetlands delineation was conducted.

Mr. Fore proposes to excavate the 40-acre pit over the next several years to provide fill materials for a Mississippi State Port Authority (Gulfport) expansion project. Mr. Fore has already made arrangements to deed the property to the City of Gulfport when the project is complete. The City of Gulfport has accepted a resolution for such a project and intends to utilize the pit for an urban storm water detention basin and recreational facility.

The excavation of the wetland habitat will be done in accordance with guidelines referencing the Tullock Rule. It is understood that bulldozers will not be used to "push" any wetlands. The excavated materials will be hauled away and/or if temporary storage is required, no deposits will be made on existing wetlands. Best Management practices will be utilized to preserve the integrity of the adjacent wetlands habitat. In pit, retention/detention basins will be used to manage the "closed" system water that may come from ground water and/or storm water runoff. MSDEQ regulates these actions and is currently reviewing the Mine Application submitted by W.C. Fore Trucking.

I appreciate your assistance with this request. If you have any questions regarding this proposed action, please contact me at 228.452.4999.

Respectfully, Covington and Associates atrith Patrick Chubb

Wildlife Biologist



Corporate Office: P.O. Box 177 • 112 Davis Avenue • Pass Christian, Mississippi 39571 • Office: 228-452-4999 • FAX: 228-452-0117

## DATA FORM ROUTINE WETLAND DETERMINATION

(from 1987 COE Wetlands Delineation Manual)

Project/Sites W/SFee Used Dit		
Project/Site: WCFore Harreld Pit Applicant/Owner: WCFore Trucking Inc. Investigator: patrick chubb	Date: 5/2/2003 County: Harrison	
Do Normal Circumstances Exist on the Site? Is the site significantly disturbed (Atypical Situation)? Is the area a potential Problem Area? (If needed Explain on reverse.)	Yes No No	State: MS Community ID: Shrub savanne Transect ID: 1 Plot ID: Wetland #1

### VEGETATION

Dominant Plant Species         1.       Magnolia virginiana*         2.       Acer rubrum*         3.       Sapium sebiferum*         4.       Ilex glabra*         5.       Lyonia lucida*         6.       Myrica cerifera*         7.	Stratum Tree Tree Shrub Shrub Shrub	Indicator FACW+ FAC FAC FACW FACW FAC+	Dominant Plant Species           9.           10.           11.           12.           13.           14.           15.           16.	<u>Stratum</u>	Indicator
Percent of Dominant Species th or FAC (Excluding FAC-). Remarks:	nat are OBL	., FACW	100.0%		

## HYDROLOGY

Recorded Data (Describe in Remarks) Stream Lake or Tide Guage Aerial Photographs Other No Recorded Data Available	Wetland Hydrology Indicators: Primary Indicators: Inundated Saturated in Upper 12 Inches Water Marks
Field Observations:         Depth of Surface Water:       0.0 (in.)         Depth to Free Water in Pit:       6.0 (in.)         Depth to Saturated Soil:       2.0 (in.)	<ul> <li>Drift Lines</li> <li>Sediment Deposits</li> <li>Drainage Patterns in Wetlands</li> <li>Secondary Indicators (2 or more required)</li> <li>Oxidized Root Channels in Upper 12"</li> <li>Water-Stained Leaves</li> <li>Local Soil Survey Data</li> <li>FAC-Neutral Test</li> <li>Other (Explain in Remarks)</li> </ul>
Remarks:	

www.wellandwizard.com

SOILS

Map Unit Name (Series and Phase): <u>P</u> Taxonomy (Subgroup):	lummer thermic Grossarenic		Drainage Class: <u>Very Poor</u> - Field Observations Confirm Mapped Type: <u>Yes</u>		
Profile Description: Depth Inches Horizon 0.0 - 7.0 1	Matrix Color (Munsell Moist) 5Y 6/1	Mottle Colors (Munsell Moist)	Mottie Abund./Con	Texture, Conci	
	pipedon	High	anic Streakin ed on Local H	tent in Surface Layer of San ing in Sandy Soils Hydric Soils List	dy Soils
	or Low-Chroma Co		ed on Nationa er (Explain in	al Hydric Soils List Remarks)	

# WETLAND DETERMINATION

Hyrodphytic Vegetation Present? Wetland Hydrology Present? Hydric Soils Present?	Yes Yes Yes	Is this Sampling Point Within a Wetland? Yes
Remarks: Historically, this area was probabl	y an herbaceous s	avanna,or was planted in pine. Due to the lack of fire and/or and
subsequent management, the shr	ub layer has becor	ne dominant, especially on the fringes. More trees are near the
center of the wetland, depicting m	ore of a Forested I	Bayhead ecotone.

www.wetlandwizard.com





## DATA FORM ROUTINE WETLAND DETERMINATION

(from 1987 COE Wetlands Delineation Manual)

Project/Site: WCFore Harreld Pit	Date: 5/2/2003	
Applicant/Owner: WCFore Trucking Inc.		
Investigator: patrick chubb	County: <u>Harrison</u> State: MS	
Do Normal Circumstances Exist on the Site? Is the site significantly disturbed (Atypical Situation)? Is the area a potential Problem Area? (If needed Explain on reverse.)	Yes No No	Community ID: scrub shrub Transect ID: 1 Plot ID: Upland

## VEGETATION

1

Dominant Plant Species	<u>Stratum</u> Tree	Indicator FAC	Dominant Plant Species	Stratum	Indicator
2. Quercus nigra*	Tree	FAC	9		
3. Prunus serolina*	Tree	FACU	10		
4. Quercus virginiana*	Tree	FACU+	12		
5. Ilex vomitoria*	Shrub	FAC	13		
6. Myrica cerifera*	Shrub	FAC+	14		<u> </u>
7. Vaccinium elliottii*	Shrub	FAC+	15	<del></del>	
8. Pteridium aquilinum*	Herb	FACU	16.		
Percent of Dominant Species or FAC (Excluding FAC-). Remarks:	that are OBL	., FACW	62.5%		

## HYDROLOGY

Recorded Data (Describe in Remarks)	
	Wetland Hydrology Indicators:
Stream Lake or Tide Guage	Primary Indicators:
Aerial Photographs	Inundated
Other	Saturated in Upper 12 Inches
No Recorded Data Available	Water Marks
Field Observations:	Drift Lines
rield Observations:	Sediment Deposits
Depth of Surface Water:0.0 (in.)	Drainage Patterns in Wetlands
	Secondary Indicators (2 or more required)
Depth to Free Water in Pit:0.0 (in.)	Oxidized Root Channels in Upper 12"
	Water-Stained Leaves
	Local Soil Survey Data
Depth to Saturated Soil: 0.0 (in.)	FAC-Neutral Test
	Other (Explain in Remarks)
Remarks: topography is therejust hard to determine becuase	of thick shrub layer. Better evidenced after the transects were
made with dozer.	and the layer. Beller evidenced after the transects were

www.wetlandwizard.com

SOILS

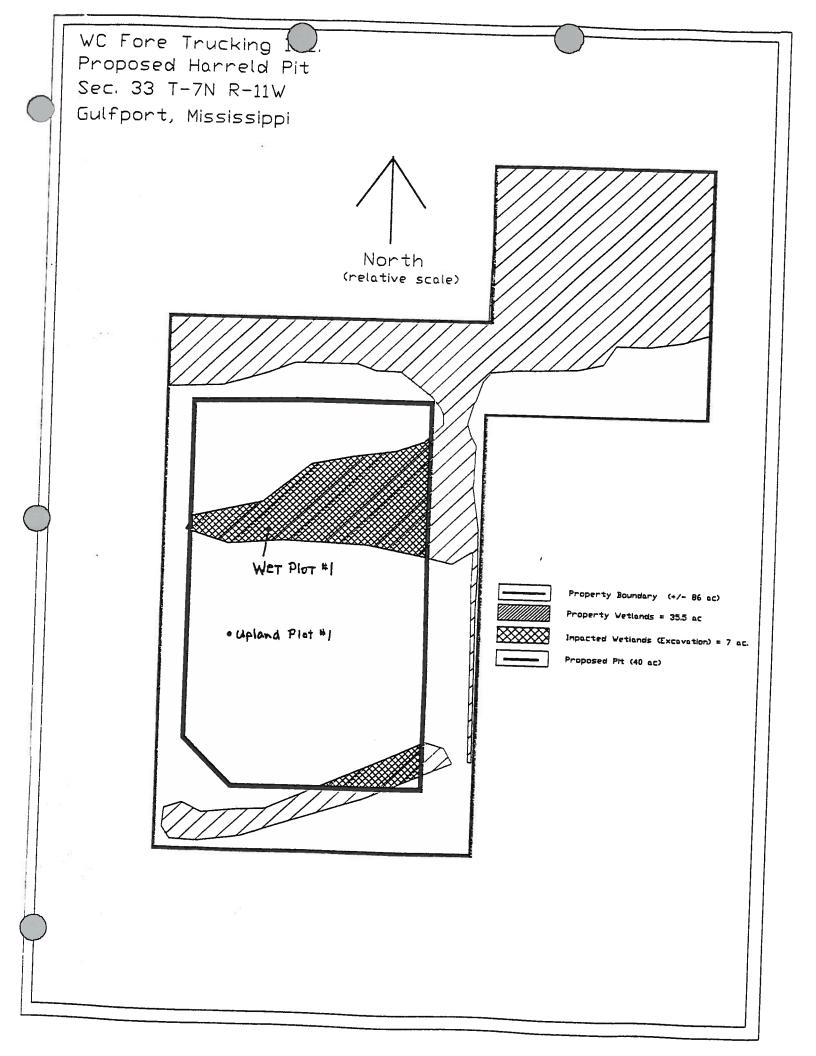
Taxonomy (Subgroup):	atonia and/or Harlestor thermic Typic Hapuda		Drainage Class: <u>Well</u> Field Observations Confirm Mapped Type: <u>Yes</u>	
Profile Description:           Depth           Inches         Horizon           0.0 - 5.0         1           5.0 - 9.0         2           9.0 - 16.0         3	Matrix Color (Munsell Moist) 10 YR 3/1 10 YR 5/4 10 YR 5/6	Mottle Colors (Munsell Moist)	Mottle Abund./Contra	Texture, Concretions
Hydric Soil Indicators:       Concretions         Histosol       High Organic Content in Surface Layer of Sandy Soils         Sulfidic Odor       Organic Streaking in Sandy Soils         Aquic Moisture Regime       Listed on Local Hydric Soils List         Reducing Conditions       Listed on National Hydric Soils List         Gleyed or Low-Chroma Colors       Other (Explain in Remarks)         Remarks:       Brighter soils than adjacent Plummer. WCFore had dug some mining test pits across the property as well and soils confirmed my field investigation.				

# WETLAND DETERMINATION

Hyrodphytic Vegetation Present? Wetland Hydrology Present? Hydric Soils Present?	Yes No No	Is this Sampling Point Within a Wetland? No		
Remarks: Area is topographically higher than adjacent wetlands. Vegetation is different with more yaupon, pine, and oaks. Area may have been in pine production many years ago and regeneration is what is evident today.				

23

www.wetlandwizard.com






Figure 2. Soil Survey of Project Area

Designates Proposed Pit

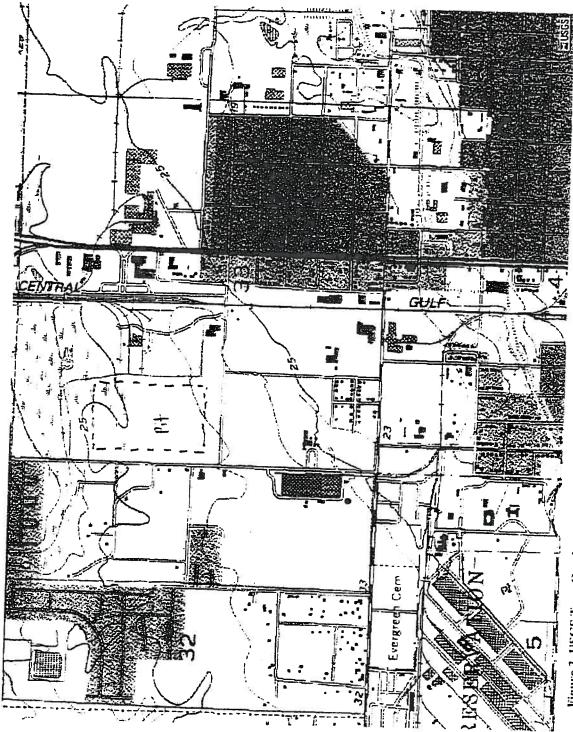



Figure 3. USGS Topo Quad

(



## A CULTURAL RESOURCES ASSESSMENT OF SECTION 33 IN GULFPORT NORTH QUADRANGLE, HARRISON COUNTY, MISSISSIPPI

Prepared for

W.C. Fore Trucking, Inc. 14292 Creosote Road Gulfport, Mississippi 39505 (228) 863-1314

and

Mississippi Department of Archives and History P.O. Box 571 Jackson, Mississippi 39205-0571

Prepared by

Robert E. Reams Principal Investigator

#### May 2003

The use of this report is restricted to those with the need-to-know in compliance with the National Historic Preservation Act of 1966, the National Environment Policy Act of 1969, and the "Procedures for the Protection of Historic and Cultural Properties" (36DFR800), established by the Advisory Council on Historic Preservation. In addition, attention was given to provisions of Executive Order 11593 and Public Law 93-291 as well as state laws.

## A CULTURAL RESOURCES ASSESSMENT OF SECTION 33 IN GULFPORT NORTH QUADRANGLE, HARRISON COUNTY, MISSISSIPPI

#### INTRODUCTION

On May 30, 2003, a cultural resource inventory was undertaken of an area totaling five acres in Harrison County. The survey area was located on land east of 28<sup>th</sup> Avenue in Gulfport, Mississippi (Figure 1). Currently, the area is heavily forested with pines and hardwoods. The area had not been used for nearly 50 years. To the north of the area is a swampy tributary of Turkey Creek. To the east is U.S. Highway 49; while mixtures of residential and commercial properties are scattered on all four sides of the property.

Robert E. Reams and Kelly McClave conducted the survey in order to identify and evaluate any archaeological sites that would be impacted by proposed burrow pit on the property. Two isolated finds were located during the survey.

#### METHODOLOGY

This assessment conforms to the guidelines established by the State Historic Preservation Officer, Mississippi Department of Archives and History, Jackson, Mississippi. The assessment included a state site file search, historic literature search, and an on-site survey with subsurface testing.

No previous archaeological surveys have been conducted within a mile radius of the project.

As a system of surveying areas, the principal investigator used a mixed subsurface testing and ground survey technique within the proposed area. From a topographic map of the area, transects were drawn encompassing different areas of the map. These transects were walked on the ground, while shovel tests were dug at randomly chosen locations within each transect. Each shovel test was approximately 1½-shovel blades wide (30x30 centimeters) and 30 centimeters deep. When ground visibility was good (60% or greater clear of surface clutter), a surface survey was employed until artifacts were located, then subsurface tests were performed. When a site was located (a shovel test with artifacts or artifacts found on the surface), shovel tests were dug at five-meter intervals in the major compass directions (N, E, S, W) or the directions of the landform. In any direction, the site boundary was reached after digging two consecutive empty shovel tests.

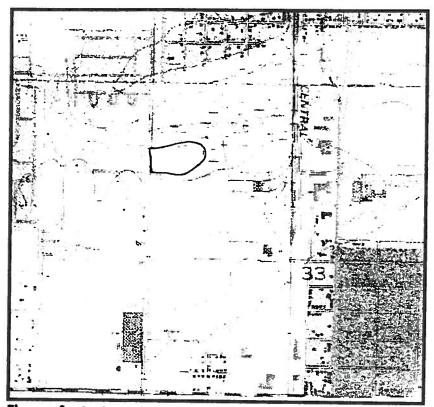


Figure 1. Project Map, Section 33, T7S, R11W, Gulfport North Topographic Quad

During the survey, the weather was warm and partially cloudy. The ground visibility was poor to fair in most of the area (5-45%), while the line-of-sight visibility was fair to good (40-80%). Two isolated finds were found.

#### BACKGROUND PREHISTORY AND HISTORY

The project area is located in Gulfport. Gulfport lies on the gulf coast in the area called the Coastal Meadows (Kelley 1973). The Coastal Meadows covers south Mississippi from the Louisiana line to the Alabama border and northward from the coast as much as 15 to 20 miles. This region is generally covered with mixed stands of longleaf and slash pines and hardwoods (Radford, Ahles and Bell 1968). There are more swamps and low-lying areas than in the more northern Piney Woods region. The soils are composed of recent deposits of fine sand and sandy loams (Kelley 1973).

Archaeological research in this portion of Mississippi has lagged behind other areas of the state such as the Mississippi River alluvial valley and the Tombigbee drainage (Blitz 1982, 1983; Jackson *et al.* 2002). Even though archaeological research has been lacking, the region is known for its cultural distinctiveness to the well-known cultures to the east (Mobile Bay and Florida) and the west (Lower Mississippi Valley). Most of the research in the area has taken place on site excavations and surveys conducted by the U.S. Forest Service and the University of Southern Mississippi. For this report, a composite prehistoric chronology for the coastal Louisiana area, the Mississippi Valley, and the Mobile Bay was employed (Table 1).

PaleoIndian Period (ca. 12,500-8,000 B.C.) This period represents the initial spread of humans into the area, so "in order to understand the spatial distribution and stylistic variation of stone tools, it is necessary to interpret the artifacts as an adaptive response to the natural environment" (Blitz 1982:17). Before 12,500 B.C., the Mississippi environment was probably colder and wetter than today (Pielou 1991). Much of the Deep South [Louisiana, Mississippi, Alabama, southern Georgia, South Carolina, and Florida] was a broadleaf forest dominated by beech and hickory (Goodyear 1991). To the north, there were forests dominated by a mixture of spruce and pine and further north periglacial tundra (Butzer 1971; Meltzer and Smith 1986). Between 12,000 and 8,000 B.C. there seems to have been a general warming trend of an average of five to eight degrees F. (Davis 1976), broadening the hardwood dominated forest to the north (Bense 1994). An oak-hickorypine forest developed south of the 33rd parallel by 6,500 B.C. (Goodyear 1991).

## Table 1. Composite Prehistoric Chronology for south Mississippi.

Sources: DeLeon, Mark

1983 Cuttural Resources Overview: National Forests in Mississippi. U.S. Department of Agriculture, U.S. Forest Service, Jackson, Mississippi.

Sims, Doug 1997 An

7 An Analysis of the Diamondhead (22Ha550) Ceramic Collection, Hancock County, Mississippi. Unpublished M.A. thesis, University of Southern Mississippi, Hattiesburg, Mississippi.

	PERIODS (LOWER MISSISSIPPI VALLEY)	PERIODS (MOBILE BAY)
1700		
1500		
1300	Mississippian	Mississippian
1100		
900	Coles Creek	
700		Late Woodland
500	Baytown	
300		
100	Marksville	Middle Woodland
B.CA.D.	-	
100		

300	Tchefuncte	Late Gulf
		Formational
500		
700		
900	Poverty Point	Middle Gulf
		Formational
1100		
1300		
1500		Early Gulf
		Formational
1700		
1900	Late Archaic	
2100		
2300		Late Archaic
2500		
3000		
4000	Middle Archaic	Middle Archaic
5000		
6000	Early Archaic	Early Archaic
7000		
8000		
9000	PaleoIndian	PaleoIndian

Meltzer and Smith (1986) believe that the major difference in PaleoIndian life ways between the southeastern and the northeastern United States was one of subsistence strategies or forest versus tundra adaptations.

Species-rich environments [e.g. forests] will rarely have one or two resources that are available and reliable and that occur in sufficient quantity to provide the requisite biomass and energy for human groups to make dietary specialization an efficient and viable option (Meltzer and Smith 1986:7).

The tools and locations of the sites seem to reflect these types of strategies. In the tundra environment, projectile points, scrapers, bifacial knives, and drills dominate the tool kits. All of the tools are highly modified with reuse common and indicate highly systematic and efficient lithic reduction. There tends to be more non-local lithic raw materials used than in forests environments. Moreover, there are more sites and fewer isolated fluted points. Sites are concentrated in river valleys or lake plains.

In the forested environments to the south, however, simple flake tools with little functional specificity are dominated (Meltzer and Smith 1986). The production of tools tends to be poorly executed. A great deal of unusable debitage was produced when cores were made, and these cores were blocky and irregular. Many of the points show wear patterns suggesting that these served multiple purposes such as hafted penetrating implements and as processing/butchering implements (Meeks 2000:11). There was a greater reliance on local raw materials. Relatively few sites have been found, but isolated fluted points seem to be relatively abundant.

Goodyear (1991) divided the PaleoIndian Period in the southeast into four sub-periods, each sub-period signifying change in tool morphology. There does not seem to be convincing proof for the first subperiod between 12,500 and 9,500 B.C. in the southeast. The second subperiod, the Clovis (9,500-8,900 B.C.) is noted for the presence of fluted projectile points. The frequency of Clovis and other fluted point diminished "from central latitude [33rd parallel] of Mississippi and Alabama southward onto the Gulf Coastal Plain" (Goodyear 1991:9). The fluted points are found in concentrations in the Interior Low Plateau of northern Alabama, Tennessee, and Kentucky close to high quality cryptocrystalline lithic materials. Muto and Gunn (1981) found that distance to a cryptocrystalline source seemed to be an important factor in early site location in northeast Mississippi, along with a preference for floodplains and well-drained sandy soils. McGahey (1987) found that in Mississippi the reliance on particular local raw materials changed through time. During the Clovis sub-period, more exotic or non-local lithics were used while later, more local lithics were used.

The third sub-period, the Middle PaleoIndian (8,900-8,500 B.C.), is noted for the occurrence of fluted and unfluted points in the mid-south region and unfluted points on the coastal plain (Goodyear 1991). Floodplains in the southeast appear to have been the preferred locations (Dincauze 1993; Smith 1986; Steponaitis 1986). The distance to cryptocrystalline lithic sources apparently also was still important.

By the fourth sub-period, the Dalton (8,500-8,000 B.C.), the hardwood forests continued to spread further north, and the pines spread north from the coastal areas. The Dalton projectile point seems to be a more general-purpose tool then previous point (Meltzer and Smith 1986; Smith 1986). The associated tool assemblages are also generalized items that are easily carried and readily maintained. The only apparent differences with earlier assemblages are the appearance of the Dalton adze and the Dalton projectile point. Although rive floodplains were still used, coastal zones and heavily wooded regions also were inhabited (Goodyear 1991).

## Archaic Period (c.a. 8,000-500 B.C.)

Generally, during the Archaic Period, conditions were warmer and drier than the PaleoIndian Period as the weather became similar to that of today (Bense 1994:22). After 2,000 B.C. the temperature cooled and the sea reached its present level (Davis 1976). By 2,000 B.C. the Coastal Plain was dominated completely by pine forests.

#### Early Archaic

The tool complexes of the Early Archaic appear to be continuations from the earlier Dalton (McGahey 1996). In the western and central Gulf Coastal Plain, the San Patrice projectile point is a late local Dalton manifestation, which is also found during the Early Archaic. During the entire period for the Southeast, there does not appear to be any measurable increase in assemblage frequencies of plant food processing tools, only increases in the number of tools (Meltzer and Smith 1986). It has been suggested that foraging adaptations changed from more logistical during the PaleoIndian to more residential mobility during this period (Cable 1996). This adaptive change was noted by examining differences in curated versus expedient lithic tools. Steponaitis (1986) suggests that there was a general population growth over many parts of the southeast. General site location preferences change as well.

In northeast Mississippi, there was a shift from a "strict concentration on major rivers to [use of] interriverine areas and uplands between drainages" "Muto and Gunn 1981:4). Brown (1973) also noted a concentration of sites upon the lower reaches of interior drainages, avoiding the broad floodplains. In southeastern Mississippi, the settlement system consisted of the movement of small bands within resource territories with large sites near key resources and smaller sites surrounding the larger ones (Blitz 1982). Muto and Gunn (1981) noted three types of sites: base camps, satellite camps, and specialized localities. The base camps were located near the mouths of drainages, while the smaller satellite camps were located farther upland. Middle Archaic

The Hypsithermal, a period of increased warmth and changes in the weather patterns, influenced the area during the Middle Archaic (Brookes and Reams 1996). Bifaces apparently were larger and cruder, while unifacial tools virtually disappeared (McGahey 1996). Although the three site types observed during the Early Archaic have a bearing on site location, two new resources were exploited extensively: freshwater shellfish and hickory nuts (Brookes and Reams 1996; Peacock 1988). Many of the base campsites are located where there was an abundant supply of shellfish (Ford and Willey 1941; Jennings 1952; Phillips 1970; Phillips, Ford, and Griffin 1951). In addition, earthen mounds associated with the major base camps appear in the Middle Archaic (Gibson 1994; Russo 1994). Late Archaic

The Late Archaic continued the same settlement and subsistence pattern as the previous period. Many of the tool assemblages are similar to those in the Middle Archaic. The practice of horticulture in the southeast can be traced to this time. These first cultigens were apparently cucurbits, squashes or gourds (Steponaitis 1986). There are also indications of increasing extra-regional exchange of exotic materials, peaking during the Gulf Formational (Blitz 1982).

### <u>Gulf Formational</u>

The Gulf Formational is considered the intermediate cultural development between the Archaic and the Woodland Period, but only applies to the gulf coast (Reams 1995). During this time, ceramics first appear on the gulf coast.

In the immediate area, three influential cultures have been identified: Wheeler, Poverty Point, and Bayou La Batre. The Wheeler Culture is most commonly found in northern Alabama, and its most recognizable feature is the presence of fiber-tempered pottery (Reams 1995).

The Poverty Point Culture (2,000-800 B.C.), also a period, greatly influenced the inhabitants of the area (Blitz and Mann 1993). The culture complex was named from the Poverty Point site in northeast Louisiana, but there are several large sites in Louisiana, Arkansas, and Mississippi such as the Claiborne site near the mouth of the Pearl River (Gibson 1994; Webb 1977). The Poverty Point "may be characterized as a culture involved in a highly organized and viable religious system, a developed social hierarchy, an elaboration of arts and crafts, and a far-flung interaction sphere" (Brain 1971:45). This interaction sphere was associated with a complex exchange system. For example, the Claiborne site is a semi-circular shell ring with a large number of Poverty Point objects, tubular pipes, clay figurines, a cache of steatite vessels, hematite and magnetite plummets, stone beads, '2-hole' gorgets, pendants, boatstones, quartz butterfly bannerstones, bar weights, and fibertempered Wheeler ceramics.

The Bayou La Batre Culture (700-100 B.C.) from Mobile Bay and the Lower Tombigbee River Valley is characterized by coiled, sand and grittempered ceramics (Blitz 1982; Walthall 1980). According to Walthall 1980:95), Bayou La Batre ceramics are either "flaring-side cup or beaker" or "globular pot" in shape, both of which "have either annular bases or four small wedge or mammiform-shaped feet". There seems to have been an extensive use of freshwater oyster and mussel beds at these sites. *Tchefuncte Period* (700-100 B.C.)

In Louisiana, parts of Alabama, and south Mississippi, the Tchefuncte Period replaces the Poverty Point (Jenkins *et al.* 1993). The Tchefuncte material culture has been defined as a lackluster development with declining social complexity and interaction (Sims 1997:12). The sites located on the coast exhibit marine adaptations with the exploitation of brackish water for clams and fish (Shenkel 1984). Sites located inland reflect the exploitation of the available flora and fauna with heavy concentration on nuts. Brown (1973) noted that in the Natchez Bluff area, people preferred the upland regions to the floodplains and overlooking ridges. These upland sites exhibit very light artifact densities and a lack of organic staining and represented a generalized foraging economy (Asch et al. 1979).

The ceramics are considered 'crude' with a somewhat limited range of shapes. The pots can be "globular...with shoulders, constricted necks, and flaring rims, or with straight expanding walls and rims" (Neuman 1984:126). A typical vessel would be "a rather tubby jar, with or without a constricted neck, with a slight swelling in the middle and lower walls converging to a small rectangular base" (Phillips 1970).

Marksville Period (200 B.C.-A.D. 400)

Marksville is either a southern expression of the larger northern Hopewellian complex (Neuman 1984:167) or the "inhabitants of the Lower Valley appear to have had brief contact with northern Hopewell, adjusted to new ideas, and resumed indigenous cultural traditions" (Toth 1988:211). Whichever the case may be, there was an extensive trading network encompassing most of the Lower Mississippi Valley, as well as southeast Mississippi. The networks reflected social relations between sites, but the nature (kinds of relations) and strength of such social connections varied (Braun 1985).

Conical earthen burial mounds were constructed at this time. Subsistence strategies did not seem to change much from earlier periods except for the increased use of cultivated foods (Braun 1985, 1988). The use of maize increased, although the people did not rely substantially on it (Nassaney and Cobb 1991). There was an apparent increase in the use of native cultigens such as the starchy seeds of chenopodium in Tennessee and Kentucky (Gremillion 1993). The settlement strategy tended to utilize all available resources (Johnson 1988:57).

Although embracing many sophisticated aspects of Hopewell style decoration, the early Marksville ceramics of the Lower Valley do not represent a significant advance in ceramic technology when compared to late Tchefuncte manufacture (Toth 1988:42).

According to Brown (1978), the ceramics are grog-tempered wares. The outer surface decorations are made with 'broad U-shaped incisions' as well as different types of stamping. Typical Marksville vessel shapes have been identified as large, small, and shallow bowls, jars, beakers, globular, and 'tubby' pots (Phillips 1970). The bases of the vessels are flat, round, or square with isolated cases of basal supports. The Santa Rosa Culture (100 B.C.-A.D. 400) covered the same territory as the Bayou La Batre. There seems to be close parallels between the Santa Rosa ceramics and Marksville ceramics from the Lower Mississippi Valley (Milanich 1994). These vessels were sand and clay tempered with zoned decorations containing stamping or punctations with broad incisions (Fuller 1979).

## Baytown Period (A.D. 450-800)

The Baytown developed in the Lower Mississippi Valley and consists of two cultures: Baytown and Troyville (Sims 1997). Baytown covers the northern valley, while the Troyville covers the southern valley. Fewer exotic materials are found on Baytown and Troyville sites then on early Marksville sites. Conical earthen burial mounds continue to be constructed. The bow and arrow were first introduced at this time (Blitz 1983). There seemed to have been a significant population increase as well as an increase in site size (Brown 1973; Nassaney and Cobb 1991), and all ecological zones were utilized (Braun 1988; Brown 1973). On the average, there seemed to be a general reduction in the floor area of households, which Braun (1988) feels it indicates stronger intra-village, rather than inter-village economic ties.

The basic Baytown vessel consists of jars, beakers, bowls, and plates with thickened rounded rims and round, flat, or squared (Phillips 1970). The ceramics are clay-tempered with cord marking, incisions, stamping, or red painting as outer surface decorations.

During this time, the Weeden Island Culture (A.D. 400-1,000) influences the area from northwestern Florida. For the most part, Weeden Island existed from Mobile Bay to central Florida along the gulf coast (Jenkins 1978). "Occasional Weeden Island potsherds are recognized in ceramic collections from south and east Florida, the Atlantic Coast of Georgia, and the Lower Mississippi Valley" (Milanich *et al.* 1984:10).

Willey (1945) first noted similarities between Weeden Island and Lower Mississippi Valley ceramic assemblages, i.e. Troyville and Coles Creek. He believed that there was a parallel development, which indicated the exchanging of stylistic elements (Milanich 1994).

Coles Creek Period (A.D. 800-1,000)

This culture developed in the Lower Mississippi Valley and spread eastward (Blitz 1983). Generally, there was a shift of large sites away from interior regions to areas closer to the floodplains of major drainages, which reflected an increase in residential sedentism (Brown 1973). Some of these large floodplain sites developed with temple mounds and plaza arrangements. The population increased with an intensification of horticulture (Blitz 1983; Braun 1988). The ceramics are fine grog-tempered with the predominance of encircling incised lines under the lip (Sims 1997). Phillips (1970) identifies several shapes including bowls, jars, beakers, bottles, and globular pots. The bases tend to be round, flat, or square, while the rims are broad, flat, thickened, thinned, polished, and lugged (Phillips 1970).

Mississippian Period (A.D. 1,000-1,700)

The emergence of the Mississippian from earlier periods included a shift to intensive agriculture and changes in storage facilities, ceramics, and residential architecture. Along with these changes, there was a development of a hierarchical social organization with a high degree of centralization of power (Smith 1986; Steponaitis 1986). One of the dominating features of sites during this period is the large mound complex situated along large floodplains. Population densities and dependence on maize increased, helping to support stratified societies (Blitz 1983; Blitz and Mann 1993). There was widespread production and exchange of exotic resources such as marine shell beads, salt, and copper (Blitz and Mann 1993).

Mississippian sites were generally located where both intensive maize agriculture and/or the hunting of few selected animal species could occur. Not only were the best, most productive agricultural land sought, but also areas with marked physiographic and ecological complexity (Peebles and Kus 1977:441). The reasons for the collapse of the Mississippian life way by A.D. 1500 (except the Natchez which were dispersed by the French in the early 1700s) still remain unknown to archaeologists. However, several factors have been the focus of much research. These factors include over-reliance on maize agriculture, slight changes in certain critical environmental variables, and increase of political conflicts (Steinen 1992; Steponaitis 1986:170).

### Historic Period

The area was lightly occupied during most of the historic period. The timber industry was a major aspect of south Mississippi life since the Civil War. During most of the 1800s, most of the timber in the area was brought to the coast along the major drainages, i.e. Pascagoula River and Leaf River (Hickman 1958). Large mills operated on the coast such as the Griffin and Dantzler mills in Moss Point (Reams and Cramer 1998). This changed with the completion of railroads connecting New Orleans to Jackson and the Gulf Coast in the early 1880s (Revels 1973:603). "Settlers went to work as section hands, helping first to build and then to maintain the new railways" (Napier 1986:20).

Another industry, very much related to the timber industry, was the naval store industry, which was named by its principal use in caulking wooden ships (Reams and Cramer 1998). This industry had its beginnings in the 1700s in New England. Pitch and tar, an end product of the cooked pine sap, were gathered from the abundant stands of longleaf pine. The pine sap was collected in various types of clay and metal vessels: the Herty cup, ca. 1904-1920s; arc-shaped clay cups such as the Pringle cup from the Gulf Coast, ca. 1910-1920s; arc-shaped and box-shaped tin cups such as the Pringle and McKoy cups, ca. 1920-1930s; and arc-shaped aluminum cups, ca. 1930-1950s (Butler 1998; Drew 1992; Forney 1985). With the advent of metal ships, the turpentine industry shifted towards other uses instead of caulking. By the mid to late 1800s, the Carolinas became the center of the naval store industry spread to other states in the South including Mississippi.

#### **REPORT OF FINDINGS**

When the project survey was planned out, the possibility of finding a large number of eligible archaeological sites was low because of the area's proximity to the swampy water. The project area was surveyed on May 30, 2003. Principal Investigator Robert E. Reams conducted the assessment with the help of Kelly McClave. The survey results were disappointing. Only two isolated finds were found (Figure 2). The ground over the survey area was flat, with low wet bogs along the northern edge. Most of the project area was covered with pines and hardwoods. The soils consisted of fine sandy loams and sand.

#### Newly discovered sites

Isolated find #1 is a single shard of amethyst bottle glass (ca. 1885-1920) on the surface of the ground. The soil was a gray-brown sandy loam for the first 10 centimeters. Below this sandy loam was yellow-brown sand. This isolated find is not considered eligible for the National Register of Historic Places.

<u>Isolated find #2</u> is a single sherd of stoneware on the surface of a heavily disturbed area. Subsurface testing did not reveal any more artifacts. The find is not considered eligible for the National Register of Historic Places. No protective measures should be implemented.

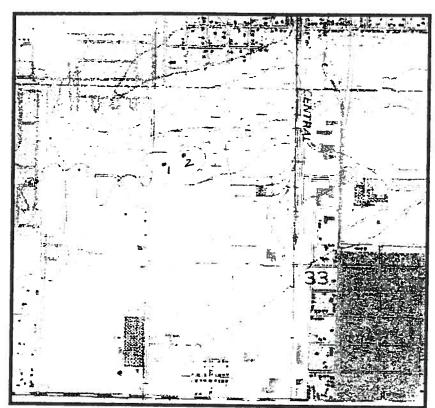


Figure 2. The Isolated Finds in the Project Area

## SUMMARY AND RECOMMENDATIONS

This report describes a cultural resource assessment of the east of 28<sup>th</sup> Avenue in Gulfport, Mississippi. The assessment included a review of the archaeological literature, historic literature, and records review, and an on site survey with subsurface testing.

Two isolated finds were found, but neither were eligible or potentially eligible for the National Register of Historic Places. No further archaeological testing is necessary.

CERTIFICATION: I certify that I have reported the Cultural Resource Inventory described herein, and that this report is complete and accurate to the best of my knowledge.

Robert E. Reams

Robert E. Reams Archaeologist

#### REFERENCES CITED

Asch, David L., Kenneth B. Farnsworth, and Nancy B. Asch

1979 Woodland Subsistence and Settlement in West Central Illinois. In Hopewell Archaeology: The Chillicothe Conference, edited by D. Brose and N. Greber, pp. 80-85. Kent State University Press, Kent State University, Ohio.

#### Bense, Judith

1994 Archaeology of the Southeastern United States: PaleoIndian to World War I. Academic Press, New York.

#### Blitz, John H.

- 1982 A Brief Outline and Bibliography of Southeastern Mississippi Prehistory, Part I. *Mississippi Archaeology* 17(2): 16-26.
- 1983 A Brief Outline and Bibliography of Southeastern Mississippi Prehistory, Part II. *Mississippi Archaeology* 18(1): 26-37.

#### Blitz, John H. and C. Baxter Mann

- 1993 Archaeological Investigations in Coastal Jackson County, Mississippi. Mississippi Gulf Coast Archaeological Project Interim Report No.1, Bay St. Louis, Mississippi.
- 2000 Fisherfolk, Farmers, and Frenchmen. Archaeological Report No. 30. Mississippi Department of Archives and History, Jackson, Mississippi.

#### Brain, Jeffrey P.

1971 The Lower Mississippi Valley in North American Prehistory. Unpublished manuscript submitted to the National Park Service, Atlanta, Georgia by the Peabody Museum, Harvard University, Cambridge, Massachusetts.

Braun, David P.

1985 Ceramic Decorative Diversity and Illinois Woodland Regional Integration. In *Decoding Prehistoric Ceramics*, edited by B. Nelson, pp. 128-153. Southern Illinois University Press, Carbondale and Edwardsville, Illinois. DeLeon, Mark

1983 Cultural Resources Overview: National Forests in Mississippi. U.S. Department of Agriculture, U.S. Forest Service, Jackson, Mississippi.

Dincauze, Dena F.

1993 Fluted Points in the Eastern Forests. In From Kostenski to Clovis: Upper Paleolithic-Paleo-Indian Adaptations, edited by O. Soffer and N. Praslov, pp. 279-292. Plenum Press, New York.

#### Drew, John

- 1990 Let's Face It: Growth of the Turpentine Industry. Naval Stores Review 100(2): 5.
- 1992 Let's Face It: Collection of Gum Dip. Naval Stores Review 102(4): 3.

Dyer, Davis and David B. Sicilia

1990 Labors of a Modern Hercules: The Evolution of a Chemical Company. Harvard Business School Press, Boston.

Ford, James A. and Gordon R. Willey

1941 An Interpretation of the Prehistory of the Eastern United States. American Anthropologist 43(3): 325-363.

Forney, Sandra Jo

1985 The Importance of Sites Related to the Naval Stores Industry in Florida. The Florida Anthropologist 38(4): 275-281.

Fuller, Richard S.

1979 Rough Draft-Sorting Manual for Decorated Pottery of Southwest Alabama. Manuscript on file at the University of South Alabama, Mobile.

#### Gibson, Jon L.

1994 Before Their Time? Early Mounds in the Lower Mississippi Valley. Southeastern Archaeology 13(2): 162-181. Goodyear, Albert C.

1991 The Early Holocene Occupation of the Southeastern United States: A Geoarchaeological Summary. In Ice Age Peoples of North America, edited by R. Bonnichsen, G. Frison, and K. Turnmire. Center for the study of the First Americans, Orono, Maine.

Gremillion, Kristen J.

1993 Paleoenthobotany. In The Development of Southeastern Archaeology, edited by J. Johnson, pp. 132-159. The University of Alabama Press, Tuscaloosa and London.

Hickman, Nollie W,

- 1958 The Lumber Industry in South Mississippi, 1890-1915. Journal of Mississippi History 20(4): 211-223.
- Jackson, H. Edwin, Melissa Higgins, and Robert Reams
  - 2002 Woodland Cultural and Chronological Trends on the Southern Gulf Coastal Plain: Recent Research in the Pine Hills of Southeastern Mississippi. In *The Woodland Southeast*, edited by D. Anderson and R. Mainfort, Jr., pp. 229-249. University of Alabama Press, Tuscaloosa, Alabama.

Jenkins, Ned J.

1978 Prehistoric Chronology of the Lower Chattahoochee Valley. Journal of Alabama Archaeology 24(2): 73-91.

Jenkins, Ned J., David H. Dye, and John A. Walthall

1993 Early Ceramic Development in the Gulf Coastal Plain. In Archaeology of Eastern North America: Papers in Honor of Stephen Williams, edited by J. Stoltman, pp. 546-562. Archaeological Report No. 25, Mississippi Department of Archives and History, Jackson, Mississippi.

Jennings, Jesse D.

1952 Prehistory of the Lower Mississippi Valley. In Archeology of Eastern United States, edited by J. Griffin, pp. 256-271. The University of Chicago Press, Chicago and London. Johnson, Jay K.

1988 Woodland Settlement in Northeast Mississippi: The Miller Tradition. In Middle Woodland Settlement and Ceremonialism in the Mid-South and Lower Mississippi Valley, edited by R. Mainfort, Jr., pp. 49-59. Proceedings of the 1984 Mid-South Archaeological Conference, Archaeological Report No. 22, Mississippi Department of Archives and History, Jackson, Mississippi.

#### Kelley, Artheli

1973 The Geography. In A History of Mississippi, Vol. 1, edited by R. McLemore, pp. 3-23. University & College Press of Mississippi, Hattiesburg, Mississippi.

#### McGahey, Samuel

- 1987 Paleo-Indian Lithic Material: Implications of Distributions in Mississippi. Mississippi Archaeology 22(2): 1-13.
- 1996 PaleoIndian and Early Archaic Data in Mississippi. In The PaleoIndian and Early Archaic Southeast, edited by D. Anderson and K. Sassaman, pp. 354-384. The University of Alabama Press, Tuscaloosa and London.

#### Meeks, Scott C.

2000 The Use and Function of Late Middle Archaic Projectile Points in the Midsouth. Report of Investigation 77, University of Alabama Museums, Moundville, Alabama.

Meltzer, David J. and Bruce D. Smith

1986 PaleoIndian and Early Archaic Subsistence Strategies in Eastern North America. In Foraging, Collecting, and Harvesting: Archaic Period Subsistence and Settlement in the Eastern Woodlands, edited by S. Neusius, pp. 3-31. Center for Archaeological Investigations Occasional Papers No. 6, Southern Illinois University, Carbondale, Illinois.

## Milanich, Jerald T.

1994 Archaeology of Precolumbian Florida. University Press of Florida, Gainesville.

Milanich, Jerald T., Ann S. Cordell, Vernon J Knight Jr., Timothy A. Kohler, and Brenda J Sigler-Lavelle.

1984 McKeithen Weeden Island, The Culture of Northern Florida, A.D. 200-900. Academic Press, New York.

Muto, Guy R. and Joel Gunn

1981 A Study of Late Quaternary Environments and Early Man along the Tombigbee River, Alabama and Mississippi. A report submitted to the Department of Interior, U.S. Park Service, Archaeological Services Branch, Atlanta. Benham Blair and Affiliates, Inc., Oklahoma City, Oklahoma.

Napier, John H. III

1986 Piney Woods Past: A Pastoral Elegy. In Mississippi's Piney Woods: A Human Perspective, edited by N. Polk, pp. 12-24. University Press of Mississippi, Jackson, Mississippi.

Nassaney, Michael S. and Charles R. Cobb

1991 Patterns and Processes of Late Woodland Development in the Greater Southern United States. In Stability, Transformation, and Variation: The Late Woodland Southeast, edited by M. Nassaney and C. Cobb, pp. 285-322. Plenum Press, New York and London.

Neuman, Robert W.

1984 An Introduction to Louisiana Archaeology. Louisiana State University Press, Baton Rouge.

#### Peacock, Evan

1988 Benton Settlement Patterns in North-Central Mississippi. Mississippi Archaeology 23(1): 12-33.

# Peebles, Christopher S. and Susan M. Kus

1977 Some Archaeological Correlates of Ranked Societies. American Antiquity 42(3): 421-448.

#### Phillips, Philip

1970 Archaeological Survey in the Lower Yazoo River Basin, 1949-1955. Papers of the Peabody Museum of Archaeology and Ethnology, Harvard University, Vol. 60, Cambridge, Massachusetts. Phillips, Philip, James A. Ford, and James B. Griffin

1951 Archaeological Survey in the Lower Mississippi Alluvial Valley, 1940-1947. Papers of the Peabody Museum of Archaeology and Ethnology, Harvard University, Vol. 25, Cambridge, Massachusetts.

#### Pielou, E. C.

1991 After the Ice Age: The Return of Life to Glaciated North America. The University of Chicago Press, Chicago and London.

Radford, Albert E., H.E. Ahles, and C.B. Bell

1968 Manual of the Vascular Flora of the Carolinas. The University of North Carolina Press, Chapel Hill, North Carolina.

Reams, Robert E.

1995 A Red Flag Predictive Model for the Black Creek and Biloxi Ranger Districts, De Soto National Forest. Unpublished M.A. thesis, Wake Forest University, Winston-Salem, North Carolina.

## Reams, Robert E. and Jerame Cramer

1998 A Passport-in-Time Excavation of a Turn of the Century Logging and Turpentine Camp. Paper presented at Annual Meeting of Society of Historic Archaeology, Atlanta.

Revels, James G.

1973 Redeemers, Rednecks, and Racial Integrity. In A History of Mississippi, Vol. 1, edited by R. McLemore, pp. 590-621. University & College Press of Mississippi, Hattiesburg, Mississippi.

## Russo, Michael

1994 A Brief Introduction to the Study of Archaic Mounds in the Southeast. Southeastern Archaeology 13(2): 89-93.

#### Sims, Doug

1997 An Analysis of the Diamondhead (22Ha550) Ceramic Collection, Hancock County, Mississippi. Unpublished M.A. thesis, University of Southern Mississippi, Hattiesburg, Mississippi. Shenkel, J. Richard

1984 Early Woodland in Coastal Louisiana. In Perspectives on Gulf Coast Prehistory, edited by D. Davis, pp. 41-71. University of Florida, Gainesville, Florida.

Smith, Bruce D.

1986 The Archaeology of the Southeastern United States: From Dalton to de Soto, 10,500-500 B.P. Advances in World Archaeology, Vol. 5. Academic Press, New York.

Steinen, Karl T.

1992 Ambushes, Raids, and Palisades: Mississippian Warfare in the Interior Southeast. Southeastern Archaeology 11(2): 132-139.

Steponaitis, Vincas P.

1986 Prehistoric Archaeology in the Southeastern United States, 1970-1985. Annual Review in Anthropology 15: 363-404.

Toth, Edwin Alan

1988 Early Marksville Phases in the Lower Mississippi Valley: A Study of Culture Contact Dynamics. Archaeological Report No. 21, Mississippi Department of Archives and History, Jackson, Mississippi.

Walthall, John A.

1980 Prehistoric Indians of the Southeast: Archaeology of Alabama and the Middle South. University of Alabama Press, University, Alabama.

Webb, Clarence H.

1977 The Poverty Point Culture. In Geoscience and Man, Vol. 17. School of Geoscience, Louisiana State University, Baton Rouge, Louisiana.

Willey, Gordon R.

1945 The Weeden Island Culture: A Preliminary Definition. American Antiquity 10: 225-254.



#### STATE OF MISSISSIPPI

COMMITTEE ASSIGNMENTS: Public Health and Welfare, Vice Chairman Judiciary B Local and Private Legislation Penitentiary Ways and Means

June 18, 2003

Charles Chisolm, Director Department of Environmental Quality Post Office Box 10305 Jackson, Mississippi 39289

Dear Sir:

I am requesting a hearing on the W.C. Fore Gulfport State Park Expansion Project which consist of moving fifty-five (55) acres of land twenty-five (25)feet deep.

Our concerns are many.

Respectfully,

Frances Fredericks State Representative

FF/lf



ALL THE

in Session (601) 359-2429 firedericks@mail.house.state.ms.us

FRANCES FREDERICKS

Gulfport, Mississippi 39505

Res (228) 864-9319

District 119

Harrison County

P. O. Box 10186







#### STATE OF MISSISSIPPI David Ronald Musgrove, Governor Mississippi Department of Environmental Quality Charles H. Chisolm, Executive Director

June 24, 2003

Representative Frances Fredericks P.O. Box 10186 Gulfport, MS 39505

Dear Representative Fredericks:

This agency is in receipt of your June 18, 2003 letter to Charles Chisolm requesting an evidentiary hearing regarding the surface mining permit issued to W. C. Fore to mine an area within your district and within the City of Gulfport. As we discussed on the telephone last week, this project requires additional permits from this agency's Office of Pollution Control (stormwater and, possibly, water discharge permits). MDEQ also is in contact with the U. S. Army Corps of Engineers concerning wetlands issues on the site.

Because this project ultimately will require multiple permits from the Mississippi Environmental Quality Permit Board, and because mining at the project cannot begin until all permits are issued, we will hold your request for an evidentiary hearing during the Permit Board's consideration of these additional permits. We will keep you informed of any public comment period or public hearings scheduled on those permits. If the applicant obtains the other permits it needs for this project, we will then consolidate any additional requests for evidentiary hearing with your request. In this way, the Permit Board can hold one evidentiary hearing regarding the project instead of several.

Please feel free to contact me if you need further information on this matter. With best regards, I remain

Sincerely,

Chuck D. Barlow General Counsel

CDB/sas

cc: Charles H. Chisolm Phil Bass Jerry Cain Mike Bograd

## OUSE OF REPRESENTATIVES

FRANCES FREDERICKS District 119 Harrison County P. O. Box 10186 Gulfport, Mississippi 39505

Res (228) 864-9319 In Session (601) 359-2429 ffredericks@mail.house.state.ms.us



STATE OF MISSISSIPPI

COMMITTEE ASSIGNMENTS: Public Health and Welfare, Vice Chatiman Judiciary B Local and Private Legislation Penitentiary Ways and Means

July 15, 2003

Ath Die woeper

JUL

Charles Chisolm, Director Department of Environmental Quality Post Office Box 10305 Jackson, Mississippi 39289

Dear Sir:

I am writing you this letter to inform you that from July 20-26, 2003, I will be out of down at a conference. I am requesting that if you have scheduled a hearing on the W.C. Fore Gulfport State Park Expansion Project, please notify Ms. Deborah McGhee of the of Meeting. Ms. McGhee's address is 2807 Palmer Drive, Gulfport, Mississippi 39507, and her telephone number is 228-896-4582

Respectfully,

Frances Fredericks State Representative

FF/lf





# \*\* Transmit Conf.Report \*\*

Jul 31 '03 12:21

DEQ OPC ENVIR P	MTS DIV> 2288640013	
No.	002	
Mode	NORMAL	
Pages	7 Page(s)	
Result	ОК	



#### FACSIMILE TRANSMITTAL SHEET

то: WC For	re	FROM: Michelle Vinson		
COMPANY: WC Fore Trucking, Inc.		DATE: 07/30/03		
FAX NUMBER: 228-864-0013		TOTAL NO. OF PAGES INCLUDING COVER: 7		
PHONE NUMBER: 601-961-5040		SENDER'S REFERENCE NUMBER:		
re: LOD		YOUR REFERENCE NUMBER:		
🗹 URGENT	G FOR REVIEW	D PLEASE COMMENT	D PLEASE REPLY	PLEASE RECYCLE

NOTES/COMMENTS:

.

.





July 21, 2003

Billy Warden:

I received this packet of information this morning from the City of Gulfport; this copy is for your files. It documents their efforts to obtain the information they need from W. C. Fore for his Special Exception approval for the proposed surface mine in the city. Included is a map of the proposed route of the port connector road that would pass through part of the site. I first heard about this road in a telephone conversation with Kelvin Jackson of Gulfport last week.

I looked at the site from 34<sup>th</sup> Avenue and from 33<sup>rd</sup> Street on Saturday, July 19. The site is wooded, but not thickly, with pine trees up to about 30-40 feet and thick undergrowth. Two access "roads" have been cleared into the site from 33<sup>rd</sup> Street on the south. I did not go into the site to determine their extent. The area is sparsely developed with industrial buildings and some houses. The building close to the proposed sedimentation ponds at the southeast corner of the site is a trucking company and warehouse.

There is a roadbed cleared through the undeveloped land south of the site that runs three or four blocks north-south. It might be part of Mr. Fore's plan to use this route to the south with the trucks, with a zig-zag to 30<sup>th</sup> Avenue, which is a designated truck route that runs directly to the west pier of the Port of Gulfport.

Michael B. E. Bograd MDEQ Office of Geology



"Where your ship comes in"

KEN COMBS Mayor

Jimmie Jenkins Councilman, Ward One

Richard Rose Councilman, Ward Two

Ella Holmes-Hines Councilwoman, Ward Three

Kim B. Savant Councilman, Ward Four

Ricky Dombrowski Councilman, Ward Five

Charles E. "Chuck" Teston Councilman, Ward Six

Billy Hewes Councilman, Ward Seven

#### DEPARTMENT OF URBAN DEVELOPMENT

SANDY BAYLOR Director

Community/Economic Development Division 228-864-5657 Fax: 228-214-4487

Planning Division 228/868-5710 Fax: 228-868-5708

Building Code Services 228-868-5715 Fax: 228-868-5716

I410 24th Ave. Gulfport, MS 39501

P.O. Box 59 Gulfport, MS 39502



July 11, 2003

Mike Bograd Mississippi Office of Geology Post Office Box 20307 Jackson, MS 39289

Dear Mr. Bograd,

On July 7, 2003, Mr. Mickey Bellande turned in an application for Special Exception approval for his proposed development of a strip mine in side of the City of Gulfport. This was a major step in getting local approval for his proposed development. When I spoke to you last, we both were concerned that all the appropriate local, state, and federal required permits were not obtained as stipulated by Gulfport's City Council and the DEQ permit issued by your office.

Mr. Ray Eaton, the Planning Administrator for the City of Gulfport, and I reviewed the submitted application for Special Exception approval. We had several concerns, which prompted our call to your office for assistance in resolving the matter. I was present during your telephone conversation with Mr. Eaton when you mentioned your efforts to co-ordinate the many different requirements from the myriad of response agencies. Enclosed are two letters addressed to Mr. Mickey Bellande requesting an application for Special Exception approval and detailing the requirements for application for Special Exception approval. A copy of a MDOT map detailing the preferred alternate route for the connector road to the port is enclosed also. Mr. Eaton and I hope these letters will help in your efforts.

Please contact me at 228-868-5710 if you have any questions or if you come across something you think may help us. Thank you for all your help.

Respectfully, Department of Urban Planning, Planning Division

Kelvin L. Jackson Planner I Encl. CC Sandy Baylor Ray Eaton Ronald Jones



"Where your ship comes in"

KEN COMBS Mayor

Jimmie Jenkins Councilman, Ward One

Richard Rose Councilman, Ward Two

Ella Holmes-Hines Councilwoman, Ward Three

Kim B. Savant Councilman, Ward Four

Ricky Dombrowski Councilman, Ward Five

Charles E. "Chuck" Teston Councilman, Ward Six

Billy Hewes Councilman, Ward Seven

#### DEPARTMENT OF URBAN DEVELOPMENT

SANDY BAYLOR Director

Community/Economic Development Division 228-864-5657 Fax: 228-214-4487

Planning Division 228/868-5710 Fax: 228-868-5708

Building Code Services 228-868-5715 Fax: 228-868-5716

1410 24th Ave. Gulfport, MS 39501

P.O. Box 59 Gulfport, MS 39502



July 2, 2003

Mickey Bellande 192 B Seal Ave Biloxi, MS 39530

Dear Mr. Bellande,

On May 16, 2003, we met to discuss your Map Amendment application. When that meeting ended, I mentioned your sand mining operation on 34<sup>th</sup> Ave, pointing out to you that the City Council approval of the project was contingent on you securing the required permits. This applies to appropriate local, state, and federal permits. A Special Exception approval is the first step in the approval process for any mining activity.

You were given an application for Special Exception approval with a deadline of June 3, 2003, for the July group of hearings. We discussed your plans to start expeditiously. I am concerned that we did not receive your application. That fact seriously delays your plans. We need this time to review the application and meet the publication deadlines prescribed by the zoning ordinance. The next deadline for the Special Exception approval is rapidly approaching. That date is July 8, 2003.

Since we last met, we have had two other discussions about the application for Special Exception approval; the last one was June 23, 2003. You stated your employer's position. Please keep in mind that the City Council's approval of the project was contingent on you securing the required permits. The required local permits included Special Exception approval and a tree permit. I have enclosed a copy of the chart of permitted uses as well as relevant sections of the Tree Protection section of the City of Gulfport's Code of ordinance.

On June 30, 2003 I talk to Mike Bograd at Mississippi Department of Environmental Quality. Mr. Bograd informed me that you were awarded a DEQ permit for surface mining. He pointed out that your DEQ Permit is contingent on you securing the required permits. I also contacted the Department of Marine resources on that same day and was informed that you only filed a letter of intent. Although the property is located in an Uplands area, three of the five soil types (Ponzer, Plummer, and Atmore) on the site are hydric soils indicative of wetlands. These soil types force the application of a DMR permit and may force the Army Corps to revisit your approval as well.

If you need any further assistance please contact me at 228-868-5710. Your submittal will assist us in trying to accommodate your case and time table as soon as legally possible.

Respectfully,

Department of Urbar Planning, Planning Division

hm

Kelvin L. Jačkson Planner I Encl. CC Sandy Baylor Ray Eaton Ronald Jones W.C. Fore



"Where your ship comes in"

KEN COMBS Mayor

Jimmie Jenkins Councilman, Ward One

Richard Rose Councilman, Ward Two

Ella Holmes-Hines Councilwoman, Ward Three

Kini B. Savant Councilman, Ward Four

Ricky Dombrowski Councilman, Ward Five

Charles E. "Chuck" Teston Councilman, Ward Six

Billy Hewes Councilman, Ward Seven

#### DEPARTMENT OF URBAN DEVELOPMENT

SANDY BAYLOR Director

Community/Economic Development Division 228-864-5657 Fax: 228-214-4487

Planning Division 228/868-5710 Fax: 228-868-5708

Building Code Services 228-868-5715 Fax: 228-868-5716

1410 24th Ave. Gulfport, MS 39501

P.O. Box 59 Gulfport, MS 39502

# CITY of GULFPORT

July 9, 2003

Mickey Bellande 192 B Seal Ave Biloxi, MS 39530

Dear Mr. Bellande,

Thank you for your quick response to my July 2, 2003 letter. When you called on July 7, 2003 you acknowledged that you did not have every thing but wanted turn in as much as possible. Your expression of a willingness to work and obtain all appropriate local, state, and federal required permits was greatly received. I sent via facsimile the section detailing what the ordinance requires for Special Exception approval.

On July 7, 2003, we met to discuss your Special Exception application as you submitted. You gave this office proof of ownership; proof of authority; site plan and payment. In return, you received a copy of you cover sheet with the words "need to turn in supplemental application." You agreed to this quite readily.

This should included:

- We need copies of all appropriate local, state, and federal required permits with their respective conditions on file as called for by the City Council.
- Section VIII (A)(2)(c) requires a site plan, drawn to scale, showing the location and dimensions of existing and proposed structures with supporting open facilities, the ground area to be maintained for the proposed structure or structures.
- Section VIII (B)(2)(b)(4) requirements with close attention being paid to ingress and egress, circulation, and parking to name a few of the requirements. You received this section via facsimile.
- Fencing as we discussed in the context of site security.
- Verification that you contacted and received approval for any roads, drainage, etc. from public works and City Engineering. This along with permits must be accomplished before any work activity begins.

This information submittal will aid you in applying for the various permits you will need.

It is now understood that this Special Exception application <u>solely</u> applies to the Strip Mining activity. The recreation portion of the overall project will be accomplished at a later time through another permit process. This would involve a zoning change and Planning Commission Approval.

The required supplemental application information requested herein must be submitted to this office by July 21, 2003. If this is not met, you will be rescheduled for the September meetings. If you do not meet the deadline for the September Meetings August 5, 2003. You will need to reapply.

If you need any further assistance please contact me at 228-868-5710.

Respectfully, Department of Urban Planning, Planning Division

-

Kelvin L. Jackson Planner I Encl. CC Sandy Baylor Ray Eaton Ronald Jones W.C. Fore

.

1, 2, 2, 4

.

. I

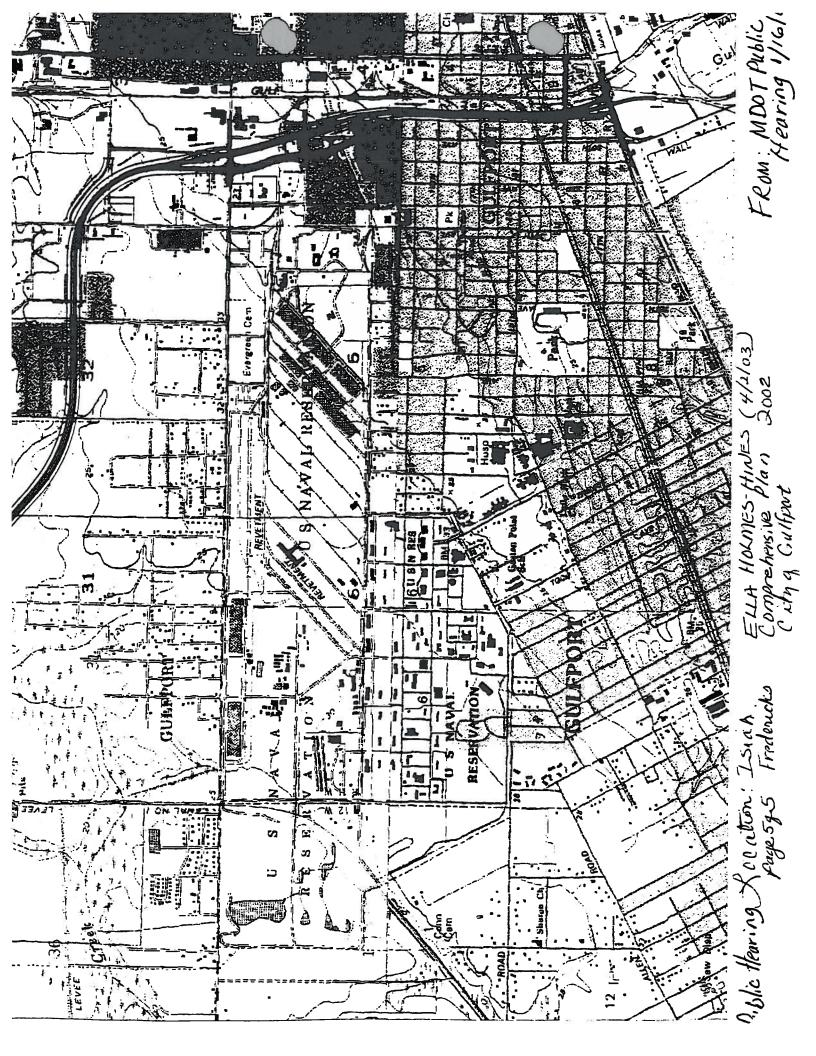
-1

1

i÷.

. 1

15



P. O. Box 3058 • Gulfport, MS 39505 • (228) 863-1314 • fax (228) 864-0013

. FORE TRUCKING, INC

July 14, 2003

Mississippi Department of Environmental Quality Office of Pollution Control Environmental Permits Division Post Office Box 10385 Jackson, Mississippi 39289-0385

NDT .

Attention: Mr. Ross Williams

Reference: Harreld Surface Mining Pit S33, T7S, R11W Gulfport, Harrison County, Mississippi

Dear Mr. Williams,

Attached for your review and use is a corporate resolution enabling Mr. R. F. Gavin, as a Duly Authorized Representative, to execute the necessary documents in behalf of W. C. Fore Trucking, Inc.

If you have any questions at all, please do not hesitate to call our office.

Sincerely,

W. C. Foré

President

encl: As Listed



P. O. Box 3058 • Gulfport, MS 39505 • (228) 863-1314 • fax (228) 864-0013

Reference: Harreld Surface Mining Pit S33, T7S, R11W Gulfport, Harrison County, Mississippi

On July 10, 2003 the Board of Directors met and passed a resolution to authorize **Robert F. Gavin, Project Manager**, to execute the necessary documentation, as a Duly Authorized Representative on the above captioned surface mining pit on behalf of W. C. Fore Trucking, Inc.

Said surface mining pit being Harreld Surface Mining Pit, Gulfport, Mississippi

Lamont Ladner Vice President, Secretary-Treasurer

State of: Mississippi

County of: Harrison

Subscribed and sworn before me this 10 day of 2003

Notary Public

MY COMMISSION EXPIRES ON MAY 7, 2006

My Commission expires:

FORE TRUCKING, IN

P. O. Box 3058 • Gulfport, MS 39505 • (228) 863-1314 • fax (228) 864-0013

July 14, 2003



Mississippi Department of Environmental Quality Office of Pollution Control Environmental Permits Division Post Office Box 10385 Jackson, Mississippi 39289-0385

Attention: Mr. Ross Williams

## Reference: Harreld Surface Mining Pit S33, T7S, R11W Gulfport, Harrison County, Mississippi

Dear Mr. Williams,

Pursuant to our telephone conversation this morning regarding the above captioned surface mining pit, attached for your review and use is a copy of the revised pages 1 and 3 of our Form 2D Application and a copy of the quad map with the mining pit outfall located.

If you have any questions at all, please do not hesitate to call our office.

Sincerely,

R. F. Gav

encl: As Listed







#### STATE OF MISSISSIPPI RONNIE MUSGROVE, GOVERNOR MISSISSIPPI DEPARTMENT OF ENVIRONMENTAL QUALITY CHARLES H. CHISOLM, EXECUTIVE DIRECTOR

June 26, 2003

Mr. W. C. Fore W.C. Fore Trucking, Inc. Post Office Box 3058 Gulfport, Mississippi 39505

Dear Mr. Fore:

Re: Mining Notice of Intent Application W. C. Fore Trucking, Inc. Harreld Pit, Harrison County, MS

The Mississippi Department of Environmental Quality (MDEQ) has received your Notice of Intent (NOI) for coverage under the National Pollutant Discharge Elimination System (NPDES) Mining General Permit for the discharge of storm water from a mining site located in Section 33, Township 7 South, Range 11 West, Harrison County, Mississippi. MDEQ staff has coordinated internally with MDEQ's Office of Geology (Geology) and externally with federal agencies in a review of this NOI. This review has revealed a number of apparent inconsistencies in the description of the project as you have proposed it to these various entities. Because of these inconsistencies, we are unable to ascertain the details of the project that is being proposed and what permits or approvals may be required. It is absolutely imperative that the project be clearly defined and that every reviewing agency is reviewing the same set of facts. We strongly suggest that after reviewing this correspondence and consulting with your engineer, you meet with MDEQ staff to be sure that we have effectively communicated on these issues.

Review of the information regarding this proposed project indicates that an individual NPDES permit will be required instead of a general permit. As with all individual NPDES permits, public notice of the permit prior to a decision by the Mississippi Environmental Quality Permit Board (Permit Board) is required and, depending on the level of public interest, a public hearing may be required.

Specifically, our review of the various submittals has generated the following concerns:

1. The Storm Water Pollution Prevention Plan (SWPPP) submitted indicates that a sedimentation basin is to be located in the northwest corner of the property outside of the mining area. The Surface Mining Permit Application (Mining Application) submitted to Geology indicates that a sedimentation basin is to be located in the northeast corner of the property within the mining area. Please address this inconsistency.

2. According to the Gulfport North USGS topographic map, a perennial stream bisects the planned mining area. Chapter 3, Section IV.3.a.2 of the Wastewater Regulations requires a minimum of a 150 foot buffer distance between the mining area and the upper banks of perennial streams. Please provide documentation that W.C. Fore Trucking, Inc., will comply with this regulatory requirement.

4

- 3. According to the NOI and the Mining Application, dredging will not be part of the mining operation of this site. However, these documents also indicate that groundwater is at a depth of five (5) feet below natural grade and that the final depth of the mining operation will terminate at approximately 25 feet below natural grade. These facts appear to indicate that dredging and accompanying discharges will be required to mine the site. Please provide MDEQ with an operations plan that specifically details the method(s) to be employed to mine this site.
- 4. Section C of the Mining Application indicates that the site will be reclaimed through the establishment of grass cover. Information presented through media outlets and obtained by Geology indicates that the mined area will be converted to a large lake/pond. Additionally, the site plans provided to Geology do not account for the presence of the perennial stream located on site. Therefore, please provide a specific reclamation plan for this mining site. Please be aware that the reclamation plan must be amended through Geology, which is a separate submittal from your response to this letter.
- 5. MDEQ is aware that the U.S. Army Corps of Engineers (Corps) has made a determination that no wetlands dredge and fill permit is required for your planned activities at this site. The project described by the Corps in its determination letter, however, does not appear to be consistent with the project for which you have made application to MDEQ. Please provide MDEQ with a copy of all information submitted to the Corps regarding the wetlands permit. Please be aware that although the Corps did not require a permit for the mining of the wetland area, all surface waters, including wetlands, within the State of Mississippi are waters of the state and are regulated as such. Therefore, you may be informed of other regulatory requirements with which you must comply regarding the mining of the wetland area upon MDEQ review of the requested documentation. Also, the Corps' own analysis may change once MDEQ and the Corps are supplied with consistent and complete information on the project.
- 6. Pursuant to Chapter 1, Section I.C.2.a of the Wastewater Regulations, all wastewater treatment facilities must be at least 150 feet from the property boundary. Any sedimentation basins located on site must comply with this regulatory siting criteria. Furthermore, Chapter 1, Section I.C.1.d of the Wastewater Regulations requires that all wastewater treatment facilities otherwise accessible to the general public must be made inaccessible and identified by signs posted in a reasonable manner. Please provide MDEQ with a plan for compliance with these criteria.
- 7. Based on information provided by MDEQ's Water Quality Assessment Branch, the proposed receiving stream, Turkey Creek, is currently listed as an impaired water body on the state's Clean Water Act § 303(d) list. As such, discharge of any type of wastewater may not be permitted to the Turkey Creek without a site-specific assessment of the stream.

- 8. The discharge of mixed storm water and groundwater is not allowed through a storm water general permit. Therefore it appears an individual NPDES Discharge Permit application will be required for the discharge of mixed stormwater and groundwater. Please find enclosed EPA Form 1, EPA Form 2D and EPA Form 2C for your consideration (you will need to complete and submit Form 2C six months after permit issuance). This individual permit is required in addition to storm water discharge coverage as storm water may leave the site without going into the sedimentation basin first.
- 9. The submitted SWPPP appears to be generic in nature and does not specifically address the environmental issues at this site. Please prepare and submit a site-specific SWPPP that addresses the protection of wetlands, site security, perennial stream protection, specific storm water flow control for each area of the site, including all access roads to and from the mining area, storm water/process wastewater receiving stream identification, and the discharge route from the sedimentation basin to the receiving stream.
- 10. Please provide MDEQ with a scaled site map that indicates the location of all anticipated sedimentation basins, anticipated points of discharge from the sedimentation basins, location of the rain gauge, planned location of all storm water controls to be implemented at the site, property lines, specific mining areas (including acreage amount) within the total property acreage, planned storage and stockpile areas, buffer distances for all surface waters and storm water control measures, and all anticipated access roads into the total property. Additionally, please include the storm water flow direction for each area of the site to further indicate the points of discharge from the site.

Upon receipt of this information, the Environmental Permits Division will continue the permitting process for your project. Please be advised the discharge of storm water or process water without written notification of coverage or issuance of an individual NPDES Storm Water Permit is a violation of state law. MDEQ suggests that a meeting may be beneficial in order to discuss and, if possible, to streamline these issues prior to permitting.

Additionally, please find enclosed a copy of a request for an evidentiary hearing before the Permit Board regarding your surface mining permit filed by Representative Frances Fredericks and a copy of MDEQ's response to that request, noting that any evidentiary hearings concerning the project will be consolidated after all pertinent permitting actions are taken by the Permit Board.

If you have any questions regarding the application or the permitting process, please contact me at 601-961-5171.

Sincerely,

ORIG" AL SIGNED BY JERRY W. CAIN

Jerry W. Cain, Chief Environmental Permits Division

Enclosure

٩,

cc: Michael Bograd, Office of Geology Chuck D. Barlow, General Counsel, MDEQ

#### STATE OF MISSISSIPPI DAVID RONALD MUSGROVE, GOVERNOR MISSISSIPPI DEPARTMENT OF ENVIRONMENTAL QUALITY CHARLES H. CHISOLM, EXECUTIVE DIRECTOR

June 24, 2003

Representative Frances Fredericks P.O. Box 10186 Gulfport, MS 39505

Dear Representative Fredericks:

This agency is in receipt of your June 18, 2003 letter to Charles Chisolm requesting an evidentiary hearing regarding the surface mining permit issued to W. C. Fore to mine an area within your district and within the City of Gulfport. As we discussed on the telephone last week, this project requires additional permits from this agency's Office of Pollution Control (stormwater and, possibly, water discharge permits). MDEQ also is in contact with the U. S. Army Corps of Engineers concerning wetlands issues on the site.

Because this project ultimately will require multiple permits from the Mississippi Environmental Quality Permit Board, and because mining at the project cannot begin until all permits are issued, we will hold your request for an evidentiary hearing during the Permit Board's consideration of these additional permits. We will keep you informed of any public comment period or public hearings scheduled on those permits. If the applicant obtains the other permits it needs for this project, we will then consolidate any additional requests for evidentiary hearing with your request. In this way, the Permit Board can hold one evidentiary hearing regarding the project instead of several.

Please feel free to contact me if you need further information on this matter. With best regards, I remain

Sincerely,

Chuck D. Barlow General Counsel

CDB/sas

cc: Charles H. Chisolm Phil Bass Jerry Cain Mike Bograd

#### REPRESENTATIVES HOU

STATE OF MISSISSIPPI

COMMITTEE ASSIGNMENTS: Public Health and Welfare, Vice Chairman Judiciary B Local and Private Legislation Penitentiary Ways and Means

B) 864-9319 on (601) 359-2429 @mail.house.state.ms.us

FREDERICKS

9 County

10186 Aississippi 39505

i

June 18, 2003

Charles Chisolm, Director Department of Environmental Quality Post Office Box 10305 Jackson, Mississippi 39289

Dear Sir:

I am requesting a hearing on the W.C. Fore Gulfport State Park Expansion Project which consist of moving fifty-five (55) acres of land twenty-five (25)feet deep.

Our concerns are many.

Respectfully,

Frances Fredericks State Representative

FF/lf





# FAX NO. 2988640013

# STORM WATER POLLUTION PREVENTION PLAN (SWPPP)

Harreld Pit \$33, T7S, R11W

Gulfport,

Harrison County,

Mississippi

W. C. Fore Trucking, Inc. Post Office Box Box 3058 Gulfport, MS 39505 (228) 863-1314 Storm Viater Pollution Control Plan W. C. Fore Trucking, Inc.

Overview

Harreld Pit Marrison County, Mississippi

# STORM WATER POLLUTION CONTROL PLAN

# Harreld Pit S33, T7S, R11W Harrison County, Mississippi

## **Table of Contents**

1

٠

2 2
3
5
5
5
6
8 9
Figure 1 Figure 2 Figure 3 Figure 4 Figure 5 Figure 6

Storm Water Pollution Control Plan W. C. Fore Trucking, Inc.

Harreld Pit Har ison County, Mississippi

## General Requirements

This Storm Water Pollution Prevention Plan consists of certain controls appropriate for surface mining activities. These Controls shall:

- Construct the sediment ' detention pond with the spoils from the excavation to be used in berms.
- 2. Divert upslope surface water around disturbed areas of the site as shown in figure 1, Diversion Dikes.
- 3. Limit the exposure of the disturbed area to the shortest amount of time as practicable.
- 4. Minimize the amount of surface area that must be disturbed at one time.
- 5. Implement the best management practices to mitigate adverse impacts from storm water runoff. Shown in Figures 2, 3, 4, 5 and 6.

Erosicn and sediment controls consisting of vegetative and structural practices shall be designed to preserve vegetation or timely revegetated disturbed areas and divert from exposed soils or otherwise limit runoff from exposed areas.

Post construction control measures shall include on-site nfiltration, flow attenuation in vegetated swales and natural depressions and retantion structures. Velocity dissipation devices may be required at the outfall of these structures and along the outfall channels provide non-erosive flows. Controls shall be placed to minimize off-site vehicle tracking of sediments.

Controls shall be implemented as needed to retain storm water in an on-site detention pond to prevent adverse impact to receiving streams. When work is not being performed in a disturbed area, appropriate temporary and / or vegetative and structural practices shall be initiated.

Any of the following erosion and sedimentation control measures may be used to control / reduce pollutants in storm water.

Check Dams

Brush Barriers

Subsurface D ains

Pipe Slope Drains

Straw Bale D kes

Earth and/or Sandbag Dikes

Storm Drain Ir let Protection

Sedimentation Basin

Harreld Pit

Har ison County, Mississippi

Storm Water Pollution Control Plan W. C. Fore Trucking, Inc.

- Temporary Seeding
- Permanent Seeding
- Mulching
- Sod Stabilization
- Vegetative Buffer Strips
- Grassy Swales
- Modification of Contours
- Silt Fences
- Detention Basin
- Sediment Traps

Rock Outlet Protection

Drainage Swales

A rain gauge shall be set up on site during mining operations. Within twenty-four hours after commencement of a rainfall event greater than or equal to a Two Year 24 Hour Storm Event (6 inches), an inspection of all controls and other SWPPP requirements shall be performed cluring the permit coverage in compliance with Part IV.B of the permit.

Other controls of importance may include, but are not limited to:

- 1. Topsoil will be removes from the area to be mined and used to construct diversion dikes and berms.
- 2. Preserving existing vegetation and revegetating disturbed soil as soon as possible to limit the exposure time of the disturbed area.
- 3. Surface area that must be disturbed will be minimized.

Storm Water Pollution Control Plan W. C. Fore Trucking, Inc.

Harrison County, Mississippi

- 4. Management practices to mitigate adverse impacts from storm water runoff are, but not limited to, interceptor dikes and swales, hay bales, brush barriers, silt fences and sediment traps. Figures 1, 2, 3, 4, 5 and 6.
- 5. Structurally sound dams and levees will be constructed for impoundments.
- 6. Encompassing various stockpiles such as fill or topsoil materials with hay bales or silt fence.
- 7. Properly maintaining, cleaning, repairing the site and ercision prevention controls.

#### **INSPECTION REQUIREMENTS:**

Inspection of all temporary and vegetative, erosion and sediment controls and other protective measures and SWPPP requirements will be performed ouring the permit coverage.

At least once every month.

- 1. Within twenty-four hours after commencement of a rainfall event greater than or equal to a Two Year 24 Hour Storm Event (6 inches).
- 2. As often as necessary ensure that appropriate erosion and sediment controls have been properly constructed and maintained.

#### **REPORTING**

These inspections will be reported on copies of the forms provided. The report form shabby be submitted semi-annually, postmarked not later than the 218<sup>th</sup> day of July or January for each six month period. All records, reports and information resulting from activities required by this permit shall be re4tained of at least three years from the date of the MNOI, inspection or report.

## NONCOMPLIANCE REPORTING

1. <u>Anticipated Noncompliance</u>: The Mississippi Office of Pollution Control (OPC) will be given at least ten days advance notice, if possible, before any planned noncompliance with permit requirements.

Storm Water Pollution Control Plan W. C. Fore Trucking, Inc.

Harrisor County, Mississippi

2. <u>Linanticipated Noncompliance:</u> The Mississippi Office of Pollution Control (OPC) shall be notified orally within 24 hours from the time that W. C. Fore Trucking, Inc. becomes aware of the unanticipated noncompliance. A written report will be provided the OPC within five working days from the time the operator becomes aware of the circumstances. The report shall describe the cause, the exact dates and times, steps taken or planned to reduce, eliminate, or prevent reoccurrence and, if the noncompliance has not ceased, the anticipated time for correction.

## TERMIN'ATION of REPORTING and PERMIT COVERAGE

Upon successful completion of all permanent erosion control and sediment controls for a covered project, a certification of the same will be submitted to the Mississippi Office of Pollution Control. Inspections shall continue for at least two months beyond completion. If controls have been successful during these two months, reporting and permit coverage is automatically terminated unless notifies by OPC within thirty days of receiving the final inspection report.

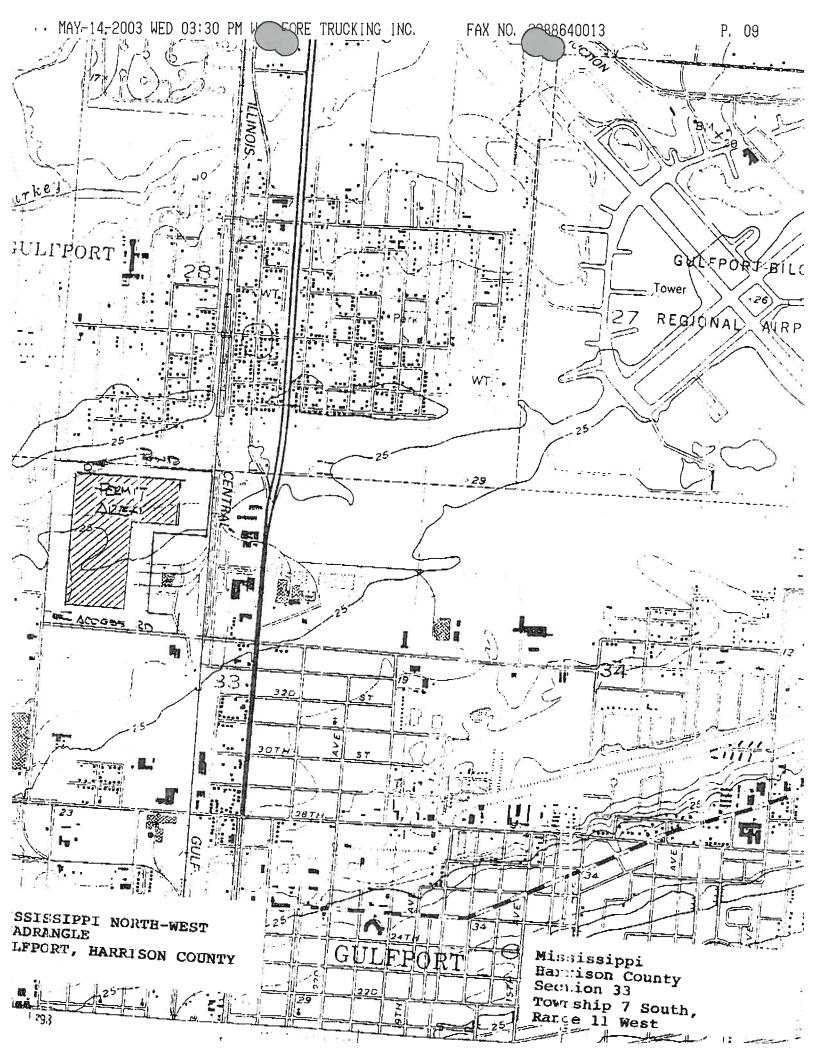
Storm Water Pollution Control Plan W. C. Fore Trucking, Inc.

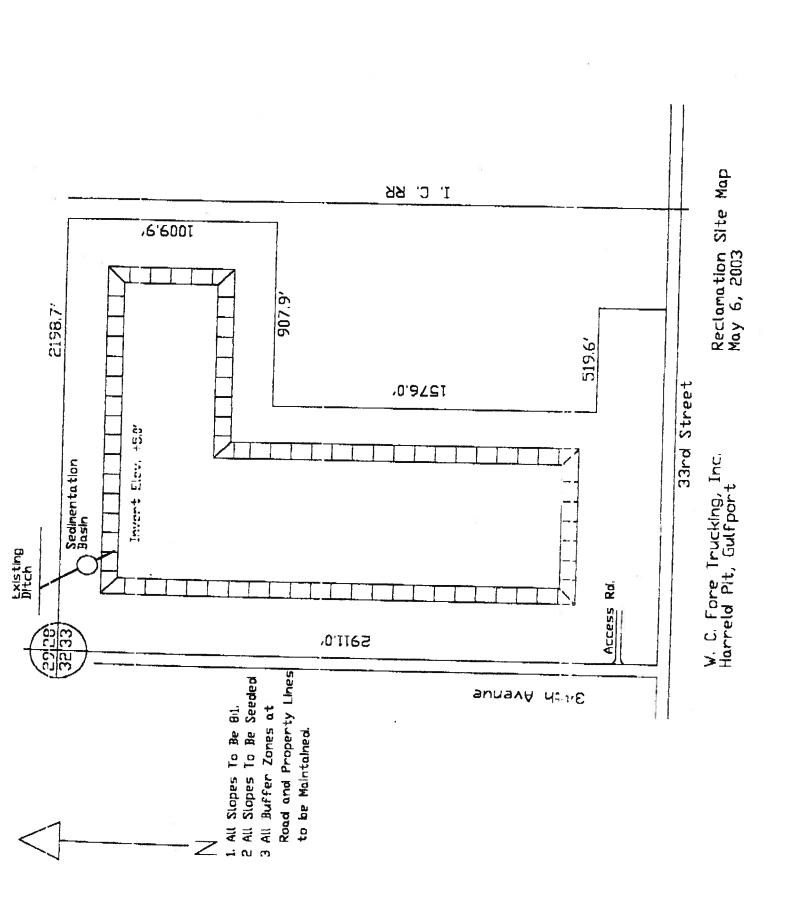
Harreld Pit Harrisor County, Mississippi

ATTACHMENT 1 STORM WATER POLLUTION PREVENTION PLAN SITE LOCATION MAP

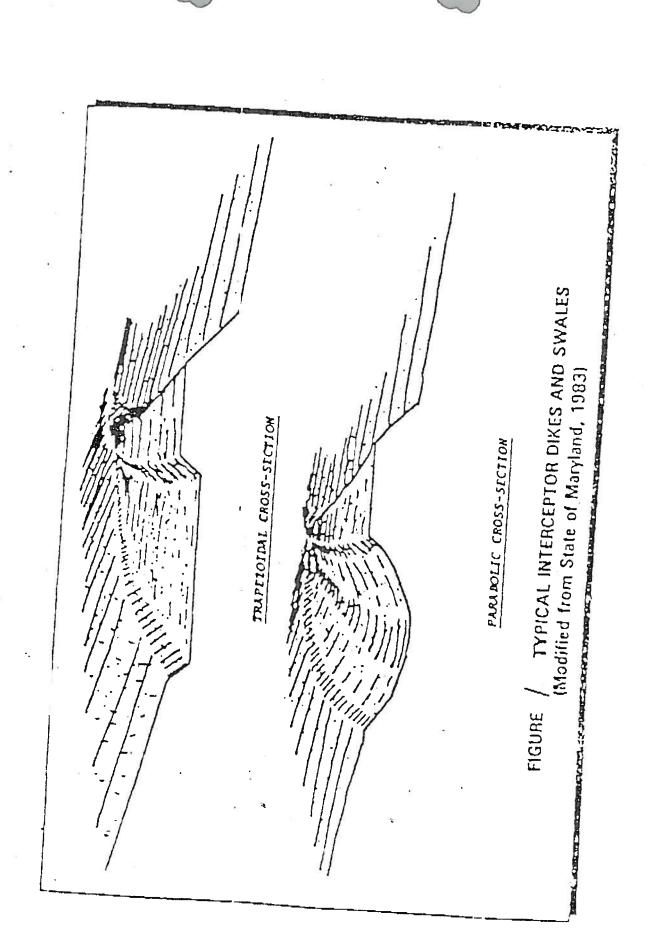
RECLAMATION SITE MAP

7





P. 10

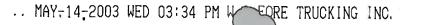


MAY-14-2003 WED 03:33 PM V EQRE TRUCKING INC.

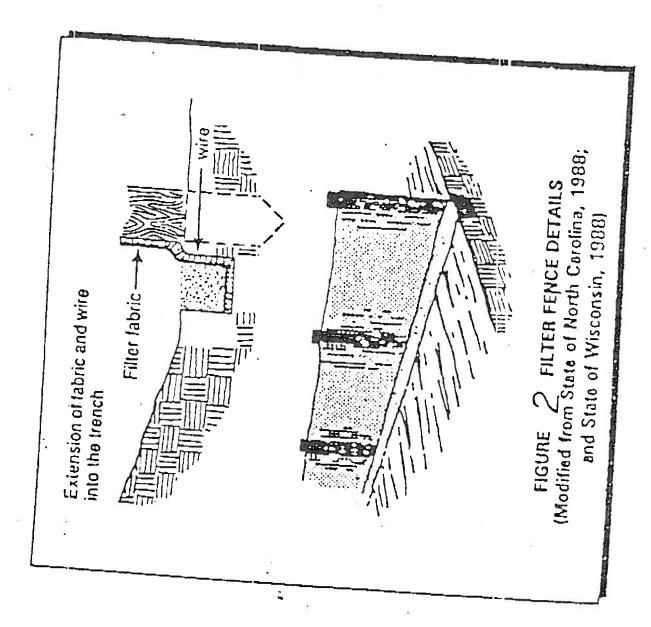
• •

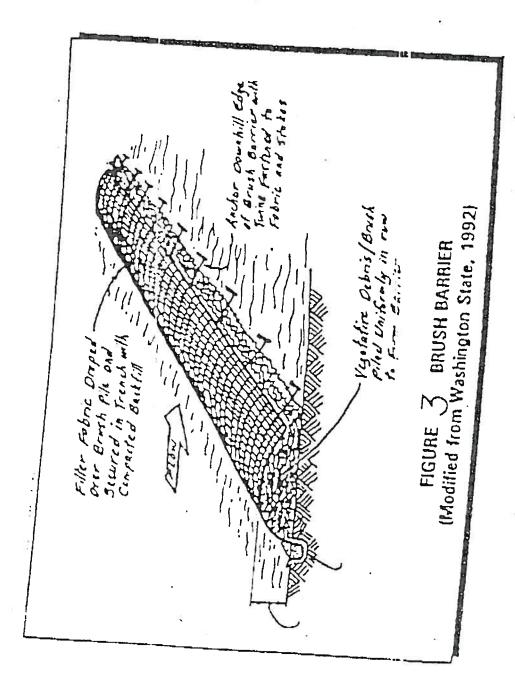
FAX NO. 288640013

P. 11



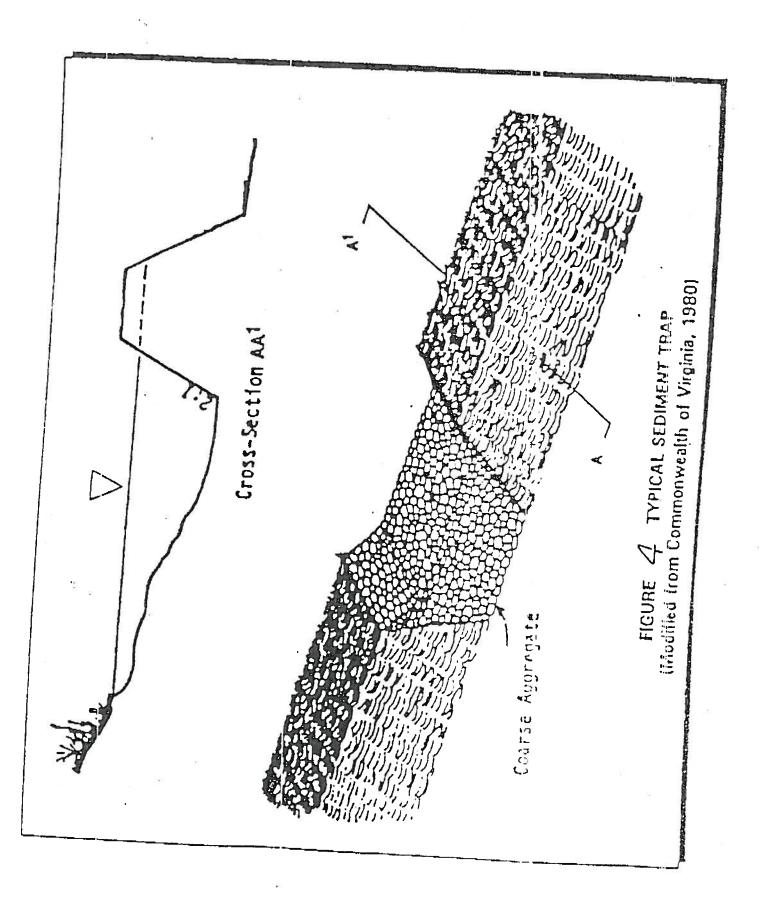


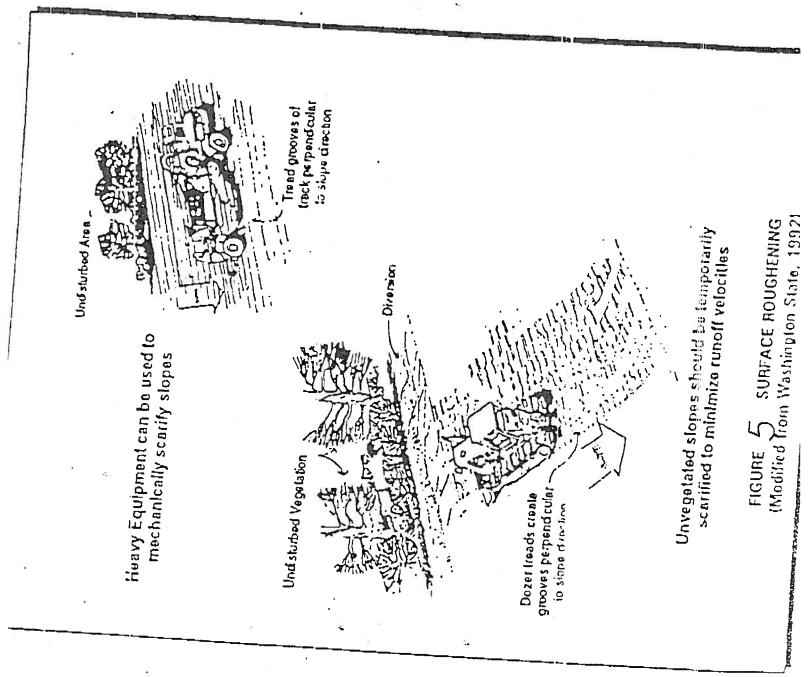




KING INC. FAX NO. 886640013

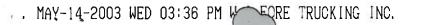




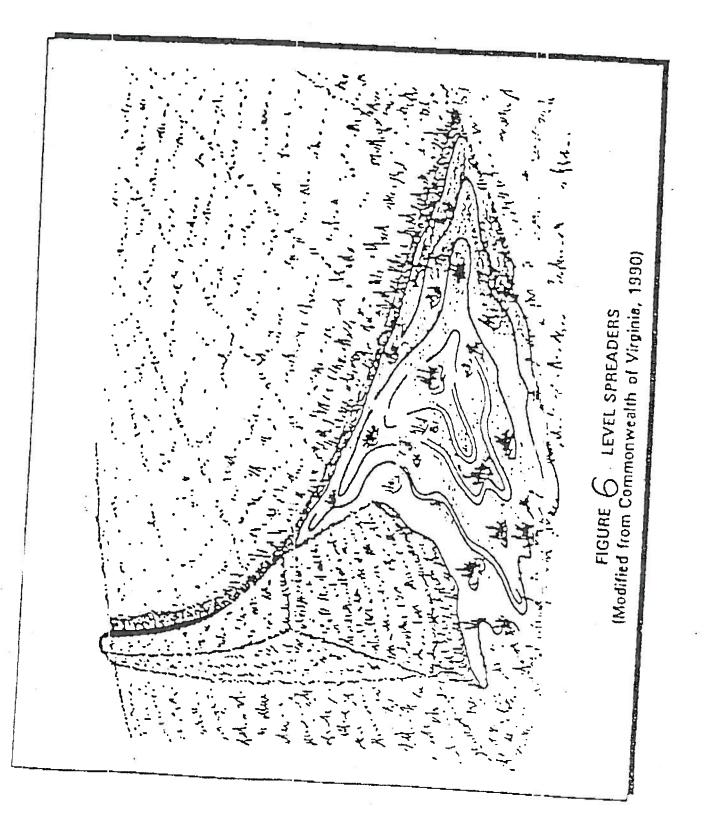


2988640013

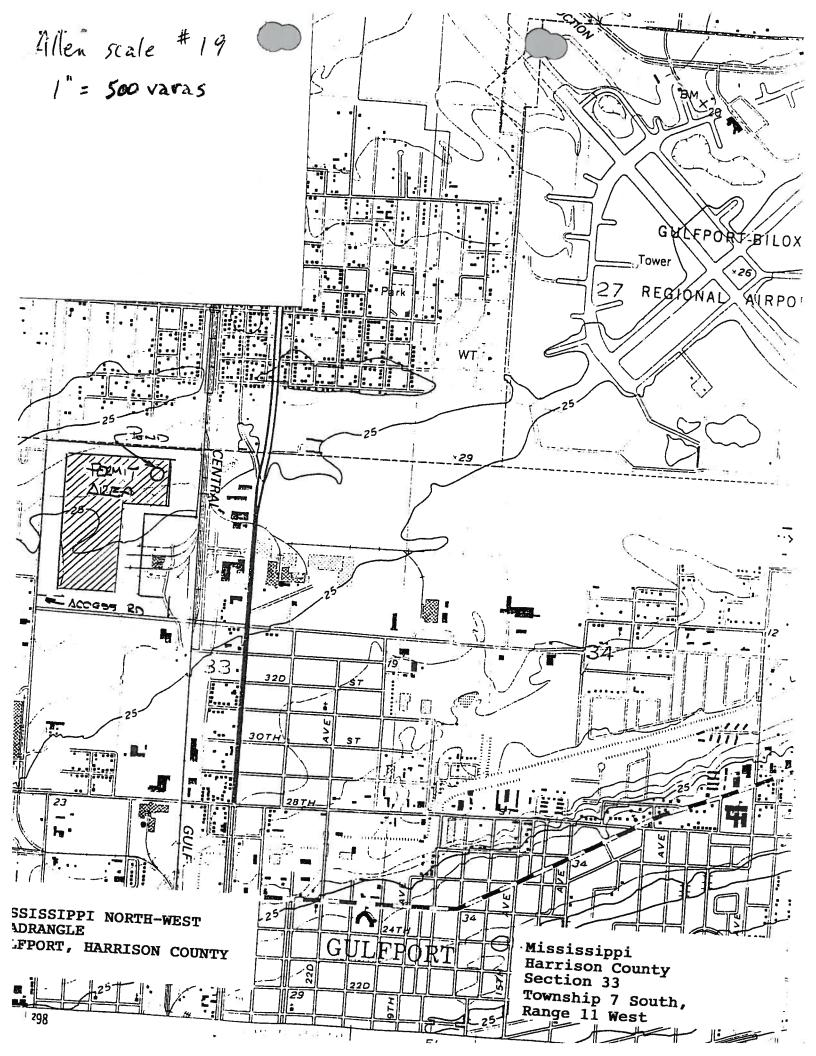
FAX NO.







	٠				1	$\bigcirc$		
tor Bureau use	Ap	pe of plication Class I Class II	IPPI OF G	I I N G DEPARTA EOLOGY/N P. KSON, MI	P MENT MINII O. 1 LSSIS	MISSISSIPPI E R M I T A P P L I C A T OF ENVIRONMENTAL QUALITY NG & RECLAMATION DIVISION 30X 20307 SSIPPI 39289-1307 961-5532	Rev. I O N	MRS-3 6-91
-	Α.		<u>АТ</u>	ION				3
	1.	W. C. FOr	<u>e T</u>	rucking	L I	nc.		
		Mailing Address: <u>P. O. Box</u>	<u>   30:</u>	58, Gul	<u>fpo</u> hori	rt, MS 39505		
L		Phone:				ntative:		
	2.	Engineering Firm, Consultant, e	tc.;					
		Mailing Address:						
	<u> </u>	Phone:	<u></u>				· · · · · · · · · · · · · · · · · · ·	
1	3.	Name of Mine: <u>Harreld Pit</u>		Mine	e Su	pervisor: <u>W. C. Fore</u>		
		Phone: 228-863-1	.314					
	4.	Location of Operation (to neare	st q	uarter-o	Juar	ter section):		
		Harrison County, Mississip			33	<u>7 South, 11 West</u>	Vorrigon	
-				Se	ectio	on Township Range	County	
	5.	Type of Application			6.	Method of Operation		
		XXInitial Permit for Operation				XX Open Pit 🗆 Strip 🗆 Dred	ige	
3		Additional Permit to Expand (				☐ Wash Operation, if so		
		Amendment to an Existing Open	atio	on		Water Source	<u> </u>	
						Wash System Type	Open syst	em
Γ	7.	Number of Acres to be Permitted	8.	Is the	Per	mit Area located:		
		Excavation 53.6				100 feet of a public road?	YES	NO XX
		Haul Roads 1.6791				100 feet of a cemetery?		XX
		Ponds0.25				300 feet of an occupied buil	ding?	XX
		Storage Piles		If YES	to	a, b, or c, a petition must	be	
		Plant Site <u>0</u>		approve	vith ed fo	the Bureau to have the area or mining.	1	,
		TOTAL AREA TO BE PERMITTED 55,5291 acres						
-	+		9.			be Mined: Dirt, Sand		
10		Has the applicant applied for or pertain to this or any other min:	hel ing (	d any ot operatic	her n?	permits or licenses that	YES	NO
		If "YES," list them in the space status of each, including any vic	prov plat:	vided on ions or	pag pena	e 6 and give the current lties.		



Form MRS-13 ISSISSIPPI DEPARTMENT OF ENVIRONME TAL QUALITY OFFICE OF GEOLOGY Mining and Reclamation Division P. O. Box 20307 Jackson, Mississippi 39289-1307 (601) 961-5515 PUBLIC NOTICE

Public Notice No. 1454 Application No. A1454

20 0

Date: May 13, 2003

TO WHOM IT MAY CONCERN:

The office of Geology has received:

an Application for a Surface Mining Permit

pursuant to Section 7 of the Mississippi Surface Mining and Reclamation Act of 1977, as described below:

APPLICANT: W. C. Fore Trucking, Inc. P. O. Box 3058 Gulfport, MS 39505

- LOCATION: W 1/2 of NW 1/4 and NE 1/4 of NW 1/4 Section 33, Township 7 South, Range 11 West, Harrison County, Mississippi
- DESCRIPTION: Applicant proposes to open pit mine 55.53 acres, with a possible wash operation, for dirt and sand to a depth of 25 feet. Erosion and sediment will be controlled by settling ponds. Reclamation will consist of 3 to 1 slopes with established grass cover. Water may be involved. No federal funds will be involved.

This public notice is being distributed to interested persons and agencies to assist in developing facts on which a decision by the Office of Geology can be based. You are requested to communicate the information contained in this notice to any other parties whom you deem likely to have interest in the matter. All agencies and persons shall have until May 28, 2003, to submit comments, recommendations, or evaluations to the Office of Geology. Comments by an agency shall include an enumeration of permits or licenses required under the agency's jurisdiction.

If further information is needed, an agency may be furnished a copy of the notice of intent or permit application. Any person may receive a copy of the notice of intent or permit application upon payment of the ten-dollar (\$10.00) fee established in Rule 104 of the Rules and Regulations.

In the event comments are not received by May 28, 2003, the Office of Geology will consider that the agency has no comments, recommendations and/or evaluations that the agency deems necessary and proper based upon the effect of the proposed operation on matters within the agency's jurisdiction.

		· · · · · · · · · · · · · · · · · · ·			$\bigcirc$	
for Bureau use	App	pe of MISSISSI	INI IPPIDE DFGEOL	NG P EPARTMENT LOGY/MINI P.O. DN, MISSI	MISSISSIPPI E R M I T A P P L I C A OF ENVIRONMENTAL QUALITY NG & RECLAMATION DIVISION BOX 20307 SSIPPI 39289-1307 961-5532	
-	A.	GENERAL INFORMA	TIO	N		
	1.	Mailing Address: <u>P. O. Box</u> Phone:	3058,	Gulfpo Authori	rt, MS 39505	
	2.	Engineering Firm, Consultant, e Mailing Address: Phone:	tc.: _			
	3.	Name of Mine: <u>Harreld Pit</u> Phone: <u>228-863-1</u>	314	Mine Su	pervisor: <u>W. C. Fore</u>	
	4.	Location of Operation (to neares Harrison County, Mississip $W/2 c_1 NW/4 \in NE/4 \Rightarrow NW/4$		33	ter section): <u>7 South, 11 West</u> on Township Range	Harrison County
	5.	Type of Application XInitial Permit for Operation Additional Permit to Expand O Amendment to an Existing Oper		on	XX Open Pit Strip Dr Wash Operation, if so Water Source Wash System Type	
10	7.	Number of Acres to be Permitted Excavation 53.6 Haul Roads 1.6791 Ponds 0.25 Storage Piles 0 Plant Site 0 TOTAL AREA TO BE PERMITTED 55.5291 acres	a. b. c. If fi ap 9. Ma	<ul> <li>within</li> <li>within</li> <li>within</li> <li>YES to</li> <li>iled with</li> <li>oproved f</li> <li>aterial t</li> </ul>	mit Area located: 100 feet of a public road 100 feet of a cemetery? 300 feet of an occupied but a, b, or c, a petition mus the Bureau to have the ar or mining. o be Mined: <u>Dirt, Sand</u>	YES NO YES NO XX XX ilding? XX t be rea
		Has the applicant applied for or pertain to this or any other mini If "YES," list them in the space status of each, including any vio	ng ope	ration? ed on pa	ze 6 and give the current	

,`					
В.	MINING PROCEDURE	AND	ENV	IRONMENTAL ANALY	Y S I S
1.	Thickness of useable material <u>25.0</u> Total depth of excavation <u>25.6</u>	<u>67</u> ft. <u>00</u> tons	2.	Complete mining12Begin reclamation12Complete reclamation1	03 03 06 06 06 07
4.	How will dust be controlled? XX Water on haul roads		- 5.	Types of erosion control struc that will be utilized: XXSettling ponds  Drainage Diversion berms  Terraced	ditche
6.	Describe the land to be affected by r before mining began): a. Land use <u>Scrub Pine</u>			presently exists (or as it exist	ed
7.	Will explosives be used?	10 x 8.	Is te	st boring data available?	YES N
9.	Are toxic materials likely to be encountered at any time?	10. xx	Will strea	there be any discharge to local ms or other bodies of water?	x
C.	ANY OF QUESTIONS 7-10 ARE ANSWERED "YE RECLAMATION PLAN Describe the soil handling technique XTopsoil segregated Mixed stra	for the			•
2.	If topsoil or other material will be stored, describe the protection metho berm around the storage pile grass cover on the pile stored under a cover	d: -		w will highwalls, standing faces hks be reduced to minimize erosi l highwalls must be sloped) slopes will be terraced sloped to a gradient of to blended with surrounding contou <u>X NO Highwalls</u>	l 1 rs
4.	What is the general plan for reclamat:	Lon? 5		t planting method will be used? Droadcast seed  mechanical s seeding by manual labor	<ul> <li>(a)</li> </ul>

1	
6	
	XXX harrowing XXX broadcasting
7	. Quantity of lime and fertilizer to be applied:
	a. For initial planting
	lime: tons per acre
	fertilizer: <u>13-13-13</u> (type) <u>400</u> pounds per acre
	b. For successive years prior to 100% release
	fertilizer: <u>13-13-13</u> (type) <u>200</u> pounds per acre
	when: <u>April</u> (month)
8.	Describe the planting schedule (see NOTE, page 5):
	Babia 20
	Bania 30April
9.	Will the area be mulched: yes XXX <sup>no</sup>
	If yes, rate per acre
	Method of holding in place: 🗌 tacked with asphalt 🗍 crimped 🔲
10.	How will the vegetation be maintained until the final bond release?
	<pre>watering</pre>
	mowing
	times per year approximate month(s)
	XX repairing gullies
	X replanting eroded areas
11.	How will debris be disposed of when the mine is finally closed?
	Durying XX burning Dauling away
12.	Will a soil analysis be submitted for this site? NOTE: available from the Cooperative Extension Service through the applicant's County Agent .
13.	Estimated cost per acre for reclamation of this site: 300.00

-----

	ani .		$\cap$	
D.	NAMES	AND ADDRESSES	OF PERSO	N S
	AFFEC	TED BY THIS OPP	ERATION	
1.	Landowner(s)	of area to be mined/leased		
	Name:	W. C. Fore	Name:	<u>×</u>
	Address:	POB 3058	Address:	
		Gulfport, MS 39505	_	
	Phone:	226-863-1314	Phone:	
2.	Landowner(s)	within 500 feet of the area		
	Name:	Hancock Bank	Name:	
	Address:	Gulfport, MS 39501	Address:	
ŝ	Phone (if known):		Phone (if known):	
	Name:	Issac Trucking	Name:	
	Address:	_33rd Street	Address:	
		Gulfport, MS 39501		
	Phone (if known):		Phone (if known):	
3.	Person(s) liv	ving on permit area		
	Name:	None	Name:	
	Address:		Address:	
	Phone (if known):		Phone (if known):	
1	true to the b	t I have knowledge of the fac ems attached to this applicat est of my knowledge. ( th, 2003 date	ts presented in r ion; furthermore R. F. Gavin Project Man	, I certify that they are

•

E. ADDITIONAL REQUIREMENTS

The following described fee, documents and information, as required by the Mississippi Surface Mining and Reclamation Act, must be submitted to the Bureau of Geology before the application can be processed:

- 1. APPLICATION FEE: Amount varies according to material being mined and size of the permi area. See Appendix A of the Rules and Regulations for the Fee Schedule.
- 2. CERTIFICATE OF INSURANCE: Available from the applicant's insurance agency; must indicate that the applicant has sufficient liability insurance in an amount not less than \$100,000/300,000 for Bodily Injury and \$100,000 for Property Damage
- 3. PERFORMANCE BOND: Must be at least \$500/acre and not more than \$2500/acre and is based on the applicant's estimate of the reclamation cost. The "TOTAL AREA TO BE PERMITTED" in A-7, page 1, is the number of acres to be bonded. A Certificate of Deposit may be substituted.
- 4. PROOF OF THE APPLICANT'S LEGAL RIGHT TO MINE: A lease, deed, or agreement that includes a legal description of the permit area.
- 5. MAPS, AERIAL PHOTOGRAPHS, OR DRAWINGS of the mine area:
  - A. On a USGS Topographic Map:
    - 1. locate water wells within 0.5 mile of the permit area
    - 2. outline boundaries of both the permit area and the entire mine area (if different)
    - 3. Draw access to the nearest public road from the mine
    - 4. illustrate how surface drainage will be conducted or changed
  - B. Additional Drawings or Maps
    - 1. location of excavations, spoil piles, settling ponds, plant, etc.
    - 2. a yearly mining plan (showing area to be mined each year)
    - 3. a minimum of two (2) cross-sections (one generally in a N-S direction and one in an E-W direction) showing the present configuration and the configuration upon completion of reclamation
    - 4. a yearly reclamation plan (showing area to be reclaimed each year)
    - 5. a diagramatic illustration of the site upon completion of the reclamation

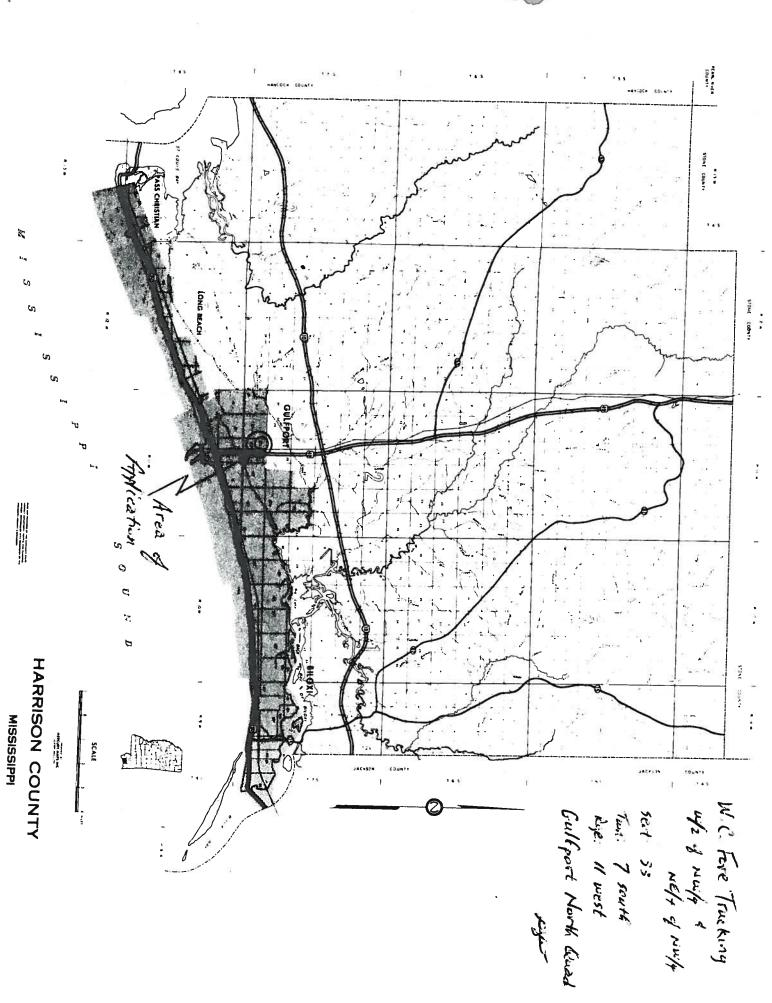
(On the above drawings, use scale of 1" = 400', give date prepared, preparer, and north arrow; on cross-sections use lined paper, give scales, vertical and horizontal, date prepared and preparer.)

Item Number	Space for deta which the answ	iled answers vers apply.	to any	of the	previous i	tems.	Indicate item	number to
10	Permit No.	P87-027	28	acres		Har	rison Count	У
10	Permit No.	P93-048 .	29	acres		Han	cock Count	
10	Permit No.	P87-045	35	acres	-	Jac	kson County	
10	Permit No.	P88-027	38	acres		Har	rison Count	Y
10	Permit No.	P92-024	22	acres			cock County	19
10	Permit No.	P02-027	40	acres		Hanc	ock County	
		4) 4)			·····			
	**							
		· · · · · · · · · · · · · · · · · · ·						
			-					
								al more a more an
			•					
								5 <b>44</b> 2

.

÷

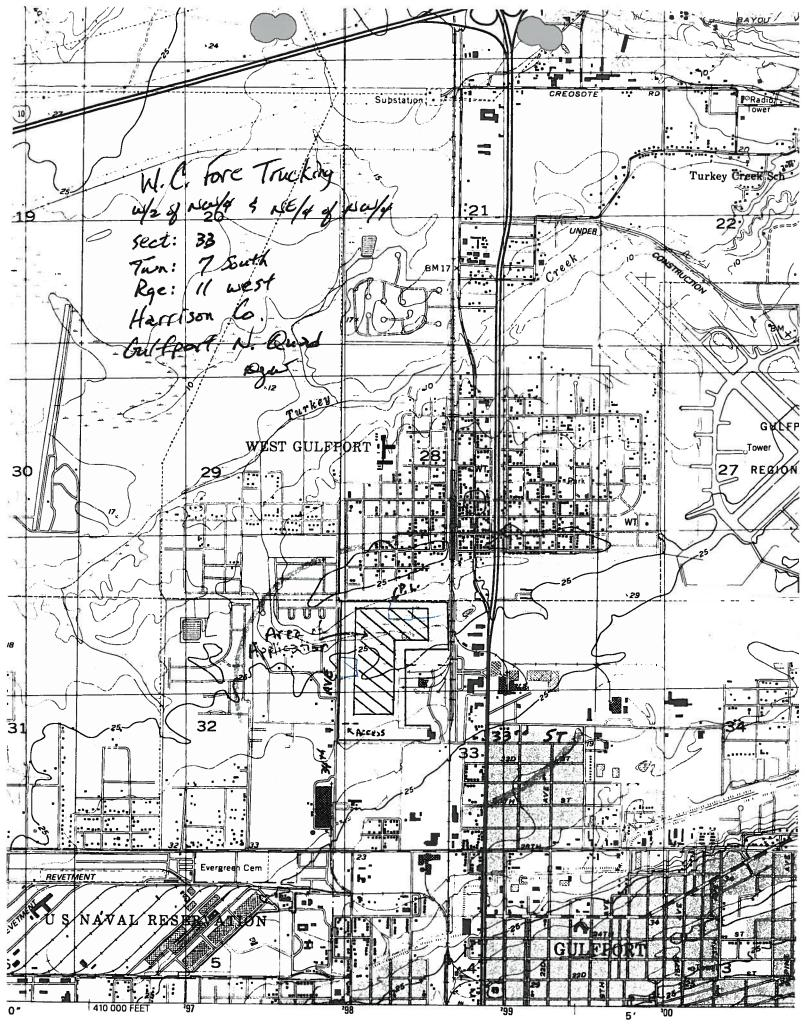
. .



3

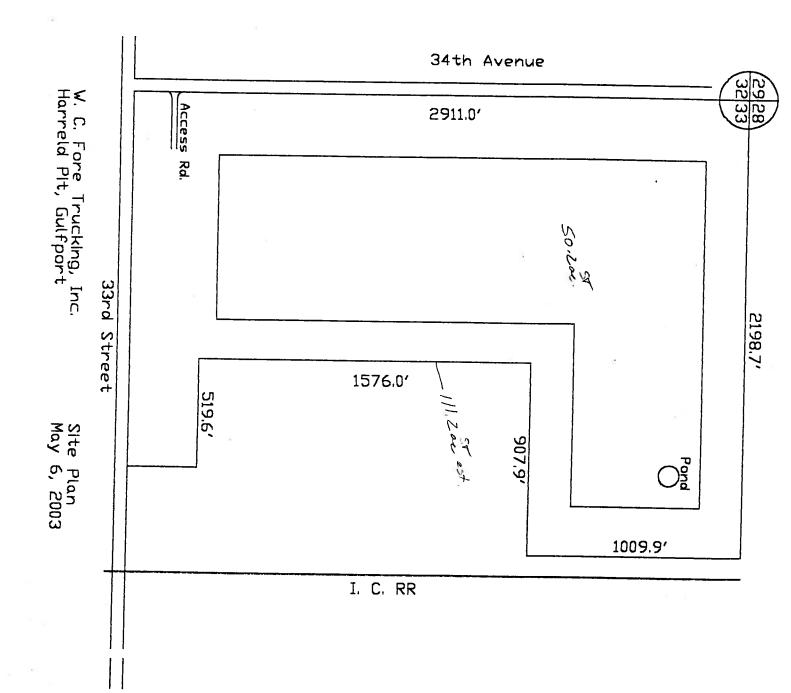
 $\bigcap$ 

C



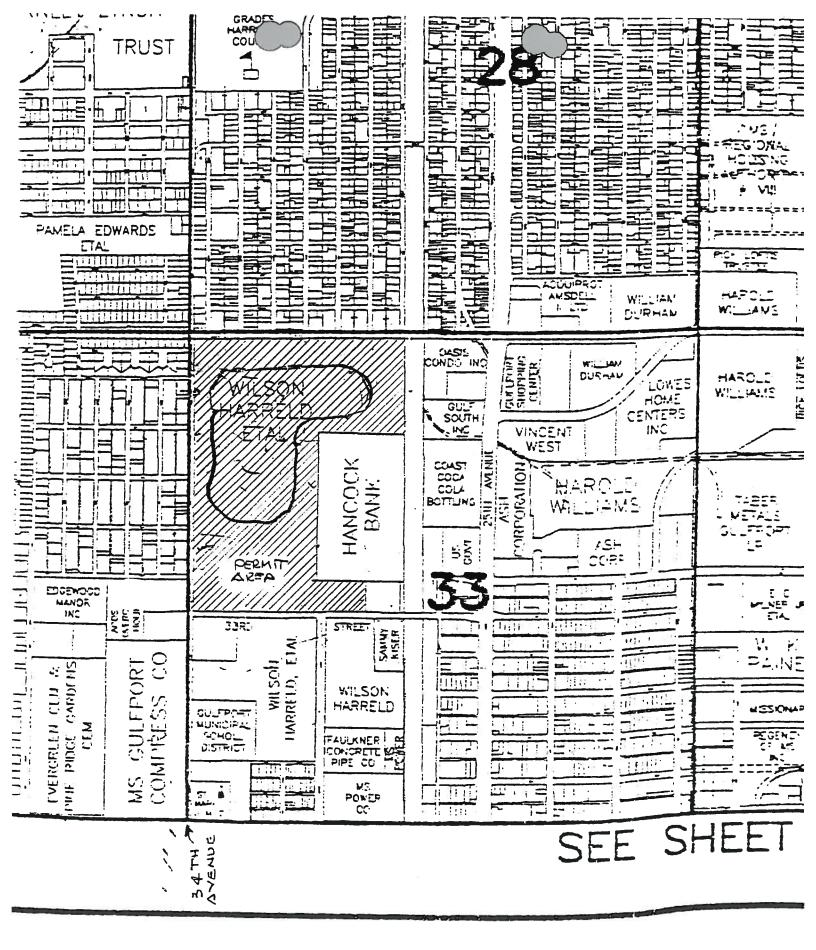
uduced by the United States Coological Survey





 $\bigcirc$ 

. .





## W C Fore Trucking Inc, Harreld Pit

## **AI General Information**

AI ID	Branch	SIC	County	Basin	Start	End
18002	Mining and Solid Waste Management	1629	Harrison	Coastal Streams Basin	05/23/2003	

## **Physical and Mailing Address**

Physical Address (Primary)	Mailing Address
33rd Street and 34th Avenue	PO Box 3058
Gulfport, MS 39505	Gulfport, MS 39505

## **Telecommunications**

Туре	Address or Phone
Work phone number	(228) 863-1314

## Alternate / Historic AI Identifiers

Ait ID	Alt Name	Alt Type	Start Date	End Date
18002	W. C. Fore Trucking, Inc., Harreld Pit	Official Site Name	05/23/2003	

#### **Regulatory Programs**

Program	SubProgram
Water	Mining Stormwater
Water	NPDES Minor Industrial

Date/Time: 3/1/2004 3:12:01 PM

-

MDEQ | EPD | ECED | DID | enSearch | enSearch Online | CTS

## Brown & Mitchell, Inc.

Engineers & Environmental Consultants Gulfport, MS — Biloxi, MS



October 30, 2003

Ms. Michelle Vinson Mississippi Department of Environmental Quality P.O. Box 10385 Jackson, MS 39289-0385

#### RE: Brickyard Bayou Gulfport, Mississippi

Dear Ms. Vinson:

Pursuant to your request, please find enclosed copy of our *Brickyard Bayou Drainage Improvement Study* dated December, 1994, as well as copy of some information relative to dioxin sampling conducted by the Naval Construction Battalion Center in Gulfport.

We hope this information will be helpful to you. Should you need any additional information, please do not hesitate to contact us.

Sincerely,

Dax alexander King

Dax Alexander, P.E. Project Engineer

Enclosures

O:\Michelle\1799\Vinson DEQ trans.ltr



## NAVAL CONSTRUCTION BATTALION CENTER Gulfport, Mississippi Installation Restoration Program



This fact sheet is one in a series informing interested citizens of the environmental investigations and remedial actions at Naval Construction Battalion Center (NCBC) Gulfport. Fact sheets will be produced at program milestones and in response to other items of public interest. Distribution is coordinated through the Public Affairs Office at NCBC Gulfport, (601) 871-2393.

## FACT SHEET 20: Results of Dioxin Sampling -- Off-Base Results

#### Introduction

Fact Sheets 5 and 14 discussed the results of two earlier rounds of off-base sampling at the Seabee Center. This fact sheet provides a brief summary of the results of sampling completed in May 1997.

#### Background

The earliest rounds of sampling showed that dioxin may be moving through the storm drainage ditches on the base. This stormwater eventually drains off the base through "outfalls" shown on Figure 1 on the last page of this fact sheet.

The current sampling program is designed to test the soil and water in the ditches to find out if contamination is present. This program is divided into two phases. The first phase, reported here, looked at a large area to determine where more study is needed. The second phase, to begin in the fall of 1997, will focus on areas where higher levels of contamination were found in the first phase. A more complete evaluation of the data will follow the second phase of the study.

#### **The Sampling Program**

The sampling program was broken up into six ditches and streams known to receive water from Seabee Center. The one's that were looked at included:

- Canal No. 1
- Turkey Creek
- Brickyard Bayou
- Bernard Bayou
- Outfall 3 Swamp
- Outfall 4 Ditch

The locations of these samples within each drainage area are shown on the map on the last page of this fact sheet.

#### **How Samples Were Selected**

The sampling program is designed to find the highest concentrations of dioxin as quickly as possible. Seabee Center samplers are now able to predict where dioxin will be found because of a recent discovery. Scientists have found that dioxin concentrations are usually highest in rich, dark soils, particularly in slow-moving water where dioxin can settle out. They also know that *nearby locations with lighter colored sandy soils or soils in areas of faster moving water may not contain dioxin*. Using this information, samples were collected from rich sediment in slow-moving areas of streams and ditches.

#### What Was Found

The results of the sampling for each drainage pathway are shown on the next two pages. The results are shown in parts per trillion, or ppt. A part per trillion of dioxin is equal to one particle of dioxin in 1,000,000,000 particles of soil or sediment.

#### **Next Steps**

A Phase II investigation will be conducted in the fall of 1997. It will include additional sampling in these areas:

- Bernard Bayou and Brickyard Bayou, to make sure that the extent of dioxin in sediments has been identified;
- Outfall 3 Swamp, to determine if dioxin contamination extends beyond the swamp area; and
- the new ditch along 28th Street, to confirm that dioxin has not moved from Outfall 3 North.

The results of the Phase II investigation should be available in the spring of 1998.

# BRICKYARD BAYOU DRAINAGE IMPROVEMENT STUDY

PREPARED FOR



## CTIY OF GULFPORT, M I S S I S S I P P I



DECEMBER, 1994

BROWN & MITCHELL, INC. Engineers & Environmental Consultants 521 34th Street Gulfport, Mississippi 39507 PH. (601) 864-7612 FAX. (601) 864-7676

BMI PROJECT NO. 1799

RAND M	estantiellike protected and	and the second s		and the second se
get a I	map	Berner Berner	-	
travel store	road explorers	get a mag	get direc	tions plan a r
Local Information	maps you'll ne	eed		
Construction	These are the best-sel	lling maps for the area y	ou've selected. Your on	line map results are displa
Places to Stay				atlac
Gulfport Weather	5		MA	atlas
More Options	Mississippi Gulf Coast: Rand	Rand McNally	Mississippi: Rand	Rand McNally 2004
<u>Get driving directions</u> to this location	McNally Folded Ma	EasyFinder: Biloxi, Gulfport	McNally State Folded Map	La <u>rge Scale Road</u> Atlas
<u>Get mileage between</u> <u>two locations in the</u> <u>US</u>	\$3.95	\$6.95	Our Pick	Best Seller
Map another address			\$3.95	\$19.95
<u>Recenter map on</u> address	<b>map results</b> 3317 Jeffrey Cir Gulfport, MS 39501-	6362	🛊 <u>express map</u> 🚔	print 🔐 save p
	3317 Jeffrey Cir	6362	★ express map     ▲	print 🛃 save p
	3317 Jeffrey Cir Gulfport, MS 39501-	-6362	N	
	3317 Jeffrey Cir Gulfport, MS 39501-	olk St n Buren St	Cultport-Billoxi Air Guard Sta -45t	+8th St Riversband Dr
	3317 Jeffrey Cir Gulfport, MS 39501-	olk St n Buren St Ionroe St Jefferson St	Cultport-Biloxi Air Guard Sta	+8th St Riversband Di h Starto St p w Magnolia-St
address	3317 Jeffrey Cir Gulfport, MS 39501- Amazon St -Var Sabine St - Adams S Cardinal Dr	olk St n Buren St Ionroe St St John Hill Blvd	Cultiport-Biloxi Air Guard Sta -45t ort-Biloxi 43 rd gml 41 st St	+Bth St Riversbend Di h Starto St Starto Commerce St Glen Valley Wy
address	3317 Jeffrey Cir Gulfport, MS 39501-	olk St n Buren St lonroe St Jefferson St John Hill Blvd 32nd	Guifport-Biloxi Air Guard Sta -45t -43rd 43rd 43rd 43rd 43rd 41st St -45t 43rd 41st St -45t 43rd 41st St	+Bth St Riversbend Dr h Star D St St Glen Valley Wy Victory St River
address	3317 Jeffrey Cir Gulfport, MS 39501-	olk St n Buren St lonroe St Jefferson St John Hill Blvd 32nd 32nd	Guifport-Biloxi Air Guard Sta -45t 43rd Ignl 41st St Murphy St th St	+Bth St Riversbend Dr h Star D St St Glen Valley Wy Victory St River
address	3317 Jeffrey Cir Gulfport, MS 39501- Amazon St - Var Sabine St Adams S Cardinal Dr 37th St 34th St	olk St n Buren St Ionroe St Jefferson St John Hill Blvd 32nd 32nd 32nd 31st St 29th St	Guifport-Biloxi Air Guard Sta ort-Biloxi Ignl 41st St Murphy St th St St St 3317 Jeffre 27th St 28th St	+Bth St Riversbend Dr h Star D St St Glen Valley Wy Victory St River
address	3317 Jeffrey Cir Gulfport, MS 39501- Amazon St -Val Sabine St - Adams S Cardinal Dr 37th St 34th St 30th St 9th St Aval Construction Cr	olk St n Buren St lonroe St Jefferson St John Hill Blvd 32 32 32 32 32 32 32 32 32 32	Guitport-Biloxi Air Guard Sta 	+8th St Riversbend Di h Stars St B St B Commerce St Glen Valley Wy Victory St Riley St Cir St S
address	3317 Jeffrey Cir Gulfport, MS 39501- Amazon St -Val Sabine St - Adams S Cardinal Dr 37th St 34th St 29th St 79th St 20th St Cardinal Dr 37th St 30th St 29th St Cardinal Cr 21st St 21st St	olk St n Buren St lonroe St Jafferson St John Hill Blvd 32nd 32nd 32nd 5t 29th St 22nd St 19th St	Guitport-Biloxi Air Guard Sta ort-Biloxi signl 41st St 41st St 41st St 3317 Jeffree 27th St 23rd St 23rd St 23rd St 23rd St	+Bth St Riversbend Dr h Starter Starter Starter Starter Wagnolia-St Commerce St Glen Valley Wy Victory StRiley A Starter
	3317 Jeffrey Cir Gulfport, MS 39501- Amazon St -Vai Sabine St Adams S Cardinal Dr 37th St 34th St Sabine St Adams S Cardinal Dr 37th St 34th St Sabine St Cardinal Dr 37th St 34th St Sabine St Cardinal Dr 37th St Sabine St Cardinal Dr 37th St Sabine St St Sabine St Sabine St	olk St n Buren St lonroe St Jefferson St John Hill Blvd 32 40 - 31st St 29th St 24th-St 22nd St 19th St	Guitport-Biloxi Air Guard Sta 	+Bth St Riversbend Dr h Start St Bar and St Bar and S
address	3317 Jeffrey Cir Gulfport, MS 39501- Amazon St -Vai Sabine St Adams S Cardinal Dr 37th St 34th St Sabine St Adams S Cardinal Dr 37th St 34th St Sabine St Cardinal Dr 37th St 34th St Sabine St Cardinal Dr 37th St Sabine St Cardinal Dr 37th St Sabine St St Sabine St Sabine St	olk St n Buren St lonroe St Jefferson St John Hill Blvd 32nd	Guitport-Biloxi Air Guard Sta ort-Biloxi signl 41st St 41st St 41st St 3317 Jeffree 27th St 23rd St 23rd St 23rd St 23rd St	+Bth St Riversbend Dr h Start St Bar St Alley Wy Cir Commerce St Alley Wy Victory St Riley Wy 18th St Bar St MSSISSEPT

Click on map to: • Recenter C Zoom In C Zoom In & Recenter

get a r	map	Charles and the second second	HARRING	E E E E
travel store	road explorers	get a maj	o get dire	ections plan
Local Information	maps you'll ne	ed		
Construction	These are the best-sel	ling maps for the area y	ou've selected. Your o	online map results are di
Places to Stay			And the second s	kids
Gulfport Weather	<b>B</b>		The second	atlas
More Options	Mississippi Gulf Coast: Rand	Rand McNally EasyFinder: Biloxi,	Mississippi: Rand	Kids' Road Atlas
Get driving directions to this location	McNally Folded Ma	Gulfport	McNally State Folded Map	
<u>Get mileage between</u> two locations in the US	\$3.95	\$6.95	Our Pick	\$3.95
Map another address			\$3.95	
Recenter map on				
address	map results 3368 Johnson Dr Gulfport, MS 39501-	6360	• express map	🗃 print 🔛 save
	3368 Johnson Dr		• <u>express map</u>	
	3368 Johnson Dr Gulfport, MS 39501-	Harrison St Tyler St	N St. Bulfpart Bilavi	47th St
	3368 Johnson Dr Gulfport, MS 39501-	Harrison St Tyler St	St Gulfport-Biloxi Blvd Rgnl	47th St
	3368 Johnson Dr Gulfport, MS 39501-	Harrison St Jackson St Monroe St Jefferson St	St Gulfport-Biloxi Blvd Rgnl	47th St 45th St 98 <sup>10</sup> 40th St Cor
	3368 Johnson Dr Gulfport, MS 39501-	Harrison St Jackson St Monroe St Jefferson St Dr (49)	St Bulfport-Biloxi Blvd Rgnl	47th St 45th St Bayou Ma 40th St Cor
<u>address</u> - Hoad	3368 Johnson Dr Gulfport, MS 39501- G Ganges St g Danube St Cardinal Montetey Dr Castille Dr	Harrison St Jackson St Monroe St Jefferson St Dr (49)	St Bulfport-Biloxi Blvd Rgnt	47th St 45th St 45th St 90 <sup>0</sup> Ma 40th St Cor 35th St Park St
<u>address</u> - Hoad	3368 Johnson Dr Gulfport, MS 39501-	Harrison St Jackson St Monroe St Jefferson St Dr John Hill Bi	St Bulfport-Biloxi Blvd Rgnl	47th St 45th St 9 <sup>30</sup> 40th St Cor 35th St Park St <b>15on Dr</b>
Alord	3368 Johnson Dr Gulfport, MS 39501- G Ganges St g Danube St Cardinal Montetey Dr Castille Dr	Harrison St Jackson St John O Adams Monroe St Jefferson St Dr 49 3 3 3 3 3 3 3 3 3 3 3 3 3 3 3 3 3 3	N St Bulfport-Biloxi Rgnl Vd 37th St 2 th St 27th St 26th 17	47th St 47th St 45th St 45th St 98 <sup>10</sup> 40th St Cor 35th St Park St 251 26 <sup>th</sup> S1- 51
Alord	3368 Johnson Dr Gulfport, MS 39501- To Ganges St By Danube St Cardinal Monterey Dr Castille Dr Castille Dr Castille Dr Castille Dr Castille Dr	Harrison St Jackson St John O Adams Monroe St Jefferson St Dr 40 3 3 3 3 3 3 3 3 3 3 3 3 3 3 3 3 3 3	Blvd Bulfport-Biloxi Blvd Blvd 37th St 2 St 5 St 5 St 7 St 7	47th St 45th St 45th St 9 <sup>30</sup> 40th St Cor 35th St Park St Son Dr
<u>address</u>	3368 Johnson Dr Gulfport, MS 39501- Conges St Cardinal Monterey Dr Castille Dr	Harrison St Jackson St Monroe St John O Adams Madison St John Hill Bl John Hill Bl John Hill Bl John St John St	N St Bulfport-Biloxi Rgnl And St St Rgnl St St St St St S	47th St 47th St 45th St 45th St 9 <sup>30</sup> 40th St Cor 35th St Park St 16th St 40th St 251 26th St 16th St 251 26th St 16th St 251 26th St 16th St 251 26th St 16th St 26th St 16th St
<u>address</u> - Hoad	3368 Johnson Dr Gulfport, MS 39501- Cardinal Monterey Dr Castille	Harrison St Jackson St Monroe St Jefferson St Dr John Hill Bl John Hill Bl John Hill Bl John St John St	Blvd Bulfport-Biloxi Blvd Blvd 37th St 2 St 5 St 5 St 7 St 7	47th St 47th St 45th St 45th St 98 <sup>10</sup> 40th St Cor 35th St Park St 251 26 <sup>th</sup> S1- 51
	3368 Johnson Dr Gulfport, MS 39501- Cardinal Monterey Dr Castille	Harrison St Jackson St John O Adams Madison St John Hill Bl John Hill Bl John Hill Bl John Hill Bl John Hill Bl John St John St	N St Blvd Bulfport-Biloxi Rgnl Vd 37th St & St 3368 John 25th St 25th 17 25th St 23rd St Railload St Railload St	47th St 47th St 45th St 45th St 9 <sup>30</sup> 40th St Cor 35th St Park St 16th St 40th St 251 26th St 16th St 251 26th St 16th St 251 26th St 16th St 251 26th St 16th St 26th St 16th St

1

#### BRICKYARD BAYOU DRAINAGE IMPROVEMENT STUDY prepared for THE CITY OF GULFPORT, MISSISSIPPI

#### INTRODUCTION

Brown & Mitchell, Inc., was retained by the City of Gulfport, Mississippi, in May 1993 to investigate and recommend solutions to drainage problems on Brickyard Bayou, between Bernard Bayou and 30th Avenue. The study reach was later reduced to cover only the area between Courthouse Road and 28th Street, as most of the flooding and the causes of the flooding are located within this reach. This report presents the results of the study and includes hydraulic calculations, cost estimates, and recommendations for making drainage improvements.

Brickyard Bayou originates in Southwest Gulfport near the U.S. Naval Reservation, approximately 4000 feet north of the Gulf, and flows northeastward generally parallel to the beach for a distance of 6.65 miles to its entrace to Bernard Bayou 9000 feet north of the Gulf. The drainage area at the mouth is 6.09 square miles. Almost all of the Brickyard Bayou channel and adjacent floodplain has been cleared of vegetation and is maintained in a clean condition between Bernard Bayou and Courthouse Road. Between Courthouse Road and 28th Street, the channel down to normal low water elevation and almost all of the adjacent floodplain is heavily vegetated with trees and brush, except for the cleared airport area between Hewes Avenue and Strawberry Road.

The U.S. Army Corps of Engineers, Mobile District, completed a Section 205 Initial Appraisal Report for flood control on Brickyard Bayou in April, 1986. The study area consisted of a 4.2 mile reach of stream beginning at Mill Road and extending upstream to U.S. Highway 49. This study was undertaken soon after the major storm of July 5-6, 1985, which produced 9.8 inches of rainfall within a 24-hour period and flooded approximately 180 houses in Gulfport. Most of these houses were flooded by Brickyard Bayou. The Gulfport Engineering Department recovered high water elevations of 10.73 feet from the foundation of the house at 3317 Jeffrey Circle and 11.14 feet from a small building at the north end of Brookwood Avenue following this flood. A total of 103 structures located between 8th Avenue and 28th Street were reported to have been flooded. No other serious flooding was reported in the study area.

The Corps of Engineers considered several alternative plans for flood damage reduction and selected clearing and snagging of the channel between Courthouse Road and 28th Street as the most practical alternative. The estimated total project first cost was \$356,000 and the estimated annual cost was \$34,200. The estimated total average annual flood damages under existing conditions were \$25,200. Based on these figures, the Corps of Engineers found that a practical and economically feasible plan for flood protection on Brickyard Bayou could not be implemented at that time.

The Corps of Engineers is now preparing a Section 205 Reconnaissance Report for flood control in Hancock, Harrison, and Jackson Counties. This report should be completed in late 1994 or early 1995, and will include an updated study on Brickyard Bayou. If the Corps finds an economically feasible flood control method for Brickyard Bayou as a result of this study, a more detailed study will be made. This more detailed study will take about one year to complete.

Gee & Jenson, Engineers, Architects, Planners, Inc., completed a flood insurance study for the City of Gulfport on July 4, 1988. This report presented a Brickyard Bayou Hydrologic Analysis and flood profiles extending from Bernard Bayou to 24th Avenue.

The City of Gulfport Engineering and Public Works Departments provided files for use that included July 5, 1985, flood high water mark locations and elevations and property ownership maps along Brickyard Bayou.

#### HYDROLOGIC ANALYSIS

The 1991 U.S. Geological Report "Flood Characteristics of Mississippi Streams," prepared in cooperation with the Mississippi Department of Transportation, was used to determine peak discharge - flood frequency relationships for Brickyard Bayou. This report shows the coastal region to be in Flood-Frequency Region 1 (Coastal Plains Upland), but neither the Mississippi Department of Transportation nor the U.S. Geological survey consider the regional flood-frequency equations developed for Region 1 to be fully representative of the flat coastal region of the State extending roughly 20 miles inland from the Gulf of Mexico. The flood characteristics of the coastal streams lie somewhere between the characteristics of those in Region 1 and those in the flatter Region 3 (Delta Area).

The median slope of streams used to develop the equations in Region 1 was 10.2 feet per mile and the median slope used to develop the equations in Region 3 was 1.0 foot per mile (see Table 5 on page 38 of "Flood Characteristics of Mississippi Streams"). The slope (as defined in "Flood Characteristics of Mississippi Streams") of Brickyard Bayou in the study reach is approximately 6 feet per mile.

Based on this slope comparison, the peak discharge - flood frequency relationship for Brickyard Bayou was determined by averaging the peak discharges computed using equations developed for Region 1 with the peak discharges computed using equations developed for Region 3. This peak discharge - flood frequency relationship is shown in Table 1.

The Brickyard Bayou peak discharge - flood frequency relationship developed as discussed above was adjusted for effects of urbanization by using the seven-parameter equations developed by V. B. Sauer and others, as presented in "Flood Characteristics of Urban Watersheds in the United States: U.S. Geological Survey Water Supply 2207" and discussed in the report "Flood Characteristics of Mississippi Streams". This method of adjusting flood-frequency equations for the effects of urbanization considers the percentage of the drainage basin occupied by impervious surfaces, such as houses, buildings, streets, and parking lots, and a basin development factor which is determined by considering the following parameters:

- 1. Percentage of main drainage channels and principal tributaries within the basin that have been improved by straightening, enlarging, deepening, and clearing.
- 2. Percentage of main drainage channels and principal tributaries within the basin that have been lined with an impervious material.
- 3. Percentage of secondary tributaries within the basin that consist of storm sewers or storm drains.
- 4. Percentage of the basin that is covered by residential, commercial, and/or industrial development having streets and highways constructed with curb and gutter and storm sewers.

Brickyard Bayou peak discharge - flood frequency relationship adjusted for urbanization is also shown in Table 1.

#### HYDRAULIC ANALYSIS

Flood profiles were computed along Brickyard Bayou from Courthouse Road to 28th Street using the U.S. Army Corps of Engineers Hydrologic Engineering Center (HEC-2) Water-Surface Profiles computer program.

Brickyard Bayou cross-sections taken at 11 locations from the City of Gulfport contour maps (developed from 1979 aerial photographs) were compared with cross-sections surveyed at the same locations. This comparison showed that the cross-sections taken from the contour maps were not accurate enough for flood profile calculations. Therefore, 29 additional cross-sections (for a total of 40) were surveyed between Courthouse Road and 28th Street.

Roughness coefficients (Mannings "n") used in the hydraulic calculations were assigned along the cross-sections based on field observations. The main channel n values vary from 0.04 to 0.08, and floodplain n values vary from 0.04 to 0.250.

The starting water surface elevations at the downstream side of Courthouse Road used in the profile calculations were determined from a stage-discharge relation developed from flood profile elevations and corresponding discharges given in the City of Gulfport Flood Insurance Study. The computed profiles are shown on the drawing entitled "Brickyard Bayou Flood Profiles". Computed 100-year and 25-year flood profiles with existing channel and floodplain conditions are shown along with a 25-year flood profile calculated with a channel n value of 0.03 (estimated n value with one year growth after clearing and snagging) and a channel n value of 0.04 (estimated n value with 2 to 3 year growth after clearing and snagging).

The profile calculations show that clearing and snagging will lower a 25-year flood at Eighth Avenue 2.2 feet with n=0.03 and 1.3 feet with n=0.04.

At 28th Street, clearing and snagging will lower a 25-year flood by 3.1 feet with n=0.03 and 2.0 feet with n=0.04.

The most flood prone house on the Brickyard Bayou floodplain is at 3368 Johnson Circle with a floor elevation of 10.61. This house is plotted at Station 15730 on the Brickyard Bayou flood profiles. The Brickyard Bayou flood of July 5, 1985, crested at an elevation of 11.14 feet near this location. The following flood elevations were computed for this house location:

Flood	Computed Stage at 3368 Johnson Circle			
100-Year (existing conditions)	13.55'			
25-Year (existing conditions)	11.98' 1.37' above floor			
10-Year (existing conditions)	11.06'			
25-Year (n=0.04)	10.44' 0.17' below floor			
25-Year (n=0.03)	9.45' 1.16' below floor			

The most severe street flooding on the Brickyard Bayou floodplain occurs on Johnson Circle in Bayou View West Subdivision. The profile of Johnson Circle is plotted on the "Brickyard Bayou Flood Profiles." These profiles show that the depth of a 25-year flood with existing channel conditions at the west end of Johnson Circle is 3.5 feet. The 25-year flood depth would be 1 foot with the channel n value reduced to 0.03 and 2 feet with the channel n value reduced to 0.04.

#### CHANNEL IMPROVEMENT ALTERNATIVES

Three channel improvement alternatives for reducing flooding on Brickyard Bayou were evaluated. These alternatives are as follows:

# Alternative No. 1 - Clear and Snag Channel from Courthouse Road to near 28th Street (except for already clean airport area between Hewes Avenue and Strawberry Road).

As discussed in the previous section, "Hydraulic Analysis", house flooding at a 25-year flood level would be eliminated by clearing and snagging, if the channel was maintained to keep the roughness coefficient below about 0.04. Streets in the west part of Bayou View West Subdivision would still flood to a depth of about 2 feet with channel n values of 0.04. Elimination of street flooding at the 25-year flood level would require channel improvements in addition to channel cleaning.

The total cost estimate for this project is \$600,000 and a breakdown of the cost estimate of Alternate No. 1 is given in Table No. 2.

Alternate No. 2: Earthen channel widening from Washington Avenue to near 28th Street and clearing and snagging of existing channel from Washington Avenue down to Courthouse Road.

Both house flooding and street flooding along Brickyard Bayou from a 25-year flood could be eliminated by clearing and snagging the existing channel from Courthouse Road to Washington Avenue and by increasing the size of the earthen channel from Washington Avenue to 28th Street. The required bottom width of the improved channel would vary from 55 feet at Washington Avenue to 40 feet at 28th Street. The depth would be about 9 feet and the sides would be sloped back on a 3 horizontal to 1 vertical slope. A channel roughness coefficient of 0.04 was used to determine the above required channel sizes.

The total cost estimate for this project is \$1,190,000 and a breakdown of the cost estimate of Alternate No. 2 is given in Table No. 3.

<u>Alternate No. 3: Concrete paved channel from Washington Avenue to near 28th Street and clearing and snagging of existing channel from Washington Avenue down to Courthouse Road.</u>

A relatively maintenance free alternative for eliminating both house and street flooding along Brickyard Bayou at the 25-year flood level is concrete paving the channel from Washington Avenue to near 28th Street and clearing and snagging the existing channel from Courthouse Road to Washington Avenue. The required bottom width of the paved channel would vary from 20 feet at Washington Avenue to 15 feet at 28th Street. The depth would be about 9 feet and the side slopes 2 horizontal and 1 vertical.

The total cost estimate for this project is \$5,365,000 and a breakdown of the cost estimate of Alternate No. 3 is given in Table No. 4.

#### CONSTRUCTION AND MAINTENANCE ROADWAY

Brickyard Bayou water depth between Courthouse Road and Hewes Avenue may be sufficient for clearing and snagging operations to be conducted from within the channel banks and construction of a roadway along the channel may not be required in this area. Upstream from Strawberry Road a construction roadway will probably be required. This roadway could be either a temporary roadway constructed to meet minimum requirements for construction operations, or it could be a well graded, aggregate surfaced, permanent maintenance roadway.

A roadway would not be needed in a 900 foot reach east of Washington Avenue where Canal Street is adjacent and parallel to Brickyard Bayou and in the airport area between Hewes Avenue and Strawberry Road.

The best roadway locations appear to be as follows:

- 1. Courthouse Road to 900 feet east of Washington Avenue The roadway should be on the south bank of Brickyard Bayou.
- 2. Washington Avenue to Hewes Avenue Roadway along south bank.
- 3. Strawberry Road to 34th Street Roadway along north bank.
- 4. 34th Street to 8th Avenue Roadway along south bank.
- 5. 8th Avenue to west side of Bayou View West Subdivision Limited space for construction of roadway in this area because of development on both sides of Brickyard Bayou. The best location is probably along the north bank through Bayou View West Subdivision.
- 6. Between west side of Bayou View West Subdivision and about 400 feet north of 28th Street Roadway along north bank.
- 7. Between 400 feet north of 28th Street and 28th Street Roadway along east bank of Brickyard Bayou.

Cost estimates for both a temporary roadway and permanent roadway are shown in Table No. 5.

				Peak Discharge (cfs)	large (cfs)		
			Rural			Urbanized	
Location	(Sq Mile)	10-Year	25-Year	100-Year	10-Year	25-Year	100-Year
Courthouse Road	5.6	1020	1250	1630	1740	2090	2860
Hewes Avenue	4.5	930	1150	1520	1430	1720	2430
8th Avenue	3.3	800	1000	1300	1880	1480	2010
28th Street	2.3	680	850	1120	1040	1260	1660

TABLE 1 - BRICKYARD BAYOU PEAK DISCHARGE - FLOOD FREQUENCY RELATION

## Table No. 2

.

#### Cost Estimate

Channel Improvement Alternative No. 1 Clearing and Snagging Courthouse Road to 28th Street (Except for already clean Airport Area between Hewes Avenue and Strawberry Road) (Temporary Roadway)

Item #	Description	Quantity	Unit	Unit Price		Ez	xtension
1	Clearing and Snagging	12,000	LF	\$	20	\$	240,000
2	Fence Removal & Replacement	3,000	LF	\$	10	\$	30,000
3	Clearing and Grubbing	10	AC	\$	3,500	\$	35,000
4	Culvert Pipe	1,000	LF	\$	40	\$	40,000
5	Grading	11,000	LF	\$	1	\$	11,000
6	Geotextile Fabric	3,000	SY	\$	2	\$	6,000
7	Select Fill	2,000	CY	\$	10	\$	20,000
8	Seeding	·× 10	AC	\$	2,000	\$	20,000
9	Rip Rap	800	CY	\$	50	\$	40,000

Estimated Total Construction Cost \$ 442,000

Contingency (10%) <u>\$ 43,000</u>

Sub-Total \$ 485,000

 Surveying
 40,000

 Engineering (7%)
 35,000

 Inspection
 40,000

TOTAL ESTIMATED PROJECT COST \$ 600,000

### Table No. 3

#### Cost Estimate Channel Improvement Alternative No. 2 Clearing and Snagging Courthouse Road to Washington Avenue Earthen Channel Widening Washington Avenue to 28th Street (Temporary Roadway)

Item #	Description	Quantity	Unit	Un	Unit Price		tension
1	Clearing and Snagging	2,700	LF	\$	20	\$	54,000
2	Channel Excavation	100,000	CY	\$	4	\$	400,000
3	Seeding	28	AC	\$	2,000	\$	56,000
4	Erosion Control Fabric	80,000	SY	\$	1.50	\$	120,000
5	Clearing and Grubbing	30	AC	\$	3,500	\$	105,000
6	Culvert Pipe	1,000	LF	\$	40	\$	40,000
7	Grading	11,000	CY	\$	1	\$	11,000
8	Geotextile Fabric	3,000	SY	\$	2	\$	6,000
9	Select Fill	2,000	CY	\$	10	\$	20,000
10	Fence Removal & Replacement	3,000	LF	\$	10	\$	30,000
11	Rip Rap	800	CY	\$	50	\$	40,000

- Estimated Total Construction Cost \$ 882,000
  - Contingency (10%) <u>\$</u> 88,000
    - Sub-Total \$ 970,000
    - Surveying 80,000 Engineering (6%) 60,000 Inspection 80,000

\$1,190,000 TOTAL ESTIMATED PROJECT COST

#### Table No. 4

#### Cost Estimate Channel Improvement Alternative No. 3 Clearing and Snagging Courthouse Road to Washington Avenue Concrete Paved Channel Washington Avenue to 28th Street (Temporary Roadway)

Item #	Description	Quantity	Unit	Un	it Price	E	ktension
1	Clearing and Snagging	2,700	LF	\$	20	\$	54,000
2	Concrete Channel Pavement	8,400	CY	\$	300	\$2	2,520,000
3	Removal of Unsuitable Mtls	30,000	CY	\$	8	\$	240,000
4	Select Fill	130,000	CY	\$	10	\$1	,300,000
5	Fence Removal & Replacement	3,000	LF	\$	10	\$	30,000
6	Clearing and Grubbing	30	AC	\$	3,500	\$	105,000
7	Seeding	12	AC	\$	2,000	\$	24,000
8	Erosion Control Fabric	11,000	CY	\$	1.50	\$	16,500
9	Culvert Pipe	1,000	CY	\$	40	\$	40,000
10	Grading	11,000	LF	\$	1	\$	11,000
11	Geotextile Fabric	3,000	SY	\$	2	\$	6,000
12	Rip Rap	800	CY	\$	50	\$	40,000

Estimated Total Construction Cost \$4,386,000

Contingency (10%) <u>\$ 438,000</u>

Sub-Total \$4,824,000

 Surveying
 100,000

 Engineering (5%)
 240,000

 Inspection
 100,000

TOTAL ESTIMATED PROJECT COST \$5,365,000

## Table No. 5 Cost Estimate

#### Temporary Construction Roadway

Item #	Description	Quantity	Unit	Uni	Unit Price		tension
1	Clearing and Grubbing	10	AC	\$	3,500	\$	35,000
2	Fence Removal & Replacement	3,000	LF	\$	10	\$	30,000
3	Culvert Pipe	1,000	LF	\$	40	\$	40,000
4	Grading	11,000	LF	\$	1	\$	11,000
5	Geotextile Fabric	3,000	SY	\$	2	\$	6,000
6	Select Fill	2,000	CY	\$	10	\$	20,000
7	Seeding	10	AC	\$	2,000	\$	20,000

Estimated Total Construction Cost \$ 162,000

# Permanent Roadway

Item #	Description	Quantity	Unit	Un	Unit Price		tension
1	Clearing and Grubbing	10	AC	\$	3,500	\$	35,000
2	Fence Removal & Replacement	3,000	LF	\$	10	\$	30,000
3	Culvert Pipe	1,000	LF	\$	40	\$	40,000
4	Grading	11,000	LF	\$	2	\$	22,000
5	Removal of Unsuitable Mtls	4,000	CY	\$	8	\$	32,000
6	Select Fill	5,000	CY	\$	10	\$	50,000
-7	Geotextile Fabric	20,000	SY	\$	2	\$	40,000
8	Crushed Limestone	12,000	SY	\$	5.50	\$	66,000
9	Seeding	6	AC	\$	2,000	\$	12,000

Estimated Total Construction Cost \$ 327,000

#### DRAINAGE IMPROVEMENT RECOMMENDATIONS

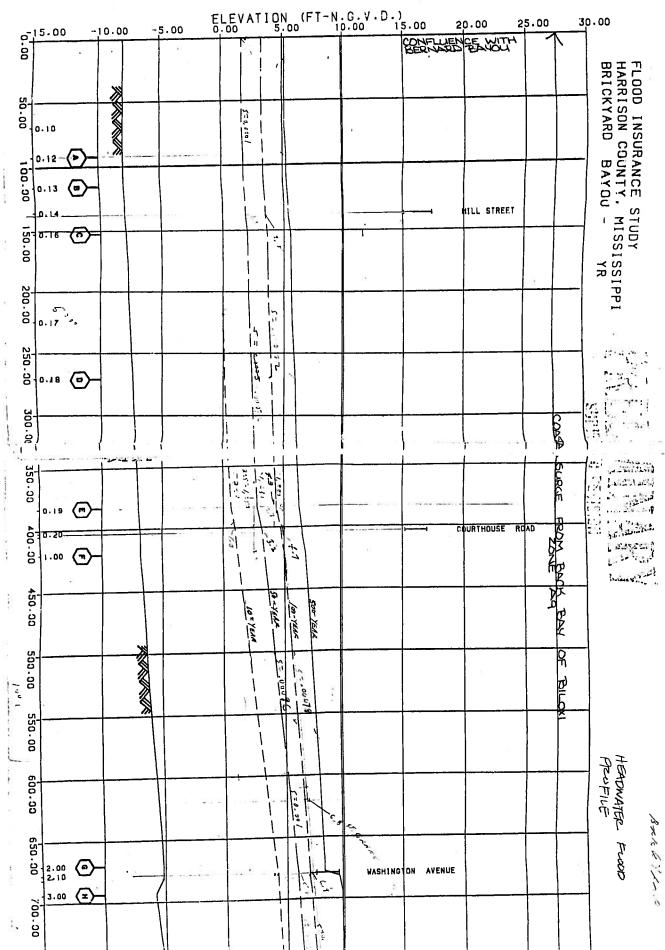
Alternate No. 1, clearing and snagging of channel between Courthouse Road and Hewes Avenue and between Strawberry Road and 28th Street, is the recommended first phase method of drainage improvement for Brickyard Bayou.

A 30 foot wide permanent easement should be acquired along one side of the channel to provide access for clearing and snagging operations and for future channel maintenance. Within this easement the contractor should, at his expense, construct the minimum roadway required to conduct the clearing and snagging operations.

Easements will be required on approximately 67 parcels if the roadway is constructed through Bayou View West Subdivision. About 43 easements will be required if the roadway is constructed along the south bank of Brickyard Bayou across from Bayou View West Subdivision.

On an overall basis, we recommend the following program to solve short term and long term flooding problems in the Brickyard Bayou drainage basin:

- (1) Clearing and Snagging
- (2) Concrete channel improvements in phases from downstream to upstream with available funds (i.e., \$1,250,000/year will complete the concrete channel improvements in approximately four (4) years).



October 4, 2003

Walter Thomas 13232 Dedeaux RD. Gulfport, MS 39503

Mississippi Department of Environmental Quality P. O. Box 10385 Jackson, MS 39289-0385

UCT 1 0 2003

RE: Comments from public hearing 9/30/03 W. C. Fore Mining Permit

Enclosed is a copy of the videotape that was requested at the hearing be made part of the minutes.

The permit being requested by W.C. Fore Trucking should not be granted as noted in my comments at the hearing. I live near a dirt pit located three blocks from my residence. I have visited my with neighbors who live much closer to the pit, and they constantly complain about Fore Trucking Company vehicles speeding along the streets and the amount of dust they create, have all but destroyed their quality of life and safety.

Vehicles travel this road daily, (see enclosed photo) from early morning to late evening. The neighbors feel helpless to stop the problem because neither the city nor Mr. Fore will control the situation.

At another inactive pit, there is a lot of trash and a dangerous situation for residents. (see enclosed photo) This pit is within 50 feet of a large residential subdivision, and is a breeding area for mosquitoes that might carry the West Nile virus. To allow the situation that exists in the Orange Grove area to be created in the North Gulfport Community, a community already stressed with problems such as flooding, drainage, traffic, safety, and sewer overflow, should not happen.

I recommend the commission visits these areas and observe the current sites being mined, and those proposed to be mined believe they would come to the conclusion that the permit should be denied.

Respectfully. alter Chomas, Jr.

Enclosures

Cc: Ella Holmes-Hines Councilwoman, Ward Three

> Frances Fredericks Representative, District 119

Deborah Dawkins Senator, District 48





October 3, 2003

Mississippi Department of Environmental Quality P. O. Box 10385 Jackson, MS 39289-0385

To whom it may concern:

Upon attending a meeting on September 30, 2003 at 28<sup>th</sup> Street Elementary School, I would like to submit my comments at this time. To have a lake built-in this residential area in my opinion would be inhumane. The fact of the matter is this residential area is considered a flood zone. It does not take a rocket scientist or genius to make this evaluation. In my understanding an evaluation of the residents quality of life, the community health, nor the safety of our children were ever considered. Are we part of the Mississippi Gulf Coast or not? In your deliberation please know that the project is not needed or wanted.

Sinderely. MD and

Mary Dallas Tillis

m.	EC	EI	VE	M				
Ĩ	OCT	15	2003	IJ				
	A							
	MDEQ							

Mississippi Department of Environmental Quality P.O. Box 10385 Jackson, MS 39289-0385

To the office of Pollution Control,

I am writing this letter to go on record that I am opposed to the Herald Project Mr. W.C Fore of Gulfport propose to build north of 33rd. Street and east of 34th. Ave. I am a resident of this area and a member of the Greater Mt. Rest Baptist Church which is located directly across the street from the proposed site. Not only will this project be sitting in my church's front door, but it poses a danger and an eye sore to our community. The City of Gulfport is broke, by its own admission, so there will be no funds for up keep. But the worst of all, this project will be a danger and a health risk to this community.

The vast amount of dust the excavating will cause will aggravate respiratory problems in the area. The two million gallons of water it will produce everyday will add more flooding to an already flood prone area. And most of all, there will be no safety measures to a community filled with children who will view this 25 ft. deep pond, lake, or pit, the excavating will leave, as a place to have fun. Possibly causing many drowning deaths. Would you want this on your conscience?

I appeal to you, please deny this permit for the Herald Project.

Sincerely,

ethe

In.	E	C	E	[]	$\mathbb{V}$	E	$\mathbb{D}$
IM	(	)CT	1	5	200	3	IJ
			•	5	00	9	
			VID	E	Q		

Mississippi Department of Environmental Quality P.O. Box 10385 Jackson, MS 39289-0385

To the office of Pollution Control,

I am writing this letter to go on record that I am opposed to the Herald Project Mr. W.C Fore of Gulfport propose to build north of 33rd. Street and east of 34th. Ave. I am a resident of this area and a member of the Greater Mt. Rest Baptist Church which is located directly across the street from the proposed site. Not only will this project be sitting in my church's front door, but it poses a danger and an eye sore to our community. The City of Gulfport is broke, by its own admission, so there will be no funds for up keep. But the worst of all, this project will be a danger and a health risk to this community.

The vast amount of dust the excavating will cause will aggravate respiratory problems in the area. The two million gallons of water it will produce everyday will add more flooding to an already flood prone area. And most of all, there will be no safely measures to a community filled with children who will view this 25 ft. deep pond, lake, or pit, the excavating will leave, as a place to have fun. Possibly causing many drowning deaths. Would you want this on your conscience?

I appeal to you, please deny this permit for the Herald Project.

Sincerely, Mayie Michell

	EC	EIVE	
M	ОСТ	1 5 <b>2003</b>	٦IJ
		<b>IDEQ</b>	

Mississippi Department of Environmental Quality P.O. Box 10385 Jackson, MS 39289-0385

To the office of Pollution Control,

I am writing this letter to go on record that I am opposed to the Herald Project Mr. W.C Fore of Gulfport propose to build north of 33rd. Street and east of 34th. Ave. I am a resident of this area and a member of the Greater Mt. Rest Baptist Church which is located directly across the street from the proposed site. Not only will this project be sitting in my church's front door, but it poses a danger and an eye sore to our community. The City of Gulfport is broke, by its own admission, so there will be no funds for up keep. But the worst of all, this project will be a danger and a health risk to this community.

The vast amount of dust the excavating will cause will aggravate respiratory problems in the area. The two million gallons of water it will produce everyday will add more flooding to an already flood prone area. And most of all, there will be no safety measures to a community filled with children who will view this 25 ft. deep pond, lake, or pit, the excavating will leave, as a place to have fun. Possibly causing many drowning deaths. Would you want this on your conscience?

I appeal to you, please deny this permit for the Herald Project.

Sincerely, R. V. M. C. Miskell

	E	C	E		$\mathbb{V}$	E	M	
M	(	CT	1	5	200	3	U	
		501	1	5	200	J		
	MDEQ							

Mississippi Department of Environmental Quality P.O. Box 10385 Jackson, MS 39289-0385

Dear Broad of Pollution Control,

I am strongly opposed to the Herald Project Mr. W.C. Fore is trying to get a permit to build on his property north of 33rd. Street and east of 34th. Ave.

I am a member of the Greater Mt. Rest Baptist Church which is located across the street from this property. This project will be a blight to this community as well as an eye sore that sits in my church's front door. The noise from all the trucks would be so loud that we could not conduct services. The small city streets in the area would be impassable because the large dump trucks will have torn them up. The enormous amount of dust the excavating will produce will make it impossible to breath. The two million gallons of water being pumped out everyday will produce more flooding in an already flood prone area with poor drainage. The crime would increase because the site would not be protected by the City of Gulfport because they have no funds. And the most tragic of all, many children and possibly some adults lives would be lost from drowning, West Nile disease from standing water, and death due to respiratory problems from all the dust.

Please deny the permit to allow Mr. Fore to move forward with this project.

Sincereis, LAR HOW

D.	E	C	E	]	$\mathbb{V}$	E	M
M	(	)CT	1	5	200	3	
MDEQ							

Mississippi Department of Environmental Quality P.O. Box 10385 Jackson, MS 39289-0385

Dear Broad of Pollution Control,

I am strongly opposed to the Herald Project Mr. W.C. Fore is trying to get a permit to build on his property north of 33rd. Street and east of 34th. Ave.

I am a member of the Greater Mt. Rest Baptist Church which is located across the street from this property. This project will be a blight to this community as well as an eye sore that sits in my church's front door. The noise from all the trucks would be so loud that we could not conduct services. The small city streets in the area would be impassable because the large dump trucks will have torn them up. The enormous amount of dust the excavating will produce will make it impossible to breath. The two million gallons of water being pumped out everyday will produce more flooding in an already flood prone area with poor drainage. The crime would increase because the site would not t be protected by the City of Gulfport because they have no funds. And the most tragic of all, many children and possibly some adults lives would be lost from drowning, West Nile disease from standing water, and death due to respiratory problems from all the dust.

Please deny the permit to allow Mr. Fore to move forward with this project.

Thank You.

Sincerely, Daned Murphy

	ECEIVE	M							
ĪŲ	OCT 1 5 2003								
	MDEO								
	MDEQ								

Mississippi Department of Environmental Quality P.O. Box 10385 Jackson, MS 39289-0385

Dear Broad of Pollution Control,

I am strongly opposed to the Herald Project Mr. W.C. Fore is trying to get a permit to build on his property north of 33rd. Street and east of 34th. Ave.

I am a member of the Greater Mt. Rest Baptist Church which is located across the street from this property. This project will be a blight to this community as well as an eye sore that sits in my church's front door. The noise from all the trucks would be so loud that we could not conduct services. The small city streets in the area would be impassable because the large dump trucks will have torn them up. The enormous amount of dust the excavating will produce will make it impossible to breath. The two million gallons of water being pumped out everyday will produce more flooding in an already flood prone area with poor drainage. The crime would increase because the site would not t be protected by the City of Gulfport because they have no funds. And the most tragic of all, many children and possibly some adults lives would be lost from drowning, West Nile disease from standing water, and death due to respiratory problems from all the dust.

Please deny the permit to allow Mr. Fore to move forward with this project.

Thank You.

Sincerely,

Steve B. Corbin



Mississippi Department of Environmental Quality P.O. Box 10385 Jackson, MS 39289-0385

Dear Broad of Pollution Control,

I am strongly opposed to the Herald Project Mr. W.C. Fore is trying to get a permit to build on his property north of 33rd. Street and east of 34th. Ave.

I am a member of the Greater Mt. Rest Baptist Church which is located across the street from this property. This project will be a blight to this community as well as an eye sore that sits in my church's front door. The noise from all the trucks would be so loud that we could not conduct services. The small city streets in the area would be impassable because the large dump trucks will have torn them up. The enormous amoun: of dust the excavating will produce will make it impossible to breath. The two million gallons of water being pumped out everyday will produce more flooding in an already flood prone area with poor drainage. The crime would increase because the site would nct be protected by the City of Gulfport because they have no funds. And the most tragic of all, many children and possibly some adults lives would be lost from drowning, West Nile disease from standing water, and death due to respiratory problems from all the dust.

Please deny the permit to allow Mr. Fore to move forward with this project.

Thank You.

Sincerely, Allene Murphy

		-	OCT 0 7 2003
	Page 1		A ALLER AND
1	MISSISSIPPI DEPARTMENT OF ENVIRONMENTAL QUALITY	1	and the state of t
2		$\begin{vmatrix} 1\\2 \end{vmatrix}$	these are draft permits and were created as a basis for the purpose of discussion and
3	HARRELD PIT	$\begin{vmatrix} 2\\ 3 \end{vmatrix}$	evaluation. This hearing follows a review by
4		4	staff engineers and geologists that has taken
5	PUBLIC HEARING	5	over six months.
6 7		6	
8			At the table with me tonight are
9		8	Mr. Billy Warden, Mr. Phil Bass, Ms. Michelle
10	Held at 7:00 p.m. on September 30, 2003, at	9	Vinson, Mr. Michael Bograd, and Mr. Roy Fur
11	28th Street Elementary School, 2810 34th		All of these staff members and a number of
12	Avenue, Gulfport, Mississippi 39501.	10	others that participate in the development of
13		11	these draft permits.
14		12	The decision in these matters
15	Representing the Mississippi Department of	13	will be made by the environmental quality
16	Environmental Quality: Jerry W. Cain	14	permit board. The permit board is created by
10	Billy Warden	15	Mississippi law for the purpose of issuing or
17	Michelle Vinson	16	denying under such conditions and limitations
• •	Phil Bass	17	as it may prescribe environmental protection
18	Michael Bograd	18	permits to control or prevent the release of
	Roy Furrh	19	contaminants into the air and waters of the
19		20	state.
20		21	None of us here are on the permit
21 22		22	board. We are the staff to the permit board.
22	Reported By: Huey L. Bang, RMR, CRR	23	The composition of the permit board is
	Reported by. They L. Bang, RMR, CRR	24	
		24	established by law. As I said, none of the
24		24 25	permit board members are here tonight, and I
24 25	Page 2	25	permit board members are here tonight, and I
24 25 1	MR. JERRY CAIN:	25	permit board members are here tonight, and I P can later this evening, if you care to,
24 25 1 2	MR. JERRY CAIN: Before we begin, I would like to	25 1 2	permit board members are here tonight, and I P can later this evening, if you care to, identify those positions that compose the
24 25 1	MR. JERRY CAIN: Before we begin, I would like to identify some elected officials that I	25 1 2 3	permit board members are here tonight, and I P can later this evening, if you care to, identify those positions that compose the permit board, but in an interest of time I
24 25 1 2 3 4	MR. JERRY CAIN: Before we begin, I would like to identify some elected officials that I recognize in the audience. Excuse me,	25 1 2 3 4	permit board members are here tonight, and I P can later this evening, if you care to, identify those positions that compose the permit board, but in an interest of time I think we will go on.
24 25 1 2 3 4 5	MR. JERRY CAIN: Before we begin, I would like to identify some elected officials that I recognize in the audience. Excuse me, Representative Frances Fredericks is here.	25 1 2 3 4 5	permit board members are here tonight, and I P can later this evening, if you care to, identify those positions that compose the permit board, but in an interest of time I think we will go on. As the hearing begins tonight,
24 25 1 2 3 4 5 6	MR. JERRY CAIN: Before we begin, I would like to identify some elected officials that I recognize in the audience. Excuse me, Representative Frances Fredericks is here. Councilwoman Ella Holmes-Hines. Senator	25 1 2 3 4 5 6	permit board members are here tonight, and I P can later this evening, if you care to, identify those positions that compose the permit board, but in an interest of time I think we will go on. As the hearing begins tonight, Mr. Warden of the pollution control staff will
24 25 1 2 3 4 5 6 7	MR. JERRY CAIN: Before we begin, I would like to identify some elected officials that I recognize in the audience. Excuse me, Representative Frances Fredericks is here. Councilwoman Ella Holmes-Hines. Senator Deborah Dawkins. And Chris LaGarde is here	25 1 2 3 4 5 6 7	permit board members are here tonight, and I P can later this evening, if you care to, identify those positions that compose the permit board, but in an interest of time I think we will go on. As the hearing begins tonight, Mr. Warden of the pollution control staff will briefly describe the draft permits. After Mr.
24 25 1 2 3 4 5 6 7 8	MR. JERRY CAIN: Before we begin, I would like to identify some elected officials that I recognize in the audience. Excuse me, Representative Frances Fredericks is here. Councilwoman Ella Holmes-Hines. Senator Deborah Dawkins. And Chris LaGarde is here representing Representative Taylor's office.	25 1 2 3 4 5 6 7 8	permit board members are here tonight, and I P can later this evening, if you care to, identify those positions that compose the permit board, but in an interest of time I think we will go on. As the hearing begins tonight, Mr. Warden of the pollution control staff will briefly describe the draft permits. After Mr. Warden's presentation we will then begin
24 25 1 2 3 4 5 6 7 8 9	MR. JERRY CAIN: Before we begin, I would like to identify some elected officials that I recognize in the audience. Excuse me, Representative Frances Fredericks is here. Councilwoman Ella Holmes-Hines. Senator Deborah Dawkins. And Chris LaGarde is here representing Representative Taylor's office. Whenever you do this, you always risk not	25 1 2 3 4 5 6 7 8 9	permit board members are here tonight, and I P can later this evening, if you care to, identify those positions that compose the permit board, but in an interest of time I think we will go on. As the hearing begins tonight, Mr. Warden of the pollution control staff will briefly describe the draft permits. After Mr. Warden's presentation we will then begin receiving comments.
24 25 1 2 3 4 5 6 7 8 9 10	MR. JERRY CAIN: Before we begin, I would like to identify some elected officials that I recognize in the audience. Excuse me, Representative Frances Fredericks is here. Councilwoman Ella Holmes-Hines. Senator Deborah Dawkins. And Chris LaGarde is here representing Representative Taylor's office. Whenever you do this, you always risk not seeing someone, so if I have overlooked someone	25 1 2 3 4 5 6 7 8 9 10	permit board members are here tonight, and I P can later this evening, if you care to, identify those positions that compose the permit board, but in an interest of time I think we will go on. As the hearing begins tonight, Mr. Warden of the pollution control staff will briefly describe the draft permits. After Mr. Warden's presentation we will then begin receiving comments. MR. BILLY WARDEN:
24 25 1 2 3 4 5 6 7 8 9 10 11	MR. JERRY CAIN: Before we begin, I would like to identify some elected officials that I recognize in the audience. Excuse me, Representative Frances Fredericks is here. Councilwoman Ella Holmes-Hines. Senator Deborah Dawkins. And Chris LaGarde is here representing Representative Taylor's office. Whenever you do this, you always risk not seeing someone, so if I have overlooked someone I will be happy to recognize you now. Okay.	25 1 2 3 4 5 6 7 8 9 10 11	permit board members are here tonight, and I P can later this evening, if you care to, identify those positions that compose the permit board, but in an interest of time I think we will go on. As the hearing begins tonight, Mr. Warden of the pollution control staff will briefly describe the draft permits. After Mr. Warden's presentation we will then begin receiving comments. MR. BILLY WARDEN: As Mr. Cain just mentioned, the
24 25 1 2 3 4 5 6 7 8 9 10 11 12	MR. JERRY CAIN: Before we begin, I would like to identify some elected officials that I recognize in the audience. Excuse me, Representative Frances Fredericks is here. Councilwoman Ella Holmes-Hines. Senator Deborah Dawkins. And Chris LaGarde is here representing Representative Taylor's office. Whenever you do this, you always risk not seeing someone, so if I have overlooked someone I will be happy to recognize you now. Okay. Thanks. Let's go ahead and get started.	25 1 2 3 4 5 6 7 8 9 10 11 12	permit board members are here tonight, and I P can later this evening, if you care to, identify those positions that compose the permit board, but in an interest of time I think we will go on. As the hearing begins tonight, Mr. Warden of the pollution control staff will briefly describe the draft permits. After Mr. Warden's presentation we will then begin receiving comments. MR. BILLY WARDEN: As Mr. Cain just mentioned, the purpose of this hearing is to take comments
24 25 1 2 3 4 5 6 7 8 9 10 11 12 13	MR. JERRY CAIN: Before we begin, I would like to identify some elected officials that I recognize in the audience. Excuse me, Representative Frances Fredericks is here. Councilwoman Ella Holmes-Hines. Senator Deborah Dawkins. And Chris LaGarde is here representing Representative Taylor's office. Whenever you do this, you always risk not seeing someone, so if I have overlooked someone I will be happy to recognize you now. Okay. Thanks. Let's go ahead and get started. Ladies and gentlemen, as I said,	25 1 2 3 4 5 6 7 8 9 10 11 12 13	permit board members are here tonight, and I P can later this evening, if you care to, identify those positions that compose the permit board, but in an interest of time I think we will go on. As the hearing begins tonight, Mr. Warden of the pollution control staff will briefly describe the draft permits. After Mr. Warden's presentation we will then begin receiving comments. MR. BILLY WARDEN: As Mr. Cain just mentioned, the purpose of this hearing is to take comments from the public regarding the permit
24 25 1 2 3 4 5 6 7 8 9 10 11 12 13 14	MR. JERRY CAIN: Before we begin, I would like to identify some elected officials that I recognize in the audience. Excuse me, Representative Frances Fredericks is here. Councilwoman Ella Holmes-Hines. Senator Deborah Dawkins. And Chris LaGarde is here representing Representative Taylor's office. Whenever you do this, you always risk not seeing someone, so if I have overlooked someone I will be happy to recognize you now. Okay. Thanks. Let's go ahead and get started. Ladies and gentlemen, as I said, I am ready to begin this hearing. I am Jerry	25 1 2 3 4 5 6 7 8 9 10 11 12 13 14	permit board members are here tonight, and I P can later this evening, if you care to, identify those positions that compose the permit board, but in an interest of time I think we will go on. As the hearing begins tonight, Mr. Warden of the pollution control staff will briefly describe the draft permits. After Mr. Warden's presentation we will then begin receiving comments. MR. BILLY WARDEN: As Mr. Cain just mentioned, the purpose of this hearing is to take comments from the public regarding the permit application submitted by W.C. Fore Trucking,
24 25 1 2 3 4 5 6 7 8 9 10 11 12 13 14 15	MR. JERRY CAIN: Before we begin, I would like to identify some elected officials that I recognize in the audience. Excuse me, Representative Frances Fredericks is here. Councilwoman Ella Holmes-Hines. Senator Deborah Dawkins. And Chris LaGarde is here representing Representative Taylor's office. Whenever you do this, you always risk not seeing someone, so if I have overlooked someone I will be happy to recognize you now. Okay. Thanks. Let's go ahead and get started. Ladies and gentlemen, as I said, I am ready to begin this hearing. I am Jerry Cain, the head of the environmental permits	25 1 2 3 4 5 6 7 8 9 10 11 12 13 14 15	permit board members are here tonight, and I P can later this evening, if you care to, identify those positions that compose the permit board, but in an interest of time I think we will go on. As the hearing begins tonight, Mr. Warden of the pollution control staff will briefly describe the draft permits. After Mr. Warden's presentation we will then begin receiving comments. MR. BILLY WARDEN: As Mr. Cain just mentioned, the purpose of this hearing is to take comments from the public regarding the permit application submitted by W.C. Fore Trucking, Incorporated regarding a proposed mining
24 25 1 2 3 4 5 6 7 8 9 10 11 12 13 14 15 16	MR. JERRY CAIN: Before we begin, I would like to identify some elected officials that I recognize in the audience. Excuse me, Representative Frances Fredericks is here. Councilwoman Ella Holmes-Hines. Senator Deborah Dawkins. And Chris LaGarde is here representing Representative Taylor's office. Whenever you do this, you always risk not seeing someone, so if I have overlooked someone I will be happy to recognize you now. Okay. Thanks. Let's go ahead and get started. Ladies and gentlemen, as I said, I am ready to begin this hearing. I am Jerry Cain, the head of the environmental permits division of the state pollution control office.	25 1 2 3 4 5 6 7 8 9 10 11 12 13 14 15 16	permit board members are here tonight, and I P can later this evening, if you care to, identify those positions that compose the permit board, but in an interest of time I think we will go on. As the hearing begins tonight, Mr. Warden of the pollution control staff will briefly describe the draft permits. After Mr. Warden's presentation we will then begin receiving comments. MR. BILLY WARDEN: As Mr. Cain just mentioned, the purpose of this hearing is to take comments from the public regarding the permit application submitted by W.C. Fore Trucking, Incorporated regarding a proposed mining project. The proposed project is located in
24 25 1 2 3 4 5 6 7 8 9 10 11 12 13 14 15 16 17	MR. JERRY CAIN: Before we begin, I would like to identify some elected officials that I recognize in the audience. Excuse me, Representative Frances Fredericks is here. Councilwoman Ella Holmes-Hines. Senator Deborah Dawkins. And Chris LaGarde is here representing Representative Taylor's office. Whenever you do this, you always risk not seeing someone, so if I have overlooked someone I will be happy to recognize you now. Okay. Thanks. Let's go ahead and get started. Ladies and gentlemen, as I said, I am ready to begin this hearing. I am Jerry Cain, the head of the environmental permits division of the state pollution control office. This hearing by the State Department of	25 1 2 3 4 5 6 7 8 9 10 11 12 13 14 15 16 17	P can later this evening, if you care to, identify those positions that compose the permit board, but in an interest of time I think we will go on. As the hearing begins tonight, Mr. Warden of the pollution control staff will briefly describe the draft permits. After Mr. Warden's presentation we will then begin receiving comments. MR. BILLY WARDEN: As Mr. Cain just mentioned, the purpose of this hearing is to take comments from the public regarding the permit application submitted by W.C. Fore Trucking, Incorporated regarding a proposed mining project. The proposed project is located in Gulfport near the intersection of 33rd Street
24 25 1 2 3 4 5 6 7 8 9 10 11 12 13 14 15 16 17 18	MR. JERRY CAIN: Before we begin, I would like to identify some elected officials that I recognize in the audience. Excuse me, Representative Frances Fredericks is here. Councilwoman Ella Holmes-Hines. Senator Deborah Dawkins. And Chris LaGarde is here representing Representative Taylor's office. Whenever you do this, you always risk not seeing someone, so if I have overlooked someone I will be happy to recognize you now. Okay. Thanks. Let's go ahead and get started. Ladies and gentlemen, as I said, I am ready to begin this hearing. I am Jerry Cain, the head of the environmental permits division of the state pollution control office. This hearing by the State Department of Environmental Quality regards the proposed	25 1 2 3 4 5 6 7 8 9 10 11 12 13 14 15 16 17 18	P can later this evening, if you care to, identify those positions that compose the permit board, but in an interest of time I think we will go on. As the hearing begins tonight, Mr. Warden of the pollution control staff will briefly describe the draft permits. After Mr. Warden's presentation we will then begin receiving comments. MR. BILLY WARDEN: As Mr. Cain just mentioned, the purpose of this hearing is to take comments from the public regarding the permit application submitted by W.C. Fore Trucking, Incorporated regarding a proposed mining project. The proposed project is located in Gulfport near the intersection of 33rd Street and 34th Avenue and it's referred to as the
24 25 1 2 3 4 5 6 7 8 9 10 11 12 13 14 15 16 17 18 19	MR. JERRY CAIN: Before we begin, I would like to identify some elected officials that I recognize in the audience. Excuse me, Representative Frances Fredericks is here. Councilwoman Ella Holmes-Hines. Senator Deborah Dawkins. And Chris LaGarde is here representing Representative Taylor's office. Whenever you do this, you always risk not seeing someone, so if I have overlooked someone I will be happy to recognize you now. Okay. Thanks. Let's go ahead and get started. Ladies and gentlemen, as I said, I am ready to begin this hearing. I am Jerry Cain, the head of the environmental permits division of the state pollution control office. This hearing by the State Department of Environmental Quality regards the proposed issuance of a wastewater discharge permit and	25 1 2 3 4 5 6 7 8 9 10 11 12 13 14 15 16 17 18 19	Permit board members are here tonight, and I Permit board members are here tonight, and I Permit board, but in an interest of time I think we will go on. As the hearing begins tonight, Mr. Warden of the pollution control staff will briefly describe the draft permits. After Mr. Warden's presentation we will then begin receiving comments. MR. BILLY WARDEN: As Mr. Cain just mentioned, the purpose of this hearing is to take comments from the public regarding the permit application submitted by W.C. Fore Trucking, Incorporated regarding a proposed mining project. The proposed project is located in Gulfport near the intersection of 33rd Street and 34th Avenue and it's referred to as the Harreld Pit.
24 25 1 2 3 4 5 6 7 8 9 10 11 12 13 14 15 16 17 18 19 20	MR. JERRY CAIN: Before we begin, I would like to identify some elected officials that I recognize in the audience. Excuse me, Representative Frances Fredericks is here. Councilwoman Ella Holmes-Hines. Senator Deborah Dawkins. And Chris LaGarde is here representing Representative Taylor's office. Whenever you do this, you always risk not seeing someone, so if I have overlooked someone I will be happy to recognize you now. Okay. Thanks. Let's go ahead and get started. Ladies and gentlemen, as I said, I am ready to begin this hearing. I am Jerry Cain, the head of the environmental permits division of the state pollution control office. This hearing by the State Department of Environmental Quality regards the proposed issuance of a wastewater discharge permit and the modification of the mining permit	25 1 2 3 4 5 6 7 8 9 10 11 12 13 14 15 16 17 18 19 20	permit board members are here tonight, and I F can later this evening, if you care to, identify those positions that compose the permit board, but in an interest of time I think we will go on. As the hearing begins tonight, Mr. Warden of the pollution control staff will briefly describe the draft permits. After Mr. Warden's presentation we will then begin receiving comments. MR. BILLY WARDEN: As Mr. Cain just mentioned, the purpose of this hearing is to take comments from the public regarding the permit application submitted by W.C. Fore Trucking, Incorporated regarding a proposed mining project. The proposed project is located in Gulfport near the intersection of 33rd Street and 34th Avenue and it's referred to as the Harreld Pit. All surface mines in Mississippi
24 25 1 2 3 4 5 6 7 8 9 10 11 12 13 14 15 16 17 18 19 20 21	MR. JERRY CAIN: Before we begin, I would like to identify some elected officials that I recognize in the audience. Excuse me, Representative Frances Fredericks is here. Councilwoman Ella Holmes-Hines. Senator Deborah Dawkins. And Chris LaGarde is here representing Representative Taylor's office. Whenever you do this, you always risk not seeing someone, so if I have overlooked someone I will be happy to recognize you now. Okay. Thanks. Let's go ahead and get started. Ladies and gentlemen, as I said, I am ready to begin this hearing. I am Jerry Cain, the head of the environmental permits division of the state pollution control office. This hearing by the State Department of Environmental Quality regards the proposed issuance of a wastewater discharge permit and the modification of the mining permit associated with the operation of the W.C. Fore	25 1 2 3 4 5 6 7 8 9 10 11 12 13 14 15 16 17 18 19 20 21	permit board members are here tonight, and I P can later this evening, if you care to, identify those positions that compose the permit board, but in an interest of time I think we will go on. As the hearing begins tonight, Mr. Warden of the pollution control staff will briefly describe the draft permits. After Mr. Warden's presentation we will then begin receiving comments. MR. BILLY WARDEN: As Mr. Cain just mentioned, the purpose of this hearing is to take comments from the public regarding the permit application submitted by W.C. Fore Trucking, Incorporated regarding a proposed mining project. The proposed project is located in Gulfport near the intersection of 33rd Street and 34th Avenue and it's referred to as the Harreld Pit. All surface mines in Mississippi that affect four acres or more must obtain a
24 25 1 2 3 4 5 6 7 8 9 10 11 12 13 14 15 16 17 18 19 20 21 22	MR. JERRY CAIN: Before we begin, I would like to identify some elected officials that I recognize in the audience. Excuse me, Representative Frances Fredericks is here. Councilwoman Ella Holmes-Hines. Senator Deborah Dawkins. And Chris LaGarde is here representing Representative Taylor's office. Whenever you do this, you always risk not seeing someone, so if I have overlooked someone I will be happy to recognize you now. Okay. Thanks. Let's go ahead and get started. Ladies and gentlemen, as I said, I am ready to begin this hearing. I am Jerry Cain, the head of the environmental permits division of the state pollution control office. This hearing by the State Department of Environmental Quality regards the proposed issuance of a wastewater discharge permit and the modification of the mining permit associated with the operation of the W.C. Fore Trucking, Inc. Harreld Pit.	25 1 2 3 4 5 6 7 8 9 10 11 12 13 14 15 16 17 18 19 20 21 22	permit board members are here tonight, and I P can later this evening, if you care to, identify those positions that compose the permit board, but in an interest of time I think we will go on. As the hearing begins tonight, Mr. Warden of the pollution control staff will briefly describe the draft permits. After Mr. Warden's presentation we will then begin receiving comments. MR. BILLY WARDEN: As Mr. Cain just mentioned, the purpose of this hearing is to take comments from the public regarding the permit application submitted by W.C. Fore Trucking, Incorporated regarding a proposed mining project. The proposed project is located in Gulfport near the intersection of 33rd Street and 34th Avenue and it's referred to as the Harreld Pit. All surface mines in Mississippi that affect four acres or more must obtain a surface mining permit from the Mississippi
24 25 1 2 3 4 5 6 7 8 9 10 11 12 13 14 15 16 17 18 19 20 21 22 23	MR. JERRY CAIN: Before we begin, I would like to identify some elected officials that I recognize in the audience. Excuse me, Representative Frances Fredericks is here. Councilwoman Ella Holmes-Hines. Senator Deborah Dawkins. And Chris LaGarde is here representing Representative Taylor's office. Whenever you do this, you always risk not seeing someone, so if I have overlooked someone I will be happy to recognize you now. Okay. Thanks. Let's go ahead and get started. Ladies and gentlemen, as I said, I am ready to begin this hearing. I am Jerry Cain, the head of the environmental permits division of the state pollution control office. This hearing by the State Department of Environmental Quality regards the proposed issuance of a wastewater discharge permit and the modification of the mining permit associated with the operation of the W.C. Fore Trucking, Inc. Harreld Pit. This hearing is to receive your	25 1 2 3 4 5 6 7 8 9 10 11 12 13 14 15 16 17 18 19 20 21 22 23	permit board members are here tonight, and I P can later this evening, if you care to, identify those positions that compose the permit board, but in an interest of time I think we will go on. As the hearing begins tonight, Mr. Warden of the pollution control staff will briefly describe the draft permits. After Mr. Warden's presentation we will then begin receiving comments. MR. BILLY WARDEN: As Mr. Cain just mentioned, the purpose of this hearing is to take comments from the public regarding the permit application submitted by W.C. Fore Trucking, Incorporated regarding a proposed mining project. The proposed project is located in Gulfport near the intersection of 33rd Street and 34th Avenue and it's referred to as the Harreld Pit. All surface mines in Mississippi that affect four acres or more must obtain a surface mining permit from the Mississippi Environmental Quality Permit Board. In
24 25 1 2 3 4 5 6 7 8 9 10 11 12 13 14 15 16 17 18 19 20 21 22	MR. JERRY CAIN: Before we begin, I would like to identify some elected officials that I recognize in the audience. Excuse me, Representative Frances Fredericks is here. Councilwoman Ella Holmes-Hines. Senator Deborah Dawkins. And Chris LaGarde is here representing Representative Taylor's office. Whenever you do this, you always risk not seeing someone, so if I have overlooked someone I will be happy to recognize you now. Okay. Thanks. Let's go ahead and get started. Ladies and gentlemen, as I said, I am ready to begin this hearing. I am Jerry Cain, the head of the environmental permits division of the state pollution control office. This hearing by the State Department of Environmental Quality regards the proposed issuance of a wastewater discharge permit and the modification of the mining permit associated with the operation of the W.C. Fore Trucking, Inc. Harreld Pit.	25 1 2 3 4 5 6 7 8 9 10 11 12 13 14 15 16 17 18 19 20 21 22	Provide the permit board members are here tonight, and I Providentify those positions that compose the permit board, but in an interest of time I think we will go on. As the hearing begins tonight, Mr. Warden of the pollution control staff will briefly describe the draft permits. After Mr. Warden's presentation we will then begin receiving comments. MR. BILLY WARDEN: As Mr. Cain just mentioned, the purpose of this hearing is to take comments from the public regarding the permit application submitted by W.C. Fore Trucking, Incorporated regarding a proposed mining project. The proposed project is located in Gulfport near the intersection of 33rd Street and 34th Avenue and it's referred to as the Harreld Pit. All surface mines in Mississippi that affect four acres or more must obtain a surface mining permit from the Mississippi

6

1.

	Page 5		Page 7
1	required for the management of all wastewater	1	is the groundwater that will be pumped out of
2	associated with mining operations.	2	the excavation during mining operations.
3	The applicant's property on which	3	The primary water contaminant
4	the proposed mine is located consists of	4	associated with mining operations is sediment.
5	approximately 112 acres located north of 33rd	5	The permit application contains a design which
6	Street and east of 34th Avenue. The actual	6	directs all water runoff into sedimentation
7	mining area is limited to approximately 49	7	ponds be constructed at the southeast corner of
8	acres located on the southern portion of this	8	the property so that the sediment will be
10	property.	9	allowed time to settle before the water is
11	Natural drainage from this property flows to two different receiving	10	discharged off site. The water from the
12	streams. Approximately one half to two-thirds	11	sediment pond is proposed to be piped under
13	of the property flows to the north into an	12	33rd Street and then approximately 1500 feet to
14	unnamed tributary of Turkey Creek. The	13	the southeast where it will be discharged into
15	southernmost portion of the property drains to	15	an unnamed tributary of Brickyard Bayou. No
16	the south into an unnamed tributary of	16	discharge from this disturbed area of the operation will be directed towards Turkey
17	Brickyard Bayou.	17	Creek.
18	The applicant also owns	18	The proposed draft NPDES permit
19	approximately 40 acres just south of 33rd	19	requires that the company implement a storm
20	Street. The mining permit application requires	20	water pollution prevention plan which includes
21	the applicant to submit operational and design	21	the use of berms, silt fences, hay bales, and
22	details describing the method by which the	22	other approved best management practices to
23	mining will be conducted and how the land will	23	control storm water runoff. The draft permit
24	be reclaimed after mining activities have been	24	also requires that the discharge from the
25	completed.	25	sedimentation pond be sampled and analyzed for
	Page 6		Page 8
1		1	Page 8
12	W.C. Fore Trucking, Incorporated	1 2	biological oxygen demand, total suspended
1 2 3	W.C. Fore Trucking, Incorporated proposes to excavate sand by utilizing a	2	biological oxygen demand, total suspended solids, oil and grease, and PH. Sampling and
2 3 4	W.C. Fore Trucking, Incorporated proposes to excavate sand by utilizing a tracked excavator which will load the sand	1	biological oxygen demand, total suspended solids, oil and grease, and PH. Sampling and analysis will occur twice per month and
2 3 4 5	W.C. Fore Trucking, Incorporated proposes to excavate sand by utilizing a tracked excavator which will load the sand directly into trucks. The mining material will then be transported off site primarily to the	2 3	biological oxygen demand, total suspended solids, oil and grease, and PH. Sampling and analysis will occur twice per month and reported monthly. The facility must also
2 3 4 5 6	W.C. Fore Trucking, Incorporated proposes to excavate sand by utilizing a tracked excavator which will load the sand directly into trucks. The mining material will then be transported off site primarily to the Port Authority property in Gulfport. The	2 3 4	biological oxygen demand, total suspended solids, oil and grease, and PH. Sampling and analysis will occur twice per month and
2 3 4 5 6 7	W.C. Fore Trucking, Incorporated proposes to excavate sand by utilizing a tracked excavator which will load the sand directly into trucks. The mining material will then be transported off site primarily to the Port Authority property in Gulfport. The mining operation is anticipated to be completed	2 3 4 5 6 7	biological oxygen demand, total suspended solids, oil and grease, and PH. Sampling and analysis will occur twice per month and reported monthly. The facility must also report the discharge flow rate at the time of sampling.
2 3 4 5 6 7 8	W.C. Fore Trucking, Incorporated proposes to excavate sand by utilizing a tracked excavator which will load the sand directly into trucks. The mining material will then be transported off site primarily to the Port Authority property in Gulfport. The mining operation is anticipated to be completed in approximately three years.	2 3 4 5 6 7 8	biological oxygen demand, total suspended solids, oil and grease, and PH. Sampling and analysis will occur twice per month and reported monthly. The facility must also report the discharge flow rate at the time of sampling. The proposed mining area has been configured to minimize the number of acres of
2 3 4 5 6 7 8 9	W.C. Fore Trucking, Incorporated proposes to excavate sand by utilizing a tracked excavator which will load the sand directly into trucks. The mining material will then be transported off site primarily to the Port Authority property in Gulfport. The mining operation is anticipated to be completed in approximately three years. Upon completion the applicant	2 3 4 5 6 7 8 9	biological oxygen demand, total suspended solids, oil and grease, and PH. Sampling and analysis will occur twice per month and reported monthly. The facility must also report the discharge flow rate at the time of sampling. The proposed mining area has been configured to minimize the number of acres of wetlands that will be impacted. The wetlands
2 3 4 5 6 7 8 9 10	W.C. Fore Trucking, Incorporated proposes to excavate sand by utilizing a tracked excavator which will load the sand directly into trucks. The mining material will then be transported off site primarily to the Port Authority property in Gulfport. The mining operation is anticipated to be completed in approximately three years. Upon completion the applicant proposes to reclaim the mine as a lake. The	2 3 4 5 6 7 8 9 10	biological oxygen demand, total suspended solids, oil and grease, and PH. Sampling and analysis will occur twice per month and reported monthly. The facility must also report the discharge flow rate at the time of sampling. The proposed mining area has been configured to minimize the number of acres of wetlands that will be impacted. The wetlands which are impacted will be excavated only. No
2 3 4 5 6 7 8 9 10 11	W.C. Fore Trucking, Incorporated proposes to excavate sand by utilizing a tracked excavator which will load the sand directly into trucks. The mining material will then be transported off site primarily to the Port Authority property in Gulfport. The mining operation is anticipated to be completed in approximately three years. Upon completion the applicant proposes to reclaim the mine as a lake. The banks of the lake will be appropriately sloped	2 3 4 5 6 7 8 9 10 11	biological oxygen demand, total suspended solids, oil and grease, and PH. Sampling and analysis will occur twice per month and reported monthly. The facility must also report the discharge flow rate at the time of sampling. The proposed mining area has been configured to minimize the number of acres of wetlands that will be impacted. The wetlands which are impacted will be excavated only. No filling of wetlands has been proposed,
2 3 4 5 6 7 8 9 10 11 12	W.C. Fore Trucking, Incorporated proposes to excavate sand by utilizing a tracked excavator which will load the sand directly into trucks. The mining material will then be transported off site primarily to the Port Authority property in Gulfport. The mining operation is anticipated to be completed in approximately three years. Upon completion the applicant proposes to reclaim the mine as a lake. The banks of the lake will be appropriately sloped and all other areas disturbed by the surface	2 3 4 5 6 7 8 9 10 11 12	biological oxygen demand, total suspended solids, oil and grease, and PH. Sampling and analysis will occur twice per month and reported monthly. The facility must also report the discharge flow rate at the time of sampling. The proposed mining area has been configured to minimize the number of acres of wetlands that will be impacted. The wetlands which are impacted will be excavated only. No filling of wetlands has been proposed, therefore, the Corps of Engineers has
2 3 4 5 6 7 8 9 10 11 12 13	W.C. Fore Trucking, Incorporated proposes to excavate sand by utilizing a tracked excavator which will load the sand directly into trucks. The mining material will then be transported off site primarily to the Port Authority property in Gulfport. The mining operation is anticipated to be completed in approximately three years. Upon completion the applicant proposes to reclaim the mine as a lake. The banks of the lake will be appropriately sloped and all other areas disturbed by the surface mining operation will be graded and planted	2 3 4 5 6 7 8 9 10 11 12 13	biological oxygen demand, total suspended solids, oil and grease, and PH. Sampling and analysis will occur twice per month and reported monthly. The facility must also report the discharge flow rate at the time of sampling. The proposed mining area has been configured to minimize the number of acres of wetlands that will be impacted. The wetlands which are impacted will be excavated only. No filling of wetlands has been proposed, therefore, the Corps of Engineers has determined that a wetlands permit will not be
2 3 4 5 6 7 8 9 10 11 12 13 14	W.C. Fore Trucking, Incorporated proposes to excavate sand by utilizing a tracked excavator which will load the sand directly into trucks. The mining material will then be transported off site primarily to the Port Authority property in Gulfport. The mining operation is anticipated to be completed in approximately three years. Upon completion the applicant proposes to reclaim the mine as a lake. The banks of the lake will be appropriately sloped and all other areas disturbed by the surface mining operation will be graded and planted with grass. The mining permit does require	2 3 4 5 6 7 8 9 10 11 12 13 14	biological oxygen demand, total suspended solids, oil and grease, and PH. Sampling and analysis will occur twice per month and reported monthly. The facility must also report the discharge flow rate at the time of sampling. The proposed mining area has been configured to minimize the number of acres of wetlands that will be impacted. The wetlands which are impacted will be excavated only. No filling of wetlands has been proposed, therefore, the Corps of Engineers has determined that a wetlands permit will not be required for this project.
2 3 4 5 6 7 8 9 10 11 12 13 14 15	W.C. Fore Trucking, Incorporated proposes to excavate sand by utilizing a tracked excavator which will load the sand directly into trucks. The mining material will then be transported off site primarily to the Port Authority property in Gulfport. The mining operation is anticipated to be completed in approximately three years. Upon completion the applicant proposes to reclaim the mine as a lake. The banks of the lake will be appropriately sloped and all other areas disturbed by the surface mining operation will be graded and planted with grass. The mining permit does require that a performance bond be maintained for	2 3 4 5 6 7 8 9 10 11 12 13 14 15	biological oxygen demand, total suspended solids, oil and grease, and PH. Sampling and analysis will occur twice per month and reported monthly. The facility must also report the discharge flow rate at the time of sampling. The proposed mining area has been configured to minimize the number of acres of wetlands that will be impacted. The wetlands which are impacted will be excavated only. No filling of wetlands has been proposed, therefore, the Corps of Engineers has determined that a wetlands permit will not be required for this project. In May of 2003, W.C. Fore
2 3 4 5 6 7 8 9 10 11 12 13 14 15 16	W.C. Fore Trucking, Incorporated proposes to excavate sand by utilizing a tracked excavator which will load the sand directly into trucks. The mining material will then be transported off site primarily to the Port Authority property in Gulfport. The mining operation is anticipated to be completed in approximately three years. Upon completion the applicant proposes to reclaim the mine as a lake. The banks of the lake will be appropriately sloped and all other areas disturbed by the surface mining operation will be graded and planted with grass. The mining permit does require that a performance bond be maintained for reclamation costs. The bond will not be fully	2 3 4 5 6 7 8 9 10 11 12 13 14 15 16	biological oxygen demand, total suspended solids, oil and grease, and PH. Sampling and analysis will occur twice per month and reported monthly. The facility must also report the discharge flow rate at the time of sampling. The proposed mining area has been configured to minimize the number of acres of wetlands that will be impacted. The wetlands which are impacted will be excavated only. No filling of wetlands has been proposed, therefore, the Corps of Engineers has determined that a wetlands permit will not be required for this project. In May of 2003, W.C. Fore Trucking, Incorporated submitted its surface
2 3 4 5 6 7 8 9 10 11 12 13 14 15 16 17	W.C. Fore Trucking, Incorporated proposes to excavate sand by utilizing a tracked excavator which will load the sand directly into trucks. The mining material will then be transported off site primarily to the Port Authority property in Gulfport. The mining operation is anticipated to be completed in approximately three years. Upon completion the applicant proposes to reclaim the mine as a lake. The banks of the lake will be appropriately sloped and all other areas disturbed by the surface mining operation will be graded and planted with grass. The mining permit does require that a performance bond be maintained for reclamation costs. The bond will not be fully released until at least two years after	2 3 4 5 6 7 8 9 10 11 12 13 14 15 16 17	biological oxygen demand, total suspended solids, oil and grease, and PH. Sampling and analysis will occur twice per month and reported monthly. The facility must also report the discharge flow rate at the time of sampling. The proposed mining area has been configured to minimize the number of acres of wetlands that will be impacted. The wetlands which are impacted will be excavated only. No filling of wetlands has been proposed, therefore, the Corps of Engineers has determined that a wetlands permit will not be required for this project. In May of 2003, W.C. Fore Trucking, Incorporated submitted its surface mining permit application to the department.
2 3 4 5 6 7 8 9 10 11 12 13 14 15 16	W.C. Fore Trucking, Incorporated proposes to excavate sand by utilizing a tracked excavator which will load the sand directly into trucks. The mining material will then be transported off site primarily to the Port Authority property in Gulfport. The mining operation is anticipated to be completed in approximately three years. Upon completion the applicant proposes to reclaim the mine as a lake. The banks of the lake will be appropriately sloped and all other areas disturbed by the surface mining operation will be graded and planted with grass. The mining permit does require that a performance bond be maintained for reclamation costs. The bond will not be fully released until at least two years after reclamation is complete.	2 3 4 5 6 7 8 9 10 11 12 13 14 15 16 17 18	biological oxygen demand, total suspended solids, oil and grease, and PH. Sampling and analysis will occur twice per month and reported monthly. The facility must also report the discharge flow rate at the time of sampling. The proposed mining area has been configured to minimize the number of acres of wetlands that will be impacted. The wetlands which are impacted will be excavated only. No filling of wetlands has been proposed, therefore, the Corps of Engineers has determined that a wetlands permit will not be required for this project. In May of 2003, W.C. Fore Trucking, Incorporated submitted its surface mining permit application to the department. The application was reviewed by the
2 3 4 5 6 7 8 9 10 11 12 13 14 15 16 17 18	W.C. Fore Trucking, Incorporated proposes to excavate sand by utilizing a tracked excavator which will load the sand directly into trucks. The mining material will then be transported off site primarily to the Port Authority property in Gulfport. The mining operation is anticipated to be completed in approximately three years. Upon completion the applicant proposes to reclaim the mine as a lake. The banks of the lake will be appropriately sloped and all other areas disturbed by the surface mining operation will be graded and planted with grass. The mining permit does require that a performance bond be maintained for reclamation costs. The bond will not be fully released until at least two years after reclamation is complete. Second permit required of this	2 3 4 5 6 7 8 9 10 11 12 13 14 15 16 17 18 19	biological oxygen demand, total suspended solids, oil and grease, and PH. Sampling and analysis will occur twice per month and reported monthly. The facility must also report the discharge flow rate at the time of sampling. The proposed mining area has been configured to minimize the number of acres of wetlands that will be impacted. The wetlands which are impacted will be excavated only. No filling of wetlands has been proposed, therefore, the Corps of Engineers has determined that a wetlands permit will not be required for this project. In May of 2003, W.C. Fore Trucking, Incorporated submitted its surface mining permit application to the department. The application was reviewed by the department's office of geology staff. The
2 3 4 5 6 7 8 9 10 11 12 13 14 15 16 17 18 19	W.C. Fore Trucking, Incorporated proposes to excavate sand by utilizing a tracked excavator which will load the sand directly into trucks. The mining material will then be transported off site primarily to the Port Authority property in Gulfport. The mining operation is anticipated to be completed in approximately three years. Upon completion the applicant proposes to reclaim the mine as a lake. The banks of the lake will be appropriately sloped and all other areas disturbed by the surface mining operation will be graded and planted with grass. The mining permit does require that a performance bond be maintained for reclamation costs. The bond will not be fully released until at least two years after reclamation is complete. Second permit required of this operation is a national pollutant discharge	2 3 4 5 6 7 8 9 10 11 12 13 14 15 16 17 18 19 20	biological oxygen demand, total suspended solids, oil and grease, and PH. Sampling and analysis will occur twice per month and reported monthly. The facility must also report the discharge flow rate at the time of sampling. The proposed mining area has been configured to minimize the number of acres of wetlands that will be impacted. The wetlands which are impacted will be excavated only. No filling of wetlands has been proposed, therefore, the Corps of Engineers has determined that a wetlands permit will not be required for this project. In May of 2003, W.C. Fore Trucking, Incorporated submitted its surface mining permit application to the department. The application was reviewed by the department's office of geology staff. The application was determined to be complete and
2 3 4 5 6 7 8 9 10 11 12 13 14 15 16 17 18 19 20 21 22	W.C. Fore Trucking, Incorporated proposes to excavate sand by utilizing a tracked excavator which will load the sand directly into trucks. The mining material will then be transported off site primarily to the Port Authority property in Gulfport. The mining operation is anticipated to be completed in approximately three years. Upon completion the applicant proposes to reclaim the mine as a lake. The banks of the lake will be appropriately sloped and all other areas disturbed by the surface mining operation will be graded and planted with grass. The mining permit does require that a performance bond be maintained for reclamation costs. The bond will not be fully released until at least two years after reclamation is complete. Second permit required of this operation is a national pollutant discharge elimination system permit, or NPDES permit which regulates both storm water and wastewater	2 3 4 5 6 7 8 9 10 11 12 13 14 15 16 17 18 19	biological oxygen demand, total suspended solids, oil and grease, and PH. Sampling and analysis will occur twice per month and reported monthly. The facility must also report the discharge flow rate at the time of sampling. The proposed mining area has been configured to minimize the number of acres of wetlands that will be impacted. The wetlands which are impacted will be excavated only. No filling of wetlands has been proposed, therefore, the Corps of Engineers has determined that a wetlands permit will not be required for this project. In May of 2003, W.C. Fore Trucking, Incorporated submitted its surface mining permit application to the department. The application was reviewed by the department's office of geology staff. The application was determined to be complete and was presented to the environmental quality
2 3 4 5 6 7 8 9 10 11 12 13 14 15 16 17 18 19 20 21 22 23	W.C. Fore Trucking, Incorporated proposes to excavate sand by utilizing a tracked excavator which will load the sand directly into trucks. The mining material will then be transported off site primarily to the Port Authority property in Gulfport. The mining operation is anticipated to be completed in approximately three years. Upon completion the applicant proposes to reclaim the mine as a lake. The banks of the lake will be appropriately sloped and all other areas disturbed by the surface mining operation will be graded and planted with grass. The mining permit does require that a performance bond be maintained for reclamation costs. The bond will not be fully released until at least two years after reclamation is complete. Second permit required of this operation is a national pollutant discharge elimination system permit, or NPDES permit which regulates both storm water and wastewater associated with mining activities. The storm	2 3 4 5 6 7 8 9 10 11 12 13 14 15 16 17 18 19 20 21	biological oxygen demand, total suspended solids, oil and grease, and PH. Sampling and analysis will occur twice per month and reported monthly. The facility must also report the discharge flow rate at the time of sampling. The proposed mining area has been configured to minimize the number of acres of wetlands that will be impacted. The wetlands which are impacted will be excavated only. No filling of wetlands has been proposed, therefore, the Corps of Engineers has determined that a wetlands permit will not be required for this project. In May of 2003, W.C. Fore Trucking, Incorporated submitted its surface mining permit application to the department. The application was reviewed by the department's office of geology staff. The application was determined to be complete and was presented to the environmental quality permit board in June. The permit board granted
2 3 4 5 6 7 8 9 10 11 12 13 14 15 16 17 18 19 20 21 22 23 24	W.C. Fore Trucking, Incorporated proposes to excavate sand by utilizing a tracked excavator which will load the sand directly into trucks. The mining material will then be transported off site primarily to the Port Authority property in Gulfport. The mining operation is anticipated to be completed in approximately three years. Upon completion the applicant proposes to reclaim the mine as a lake. The banks of the lake will be appropriately sloped and all other areas disturbed by the surface mining operation will be graded and planted with grass. The mining permit does require that a performance bond be maintained for reclamation costs. The bond will not be fully released until at least two years after reclamation is complete. Second permit required of this operation is a national pollutant discharge elimination system permit, or NPDES permit which regulates both storm water and wastewater associated with mining activities. The storm water is the rainfall which comes into contact	2 3 4 5 6 7 8 9 10 11 12 13 14 15 16 17 18 19 20 21 22	biological oxygen demand, total suspended solids, oil and grease, and PH. Sampling and analysis will occur twice per month and reported monthly. The facility must also report the discharge flow rate at the time of sampling. The proposed mining area has been configured to minimize the number of acres of wetlands that will be impacted. The wetlands which are impacted will be excavated only. No filling of wetlands has been proposed, therefore, the Corps of Engineers has determined that a wetlands permit will not be required for this project. In May of 2003, W.C. Fore Trucking, Incorporated submitted its surface mining permit application to the department. The application was reviewed by the department's office of geology staff. The application was determined to be complete and was presented to the environmental quality permit board in June. The permit board granted the surface mining permit, however, it's
2 3 4 5 6 7 8 9 10 11 12 13 14 15 16 17 18 19 20 21 22 23	W.C. Fore Trucking, Incorporated proposes to excavate sand by utilizing a tracked excavator which will load the sand directly into trucks. The mining material will then be transported off site primarily to the Port Authority property in Gulfport. The mining operation is anticipated to be completed in approximately three years. Upon completion the applicant proposes to reclaim the mine as a lake. The banks of the lake will be appropriately sloped and all other areas disturbed by the surface mining operation will be graded and planted with grass. The mining permit does require that a performance bond be maintained for reclamation costs. The bond will not be fully released until at least two years after reclamation is complete. Second permit required of this operation is a national pollutant discharge elimination system permit, or NPDES permit which regulates both storm water and wastewater associated with mining activities. The storm	2 3 4 5 6 7 8 9 10 11 12 13 14 15 16 17 18 19 20 21 22 23	biological oxygen demand, total suspended solids, oil and grease, and PH. Sampling and analysis will occur twice per month and reported monthly. The facility must also report the discharge flow rate at the time of sampling. The proposed mining area has been configured to minimize the number of acres of wetlands that will be impacted. The wetlands which are impacted will be excavated only. No filling of wetlands has been proposed, therefore, the Corps of Engineers has determined that a wetlands permit will not be required for this project. In May of 2003, W.C. Fore Trucking, Incorporated submitted its surface mining permit application to the department. The application was reviewed by the department's office of geology staff. The application was determined to be complete and was presented to the environmental quality permit board in June. The permit board granted

		<u> </u>	
	Page 9		Page 11
1	operation.	1	being established tonight to be presented to
2	As allowed by state law, an	2	the state environmental permit board.
3	evidentiary hearing was requested regarding the	3	For your views to be considered
4	issuance of this permit. The hearing will be	4	by the board it is recommended
5	conducted by the permit board prior to the	5	by the board it is necessary that you comment
6	initial decision becoming final.		at a microphone so it can be recorded by the
		6	court reporter to be presented to the board.
8	Since the surface mining permit	7	Again, please use the microphones as you make
	was issued, the proposed project has been	8	your comments. We will begin with Ms. Deborah
9	altered including a reduction in the number of	9	McGee.
10	acres proposed from 55 to 49, and the submittal	10	DEBORAH McGEE:
11	of a revised reclamation. An amended	11	List name and address or just
12	application has been submitted to the office of	12	MR. JERRY CAIN:
13	geology. Again, the purpose of this hearing is	13	Just your name.
14	to receive comments regarding the permit	14	DEBORAH McGEE:
15	actions requested by W.C. Fore, Incorporated,	15	Deborah McGee. And I have in my
16	which I just described. All comments received	16	hand a folder of information I want included in
17	here tonight and those received in writing will	17	the minutes. And they are one, a May 25th
18	be thoroughly considered before any	18	article that was in The Sun Herald titled
19	recommendation by the staff is made to the	19	
20	environmental quality permit board. Thank you.	20	Gulfport contractor wants to build park. And
21	MEMBER OF THE AUDIENCE:		in that article, I highlighted some areas, I
22		21	will not read everything in my hand, that's why
22	When will the comment hearing be	22	I'm giving them to you to include. It says
	held?	23	that he plans, which is Mr. Fore, to turn the
24	MR. JERRY CAIN:	24	resulting hole after he has mined it into a
25	At the end of this hearing.	25	lake surrounded by a 40-acre park. Fore said
<u> </u>			
	Page 10		Page 12
1	MEMBER OF THE AUDIENCE:	1	he would install a fence around the property,
2	You can't mail them in, the		provide landscaping, and build a pavilion. The
3	comments have to be turned in tonight?	3	
4	MR. JERRY CAIN:	4	city would have to pay for other amenities,
5	If you get them in by the end of		such as a tennis court, a ball field, he said.
6		5	Also, he said he would have little use for the
	the week, Friday. Councilman Jenkins, I think	6	one million dollar property once the dirt is
	you walked in, I want to recognize him.	7	excavated, and he believes the surrounding
8	We're now ready to receive your	8	community would benefit from a park.
9	comments. Because many people want to comment,	9	A hole in the ground, and this is
10	we ask that you keep your comments as brief as	10	his quote, a hole in the ground doesn't have
11	possible and that you focus on the	11	any value, he said. A park has value. That's
12	environmental issues, since that's the subject	12	in there. On August the 8th, 2003, there was a
13	of this hearing. We will take comments in the	13	meeting between Mr. Fore that he presented his
14	order that you registered. We will take first	14	ideas of the excavation area to representatives
15	comments of those individuals who indicated	15	of the community, also DEQ was there, the Corps
16	they would like to comment on the registration	16	of Engineers, Representative Gene Taylor's
17	form. After that we will receive comments from	17	office, Trent Lott, and I think Thad Cochran's
18	anyone who wishes to comment that has not	18	office was in attendance there. And in that
19	already commented. Finally, we will open the	19	meeting the community didn't have anything to
20	floor to anyone who may want to have additional	20	say, the only thing we were doing was listening
21	comments. I want to make it clear that all	20	to his presentation because we had not had a
22	comments and concerns will be thoroughly	22	Conversion with him And in that II
22 23	comments and concerns will be thoroughly evaluated prior to the staff making their final	22 23	conversation with him. And in that, I'm just going to highlight some parts of it. And that

was when he presented the plan that he is going to mine 40 acres, and also he said he will turn 25

24

1 it into a park, some of the area, and donate it 2 to the city. Mr. Fore's plans for the park, he

3 4 said, was an open-air pavilion, fence will 5 remain around it, surface walking track, and 6 landscaping. Also he said he would provide a 7 performance bond to the city. We had questions 8 from the floor that was there. As I say, at 9 the conclusion of that meeting, what we did was 10 took those minutes from the August 8th meeting 11 and had a community meeting on August the 18th. 12 In the community meeting we presented to the 13 community Mr. Fore's minutes from the August 14 8th meeting. And from the community meeting 15 that was presented, and also Mr. Fore called me 16 on August the 13th to do an addendum to the 17 meeting that he had before our community 18 meeting to say some more things that he would 19 put in the park. That was he said he is 20 willing to put a 40 acre stocked lake, concrete 21 picnic tables, half mile asphalt walking track, 22 a 40 by 80 open pavilion with cover, 23 landscaping, and an electrical aerate system to 24 blow air into the water to create a ripple

effect so that mosquito eggs won't hatch.

25

1 water quality after destruction of the wetlands 2 and the water will be redirected to Brickyard 3 Bayou, and the city is currently having a 14 4 million dollar buyout for some of the areas 5 surrounded by Brickyard Bayou because of 6 flooding. And the six-feet fence that Mr. Fore 7 is proposing to put up is not adequate to 8 secure the lake from children. 9 On September the 3rd we had a 10 community meeting with Mr. Fore, and in that 11 meeting Mr. Fore presented the map that -- of 12 his proposed site. And he talked about the 13 buffer zone, the sloping and everything, so we 14 had various questions to him. We told him, 15 Number 1, this six-foot fence is not adequate, 16 make it eight foot. Also, we asked questions 17 and was concerned about the lake being too 18 close to residential areas. It's 100, by Mr. 19 Fore said, it's 1080 feet from the apartments. 20 That's too close when you have children. How 21 far is it from 34th Street? I think that's 22 34th Avenue. It's 100 feet. That's a 23 community that's full of people.

- 24 So, also, the park will not be
- 25 supervised, will only be supervised by Mr. Fore

Page 14 Page 16 as long as he has it. When it goes to the Well, in that meeting from the 1 1 2 2 city, that's where supervision stops at. So in community, from this August 8th meeting, his 3 3 addendum and everything, the community that we had various concerns to him and also, 4 4 Jerry, you were there, you explained DEQ's role resounded -- unanimously vote to reject the 5 5 mining of the lake in the community. And we in this because there were concerns of -- we 6 6 did not just say we don't want a lake, we said are concerned about who is going to look after 7 7 okay, we have to have reasons why we don't want us if we suffer this park and the lake, who is 8 going to look after us once the mine is done, 8 the lake. We said the safety of our children. 9 9 the water is left there and the flooding is The park will be surrounded by six residential 10 10 areas, an elementary school, and churches. there? 11 This facility will not be kept or manned by the 11 But also I was told that, okay, 12 Deborah, you all don't want the lake. 12 city. The City of Gulfport has, through its 13 own admission, can't support the park it 13 The reality is, permits may be granted and you 14 may get a lake. So you need to get above the 14 currently has -- the parks it currently has. 15 The future of the community, the 15 point of not wanting the lake and discuss what area will become a haven for crime because the 16 do you want in the area if there is a lake. 16 17 17 park is wooded and isolated, and to use for an Well, we come up with a list for that, too, 18 since you asked us, you know, we were asked to 18 example the Cloud Point Park. It has become a 19 19 crime haven and the residents are trying to get come up with that. 20 20 But in attendance in our zoning it closed. 21 21 and planning meeting, I must say, we have been This project will cause flooding 22 misled by the city and by Mr. Fore because we 22 in the Meadowpark edition to the City of 23 23 attend the council meetings, and the newspaper Gulfport. Health hazards from the dust in the 24 area, allergies, asthma. There is currently no 24 article that I read, everything says a park 25 infrastructure in the area. Concern about the 25 could go there eventually after the lake.

4 (Pages 13 to 16)

		1	
	Page 17		Page 19
1	Well, in planning we learned the area is zoned	1	The community can benefit from an MDOT buyout,
2	industrial and a park is not allowed there. So	2	because the church is older, the community is
3	what are we going to be left with, just a big	3	older, and we don't want to stand in the way of
4	open lake and no amenities for us if we're	4	progress, we don't want that reputation.
5	stuck with it.	5	That's why we say okay, the city needs to grow,
6	But being obedient, I said, okay,	6	we will sell out for MDOT.
7	we will come up with some things if we are		Mr. Fore wants his project for
8	stuck with it. And some of these things were	8	the city to grow again, but who is going to
9	listed he had agreed to, that is a half mile	9	grow? Mr. Fore is going to grow. With MDOT,
10	asphalt walking track with three to four	10	MDOT, we will benefit from a buyout, from Mr.
11	benches strategically placed around it. A 40		Fore we will be hampered by a flood out. So
12	by 80 open pavilion with cover and with men and	12	say no. We ask you to say no to Mr. Fore's
13	women bathrooms and a water fountain. At least	13	lake. Thank you.
14	two barbecue pits, because it's a park, you	14	MR. JERRY CAIN:
15	want to have fun if you got to go there. A	15	Thank you, Ms. McGee.
16	stocked pond to have fishing. Concrete tables	16	Councilwoman Ella Holmes-Hines.
17	and benches. Lighted park area, landscaping,	17	ELLA HOLMES-HINES:
18	playground equipment, fence and swings, a slide	18	Thank you. I also would like to
19	for the children. A water spigot close by the	19	thank Deborah for those comments. I was able
20	barbecue pits for clearance. The park to be	20	to have one of those community meetings where I
21	manned by city employees for safety, and to	21	was in attendance and there was a resounding no
22	keep the grounds cleaned. Before Mr. Fore turn	22	to the, I call it a lake, a pond, a hole, a
23	the park over to the city to remove the barbed	23	pit. I mean, it has various names that has
24	wire from the top of the fence and clear the	24	changed since its inception. When Mr. Fore
25	woods around the lake area so it can be visible	25	came before city hall in this discussion of a
25	woods around the take area so it can be visible		came before only han in this discussion of a
	Page 18		Page 20
1	from the park area to deter illegal activity.	1	park, this is was over a million dollars that
2	from the park area to deter illegal activity. Install concrete covers to remove water from	2	park, this is was over a million dollars that would be placed in this park, to my
	from the park area to deter illegal activity. Install concrete covers to remove water from the area, and for the beauty of it add a	2 3	park, this is was over a million dollars that would be placed in this park, to my understanding. When there was an interview
2 3 4	from the park area to deter illegal activity. Install concrete covers to remove water from the area, and for the beauty of it add a fountain in the middle of the pond and give us	2 3 4	park, this is was over a million dollars that would be placed in this park, to my understanding. When there was an interview done by the Sun Herald, it indicated that the
2 3 4 5	from the park area to deter illegal activity. Install concrete covers to remove water from the area, and for the beauty of it add a fountain in the middle of the pond and give us something decent.	2 3 4 5	park, this is was over a million dollars that would be placed in this park, to my understanding. When there was an interview done by the Sun Herald, it indicated that the city would have to do all of these amenities.
2 3 4 5 6	from the park area to deter illegal activity. Install concrete covers to remove water from the area, and for the beauty of it add a fountain in the middle of the pond and give us something decent. But that's what we were asked to	2 3 4 5 6	park, this is was over a million dollars that would be placed in this park, to my understanding. When there was an interview done by the Sun Herald, it indicated that the city would have to do all of these amenities. Well, being a second-term council person, I'm
2 3 4 5 6 7	from the park area to deter illegal activity. Install concrete covers to remove water from the area, and for the beauty of it add a fountain in the middle of the pond and give us something decent. But that's what we were asked to do is if we have a lake to put a park, but we	2 3 4 5	park, this is was over a million dollars that would be placed in this park, to my understanding. When there was an interview done by the Sun Herald, it indicated that the city would have to do all of these amenities. Well, being a second-term council person, I'm well aware of the budget constraints with the
2 3 4 5 6 7 8	from the park area to deter illegal activity. Install concrete covers to remove water from the area, and for the beauty of it add a fountain in the middle of the pond and give us something decent. But that's what we were asked to do is if we have a lake to put a park, but we don't want a lake in this area. It is	2 3 4 5 6 7 8	park, this is was over a million dollars that would be placed in this park, to my understanding. When there was an interview done by the Sun Herald, it indicated that the city would have to do all of these amenities. Well, being a second-term council person, I'm well aware of the budget constraints with the City of Gulfport. And I know very well that we
2 3 4 5 6 7 8 9	from the park area to deter illegal activity. Install concrete covers to remove water from the area, and for the beauty of it add a fountain in the middle of the pond and give us something decent. But that's what we were asked to do is if we have a lake to put a park, but we don't want a lake in this area. It is detrimental to the community. We have our	2 3 4 5 6 7 8 9	park, this is was over a million dollars that would be placed in this park, to my understanding. When there was an interview done by the Sun Herald, it indicated that the city would have to do all of these amenities. Well, being a second-term council person, I'm well aware of the budget constraints with the City of Gulfport. And I know very well that we are struggling hard to keep the parks that we
2 3 4 5 6 7 8 9 10	from the park area to deter illegal activity. Install concrete covers to remove water from the area, and for the beauty of it add a fountain in the middle of the pond and give us something decent. But that's what we were asked to do is if we have a lake to put a park, but we don't want a lake in this area. It is detrimental to the community. We have our children's safety at risk. You have trucks	2 3 4 5 6 7 8 9 10	park, this is was over a million dollars that would be placed in this park, to my understanding. When there was an interview done by the Sun Herald, it indicated that the city would have to do all of these amenities. Well, being a second-term council person, I'm well aware of the budget constraints with the City of Gulfport. And I know very well that we are struggling hard to keep the parks that we do have. We are also struggling hard
2 3 4 5 6 7 8 9 10 11	from the park area to deter illegal activity. Install concrete covers to remove water from the area, and for the beauty of it add a fountain in the middle of the pond and give us something decent. But that's what we were asked to do is if we have a lake to put a park, but we don't want a lake in this area. It is detrimental to the community. We have our children's safety at risk. You have trucks that will be passing there constantly. How can	2 3 4 5 6 7 8 9 10 11	park, this is was over a million dollars that would be placed in this park, to my understanding. When there was an interview done by the Sun Herald, it indicated that the city would have to do all of these amenities. Well, being a second-term council person, I'm well aware of the budget constraints with the City of Gulfport. And I know very well that we are struggling hard to keep the parks that we do have. We are also struggling hard financially. So I know for sure that the City
2 3 4 5 6 7 8 9 10 11 12	from the park area to deter illegal activity. Install concrete covers to remove water from the area, and for the beauty of it add a fountain in the middle of the pond and give us something decent. But that's what we were asked to do is if we have a lake to put a park, but we don't want a lake in this area. It is detrimental to the community. We have our children's safety at risk. You have trucks that will be passing there constantly. How can the children learn? This school right here,	2 3 4 5 6 7 8 9 10 11 12	park, this is was over a million dollars that would be placed in this park, to my understanding. When there was an interview done by the Sun Herald, it indicated that the city would have to do all of these amenities. Well, being a second-term council person, I'm well aware of the budget constraints with the City of Gulfport. And I know very well that we are struggling hard to keep the parks that we do have. We are also struggling hard financially. So I know for sure that the City of Gulfport is not in a position at this time,
2 3 4 5 6 7 8 9 10 11 12 13	from the park area to deter illegal activity. Install concrete covers to remove water from the area, and for the beauty of it add a fountain in the middle of the pond and give us something decent. But that's what we were asked to do is if we have a lake to put a park, but we don't want a lake in this area. It is detrimental to the community. We have our children's safety at risk. You have trucks that will be passing there constantly. How can the children learn? This school right here, 28th Street School is on that below level	2 3 4 5 6 7 8 9 10 11 12 13	park, this is was over a million dollars that would be placed in this park, to my understanding. When there was an interview done by the Sun Herald, it indicated that the city would have to do all of these amenities. Well, being a second-term council person, I'm well aware of the budget constraints with the City of Gulfport. And I know very well that we are struggling hard to keep the parks that we do have. We are also struggling hard financially. So I know for sure that the City of Gulfport is not in a position at this time, nor do we see based on the water rates that are
2 3 4 5 6 7 8 9 10 11 12 13 14	from the park area to deter illegal activity. Install concrete covers to remove water from the area, and for the beauty of it add a fountain in the middle of the pond and give us something decent. But that's what we were asked to do is if we have a lake to put a park, but we don't want a lake in this area. It is detrimental to the community. We have our children's safety at risk. You have trucks that will be passing there constantly. How can the children learn? This school right here, 28th Street School is on that below level for the no child left behind. They're Level 2.	2 3 4 5 6 7 8 9 10 11 12 13 14	park, this is was over a million dollars that would be placed in this park, to my understanding. When there was an interview done by the Sun Herald, it indicated that the city would have to do all of these amenities. Well, being a second-term council person, I'm well aware of the budget constraints with the City of Gulfport. And I know very well that we are struggling hard to keep the parks that we do have. We are also struggling hard financially. So I know for sure that the City of Gulfport is not in a position at this time, nor do we see based on the water rates that are increasing and based on that we increased
2 3 4 5 6 7 8 9 10 11 12 13 14 15	from the park area to deter illegal activity. Install concrete covers to remove water from the area, and for the beauty of it add a fountain in the middle of the pond and give us something decent. But that's what we were asked to do is if we have a lake to put a park, but we don't want a lake in this area. It is detrimental to the community. We have our children's safety at risk. You have trucks that will be passing there constantly. How can the children learn? This school right here, 28th Street School is on that below level for the no child left behind. They're Level 2. So and we're going to add that extra noise	2 3 4 5 6 7 8 9 10 11 12 13 14 15	park, this is was over a million dollars that would be placed in this park, to my understanding. When there was an interview done by the Sun Herald, it indicated that the city would have to do all of these amenities. Well, being a second-term council person, I'm well aware of the budget constraints with the City of Gulfport. And I know very well that we are struggling hard to keep the parks that we do have. We are also struggling hard financially. So I know for sure that the City of Gulfport is not in a position at this time, nor do we see based on the water rates that are increasing and based on that we increased property tax last year that we will be able to
2 3 4 5 6 7 8 9 10 11 12 13 14 15 16	from the park area to deter illegal activity. Install concrete covers to remove water from the area, and for the beauty of it add a fountain in the middle of the pond and give us something decent. But that's what we were asked to do is if we have a lake to put a park, but we don't want a lake in this area. It is detrimental to the community. We have our children's safety at risk. You have trucks that will be passing there constantly. How can the children learn? This school right here, 28th Street School is on that below level for the no child left behind. They're Level 2. So and we're going to add that extra noise there, they're still going to be left behind	2 3 4 5 6 7 8 9 10 11 12 13 14 15 16	park, this is was over a million dollars that would be placed in this park, to my understanding. When there was an interview done by the Sun Herald, it indicated that the city would have to do all of these amenities. Well, being a second-term council person, I'm well aware of the budget constraints with the City of Gulfport. And I know very well that we are struggling hard to keep the parks that we do have. We are also struggling hard financially. So I know for sure that the City of Gulfport is not in a position at this time, nor do we see based on the water rates that are increasing and based on that we increased property tax last year that we will be able to only give consideration to this project.
2 3 4 5 6 7 8 9 10 11 12 13 14 15 16 17	from the park area to deter illegal activity. Install concrete covers to remove water from the area, and for the beauty of it add a fountain in the middle of the pond and give us something decent. But that's what we were asked to do is if we have a lake to put a park, but we don't want a lake in this area. It is detrimental to the community. We have our children's safety at risk. You have trucks that will be passing there constantly. How can the children learn? This school right here, 28th Street School is on that below level for the no child left behind. They're Level 2. So and we're going to add that extra noise there, they're still going to be left behind some more. So we don't want it.	2 3 4 5 6 7 8 9 10 11 12 13 14 15 16 17	park, this is was over a million dollars that would be placed in this park, to my understanding. When there was an interview done by the Sun Herald, it indicated that the city would have to do all of these amenities. Well, being a second-term council person, I'm well aware of the budget constraints with the City of Gulfport. And I know very well that we are struggling hard to keep the parks that we do have. We are also struggling hard financially. So I know for sure that the City of Gulfport is not in a position at this time, nor do we see based on the water rates that are increasing and based on that we increased property tax last year that we will be able to only give consideration to this project. From there, listening, and
2 3 4 5 6 7 8 9 10 11 12 13 14 15 16 17 18	from the park area to deter illegal activity. Install concrete covers to remove water from the area, and for the beauty of it add a fountain in the middle of the pond and give us something decent. But that's what we were asked to do is if we have a lake to put a park, but we don't want a lake in this area. It is detrimental to the community. We have our children's safety at risk. You have trucks that will be passing there constantly. How can the children learn? This school right here, 28th Street School is on that below level for the no child left behind. They're Level 2. So and we're going to add that extra noise there, they're still going to be left behind some more. So we don't want it. Also, MDOT have had various	2 3 4 5 6 7 8 9 10 11 12 13 14 15 16 17 18	park, this is was over a million dollars that would be placed in this park, to my understanding. When there was an interview done by the Sun Herald, it indicated that the city would have to do all of these amenities. Well, being a second-term council person, I'm well aware of the budget constraints with the City of Gulfport. And I know very well that we are struggling hard to keep the parks that we do have. We are also struggling hard financially. So I know for sure that the City of Gulfport is not in a position at this time, nor do we see based on the water rates that are increasing and based on that we increased property tax last year that we will be able to only give consideration to this project. From there, listening, and reading, and understanding what this issue is,
2 3 4 5 6 7 8 9 10 11 12 13 14 15 16 17 18 19	from the park area to deter illegal activity. Install concrete covers to remove water from the area, and for the beauty of it add a fountain in the middle of the pond and give us something decent. But that's what we were asked to do is if we have a lake to put a park, but we don't want a lake in this area. It is detrimental to the community. We have our children's safety at risk. You have trucks that will be passing there constantly. How can the children learn? This school right here, 28th Street School is on that below level for the no child left behind. They're Level 2. So and we're going to add that extra noise there, they're still going to be left behind some more. So we don't want it. Also, MDOT have had various meetings, many meetings with this community for	2 3 4 5 6 7 8 9 10 11 12 13 14 15 16 17 18 19	park, this is was over a million dollars that would be placed in this park, to my understanding. When there was an interview done by the Sun Herald, it indicated that the city would have to do all of these amenities. Well, being a second-term council person, I'm well aware of the budget constraints with the City of Gulfport. And I know very well that we are struggling hard to keep the parks that we do have. We are also struggling hard financially. So I know for sure that the City of Gulfport is not in a position at this time, nor do we see based on the water rates that are increasing and based on that we increased property tax last year that we will be able to only give consideration to this project. From there, listening, and reading, and understanding what this issue is, which we will probably have an opportunity to
2 3 4 5 6 7 8 9 10 11 12 13 14 15 16 17 18 19 20	from the park area to deter illegal activity. Install concrete covers to remove water from the area, and for the beauty of it add a fountain in the middle of the pond and give us something decent. But that's what we were asked to do is if we have a lake to put a park, but we don't want a lake in this area. It is detrimental to the community. We have our children's safety at risk. You have trucks that will be passing there constantly. How can the children learn? This school right here, 28th Street School is on that below level for the no child left behind. They're Level 2. So and we're going to add that extra noise there, they're still going to be left behind some more. So we don't want it. Also, MDOT have had various meetings, many meetings with this community for the north/south connector road coming through	2 3 4 5 6 7 8 9 10 11 12 13 14 15 16 17 18 19 20	park, this is was over a million dollars that would be placed in this park, to my understanding. When there was an interview done by the Sun Herald, it indicated that the city would have to do all of these amenities. Well, being a second-term council person, I'm well aware of the budget constraints with the City of Gulfport. And I know very well that we are struggling hard to keep the parks that we do have. We are also struggling hard financially. So I know for sure that the City of Gulfport is not in a position at this time, nor do we see based on the water rates that are increasing and based on that we increased property tax last year that we will be able to only give consideration to this project. From there, listening, and reading, and understanding what this issue is, which we will probably have an opportunity to hear this in a full city council discussion in
2 3 4 5 6 7 8 9 10 11 12 13 14 15 16 17 18 19 20 21	from the park area to deter illegal activity. Install concrete covers to remove water from the area, and for the beauty of it add a fountain in the middle of the pond and give us something decent. But that's what we were asked to do is if we have a lake to put a park, but we don't want a lake in this area. It is detrimental to the community. We have our children's safety at risk. You have trucks that will be passing there constantly. How can the children learn? This school right here, 28th Street School is on that below level for the no child left behind. They're Level 2. So and we're going to add that extra noise there, they're still going to be left behind some more. So we don't want it. Also, MDOT have had various meetings, many meetings with this community for the north/south connector road coming through here. Now, with the north/south connector road	2 3 4 5 6 7 8 9 10 11 12 13 14 15 16 17 18 19 20 21	park, this is was over a million dollars that would be placed in this park, to my understanding. When there was an interview done by the Sun Herald, it indicated that the city would have to do all of these amenities. Well, being a second-term council person, I'm well aware of the budget constraints with the City of Gulfport. And I know very well that we are struggling hard to keep the parks that we do have. We are also struggling hard financially. So I know for sure that the City of Gulfport is not in a position at this time, nor do we see based on the water rates that are increasing and based on that we increased property tax last year that we will be able to only give consideration to this project. From there, listening, and reading, and understanding what this issue is, which we will probably have an opportunity to hear this in a full city council discussion in our second meeting of October, we were told at
2 3 4 5 6 7 8 9 10 11 12 13 14 15 16 17 18 19 20 21 22	from the park area to deter illegal activity. Install concrete covers to remove water from the area, and for the beauty of it add a fountain in the middle of the pond and give us something decent. But that's what we were asked to do is if we have a lake to put a park, but we don't want a lake in this area. It is detrimental to the community. We have our children's safety at risk. You have trucks that will be passing there constantly. How can the children learn? This school right here, 28th Street School is on that below level for the no child left behind. They're Level 2. So and we're going to add that extra noise there, they're still going to be left behind some more. So we don't want it. Also, MDOT have had various meetings, many meetings with this community for the north/south connector road coming through here. Now, with the north/south connector road MDOT has talked to my church, St. John Baptist	2 3 4 5 6 7 8 9 10 11 12 13 14 15 16 17 18 19 20 21 22	park, this is was over a million dollars that would be placed in this park, to my understanding. When there was an interview done by the Sun Herald, it indicated that the city would have to do all of these amenities. Well, being a second-term council person, I'm well aware of the budget constraints with the City of Gulfport. And I know very well that we are struggling hard to keep the parks that we do have. We are also struggling hard financially. So I know for sure that the City of Gulfport is not in a position at this time, nor do we see based on the water rates that are increasing and based on that we increased property tax last year that we will be able to only give consideration to this project. From there, listening, and reading, and understanding what this issue is, which we will probably have an opportunity to hear this in a full city council discussion in our second meeting of October, we were told at that time that we would have leisure services
2 3 4 5 6 7 8 9 10 11 12 13 14 15 16 17 18 19 20 21 22 23	from the park area to deter illegal activity. Install concrete covers to remove water from the area, and for the beauty of it add a fountain in the middle of the pond and give us something decent. But that's what we were asked to do is if we have a lake to put a park, but we don't want a lake in this area. It is detrimental to the community. We have our children's safety at risk. You have trucks that will be passing there constantly. How can the children learn? This school right here, 28th Street School is on that below level for the no child left behind. They're Level 2. So and we're going to add that extra noise there, they're still going to be left behind some more. So we don't want it. Also, MDOT have had various meetings, many meetings with this community for the north/south connector road coming through here. Now, with the north/south connector road MDOT has talked to my church, St. John Baptist Church, and that surrounding area there they	2 3 4 5 6 7 8 9 10 11 12 13 14 15 16 17 18 19 20 21 22 23	park, this is was over a million dollars that would be placed in this park, to my understanding. When there was an interview done by the Sun Herald, it indicated that the city would have to do all of these amenities. Well, being a second-term council person, I'm well aware of the budget constraints with the City of Gulfport. And I know very well that we are struggling hard to keep the parks that we do have. We are also struggling hard financially. So I know for sure that the City of Gulfport is not in a position at this time, nor do we see based on the water rates that are increasing and based on that we increased property tax last year that we will be able to only give consideration to this project. From there, listening, and reading, and understanding what this issue is, which we will probably have an opportunity to hear this in a full city council discussion in our second meeting of October, we were told at that time that we would have leisure services to come out and to speak with the community.
2 3 4 5 6 7 8 9 10 11 12 13 14 15 16 17 18 19 20 21 22 23 24	from the park area to deter illegal activity. Install concrete covers to remove water from the area, and for the beauty of it add a fountain in the middle of the pond and give us something decent. But that's what we were asked to do is if we have a lake to put a park, but we don't want a lake in this area. It is detrimental to the community. We have our children's safety at risk. You have trucks that will be passing there constantly. How can the children learn? This school right here, 28th Street School is on that below level for the no child left behind. They're Level 2. So and we're going to add that extra noise there, they're still going to be left behind some more. So we don't want it. Also, MDOT have had various meetings, many meetings with this community for the north/south connector road coming through here. Now, with the north/south connector road MDOT has talked to my church, St. John Baptist Church, and that surrounding area there they are proposing to buy out. Well, Mr. Fore's	2 3 4 5 6 7 8 9 10 11 12 13 14 15 16 17 18 19 20 21 22 23 24	park, this is was over a million dollars that would be placed in this park, to my understanding. When there was an interview done by the Sun Herald, it indicated that the city would have to do all of these amenities. Well, being a second-term council person, I'm well aware of the budget constraints with the City of Gulfport. And I know very well that we are struggling hard to keep the parks that we do have. We are also struggling hard financially. So I know for sure that the City of Gulfport is not in a position at this time, nor do we see based on the water rates that are increasing and based on that we increased property tax last year that we will be able to only give consideration to this project. From there, listening, and reading, and understanding what this issue is, which we will probably have an opportunity to hear this in a full city council discussion in our second meeting of October, we were told at that time that we would have leisure services to come out and to speak with the community. Well, in two or three letters that I wrote, I
2 3 4 5 6 7 8 9 10 11 12 13 14 15 16 17 18 19 20 21 22 23	from the park area to deter illegal activity. Install concrete covers to remove water from the area, and for the beauty of it add a fountain in the middle of the pond and give us something decent. But that's what we were asked to do is if we have a lake to put a park, but we don't want a lake in this area. It is detrimental to the community. We have our children's safety at risk. You have trucks that will be passing there constantly. How can the children learn? This school right here, 28th Street School is on that below level for the no child left behind. They're Level 2. So and we're going to add that extra noise there, they're still going to be left behind some more. So we don't want it. Also, MDOT have had various meetings, many meetings with this community for the north/south connector road coming through here. Now, with the north/south connector road MDOT has talked to my church, St. John Baptist Church, and that surrounding area there they	2 3 4 5 6 7 8 9 10 11 12 13 14 15 16 17 18 19 20 21 22 23	park, this is was over a million dollars that would be placed in this park, to my understanding. When there was an interview done by the Sun Herald, it indicated that the city would have to do all of these amenities. Well, being a second-term council person, I'm well aware of the budget constraints with the City of Gulfport. And I know very well that we are struggling hard to keep the parks that we do have. We are also struggling hard financially. So I know for sure that the City of Gulfport is not in a position at this time, nor do we see based on the water rates that are increasing and based on that we increased property tax last year that we will be able to only give consideration to this project. From there, listening, and reading, and understanding what this issue is, which we will probably have an opportunity to hear this in a full city council discussion in our second meeting of October, we were told at that time that we would have leisure services to come out and to speak with the community.

-	<u>.</u> .
Page	21

	Page 21		Page 23
1	leisure services department meet with the	1	on that. That would be very helpful. But many
2	citizens that eagerly came to city hall trying	2	citizens are here today stating their
3	to get their voices heard. And in that meeting	3	opposition. I have already gone on the record
4	they had a very hard time trying to allow them	4	and the City of Gulfport we speak through our
5	an opportunity to say they did not want this	5	minutes. And Holmes-Hines in the
6	permitting process to take place.	6	reconsideration vote decided that this is not
7	With that happening, we decided	7	going to be something that is going to benefit
8	that we would start meeting in little concepts	8	the area since I cannot get a leisure service
9	of meeting, but there was no city discussion	9	director or a leisure service person to even
10	from leisure services. I do not feel that the	10	come in and speak to the citizens that this is
11	city will be able to place a park there. And	11	impacting. And that's very irregular in the
		12	
12	that's the reason I offered a motion of		business of the City of Gulfport. They should
13	reconsideration to get the vote for	13	be able to have access to that director or to
14	Holmes-Hines out of this picture, because I	14	the mayer to give those comments, as well as
15	know we can't afford this.	15	myself and the council which they have not been
16	From that discussion has gone on	16	able, outside of hostility, to give those
17	from planning, my understanding is that they	17	comments. So I would hope that you extend that
18	denied it at this time. Zoning, which approved	18	period at least 14 days would be helpful. And
19	it, and it will then come before city council.	19	we appreciate you are giving that acceptance
20	My understanding is before you, DEQ, get	20	today?
21	involved in this, you have to have a vote of	21	MR. JERRY CAIN:
22	confidence from the City of Gulfport; is that	22	Yes, ma'am. I'm comfortable with
22	correct?	23	giving you two additional weeks, so that will
		23	be 14 days from now, I don't have a calendar.
24	MR. JERRY CAIN:		
25	Well, what we have to have is any	25	ELLA HOLMES-HINES:
	Page 22		Page 24
	Page 22		Page 24
1	permit issued of local approval.	1	I greatly appreciate that. On
1 2	_	1 2	
	permit issued of local approval.		I greatly appreciate that. On
2 3	permit issued of local approval. ELLA HOLMES-HINES: At this time you do not have	2	I greatly appreciate that. On your permitting board, how are they chosen? MR. JERRY CAIN:
2 3 4	permit issued of local approval. ELLA HOLMES-HINES: At this time you do not have local approval based on our planning	2 3 4	I greatly appreciate that. On your permitting board, how are they chosen? MR. JERRY CAIN: They are, and I can go through
2 3 4 5	permit issued of local approval. ELLA HOLMES-HINES: At this time you do not have local approval based on our planning commission. And I would hope that once that	2 3 4 5	I greatly appreciate that. On your permitting board, how are they chosen? MR. JERRY CAIN: They are, and I can go through and tell you who they are, they are heads of
2 3 4 5 6	permit issued of local approval. ELLA HOLMES-HINES: At this time you do not have local approval based on our planning commission. And I would hope that once that this hearing is taking place, that we could	2 3 4 5 6	I greatly appreciate that. On your permitting board, how are they chosen? MR. JERRY CAIN: They are, and I can go through and tell you who they are, they are heads of agencies first of all, they're established
2 3 4 5 6 7	permit issued of local approval. ELLA HOLMES-HINES: At this time you do not have local approval based on our planning commission. And I would hope that once that this hearing is taking place, that we could have an opportunity to give you more comments.	2 3 4 5 6 7	I greatly appreciate that. On your permitting board, how are they chosen? MR. JERRY CAIN: They are, and I can go through and tell you who they are, they are heads of agencies first of all, they're established by statute. And they are heads of agencies
2 3 4 5 6 7 8	permit issued of local approval. ELLA HOLMES-HINES: At this time you do not have local approval based on our planning commission. And I would hope that once that this hearing is taking place, that we could have an opportunity to give you more comments. I was concerned very much when you said that	2 3 4 5 6 7 8	I greatly appreciate that. On your permitting board, how are they chosen? MR. JERRY CAIN: They are, and I can go through and tell you who they are, they are heads of agencies first of all, they're established by statute. And they are heads of agencies identified as having interest in environmental
2 3 4 5 6 7 8 9	permit issued of local approval. ELLA HOLMES-HINES: At this time you do not have local approval based on our planning commission. And I would hope that once that this hearing is taking place, that we could have an opportunity to give you more comments. I was concerned very much when you said that your written comment period will be at the end	2 3 4 5 6 7 8 9	I greatly appreciate that. On your permitting board, how are they chosen? MR. JERRY CAIN: They are, and I can go through and tell you who they are, they are heads of agencies first of all, they're established by statute. And they are heads of agencies identified as having interest in environmental concern.
2 3 4 5 6 7 8 9 10	permit issued of local approval. ELLA HOLMES-HINES: At this time you do not have local approval based on our planning commission. And I would hope that once that this hearing is taking place, that we could have an opportunity to give you more comments. I was concerned very much when you said that your written comment period will be at the end of this week. Why is that such a short period?	2 3 4 5 6 7 8 9 10	I greatly appreciate that. On your permitting board, how are they chosen? MR. JERRY CAIN: They are, and I can go through and tell you who they are, they are heads of agencies first of all, they're established by statute. And they are heads of agencies identified as having interest in environmental concern. ELLA HOLMES-HINES:
2 3 4 5 6 7 8 9 10 11	permit issued of local approval. ELLA HOLMES-HINES: At this time you do not have local approval based on our planning commission. And I would hope that once that this hearing is taking place, that we could have an opportunity to give you more comments. I was concerned very much when you said that your written comment period will be at the end of this week. Why is that such a short period? MR. JERRY CAIN:	2 3 4 5 6 7 8 9 10 11	I greatly appreciate that. On your permitting board, how are they chosen? MR. JERRY CAIN: They are, and I can go through and tell you who they are, they are heads of agencies first of all, they're established by statute. And they are heads of agencies identified as having interest in environmental concern. ELLA HOLMES-HINES: Can you give us those.
2 3 4 5 6 7 8 9 10 11 12	permit issued of local approval. ELLA HOLMES-HINES: At this time you do not have local approval based on our planning commission. And I would hope that once that this hearing is taking place, that we could have an opportunity to give you more comments. I was concerned very much when you said that your written comment period will be at the end of this week. Why is that such a short period? MR. JERRY CAIN: Actually there's been a notice of	2 3 4 5 6 7 8 9 10 11 12	I greatly appreciate that. On your permitting board, how are they chosen? MR. JERRY CAIN: They are, and I can go through and tell you who they are, they are heads of agencies first of all, they're established by statute. And they are heads of agencies identified as having interest in environmental concern. ELLA HOLMES-HINES: Can you give us those. MR. JERRY CAIN:
2 3 4 5 6 7 8 9 10 11 12 13	permit issued of local approval. ELLA HOLMES-HINES: At this time you do not have local approval based on our planning commission. And I would hope that once that this hearing is taking place, that we could have an opportunity to give you more comments. I was concerned very much when you said that your written comment period will be at the end of this week. Why is that such a short period? MR. JERRY CAIN: Actually there's been a notice of 30 days, a 30-day period is when traditionally	2 3 4 5 6 7 8 9 10 11 12 13	I greatly appreciate that. On your permitting board, how are they chosen? MR. JERRY CAIN: They are, and I can go through and tell you who they are, they are heads of agencies first of all, they're established by statute. And they are heads of agencies identified as having interest in environmental concern. ELLA HOLMES-HINES: Can you give us those. MR. JERRY CAIN: I can tell you. By law the
2 3 4 5 6 7 8 9 10 11 12	permit issued of local approval. ELLA HOLMES-HINES: At this time you do not have local approval based on our planning commission. And I would hope that once that this hearing is taking place, that we could have an opportunity to give you more comments. I was concerned very much when you said that your written comment period will be at the end of this week. Why is that such a short period? MR. JERRY CAIN: Actually there's been a notice of 30 days, a 30-day period is when traditionally people submit written comments.	2 3 4 5 6 7 8 9 10 11 12 13 14	I greatly appreciate that. On your permitting board, how are they chosen? MR. JERRY CAIN: They are, and I can go through and tell you who they are, they are heads of agencies first of all, they're established by statute. And they are heads of agencies identified as having interest in environmental concern. ELLA HOLMES-HINES: Can you give us those. MR. JERRY CAIN: I can tell you. By law the permit board is composed of the Chief of the
2 3 4 5 6 7 8 9 10 11 12 13	permit issued of local approval. ELLA HOLMES-HINES: At this time you do not have local approval based on our planning commission. And I would hope that once that this hearing is taking place, that we could have an opportunity to give you more comments. I was concerned very much when you said that your written comment period will be at the end of this week. Why is that such a short period? MR. JERRY CAIN: Actually there's been a notice of 30 days, a 30-day period is when traditionally	2 3 4 5 6 7 8 9 10 11 12 13	I greatly appreciate that. On your permitting board, how are they chosen? MR. JERRY CAIN: They are, and I can go through and tell you who they are, they are heads of agencies first of all, they're established by statute. And they are heads of agencies identified as having interest in environmental concern. ELLA HOLMES-HINES: Can you give us those. MR. JERRY CAIN: I can tell you. By law the
2 3 4 5 6 7 8 9 10 11 12 13 14	permit issued of local approval. ELLA HOLMES-HINES: At this time you do not have local approval based on our planning commission. And I would hope that once that this hearing is taking place, that we could have an opportunity to give you more comments. I was concerned very much when you said that your written comment period will be at the end of this week. Why is that such a short period? MR. JERRY CAIN: Actually there's been a notice of 30 days, a 30-day period is when traditionally people submit written comments. ELLA HOLMES-HINES:	2 3 4 5 6 7 8 9 10 11 12 13 14	I greatly appreciate that. On your permitting board, how are they chosen? MR. JERRY CAIN: They are, and I can go through and tell you who they are, they are heads of agencies first of all, they're established by statute. And they are heads of agencies identified as having interest in environmental concern. ELLA HOLMES-HINES: Can you give us those. MR. JERRY CAIN: I can tell you. By law the permit board is composed of the Chief of the
2 3 4 5 6 7 8 9 10 11 12 13 14 15	permit issued of local approval. ELLA HOLMES-HINES: At this time you do not have local approval based on our planning commission. And I would hope that once that this hearing is taking place, that we could have an opportunity to give you more comments. I was concerned very much when you said that your written comment period will be at the end of this week. Why is that such a short period? MR. JERRY CAIN: Actually there's been a notice of 30 days, a 30-day period is when traditionally people submit written comments.	2 3 4 5 6 7 8 9 10 11 12 13 14 15	I greatly appreciate that. On your permitting board, how are they chosen? MR. JERRY CAIN: They are, and I can go through and tell you who they are, they are heads of agencies first of all, they're established by statute. And they are heads of agencies identified as having interest in environmental concern. ELLA HOLMES-HINES: Can you give us those. MR. JERRY CAIN: I can tell you. By law the permit board is composed of the Chief of the Bureau of Environmental Health with the State
2 3 4 5 6 7 8 9 10 11 12 13 14 15 16 17	permit issued of local approval. ELLA HOLMES-HINES: At this time you do not have local approval based on our planning commission. And I would hope that once that this hearing is taking place, that we could have an opportunity to give you more comments. I was concerned very much when you said that your written comment period will be at the end of this week. Why is that such a short period? MR. JERRY CAIN: Actually there's been a notice of 30 days, a 30-day period is when traditionally people submit written comments. ELLA HOLMES-HINES: Can you expand that time? MR. JERRY CAIN:	2 3 4 5 6 7 8 9 10 11 12 13 14 15 16	I greatly appreciate that. On your permitting board, how are they chosen? MR. JERRY CAIN: They are, and I can go through and tell you who they are, they are heads of agencies first of all, they're established by statute. And they are heads of agencies identified as having interest in environmental concern. ELLA HOLMES-HINES: Can you give us those. MR. JERRY CAIN: I can tell you. By law the permit board is composed of the Chief of the Bureau of Environmental Health with the State Department of Health, the Director of Wildlife, Fisheries the Department of Wildlife,
2 3 4 5 6 7 8 9 10 11 12 13 14 15 16 17 18	permit issued of local approval. ELLA HOLMES-HINES: At this time you do not have local approval based on our planning commission. And I would hope that once that this hearing is taking place, that we could have an opportunity to give you more comments. I was concerned very much when you said that your written comment period will be at the end of this week. Why is that such a short period? MR. JERRY CAIN: Actually there's been a notice of 30 days, a 30-day period is when traditionally people submit written comments. ELLA HOLMES-HINES: Can you expand that time? MR. JERRY CAIN: Sure I can.	2 3 4 5 6 7 8 9 10 11 12 13 14 15 16 17 18	I greatly appreciate that. On your permitting board, how are they chosen? MR. JERRY CAIN: They are, and I can go through and tell you who they are, they are heads of agencies first of all, they're established by statute. And they are heads of agencies identified as having interest in environmental concern. ELLA HOLMES-HINES: Can you give us those. MR. JERRY CAIN: I can tell you. By law the permit board is composed of the Chief of the Bureau of Environmental Health with the State Department of Health, the Director of Wildlife, Fisheries the Department of Wildlife, Fisheries and Parks, the Director of the Office
2 3 4 5 6 7 8 9 10 11 12 13 14 15 16 17 18 19	permit issued of local approval. ELLA HOLMES-HINES: At this time you do not have local approval based on our planning commission. And I would hope that once that this hearing is taking place, that we could have an opportunity to give you more comments. I was concerned very much when you said that your written comment period will be at the end of this week. Why is that such a short period? MR. JERRY CAIN: Actually there's been a notice of 30 days, a 30-day period is when traditionally people submit written comments. ELLA HOLMES-HINES: Can you expand that time? MR. JERRY CAIN: Sure I can. ELLA HOLMES-HINES:	2 3 4 5 6 7 8 9 10 11 12 13 14 15 16 17 18 19	I greatly appreciate that. On your permitting board, how are they chosen? MR. JERRY CAIN: They are, and I can go through and tell you who they are, they are heads of agencies first of all, they're established by statute. And they are heads of agencies identified as having interest in environmental concern. ELLA HOLMES-HINES: Can you give us those. MR. JERRY CAIN: I can tell you. By law the permit board is composed of the Chief of the Bureau of Environmental Health with the State Department of Health, the Director of Wildlife, Fisheries the Department of Wildlife, Fisheries and Parks, the Director of the Office of Land and Water Resources within the
2 3 4 5 6 7 8 9 10 11 12 13 14 15 16 17 18 19 20	permit issued of local approval. ELLA HOLMES-HINES: At this time you do not have local approval based on our planning commission. And I would hope that once that this hearing is taking place, that we could have an opportunity to give you more comments. I was concerned very much when you said that your written comment period will be at the end of this week. Why is that such a short period? MR. JERRY CAIN: Actually there's been a notice of 30 days, a 30-day period is when traditionally people submit written comments. ELLA HOLMES-HINES: Can you expand that time? MR. JERRY CAIN: Sure I can. ELLA HOLMES-HINES: It would be most helpful to do	2 3 4 5 6 7 8 9 10 11 12 13 14 15 16 17 18 19 20	I greatly appreciate that. On your permitting board, how are they chosen? MR. JERRY CAIN: They are, and I can go through and tell you who they are, they are heads of agencies first of all, they're established by statute. And they are heads of agencies identified as having interest in environmental concern. ELLA HOLMES-HINES: Can you give us those. MR. JERRY CAIN: I can tell you. By law the permit board is composed of the Chief of the Bureau of Environmental Health with the State Department of Health, the Director of Wildlife, Fisheries the Department of Wildlife, Fisheries and Parks, the Director of the Office of Land and Water Resources within the Department of Environmental Quality, the
2 3 4 5 6 7 8 9 10 11 12 13 14 15 16 17 18 19 20 21	permit issued of local approval. ELLA HOLMES-HINES: At this time you do not have local approval based on our planning commission. And I would hope that once that this hearing is taking place, that we could have an opportunity to give you more comments. I was concerned very much when you said that your written comment period will be at the end of this week. Why is that such a short period? MR. JERRY CAIN: Actually there's been a notice of 30 days, a 30-day period is when traditionally people submit written comments. ELLA HOLMES-HINES: Can you expand that time? MR. JERRY CAIN: Sure I can. ELLA HOLMES-HINES: It would be most helpful to do that. Because today you gave a written text,	2 3 4 5 6 7 8 9 10 11 12 13 14 15 16 17 18 19 20 21	I greatly appreciate that. On your permitting board, how are they chosen? MR. JERRY CAIN: They are, and I can go through and tell you who they are, they are heads of agencies first of all, they're established by statute. And they are heads of agencies identified as having interest in environmental concern. ELLA HOLMES-HINES: Can you give us those. MR. JERRY CAIN: I can tell you. By law the permit board is composed of the Chief of the Bureau of Environmental Health with the State Department of Health, the Director of Wildlife, Fisheries the Department of Wildlife, Fisheries and Parks, the Director of the Office of Land and Water Resources within the Department of Environmental Quality, the Supervisor of the State Oil and Gas Board, the
2 3 4 5 6 7 8 9 10 11 12 13 14 15 16 17 18 19 20 21 22	permit issued of local approval. ELLA HOLMES-HINES: At this time you do not have local approval based on our planning commission. And I would hope that once that this hearing is taking place, that we could have an opportunity to give you more comments. I was concerned very much when you said that your written comment period will be at the end of this week. Why is that such a short period? MR. JERRY CAIN: Actually there's been a notice of 30 days, a 30-day period is when traditionally people submit written comments. ELLA HOLMES-HINES: Can you expand that time? MR. JERRY CAIN: Sure I can. ELLA HOLMES-HINES: It would be most helpful to do that. Because today you gave a written text, of course, that was not in the library for	2 3 4 5 6 7 8 9 10 11 12 13 14 15 16 17 18 19 20 21 22	I greatly appreciate that. On your permitting board, how are they chosen? MR. JERRY CAIN: They are, and I can go through and tell you who they are, they are heads of agencies first of all, they're established by statute. And they are heads of agencies identified as having interest in environmental concern. ELLA HOLMES-HINES: Can you give us those. MR. JERRY CAIN: I can tell you. By law the permit board is composed of the Chief of the Bureau of Environmental Health with the State Department of Health, the Director of Wildlife, Fisheries the Department of Wildlife, Fisheries and Parks, the Director of the Office of Land and Water Resources within the Department of Environmental Quality, the Supervisor of the State Oil and Gas Board, the Director of the Department of Marine Resources,
2 3 4 5 6 7 8 9 10 11 12 13 14 15 16 17 18 19 20 21 22 23	permit issued of local approval. ELLA HOLMES-HINES: At this time you do not have local approval based on our planning commission. And I would hope that once that this hearing is taking place, that we could have an opportunity to give you more comments. I was concerned very much when you said that your written comment period will be at the end of this week. Why is that such a short period? MR. JERRY CAIN: Actually there's been a notice of 30 days, a 30-day period is when traditionally people submit written comments. ELLA HOLMES-HINES: Can you expand that time? MR. JERRY CAIN: Sure I can. ELLA HOLMES-HINES: It would be most helpful to do that. Because today you gave a written text, of course, that was not in the library for public disclosure and so, therefore, those	2 3 4 5 6 7 8 9 10 11 12 13 14 15 16 17 18 19 20 21 22 23	I greatly appreciate that. On your permitting board, how are they chosen? MR. JERRY CAIN: They are, and I can go through and tell you who they are, they are heads of agencies first of all, they're established by statute. And they are heads of agencies identified as having interest in environmental concern. ELLA HOLMES-HINES: Can you give us those. MR. JERRY CAIN: I can tell you. By law the permit board is composed of the Chief of the Bureau of Environmental Health with the State Department of Health, the Director of Wildlife, Fisheries the Department of Wildlife, Fisheries and Parks, the Director of the Office of Land and Water Resources within the Department of Environmental Quality, the Supervisor of the State Oil and Gas Board, the Director of the Office of Geology in the
2 3 4 5 6 7 8 9 10 11 12 13 14 15 16 17 18 19 20 21 22 23 24	<pre>permit issued of local approval. ELLA HOLMES-HINES: At this time you do not have local approval based on our planning commission. And I would hope that once that this hearing is taking place, that we could have an opportunity to give you more comments. I was concerned very much when you said that your written comment period will be at the end of this week. Why is that such a short period? MR. JERRY CAIN: Actually there's been a notice of 30 days, a 30-day period is when traditionally people submit written comments. ELLA HOLMES-HINES: Can you expand that time? MR. JERRY CAIN: Sure I can. ELLA HOLMES-HINES: It would be most helpful to do that. Because today you gave a written text, of course, that was not in the library for public disclosure and so, therefore, those comments that you gave we would like an</pre>	2 3 4 5 6 7 8 9 10 11 12 13 14 15 16 17 18 19 20 21 22 23 24	I greatly appreciate that. On your permitting board, how are they chosen? MR. JERRY CAIN: They are, and I can go through and tell you who they are, they are heads of agencies first of all, they're established by statute. And they are heads of agencies identified as having interest in environmental concern. ELLA HOLMES-HINES: Can you give us those. MR. JERRY CAIN: I can tell you. By law the permit board is composed of the Chief of the Bureau of Environmental Health with the State Department of Health, the Director of Wildlife, Fisheries and Parks, the Director of the Office of Land and Water Resources within the Department of Environmental Quality, the Supervisor of the State Oil and Gas Board, the Director of the Office of Geology in the Department of Environmental Quality, and the
2 3 4 5 6 7 8 9 10 11 12 13 14 15 16 17 18 19 20 21 22 23	permit issued of local approval. ELLA HOLMES-HINES: At this time you do not have local approval based on our planning commission. And I would hope that once that this hearing is taking place, that we could have an opportunity to give you more comments. I was concerned very much when you said that your written comment period will be at the end of this week. Why is that such a short period? MR. JERRY CAIN: Actually there's been a notice of 30 days, a 30-day period is when traditionally people submit written comments. ELLA HOLMES-HINES: Can you expand that time? MR. JERRY CAIN: Sure I can. ELLA HOLMES-HINES: It would be most helpful to do that. Because today you gave a written text, of course, that was not in the library for public disclosure and so, therefore, those	2 3 4 5 6 7 8 9 10 11 12 13 14 15 16 17 18 19 20 21 22 23	I greatly appreciate that. On your permitting board, how are they chosen? MR. JERRY CAIN: They are, and I can go through and tell you who they are, they are heads of agencies first of all, they're established by statute. And they are heads of agencies identified as having interest in environmental concern. ELLA HOLMES-HINES: Can you give us those. MR. JERRY CAIN: I can tell you. By law the permit board is composed of the Chief of the Bureau of Environmental Health with the State Department of Health, the Director of Wildlife, Fisheries the Department of Wildlife, Fisheries and Parks, the Director of the Office of Land and Water Resources within the Department of Environmental Quality, the Supervisor of the State Oil and Gas Board, the Director of the Office of Geology in the
2 3 4 5 6 7 8 9 10 11 12 13 14 15 16 17 18 19 20 21 22 23 24	<pre>permit issued of local approval. ELLA HOLMES-HINES: At this time you do not have local approval based on our planning commission. And I would hope that once that this hearing is taking place, that we could have an opportunity to give you more comments. I was concerned very much when you said that your written comment period will be at the end of this week. Why is that such a short period? MR. JERRY CAIN: Actually there's been a notice of 30 days, a 30-day period is when traditionally people submit written comments. ELLA HOLMES-HINES: Can you expand that time? MR. JERRY CAIN: Sure I can. ELLA HOLMES-HINES: It would be most helpful to do that. Because today you gave a written text, of course, that was not in the library for public disclosure and so, therefore, those comments that you gave we would like an</pre>	2 3 4 5 6 7 8 9 10 11 12 13 14 15 16 17 18 19 20 21 22 23 24	I greatly appreciate that. On your permitting board, how are they chosen? MR. JERRY CAIN: They are, and I can go through and tell you who they are, they are heads of agencies first of all, they're established by statute. And they are heads of agencies identified as having interest in environmental concern. ELLA HOLMES-HINES: Can you give us those. MR. JERRY CAIN: I can tell you. By law the permit board is composed of the Chief of the Bureau of Environmental Health with the State Department of Health, the Director of Wildlife, Fisheries and Parks, the Director of the Office of Land and Water Resources within the Department of Environmental Quality, the Supervisor of the State Oil and Gas Board, the Director of the Office of Geology in the Department of Environmental Quality, and the

6 (Pages 21 to 24)

Page 23

		1	
	Page 25	1	Page 27
1.	_	.	-
	ELLA HOLMES-HINES:		stream like Brickyard Bayou, it represents a
2	Thank you. The other comment I	2	small amount of flow that goes in that bayou.
3	wanted to make is Brickyard Bayou. I'm	3	What we will do is reopen this issue.
4	concerned about the selection of the two	4	ELLA HOLMES-HINES:
5	million gallons water per day. Brickyard Bayou	5	Thank you. Well, you've made two
6	is in an area where I, as a representative,	6	concessions and I'm very happy, and I will
7	have an area called Bayou View West. Bayou	7	yield but I will have more comments, thank you,
8	View West had to be bought out in the tune of	8	sir.
9	18 million dollars because of the flooding in	9	MR. JERRY CAIN:
10	that area. We started at 8th Avenue and then	10	I appreciate the decorum
11	we moved across Hewes Avenue. But one of the	11	everybody is showing, but we have a lot of
12	things that was most tragic is that that	12	speakers so if we could limit our thoughts so
13	cleanup process of Brickyard Bayou did not	13	that we could go on and get out of here before
14	assist in those homes bought, buyout. We were	14	tomorrow. Mr. Rip Daniels.
15	told that in order to look at leaving those	15	RIP DANIELS:
16	residents near Brickyard Bayou, we would need	16	I would like to yield right now
17	at least 55 million dollars.	17	to the folks in the area. I will speak later.
18	So I'm concerned now that we have	18	I know they want to speak.
19	gone through uprooting over 200 families and	19	MR. JERRY CAIN:
20	now we are saying we are still able to	20	Representative Frances
21	discharge two million gallons per day.	21	Fredericks.
22	Now, if I was the federal	22	REPRESENTATIVE FRANCES FREDERICKS:
23	government and FEMA, I would be looking for	23	Thank you, so very much. I live
24	some of the money back, because that tells me	24	in the area, I've been living in the area since
25	that maybe we didn't do our homework well	25	1966. I'm in walking distance of the proposed
	Page 26		Page 28
1	enough because it should not be able to accept	1	park. I was present when we went before the
2	enough because it should not be able to accept anymore water based on an 18 million dollar	2	park. I was present when we went before the zoning board and the planning board. The
2 3	enough because it should not be able to accept anymore water based on an 18 million dollar buyout, and now here today we are hearing that	2 3	park. I was present when we went before the zoning board and the planning board. The zoning board denied us and favored Mr. Fore.
2 3 4	enough because it should not be able to accept anymore water based on an 18 million dollar buyout, and now here today we are hearing that two million gallons will be placed into this	2 3 4	park. I was present when we went before the zoning board and the planning board. The zoning board denied us and favored Mr. Fore. The planning board denied Mr. Fore and favored
2 3 4 5	enough because it should not be able to accept anymore water based on an 18 million dollar buyout, and now here today we are hearing that two million gallons will be placed into this facility. Have you issued any of the concerns	2 3 4 5	park. I was present when we went before the zoning board and the planning board. The zoning board denied us and favored Mr. Fore. The planning board denied Mr. Fore and favored us, and I do have copies of that for you.
2 3 4 5 6	enough because it should not be able to accept anymore water based on an 18 million dollar buyout, and now here today we are hearing that two million gallons will be placed into this	2 3 4 5 6	park. I was present when we went before the zoning board and the planning board. The zoning board denied us and favored Mr. Fore. The planning board denied Mr. Fore and favored us, and I do have copies of that for you. I also have copies to let you see
2 3 4 5 6 7	enough because it should not be able to accept anymore water based on an 18 million dollar buyout, and now here today we are hearing that two million gallons will be placed into this facility. Have you issued any of the concerns about the water being able to take on this type of excess?	2 3 4 5 6 7	park. I was present when we went before the zoning board and the planning board. The zoning board denied us and favored Mr. Fore. The planning board denied Mr. Fore and favored us, and I do have copies of that for you. I also have copies to let you see that this area is not zoned for a park. We
2 3 4 5 6 7 8	enough because it should not be able to accept anymore water based on an 18 million dollar buyout, and now here today we are hearing that two million gallons will be placed into this facility. Have you issued any of the concerns about the water being able to take on this type of excess? MR. JERRY CAIN:	2 3 4 5 6 7 8	park. I was present when we went before the zoning board and the planning board. The zoning board denied us and favored Mr. Fore. The planning board denied Mr. Fore and favored us, and I do have copies of that for you. I also have copies to let you see that this area is not zoned for a park. We have been misled. We cannot have a park there,
2 3 4 5 6 7 8 9	enough because it should not be able to accept anymore water based on an 18 million dollar buyout, and now here today we are hearing that two million gallons will be placed into this facility. Have you issued any of the concerns about the water being able to take on this type of excess? MR. JERRY CAIN: I think what your question is	2 3 4 5 6 7 8 9	park. I was present when we went before the zoning board and the planning board. The zoning board denied us and favored Mr. Fore. The planning board denied Mr. Fore and favored us, and I do have copies of that for you. I also have copies to let you see that this area is not zoned for a park. We have been misled. We cannot have a park there, it would have to be rezoned. I would like to
2 3 4 5 6 7 8 9 10	enough because it should not be able to accept anymore water based on an 18 million dollar buyout, and now here today we are hearing that two million gallons will be placed into this facility. Have you issued any of the concerns about the water being able to take on this type of excess? MR. JERRY CAIN: I think what your question is have we considered whether or not two million	2 3 4 5 6 7 8 9 10	park. I was present when we went before the zoning board and the planning board. The zoning board denied us and favored Mr. Fore. The planning board denied Mr. Fore and favored us, and I do have copies of that for you. I also have copies to let you see that this area is not zoned for a park. We have been misled. We cannot have a park there, it would have to be rezoned. I would like to talk to you for just a minute about the
2 3 4 5 6 7 8 9 10 11	enough because it should not be able to accept anymore water based on an 18 million dollar buyout, and now here today we are hearing that two million gallons will be placed into this facility. Have you issued any of the concerns about the water being able to take on this type of excess? MR. JERRY CAIN: I think what your question is have we considered whether or not two million gallons a day will contribute to flooding, is	2 3 4 5 6 7 8 9 10 11	park. I was present when we went before the zoning board and the planning board. The zoning board denied us and favored Mr. Fore. The planning board denied Mr. Fore and favored us, and I do have copies of that for you. I also have copies to let you see that this area is not zoned for a park. We have been misled. We cannot have a park there, it would have to be rezoned. I would like to talk to you for just a minute about the location of the proposed pit.
2 3 4 5 6 7 8 9 10 11 12	enough because it should not be able to accept anymore water based on an 18 million dollar buyout, and now here today we are hearing that two million gallons will be placed into this facility. Have you issued any of the concerns about the water being able to take on this type of excess? MR. JERRY CAIN: I think what your question is have we considered whether or not two million gallons a day will contribute to flooding, is that your question?	2 3 4 5 6 7 8 9 10 11 12	park. I was present when we went before the zoning board and the planning board. The zoning board denied us and favored Mr. Fore. The planning board denied Mr. Fore and favored us, and I do have copies of that for you. I also have copies to let you see that this area is not zoned for a park. We have been misled. We cannot have a park there, it would have to be rezoned. I would like to talk to you for just a minute about the location of the proposed pit. You are going to be mining an
2 3 4 5 6 7 8 9 10 11 12 13	enough because it should not be able to accept anymore water based on an 18 million dollar buyout, and now here today we are hearing that two million gallons will be placed into this facility. Have you issued any of the concerns about the water being able to take on this type of excess? MR. JERRY CAIN: I think what your question is have we considered whether or not two million gallons a day will contribute to flooding, is that your question? ELLA HOLMES-HINES:	2 3 4 5 6 7 8 9 10 11 12 13	park. I was present when we went before the zoning board and the planning board. The zoning board denied us and favored Mr. Fore. The planning board denied Mr. Fore and favored us, and I do have copies of that for you. I also have copies to let you see that this area is not zoned for a park. We have been misled. We cannot have a park there, it would have to be rezoned. I would like to talk to you for just a minute about the location of the proposed pit. You are going to be mining an area parallel to 34th Avenue. If there is 112
2 3 4 5 6 7 8 9 10 11 12 13 14	enough because it should not be able to accept anymore water based on an 18 million dollar buyout, and now here today we are hearing that two million gallons will be placed into this facility. Have you issued any of the concerns about the water being able to take on this type of excess? MR. JERRY CAIN: I think what your question is have we considered whether or not two million gallons a day will contribute to flooding, is that your question? ELLA HOLMES-HINES: That's correct.	2 3 4 5 6 7 8 9 10 11 12 13 14	park. I was present when we went before the zoning board and the planning board. The zoning board denied us and favored Mr. Fore. The planning board denied Mr. Fore and favored us, and I do have copies of that for you. I also have copies to let you see that this area is not zoned for a park. We have been misled. We cannot have a park there, it would have to be rezoned. I would like to talk to you for just a minute about the location of the proposed pit. You are going to be mining an area parallel to 34th Avenue. If there is 112 acres of land, you do not have to mine that in
2 3 4 5 6 7 8 9 10 11 12 13 14 15	enough because it should not be able to accept anymore water based on an 18 million dollar buyout, and now here today we are hearing that two million gallons will be placed into this facility. Have you issued any of the concerns about the water being able to take on this type of excess? MR. JERRY CAIN: I think what your question is have we considered whether or not two million gallons a day will contribute to flooding, is that your question? ELLA HOLMES-HINES: That's correct. MR. JERRY CAIN:	2 3 4 5 6 7 8 9 10 11 12 13 14 15	park. I was present when we went before the zoning board and the planning board. The zoning board denied us and favored Mr. Fore. The planning board denied Mr. Fore and favored us, and I do have copies of that for you. I also have copies to let you see that this area is not zoned for a park. We have been misled. We cannot have a park there, it would have to be rezoned. I would like to talk to you for just a minute about the location of the proposed pit. You are going to be mining an area parallel to 34th Avenue. If there is 112 acres of land, you do not have to mine that in our face. That will put that pit directly in
2 3 4 5 6 7 8 9 10 11 12 13 14 15 16	enough because it should not be able to accept anymore water based on an 18 million dollar buyout, and now here today we are hearing that two million gallons will be placed into this facility. Have you issued any of the concerns about the water being able to take on this type of excess? MR. JERRY CAIN: I think what your question is have we considered whether or not two million gallons a day will contribute to flooding, is that your question? ELLA HOLMES-HINES: That's correct. MR. JERRY CAIN: Two million gallons sounds like a	2 3 4 5 6 7 8 9 10 11 12 13 14 15 16	park. I was present when we went before the zoning board and the planning board. The zoning board denied us and favored Mr. Fore. The planning board denied Mr. Fore and favored us, and I do have copies of that for you. I also have copies to let you see that this area is not zoned for a park. We have been misled. We cannot have a park there, it would have to be rezoned. I would like to talk to you for just a minute about the location of the proposed pit. You are going to be mining an area parallel to 34th Avenue. If there is 112 acres of land, you do not have to mine that in our face. That will put that pit directly in front of Greater Mount Rest Church and all of
2 3 4 5 6 7 8 9 10 11 12 13 14 15 16 17	enough because it should not be able to accept anymore water based on an 18 million dollar buyout, and now here today we are hearing that two million gallons will be placed into this facility. Have you issued any of the concerns about the water being able to take on this type of excess? MR. JERRY CAIN: I think what your question is have we considered whether or not two million gallons a day will contribute to flooding, is that your question? ELLA HOLMES-HINES: That's correct. MR. JERRY CAIN: Two million gallons sounds like a lot of water.	2 3 4 5 6 7 8 9 10 11 12 13 14 15 16 17	park. I was present when we went before the zoning board and the planning board. The zoning board denied us and favored Mr. Fore. The planning board denied Mr. Fore and favored us, and I do have copies of that for you. I also have copies to let you see that this area is not zoned for a park. We have been misled. We cannot have a park there, it would have to be rezoned. I would like to talk to you for just a minute about the location of the proposed pit. You are going to be mining an area parallel to 34th Avenue. If there is 112 acres of land, you do not have to mine that in our face. That will put that pit directly in front of Greater Mount Rest Church and all of the children who walk up and down that area to
2 3 4 5 6 7 8 9 10 11 12 13 14 15 16 17 18	enough because it should not be able to accept anymore water based on an 18 million dollar buyout, and now here today we are hearing that two million gallons will be placed into this facility. Have you issued any of the concerns about the water being able to take on this type of excess? MR. JERRY CAIN: I think what your question is have we considered whether or not two million gallons a day will contribute to flooding, is that your question? ELLA HOLMES-HINES: That's correct. MR. JERRY CAIN: Two million gallons sounds like a lot of water. ELLA HOLMES-HINES:	2 3 4 5 6 7 8 9 10 11 12 13 14 15 16 17 18	park. I was present when we went before the zoning board and the planning board. The zoning board denied us and favored Mr. Fore. The planning board denied Mr. Fore and favored us, and I do have copies of that for you. I also have copies to let you see that this area is not zoned for a park. We have been misled. We cannot have a park there, it would have to be rezoned. I would like to talk to you for just a minute about the location of the proposed pit. You are going to be mining an area parallel to 34th Avenue. If there is 112 acres of land, you do not have to mine that in our face. That will put that pit directly in front of Greater Mount Rest Church and all of the children who walk up and down that area to school would have to pass that pit which would
2 3 4 5 6 7 8 9 10 11 12 13 14 15 16 17 18 19	enough because it should not be able to accept anymore water based on an 18 million dollar buyout, and now here today we are hearing that two million gallons will be placed into this facility. Have you issued any of the concerns about the water being able to take on this type of excess? MR. JERRY CAIN: I think what your question is have we considered whether or not two million gallons a day will contribute to flooding, is that your question? ELLA HOLMES-HINES: That's correct. MR. JERRY CAIN: Two million gallons sounds like a lot of water. ELLA HOLMES-HINES: The reason that we think it is is	2 3 4 5 6 7 8 9 10 11 12 13 14 15 16 17 18 19	park. I was present when we went before the zoning board and the planning board. The zoning board denied us and favored Mr. Fore. The planning board denied Mr. Fore and favored us, and I do have copies of that for you. I also have copies to let you see that this area is not zoned for a park. We have been misled. We cannot have a park there, it would have to be rezoned. I would like to talk to you for just a minute about the location of the proposed pit. You are going to be mining an area parallel to 34th Avenue. If there is 112 acres of land, you do not have to mine that in our face. That will put that pit directly in front of Greater Mount Rest Church and all of the children who walk up and down that area to school would have to pass that pit which would be very enticing to the children going up and
2 3 4 5 6 7 8 9 10 11 12 13 14 15 16 17 18 19 20	enough because it should not be able to accept anymore water based on an 18 million dollar buyout, and now here today we are hearing that two million gallons will be placed into this facility. Have you issued any of the concerns about the water being able to take on this type of excess? MR. JERRY CAIN: I think what your question is have we considered whether or not two million gallons a day will contribute to flooding, is that your question? ELLA HOLMES-HINES: That's correct. MR. JERRY CAIN: Two million gallons sounds like a lot of water. ELLA HOLMES-HINES: The reason that we think it is is because we just completed an 18 million dollar	2 3 4 5 6 7 8 9 10 11 12 13 14 15 16 17 18 19 20	park. I was present when we went before the zoning board and the planning board. The zoning board denied us and favored Mr. Fore. The planning board denied Mr. Fore and favored us, and I do have copies of that for you. I also have copies to let you see that this area is not zoned for a park. We have been misled. We cannot have a park there, it would have to be rezoned. I would like to talk to you for just a minute about the location of the proposed pit. You are going to be mining an area parallel to 34th Avenue. If there is 112 acres of land, you do not have to mine that in our face. That will put that pit directly in front of Greater Mount Rest Church and all of the children who walk up and down that area to school would have to pass that pit which would be very enticing to the children going up and down that area.
2 3 4 5 6 7 8 9 10 11 12 13 14 15 16 17 18 19 20 21	enough because it should not be able to accept anymore water based on an 18 million dollar buyout, and now here today we are hearing that two million gallons will be placed into this facility. Have you issued any of the concerns about the water being able to take on this type of excess? MR. JERRY CAIN: I think what your question is have we considered whether or not two million gallons a day will contribute to flooding, is that your question? ELLA HOLMES-HINES: That's correct. MR. JERRY CAIN: Two million gallons sounds like a lot of water. ELLA HOLMES-HINES: The reason that we think it is is because we just completed an 18 million dollar buyout, that it cannot take anymore water.	2 3 4 5 6 7 8 9 10 11 12 13 14 15 16 17 18 19 20 21	park. I was present when we went before the zoning board and the planning board. The zoning board denied us and favored Mr. Fore. The planning board denied Mr. Fore and favored us, and I do have copies of that for you. I also have copies to let you see that this area is not zoned for a park. We have been misled. We cannot have a park there, it would have to be rezoned. I would like to talk to you for just a minute about the location of the proposed pit. You are going to be mining an area parallel to 34th Avenue. If there is 112 acres of land, you do not have to mine that in our face. That will put that pit directly in front of Greater Mount Rest Church and all of the children who walk up and down that area to school would have to pass that pit which would be very enticing to the children going up and down that area. When you look at this area, you
2 3 4 5 6 7 8 9 10 11 12 13 14 15 16 17 18 19 20 21 22	enough because it should not be able to accept anymore water based on an 18 million dollar buyout, and now here today we are hearing that two million gallons will be placed into this facility. Have you issued any of the concerns about the water being able to take on this type of excess? MR. JERRY CAIN: I think what your question is have we considered whether or not two million gallons a day will contribute to flooding, is that your question? ELLA HOLMES-HINES: That's correct. MR. JERRY CAIN: Two million gallons sounds like a lot of water. ELLA HOLMES-HINES: The reason that we think it is is because we just completed an 18 million dollar buyout, that it cannot take anymore water. MR. JERRY CAIN:	2 3 4 5 6 7 8 9 10 11 12 13 14 15 16 17 18 19 20 21 22	park. I was present when we went before the zoning board and the planning board. The zoning board denied us and favored Mr. Fore. The planning board denied Mr. Fore and favored us, and I do have copies of that for you. I also have copies to let you see that this area is not zoned for a park. We have been misled. We cannot have a park there, it would have to be rezoned. I would like to talk to you for just a minute about the location of the proposed pit. You are going to be mining an area parallel to 34th Avenue. If there is 112 acres of land, you do not have to mine that in our face. That will put that pit directly in front of Greater Mount Rest Church and all of the children who walk up and down that area to school would have to pass that pit which would be very enticing to the children going up and down that area. When you look at this area, you are looking at six residential areas. All have
2 3 4 5 6 7 8 9 10 11 12 13 14 15 16 17 18 19 20 21 22 23	enough because it should not be able to accept anymore water based on an 18 million dollar buyout, and now here today we are hearing that two million gallons will be placed into this facility. Have you issued any of the concerns about the water being able to take on this type of excess? MR. JERRY CAIN: I think what your question is have we considered whether or not two million gallons a day will contribute to flooding, is that your question? ELLA HOLMES-HINES: That's correct. MR. JERRY CAIN: Two million gallons sounds like a lot of water. ELLA HOLMES-HINES: The reason that we think it is is because we just completed an 18 million dollar buyout, that it cannot take anymore water. MR. JERRY CAIN: But when you look at and it is	2 3 4 5 6 7 8 9 10 11 12 13 14 15 16 17 18 19 20 21 22 23	park. I was present when we went before the zoning board and the planning board. The zoning board denied us and favored Mr. Fore. The planning board denied Mr. Fore and favored us, and I do have copies of that for you. I also have copies to let you see that this area is not zoned for a park. We have been misled. We cannot have a park there, it would have to be rezoned. I would like to talk to you for just a minute about the location of the proposed pit. You are going to be mining an area parallel to 34th Avenue. If there is 112 acres of land, you do not have to mine that in our face. That will put that pit directly in front of Greater Mount Rest Church and all of the children who walk up and down that area to school would have to pass that pit which would be very enticing to the children going up and down that area. When you look at this area, you are looking at six residential areas. All have a number of children who attend this school and
2 3 4 5 6 7 8 9 10 11 12 13 14 15 16 17 18 19 20 21 22 23 24	enough because it should not be able to accept anymore water based on an 18 million dollar buyout, and now here today we are hearing that two million gallons will be placed into this facility. Have you issued any of the concerns about the water being able to take on this type of excess? MR. JERRY CAIN: I think what your question is have we considered whether or not two million gallons a day will contribute to flooding, is that your question? ELLA HOLMES-HINES: That's correct. MR. JERRY CAIN: Two million gallons sounds like a lot of water. ELLA HOLMES-HINES: The reason that we think it is is because we just completed an 18 million dollar buyout, that it cannot take anymore water. MR. JERRY CAIN: But when you look at and it is a lot of water, particularly in your category.	2 3 4 5 6 7 8 9 10 11 12 13 14 15 16 17 18 19 20 21 22 23 24	park. I was present when we went before the zoning board and the planning board. The zoning board denied us and favored Mr. Fore. The planning board denied Mr. Fore and favored us, and I do have copies of that for you. I also have copies to let you see that this area is not zoned for a park. We have been misled. We cannot have a park there, it would have to be rezoned. I would like to talk to you for just a minute about the location of the proposed pit. You are going to be mining an area parallel to 34th Avenue. If there is 112 acres of land, you do not have to mine that in our face. That will put that pit directly in front of Greater Mount Rest Church and all of the children who walk up and down that area to school would have to pass that pit which would be very enticing to the children going up and down that area. When you look at this area, you are looking at six residential areas. All have a number of children who attend this school and who has to pass up and down this road. When we
2 3 4 5 6 7 8 9 10 11 12 13 14 15 16 17 18 19 20 21 22 23	enough because it should not be able to accept anymore water based on an 18 million dollar buyout, and now here today we are hearing that two million gallons will be placed into this facility. Have you issued any of the concerns about the water being able to take on this type of excess? MR. JERRY CAIN: I think what your question is have we considered whether or not two million gallons a day will contribute to flooding, is that your question? ELLA HOLMES-HINES: That's correct. MR. JERRY CAIN: Two million gallons sounds like a lot of water. ELLA HOLMES-HINES: The reason that we think it is is because we just completed an 18 million dollar buyout, that it cannot take anymore water. MR. JERRY CAIN: But when you look at and it is	2 3 4 5 6 7 8 9 10 11 12 13 14 15 16 17 18 19 20 21 22 23	park. I was present when we went before the zoning board and the planning board. The zoning board denied us and favored Mr. Fore. The planning board denied Mr. Fore and favored us, and I do have copies of that for you. I also have copies to let you see that this area is not zoned for a park. We have been misled. We cannot have a park there, it would have to be rezoned. I would like to talk to you for just a minute about the location of the proposed pit. You are going to be mining an area parallel to 34th Avenue. If there is 112 acres of land, you do not have to mine that in our face. That will put that pit directly in front of Greater Mount Rest Church and all of the children who walk up and down that area to school would have to pass that pit which would be very enticing to the children going up and down that area. When you look at this area, you are looking at six residential areas. All have a number of children who attend this school and
2 3 4 5 6 7 8 9 10 11 12 13 14 15 16 17 18 19 20 21 22 23 24	enough because it should not be able to accept anymore water based on an 18 million dollar buyout, and now here today we are hearing that two million gallons will be placed into this facility. Have you issued any of the concerns about the water being able to take on this type of excess? MR. JERRY CAIN: I think what your question is have we considered whether or not two million gallons a day will contribute to flooding, is that your question? ELLA HOLMES-HINES: That's correct. MR. JERRY CAIN: Two million gallons sounds like a lot of water. ELLA HOLMES-HINES: The reason that we think it is is because we just completed an 18 million dollar buyout, that it cannot take anymore water. MR. JERRY CAIN: But when you look at and it is a lot of water, particularly in your category.	2 3 4 5 6 7 8 9 10 11 12 13 14 15 16 17 18 19 20 21 22 23 24	park. I was present when we went before the zoning board and the planning board. The zoning board denied us and favored Mr. Fore. The planning board denied Mr. Fore and favored us, and I do have copies of that for you. I also have copies to let you see that this area is not zoned for a park. We have been misled. We cannot have a park there, it would have to be rezoned. I would like to talk to you for just a minute about the location of the proposed pit. You are going to be mining an area parallel to 34th Avenue. If there is 112 acres of land, you do not have to mine that in our face. That will put that pit directly in front of Greater Mount Rest Church and all of the children who walk up and down that area to school would have to pass that pit which would be very enticing to the children going up and down that area. When you look at this area, you are looking at six residential areas. All have a number of children who attend this school and who has to pass up and down this road. When we

Page 2	9
--------	---

1	-		
1	about digging out there for three years, 25	1	this area. We don't need a park. I also
2	feet deep, 48 acres wide, that's going to be a	2	challenge the fact and want to know the answer
3	lot of dust and trash in our homes.	3	to when we started out you told me one hole was
4	At the same time, we are talking	4	going to be out there, and now I hear there's
5	about a port road being built. MDOT is going	5	going to be three holes out there. So I would
6	to come through this same area putting a	1	going to be three notes out there. So I would
		6	like to know how many holes are going to be out
7	highway to take the 18 wheelers off of 49 and	7	there, how are they going to be left, and when
8	place them through our area going to Canal Road	8	they're going to be left, and if we're talking
9	and up to I-10. That's still going to be a lot	9	about three years, that's a long time. MDOT
10	of traffic, a lot of trucks, a lot of danger	10	has not given us a time line. But MDOT is
11	for our children that we can't do nothing about	11	going to give us something for their stay.
12	in the construction phase.	12	From Mr. Fore we get a hole, and I think we
13	So I'm telling you, I'm speaking	13	need more than that if you are going to put
14	against this project. I do not want it. I	14	
15			that type of problem on us.
	don't think it's necessary, and I will	15	So I'm asking you to look at the
16	challenge any of you to show me an area in the	16	hazards, to look at the danger to our children,
17	State of Mississippi where this type mining has	17	to look at the health hazard to the people
18	gone on in a residential area. You say to me	18	living in this area, and please deny this
19	that this is surface mining and I will be the	19	permit.
20	first to tell you, I tell Rose every day, I	20	MR. JERRY CAIN:
21	know nothing about the environment, but when	21	Thank you, Ms. Frederick.
22	you go 25 feet deep, I think you are a little	22	•
			Eloise Frederick. Let me
23	bit below the surface, and I have a problem	23	apologize for the temperature, apparently this
24	with that.	24	is set someplace else and we can't control it.
25	When we look at two million	25	So if it gets hot, feel free to take off your
	Page 30		Page 37
	Page 30		Page 32
1	-	1	Page 32 jacket.
	gallons of water, I challenge any of you to		jacket.
2	gallons of water, I challenge any of you to walk out of here and go and follow that road	2	jacket. ELOISE FREDERICK:
2 3	gallons of water, I challenge any of you to walk out of here and go and follow that road around, that ditch around the railroad to go to	2 3	jacket. ELOISE FREDERICK: Good evening. We as the
2 3 4	gallons of water, I challenge any of you to walk out of here and go and follow that road around, that ditch around the railroad to go to Brickyard Bayou, there's not a single ditch,	2 3 4	jacket. ELOISE FREDERICK: Good evening. We as the community have spoke as a body and said we do
2 3 4 5	gallons of water, I challenge any of you to walk out of here and go and follow that road around, that ditch around the railroad to go to Brickyard Bayou, there's not a single ditch, and they are ditches, sir, there's not a single	2 3 4 5	jacket. ELOISE FREDERICK: Good evening. We as the community have spoke as a body and said we do not want a pond nor a park in our community.
2 3 4 5 6	gallons of water, I challenge any of you to walk out of here and go and follow that road around, that ditch around the railroad to go to Brickyard Bayou, there's not a single ditch, and they are ditches, sir, there's not a single ditch in this area can carry that much water	2 3 4 5 6	jacket. ELOISE FREDERICK: Good evening. We as the community have spoke as a body and said we do not want a pond nor a park in our community. We hope that the minutes will reflect that we
2 3 4 5 6 7	gallons of water, I challenge any of you to walk out of here and go and follow that road around, that ditch around the railroad to go to Brickyard Bayou, there's not a single ditch, and they are ditches, sir, there's not a single ditch in this area can carry that much water per month, and we're talking about doing it per	2 3 4 5 6 7	jacket. ELOISE FREDERICK: Good evening. We as the community have spoke as a body and said we do not want a pond nor a park in our community. We hope that the minutes will reflect that we are opposing the pond and the park. Please
2 3 4 5 6 7 8	gallons of water, I challenge any of you to walk out of here and go and follow that road around, that ditch around the railroad to go to Brickyard Bayou, there's not a single ditch, and they are ditches, sir, there's not a single ditch in this area can carry that much water per month, and we're talking about doing it per day, two million gallons of water per day. We	2 3 4 5 6 7 8	jacket. ELOISE FREDERICK: Good evening. We as the community have spoke as a body and said we do not want a pond nor a park in our community. We hope that the minutes will reflect that we are opposing the pond and the park. Please deny it, we don't want it, we have spoke and
2 3 4 5 6 7	gallons of water, I challenge any of you to walk out of here and go and follow that road around, that ditch around the railroad to go to Brickyard Bayou, there's not a single ditch, and they are ditches, sir, there's not a single ditch in this area can carry that much water per month, and we're talking about doing it per day, two million gallons of water per day. We	2 3 4 5 6 7	jacket. ELOISE FREDERICK: Good evening. We as the community have spoke as a body and said we do not want a pond nor a park in our community. We hope that the minutes will reflect that we are opposing the pond and the park. Please deny it, we don't want it, we have spoke and
2 3 4 5 6 7 8 9	gallons of water, I challenge any of you to walk out of here and go and follow that road around, that ditch around the railroad to go to Brickyard Bayou, there's not a single ditch, and they are ditches, sir, there's not a single ditch in this area can carry that much water per month, and we're talking about doing it per day, two million gallons of water per day. We cannot handle it. Every home in the Rosalyn	2 3 4 5 6 7 8 9	jacket. ELOISE FREDERICK: Good evening. We as the community have spoke as a body and said we do not want a pond nor a park in our community. We hope that the minutes will reflect that we are opposing the pond and the park. Please deny it, we don't want it, we have spoke and said we don't want it, and we are saying we
2 3 4 5 6 7 8 9 10	gallons of water, I challenge any of you to walk out of here and go and follow that road around, that ditch around the railroad to go to Brickyard Bayou, there's not a single ditch, and they are ditches, sir, there's not a single ditch in this area can carry that much water per month, and we're talking about doing it per day, two million gallons of water per day. We cannot handle it. Every home in the Rosalyn yard will flood, my church will flood, all the	2 3 4 5 6 7 8 9 10	jacket. ELOISE FREDERICK: Good evening. We as the community have spoke as a body and said we do not want a pond nor a park in our community. We hope that the minutes will reflect that we are opposing the pond and the park. Please deny it, we don't want it, we have spoke and said we don't want it, and we are saying we don't want it, and we will continue to say we
2 3 4 5 6 7 8 9 10 11	gallons of water, I challenge any of you to walk out of here and go and follow that road around, that ditch around the railroad to go to Brickyard Bayou, there's not a single ditch, and they are ditches, sir, there's not a single ditch in this area can carry that much water per month, and we're talking about doing it per day, two million gallons of water per day. We cannot handle it. Every home in the Rosalyn yard will flood, my church will flood, all the churches down this road will flood. We don't	2 3 4 5 6 7 8 9 10 11	jacket. ELOISE FREDERICK: Good evening. We as the community have spoke as a body and said we do not want a pond nor a park in our community. We hope that the minutes will reflect that we are opposing the pond and the park. Please deny it, we don't want it, we have spoke and said we don't want it, and we are saying we don't want it, and we will continue to say we don't want it. Please deny.
2 3 4 5 6 7 8 9 10 11 12	gallons of water, I challenge any of you to walk out of here and go and follow that road around, that ditch around the railroad to go to Brickyard Bayou, there's not a single ditch, and they are ditches, sir, there's not a single ditch in this area can carry that much water per month, and we're talking about doing it per day, two million gallons of water per day. We cannot handle it. Every home in the Rosalyn yard will flood, my church will flood, all the churches down this road will flood. We don't have any place for that much water to go.	2 3 4 5 6 7 8 9 10 11 12	jacket. ELOISE FREDERICK: Good evening. We as the community have spoke as a body and said we do not want a pond nor a park in our community. We hope that the minutes will reflect that we are opposing the pond and the park. Please deny it, we don't want it, we have spoke and said we don't want it, and we are saying we don't want it, and we will continue to say we don't want it. Please deny. MR. JERRY CAIN:
2 3 4 5 6 7 8 9 10 11 12 13	gallons of water, I challenge any of you to walk out of here and go and follow that road around, that ditch around the railroad to go to Brickyard Bayou, there's not a single ditch, and they are ditches, sir, there's not a single ditch in this area can carry that much water per month, and we're talking about doing it per day, two million gallons of water per day. We cannot handle it. Every home in the Rosalyn yard will flood, my church will flood, all the churches down this road will flood. We don't have any place for that much water to go. When you hear that Brickyard Bayou has been dug	2 3 4 5 6 7 8 9 10 11 12 13	jacket. ELOISE FREDERICK: Good evening. We as the community have spoke as a body and said we do not want a pond nor a park in our community. We hope that the minutes will reflect that we are opposing the pond and the park. Please deny it, we don't want it, we have spoke and said we don't want it, and we are saying we don't want it, and we will continue to say we don't want it. Please deny. MR. JERRY CAIN: Mr. Walter Thomas; am I right?
2 3 4 5 6 7 8 9 10 11 12 13 14	gallons of water, I challenge any of you to walk out of here and go and follow that road around, that ditch around the railroad to go to Brickyard Bayou, there's not a single ditch, and they are ditches, sir, there's not a single ditch in this area can carry that much water per month, and we're talking about doing it per day, two million gallons of water per day. We cannot handle it. Every home in the Rosalyn yard will flood, my church will flood, all the churches down this road will flood. We don't have any place for that much water to go. When you hear that Brickyard Bayou has been dug out, I challenge you and anybody that says they	2 3 4 5 6 7 8 9 10 11 12 13 14	jacket. ELOISE FREDERICK: Good evening. We as the community have spoke as a body and said we do not want a pond nor a park in our community. We hope that the minutes will reflect that we are opposing the pond and the park. Please deny it, we don't want it, we have spoke and said we don't want it, and we are saying we don't want it, and we will continue to say we don't want it. Please deny. MR. JERRY CAIN: Mr. Walter Thomas; am I right? WALTER THOMAS:
2 3 4 5 6 7 8 9 10 11 12 13 14 15	gallons of water, I challenge any of you to walk out of here and go and follow that road around, that ditch around the railroad to go to Brickyard Bayou, there's not a single ditch, and they are ditches, sir, there's not a single ditch in this area can carry that much water per month, and we're talking about doing it per day, two million gallons of water per day. We cannot handle it. Every home in the Rosalyn yard will flood, my church will flood, all the churches down this road will flood. We don't have any place for that much water to go. When you hear that Brickyard Bayou has been dug out, I challenge you and anybody that says they dug it out or knows where it was dug, when it	2 3 4 5 6 7 8 9 10 11 12 13 14 15	jacket. ELOISE FREDERICK: Good evening. We as the community have spoke as a body and said we do not want a pond nor a park in our community. We hope that the minutes will reflect that we are opposing the pond and the park. Please deny it, we don't want it, we have spoke and said we don't want it, and we are saying we don't want it, and we will continue to say we don't want it. Please deny. MR. JERRY CAIN: Mr. Walter Thomas; am I right? WALTER THOMAS: Let the residents speak first and
2 3 4 5 6 7 8 9 10 11 12 13 14 15 16	gallons of water, I challenge any of you to walk out of here and go and follow that road around, that ditch around the railroad to go to Brickyard Bayou, there's not a single ditch, and they are ditches, sir, there's not a single ditch in this area can carry that much water per month, and we're talking about doing it per day, two million gallons of water per day. We cannot handle it. Every home in the Rosalyn yard will flood, my church will flood, all the churches down this road will flood. We don't have any place for that much water to go. When you hear that Brickyard Bayou has been dug out, I challenge you and anybody that says they dug it out or knows where it was dug, when it was dug or how it was dug, to go look today,	2 3 4 5 6 7 8 9 10 11 12 13 14	jacket. ELOISE FREDERICK: Good evening. We as the community have spoke as a body and said we do not want a pond nor a park in our community. We hope that the minutes will reflect that we are opposing the pond and the park. Please deny it, we don't want it, we have spoke and said we don't want it, and we are saying we don't want it, and we will continue to say we don't want it. Please deny. MR. JERRY CAIN: Mr. Walter Thomas; am I right? WALTER THOMAS:
2 3 4 5 6 7 8 9 10 11 12 13 14 15 16 17	gallons of water, I challenge any of you to walk out of here and go and follow that road around, that ditch around the railroad to go to Brickyard Bayou, there's not a single ditch, and they are ditches, sir, there's not a single ditch in this area can carry that much water per month, and we're talking about doing it per day, two million gallons of water per day. We cannot handle it. Every home in the Rosalyn yard will flood, my church will flood, all the churches down this road will flood. We don't have any place for that much water to go. When you hear that Brickyard Bayou has been dug out, I challenge you and anybody that says they dug it out or knows where it was dug, when it	2 3 4 5 6 7 8 9 10 11 12 13 14 15	jacket. ELOISE FREDERICK: Good evening. We as the community have spoke as a body and said we do not want a pond nor a park in our community. We hope that the minutes will reflect that we are opposing the pond and the park. Please deny it, we don't want it, we have spoke and said we don't want it, and we are saying we don't want it, and we will continue to say we don't want it. Please deny. MR. JERRY CAIN: Mr. Walter Thomas; am I right? WALTER THOMAS: Let the residents speak first and
2 3 4 5 6 7 8 9 10 11 12 13 14 15 16	gallons of water, I challenge any of you to walk out of here and go and follow that road around, that ditch around the railroad to go to Brickyard Bayou, there's not a single ditch, and they are ditches, sir, there's not a single ditch in this area can carry that much water per month, and we're talking about doing it per day, two million gallons of water per day. We cannot handle it. Every home in the Rosalyn yard will flood, my church will flood, all the churches down this road will flood. We don't have any place for that much water to go. When you hear that Brickyard Bayou has been dug out, I challenge you and anybody that says they dug it out or knows where it was dug, when it was dug or how it was dug, to go look today, it's eroding. Go look at it. The reason I	2 3 4 5 6 7 8 9 10 11 12 13 14 15 16	jacket. ELOISE FREDERICK: Good evening. We as the community have spoke as a body and said we do not want a pond nor a park in our community. We hope that the minutes will reflect that we are opposing the pond and the park. Please deny it, we don't want it, we have spoke and said we don't want it, and we are saying we don't want it, and we will continue to say we don't want it. Please deny. MR. JERRY CAIN: Mr. Walter Thomas; am I right? WALTER THOMAS: Let the residents speak first and I will get back. MR. JERRY CAIN:
2 3 4 5 6 7 8 9 10 11 12 13 14 15 16 17 18	gallons of water, I challenge any of you to walk out of here and go and follow that road around, that ditch around the railroad to go to Brickyard Bayou, there's not a single ditch, and they are ditches, sir, there's not a single ditch in this area can carry that much water per month, and we're talking about doing it per day, two million gallons of water per day. We cannot handle it. Every home in the Rosalyn yard will flood, my church will flood, all the churches down this road will flood. We don't have any place for that much water to go. When you hear that Brickyard Bayou has been dug out, I challenge you and anybody that says they dug it out or knows where it was dug, when it was dug or how it was dug, to go look today, it's eroding. Go look at it. The reason I know, I went, it's eroding. And if we are	2 3 4 5 6 7 8 9 10 11 12 13 14 15 16 17 18	jacket. ELOISE FREDERICK: Good evening. We as the community have spoke as a body and said we do not want a pond nor a park in our community. We hope that the minutes will reflect that we are opposing the pond and the park. Please deny it, we don't want it, we have spoke and said we don't want it, and we are saying we don't want it, and we will continue to say we don't want it. Please deny. MR. JERRY CAIN: Mr. Walter Thomas; am I right? WALTER THOMAS: Let the residents speak first and I will get back. MR. JERRY CAIN: Ms. Mary Wilson.
2 3 4 5 6 7 8 9 10 11 12 13 14 15 16 17 18 19	gallons of water, I challenge any of you to walk out of here and go and follow that road around, that ditch around the railroad to go to Brickyard Bayou, there's not a single ditch, and they are ditches, sir, there's not a single ditch in this area can carry that much water per month, and we're talking about doing it per day, two million gallons of water per day. We cannot handle it. Every home in the Rosalyn yard will flood, my church will flood, all the churches down this road will flood. We don't have any place for that much water to go. When you hear that Brickyard Bayou has been dug out, I challenge you and anybody that says they dug it out or knows where it was dug, when it was dug or how it was dug, to go look today, it's eroding. Go look at it. The reason I know, I went, it's eroding. And if we are going to put that much water in it, it's not	2 3 4 5 6 7 8 9 10 11 12 13 14 15 16 17 18 19	jacket. ELOISE FREDERICK: Good evening. We as the community have spoke as a body and said we do not want a pond nor a park in our community. We hope that the minutes will reflect that we are opposing the pond and the park. Please deny it, we don't want it, we have spoke and said we don't want it, and we are saying we don't want it, and we will continue to say we don't want it. Please deny. MR. JERRY CAIN: Mr. Walter Thomas; am I right? WALTER THOMAS: Let the residents speak first and I will get back. MR. JERRY CAIN: MS. Mary Wilson. MARY WILSON:
2 3 4 5 6 7 8 9 10 11 12 13 14 15 16 17 18 19 20	gallons of water, I challenge any of you to walk out of here and go and follow that road around, that ditch around the railroad to go to Brickyard Bayou, there's not a single ditch, and they are ditches, sir, there's not a single ditch in this area can carry that much water per month, and we're talking about doing it per day, two million gallons of water per day. We cannot handle it. Every home in the Rosalyn yard will flood, my church will flood, all the churches down this road will flood. We don't have any place for that much water to go. When you hear that Brickyard Bayou has been dug out, I challenge you and anybody that says they dug it out or knows where it was dug, when it was dug or how it was dug, to go look today, it's eroding. Go look at it. The reason I know, I went, it's eroding. And if we are going to put that much water in it, it's not going to help things at all.	2 3 4 5 6 7 8 9 10 11 12 13 14 15 16 17 18 19 20	jacket. ELOISE FREDERICK: Good evening. We as the community have spoke as a body and said we do not want a pond nor a park in our community. We hope that the minutes will reflect that we are opposing the pond and the park. Please deny it, we don't want it, we have spoke and said we don't want it, and we are saying we don't want it, and we will continue to say we don't want it. Please deny. MR. JERRY CAIN: Mr. Walter Thomas; am I right? WALTER THOMAS: Let the residents speak first and I will get back. MR. JERRY CAIN: MS. Mary Wilson. MARY WILSON: Good evening. I would like to
2 3 4 5 6 7 8 9 10 11 12 13 14 15 16 17 18 19 20 21	gallons of water, I challenge any of you to walk out of here and go and follow that road around, that ditch around the railroad to go to Brickyard Bayou, there's not a single ditch, and they are ditches, sir, there's not a single ditch in this area can carry that much water per month, and we're talking about doing it per day, two million gallons of water per day. We cannot handle it. Every home in the Rosalyn yard will flood, my church will flood, all the churches down this road will flood. We don't have any place for that much water to go. When you hear that Brickyard Bayou has been dug out, I challenge you and anybody that says they dug it out or knows where it was dug, when it was dug or how it was dug, to go look today, it's eroding. Go look at it. The reason I know, I went, it's eroding. And if we are going to put that much water in it, it's not going to help things at all. And I'm asking you to please look	2 3 4 5 6 7 8 9 10 11 12 13 14 15 16 17 18 19 20 21	jacket. ELOISE FREDERICK: Good evening. We as the community have spoke as a body and said we do not want a pond nor a park in our community. We hope that the minutes will reflect that we are opposing the pond and the park. Please deny it, we don't want it, we have spoke and said we don't want it, and we are saying we don't want it, and we will continue to say we don't want it. Please deny. MR. JERRY CAIN: Mr. Walter Thomas; am I right? WALTER THOMAS: Let the residents speak first and I will get back. MR. JERRY CAIN: MS. Mary Wilson. MARY WILSON: Good evening. I would like to say that we do not want this hole, we do not
2 3 4 5 6 7 8 9 10 11 12 13 14 15 16 17 18 19 20 21 22	gallons of water, I challenge any of you to walk out of here and go and follow that road around, that ditch around the railroad to go to Brickyard Bayou, there's not a single ditch, and they are ditches, sir, there's not a single ditch in this area can carry that much water per month, and we're talking about doing it per day, two million gallons of water per day. We cannot handle it. Every home in the Rosalyn yard will flood, my church will flood, all the churches down this road will flood. We don't have any place for that much water to go. When you hear that Brickyard Bayou has been dug out, I challenge you and anybody that says they dug it out or knows where it was dug, when it was dug or how it was dug, to go look today, it's eroding. Go look at it. The reason I know, I went, it's eroding. And if we are going to put that much water in it, it's not going to help things at all. And I'm asking you to please look very hard at this project. To look at this	2 3 4 5 6 7 8 9 10 11 12 13 14 15 16 17 18 19 20 21 22	jacket. ELOISE FREDERICK: Good evening. We as the community have spoke as a body and said we do not want a pond nor a park in our community. We hope that the minutes will reflect that we are opposing the pond and the park. Please deny it, we don't want it, we have spoke and said we don't want it, and we are saying we don't want it, and we will continue to say we don't want it. Please deny. MR. JERRY CAIN: Mr. Walter Thomas; am I right? WALTER THOMAS: Let the residents speak first and I will get back. MR. JERRY CAIN: Ms. Mary Wilson. MARY WILSON: Good evening. I would like to say that we do not want this hole, we do not want this death trap, you can call it a lake, a
2 3 4 5 6 7 8 9 10 11 12 13 14 15 16 17 18 19 20 21 22 23	gallons of water, I challenge any of you to walk out of here and go and follow that road around, that ditch around the railroad to go to Brickyard Bayou, there's not a single ditch, and they are ditches, sir, there's not a single ditch in this area can carry that much water per month, and we're talking about doing it per day, two million gallons of water per day. We cannot handle it. Every home in the Rosalyn yard will flood, my church will flood, all the churches down this road will flood. We don't have any place for that much water to go. When you hear that Brickyard Bayou has been dug out, I challenge you and anybody that says they dug it out or knows where it was dug, when it was dug or how it was dug, to go look today, it's eroding. Go look at it. The reason I know, I went, it's eroding. And if we are going to put that much water in it, it's not going to help things at all. And I'm asking you to please look very hard at this project. To look at this project when you say we are going to give you	2 3 4 5 6 7 8 9 10 11 12 13 14 15 16 17 18 19 20 21 22 23	jacket. ELOISE FREDERICK: Good evening. We as the community have spoke as a body and said we do not want a pond nor a park in our community. We hope that the minutes will reflect that we are opposing the pond and the park. Please deny it, we don't want it, we have spoke and said we don't want it, and we are saying we don't want it, and we will continue to say we don't want it. Please deny. MR. JERRY CAIN: Mr. Walter Thomas; am I right? WALTER THOMAS: Let the residents speak first and I will get back. MR. JERRY CAIN: Ms. Mary Wilson. MARY WILSON: Good evening. I would like to say that we do not want this hole, we do not want this death trap, you can call it a lake, a pond, or whatever you want to call it, it's a
2 3 4 5 6 7 8 9 10 11 12 13 14 15 16 17 18 19 20 21 22 23 24	gallons of water, I challenge any of you to walk out of here and go and follow that road around, that ditch around the railroad to go to Brickyard Bayou, there's not a single ditch, and they are ditches, sir, there's not a single ditch in this area can carry that much water per month, and we're talking about doing it per day, two million gallons of water per day. We cannot handle it. Every home in the Rosalyn yard will flood, my church will flood, all the churches down this road will flood. We don't have any place for that much water to go. When you hear that Brickyard Bayou has been dug out, I challenge you and anybody that says they dug it out or knows where it was dug, when it was dug or how it was dug, to go look today, it's eroding. Go look at it. The reason I know, I went, it's eroding. And if we are going to put that much water in it, it's not going to help things at all. And I'm asking you to please look very hard at this project. To look at this project when you say we are going to give you something, we are going to give you a park. I	2 3 4 5 6 7 8 9 10 11 12 13 14 15 16 17 18 19 20 21 22 23 24	jacket. ELOISE FREDERICK: Good evening. We as the community have spoke as a body and said we do not want a pond nor a park in our community. We hope that the minutes will reflect that we are opposing the pond and the park. Please deny it, we don't want it, we have spoke and said we don't want it, and we are saying we don't want it, and we will continue to say we don't want it. Please deny. MR. JERRY CAIN: Mr. Walter Thomas; am I right? WALTER THOMAS: Let the residents speak first and I will get back. MR. JERRY CAIN: MS. Mary Wilson. MARY WILSON: Good evening. I would like to say that we do not want this hole, we do not want this death trap, you can call it a lake, a pond, or whatever you want to call it, it's a death trap for our kids. There is enough going
2 3 4 5 6 7 8 9 10 11 12 13 14 15 16 17 18 19 20 21 22 23	gallons of water, I challenge any of you to walk out of here and go and follow that road around, that ditch around the railroad to go to Brickyard Bayou, there's not a single ditch, and they are ditches, sir, there's not a single ditch in this area can carry that much water per month, and we're talking about doing it per day, two million gallons of water per day. We cannot handle it. Every home in the Rosalyn yard will flood, my church will flood, all the churches down this road will flood. We don't have any place for that much water to go. When you hear that Brickyard Bayou has been dug out, I challenge you and anybody that says they dug it out or knows where it was dug, when it was dug or how it was dug, to go look today, it's eroding. Go look at it. The reason I know, I went, it's eroding. And if we are going to put that much water in it, it's not going to help things at all. And I'm asking you to please look very hard at this project. To look at this project when you say we are going to give you	2 3 4 5 6 7 8 9 10 11 12 13 14 15 16 17 18 19 20 21 22 23	jacket. ELOISE FREDERICK: Good evening. We as the community have spoke as a body and said we do not want a pond nor a park in our community. We hope that the minutes will reflect that we are opposing the pond and the park. Please deny it, we don't want it, we have spoke and said we don't want it, and we are saying we don't want it, and we will continue to say we don't want it. Please deny. MR. JERRY CAIN: Mr. Walter Thomas; am I right? WALTER THOMAS: Let the residents speak first and I will get back. MR. JERRY CAIN: Ms. Mary Wilson. MARY WILSON: Good evening. I would like to say that we do not want this hole, we do not want this death trap, you can call it a lake, a pond, or whatever you want to call it, it's a
2 3 4 5 6 7 8 9 10 11 12 13 14 15 16 17 18 19 20 21 22 23 24	gallons of water, I challenge any of you to walk out of here and go and follow that road around, that ditch around the railroad to go to Brickyard Bayou, there's not a single ditch, and they are ditches, sir, there's not a single ditch in this area can carry that much water per month, and we're talking about doing it per day, two million gallons of water per day. We cannot handle it. Every home in the Rosalyn yard will flood, my church will flood, all the churches down this road will flood. We don't have any place for that much water to go. When you hear that Brickyard Bayou has been dug out, I challenge you and anybody that says they dug it out or knows where it was dug, when it was dug or how it was dug, to go look today, it's eroding. Go look at it. The reason I know, I went, it's eroding. And if we are going to put that much water in it, it's not going to help things at all. And I'm asking you to please look very hard at this project. To look at this project when you say we are going to give you something, we are going to give you a park. I	2 3 4 5 6 7 8 9 10 11 12 13 14 15 16 17 18 19 20 21 22 23 24	jacket. ELOISE FREDERICK: Good evening. We as the community have spoke as a body and said we do not want a pond nor a park in our community. We hope that the minutes will reflect that we are opposing the pond and the park. Please deny it, we don't want it, we have spoke and said we don't want it, and we are saying we don't want it, and we will continue to say we don't want it. Please deny. MR. JERRY CAIN: Mr. Walter Thomas; am I right? WALTER THOMAS: Let the residents speak first and I will get back. MR. JERRY CAIN: MS. Mary Wilson. MARY WILSON: Good evening. I would like to say that we do not want this hole, we do not want this death trap, you can call it a lake, a pond, or whatever you want to call it, it's a death trap for our kids. There is enough going

8 (Pages 29 to 32)

Page	25

	Page 33	1	Page 35
1 2 3 4 5 6 7 8 9 10 11 12 13 14 15 16 17 18 19 20 21 22 23 24 25	something extra in here for them. I live in walking distance of this death trap. I do not want it, I do not want the water backing up in my home, I do not want the water backing up in my church. All these people here, they're not just here for decoration. These people are here and to say we do not want it. Just that plain and simple. MR. JERRY CAIN: James Harris. JAMES HARRIS: My name Is James Harris. I want to ask are there wetlands on this property and how will they be protected? Please deny this permit. 28th Elementary School is one of our most beloved schools. We are concerned about the four years that trucks will be interrupting their studies and potential safety issues of our children. Please deny this permit. Appreciate that. MR. JERRY CAIN: To answer your question, there are seven acres of wetland that are within the mining permit, and those seven acres have been shown to the Corps of Engineers. Since there	1 2 3 4 5 6 7 8 9 10 11 12 13 14 15 16 17 18 19 20 21 22 23 24 25	question the size of that settling pond. Is it going to clean the water? Is it of an adequate size that allows the dirty water to stay in it for a long enough time? And again, I just want to repeat, it seems very convenient to me that 49 acres, I'm sure y'all are more familiar than me about that. But I would like y'all, when you present this to the permit board, to raise that issue. To me they should be held to the standard of a 50-acre pond because they are so close and initially did ask for 55 acres. That can logically only be the reason that they dropped it down to that size is my inference. So on that, I'm also wondering are there going to be aquatic shelves in that sedimentation pond which increase the efficiency of that type of pond, if you have an aquatic shelf. So that's on the ability of that pond to clean the water as it goes into the ditches that are going to carry all of this two million gallons to Brickyard Bayou. My next question is what I'm actually much more concerned about, and that is flooding. And with two million gallons a day, as opposed to considering that much water going
1 2 3 4 5 6 7 8 9 10 11 12 13 14 15 16 17 18 19 20 21 22 23 24 25	Page 34 will be no filling, only excavation, do not need a Corps of Engineers permit, to my knowledge. Mr. Howard Page. HOWARD PAGE: Good evening. I will try to be brief. I'm going to address three areas here. My first area I'm concerned with is the water quality of the discharge here. And I notice that there's been a change of the plan from 55 acres to 49 acres, and that raises a concern with me that I would like to give to any engineers that might be among you. I'm not an engineer, but I understand that at 50 acres a pond is not allowed to be used what's called the rational method for sizing the sedimentation pond, and it seems to me which is going to allow the pollutants, it's the size of the pond that's going to allow the pollutants to precipitate out and theoretically clean water comes out of that pond. It seems to me kind of convenient that we've gone down to 49 acres which has taken us one acre below the threshold, and so I do have some concerns about that. My concern being I don't I	1 2 3 4 5 6 7 8 9 10 11 12 13 14 15 16 17 18 19 20 21 22 23 24 25	Page 36 into Brickyard Bayou and then flowing into Bernard Bayou, I think that that water should be considered on its impact to the ditches which it will be flowing through every day, an additional two million gallons constantly flowing. If these ditches already have two million gallons in them, then their ability to protect this neighborhood from flooding, which is basically what they're there for, is obviously reduced. So I think that that two million gallons should be looked at in the ditches, not in the bayou, because I'm sure it's fairly able to handle that volume. I don't believe the ditches are. On the flooding issue I know the question I have is as you are introducing two million gallons flowing down the ditches to Brickyard Bayou and out to Bernard, on the Coast here we have the worst storm event we can have is when we have a large tropical storm come in and high tide. This creates tidal flooding. In other words, as opposed to the water flowing to the gulf of to the Sound, the water actually is forced the other way. But once you start digging this pit and start

	Page 37		Page 39
1	this engineering and process, these two million	1	
2	gallons are going to be produced. And so I'm	$\begin{vmatrix} 1\\ 2 \end{vmatrix}$	church which sits directly across from this
3	very concerned that they're not going to be		project, and our children play out there. In
4	able to get out, there is just no way during		fact, we just had a picnic and we chose, as a
5	those flooding events, during those storm		body, to have a picnic at a park that did not
6	events, which is what causes flood. So, again,	5	have a pond, a water, or anything for the
	I would like close scrutiny to be put on that	6	safety of the children. Now do you think if
8	to the tidal flooding issue in those ditches.	7	we've done that for the children, do you think
9		8	we want them to have a forever pond or ditch or
10	And to keep it brief, the last	9	pit right across from the church? Just think
	thing I would like to look at is the economics	10	about that. Give it some serious thought.
11 12	of this, because I think that y'all do look at	11	So I'm opposed to this because of
	the economic benefit versus the environmental	12	safety concerns, the dangers to the children,
13	impact of this. And to me, economic benefit is	13	the proposed community, and everybody that's
14	negligible for the community, and as a matter	14	here tonight.
15	of fact it's negative. You have folks who live	15	MR. JERRY CAIN:
16	here in Gulfport, we have a nice community, we	16	Before I call the next person,
17	have schools and homes, residential areas have	17	let me maybe clarify something to make sure we
18	been established for a long time. And now you	18	understand. Department of Environmental
19	are going to have large amounts of heavy truck	19	Quality is neither a proponent or opponent. We
20	traffic, you are going to have some loud heavy	20	are not vying for the pit. We are not trying
21	equipment, heavy pumps being worked. This is	21	to stop the pit. We are trying to apply the
22	going to makes this area less attractive to	22	rules and regulations of the state to the
23	live in for those four years, or maybe three,	23	requested activity. And part of that process
24	but the four years is what I was told the	24	is to get public information and input into the
25	project will go on. So to me I see a very	25	record so it can be considered. So please
		1	
	Page 38		Page 40
1	negative economic benefit to everyone in the	1	-
2	negative economic benefit to everyone in the community, and a sole economic benefit, of	2	understand we are neither a proponent or opponent of this development.
23	negative economic benefit to everyone in the community, and a sole economic benefit, of course, going to the owner with the mining		understand we are neither a proponent or opponent of this development.
2 3 4	negative economic benefit to everyone in the community, and a sole economic benefit, of course, going to the owner with the mining operation.	2	understand we are neither a proponent or
2 3 4 5	negative economic benefit to everyone in the community, and a sole economic benefit, of course, going to the owner with the mining operation. And my final point is again on	2 3	understand we are neither a proponent or opponent of this development. Ms. Martha Magee. Thank you.
2 3 4	negative economic benefit to everyone in the community, and a sole economic benefit, of course, going to the owner with the mining operation. And my final point is again on economics. It's once this is completed by the	2 3 4	understand we are neither a proponent or opponent of this development. Ms. Martha Magee. Thank you. Okay. I think this says coach I'm not sure
2 3 4 5 6 7	negative economic benefit to everyone in the community, and a sole economic benefit, of course, going to the owner with the mining operation. And my final point is again on economics. It's once this is completed by the owner's admission, the property is basically	2 3 4 5 6 7	understand we are neither a proponent or opponent of this development. Ms. Martha Magee. Thank you. Okay. I think this says coach I'm not sure what it says. 625 24th street, Gulfport.
2 3 4 5 6 7 8	negative economic benefit to everyone in the community, and a sole economic benefit, of course, going to the owner with the mining operation. And my final point is again on economics. It's once this is completed by the owner's admission, the property is basically worthless. So once this activity occurs, then	2 3 4 5 6 7 8	understand we are neither a proponent or opponent of this development. Ms. Martha Magee. Thank you. Okay. I think this says coach I'm not sure what it says. 625 24th street, Gulfport. MR. STEPNEY:
2 3 4 5 6 7 8 9	negative economic benefit to everyone in the community, and a sole economic benefit, of course, going to the owner with the mining operation. And my final point is again on economics. It's once this is completed by the owner's admission, the property is basically worthless. So once this activity occurs, then whatever else could have been cited there,	2 3 4 5 6 7 8 9	understand we are neither a proponent or opponent of this development. Ms. Martha Magee. Thank you. Okay. I think this says coach I'm not sure what it says. 625 24th street, Gulfport. MR. STEPNEY: That's me. I'm going to yield to
2 3 4 5 6 7 8 9 10	negative economic benefit to everyone in the community, and a sole economic benefit, of course, going to the owner with the mining operation. And my final point is again on economics. It's once this is completed by the owner's admission, the property is basically worthless. So once this activity occurs, then whatever else could have been cited there, whatever else value that land could be used for	2 3 4 5 6 7 8	understand we are neither a proponent or opponent of this development. Ms. Martha Magee. Thank you. Okay. I think this says coach I'm not sure what it says. 625 24th street, Gulfport. MR. STEPNEY: That's me. I'm going to yield to some of the parent, but I want to make one statement and I'm going to come back later. But I want to yield to some of the parents here
2 3 4 5 6 7 8 9 10 11	negative economic benefit to everyone in the community, and a sole economic benefit, of course, going to the owner with the mining operation. And my final point is again on economics. It's once this is completed by the owner's admission, the property is basically worthless. So once this activity occurs, then whatever else could have been cited there, whatever else value that land could be used for will be gone. We'll get four years of activity	2 3 4 5 6 7 8 9 10 11	understand we are neither a proponent or opponent of this development. Ms. Martha Magee. Thank you. Okay. I think this says coach I'm not sure what it says. 625 24th street, Gulfport. MR. STEPNEY: That's me. I'm going to yield to some of the parent, but I want to make one statement and I'm going to come back later. But I want to yield to some of the parents here that's going to affect them because they have
2 3 4 5 6 7 8 9 10 11 11	negative economic benefit to everyone in the community, and a sole economic benefit, of course, going to the owner with the mining operation. And my final point is again on economics. It's once this is completed by the owner's admission, the property is basically worthless. So once this activity occurs, then whatever else could have been cited there, whatever else value that land could be used for will be gone. We'll get four years of activity and then zero benefit forever into the future.	2 3 4 5 6 7 8 9 10 11 12	understand we are neither a proponent or opponent of this development. Ms. Martha Magee. Thank you. Okay. I think this says coach I'm not sure what it says. 625 24th street, Gulfport. MR. STEPNEY: That's me. I'm going to yield to some of the parent, but I want to make one statement and I'm going to come back later. But I want to yield to some of the parents here that's going to affect them because they have children in this area, but I will come back
2 3 4 5 6 7 8 9 10 11 12 13	negative economic benefit to everyone in the community, and a sole economic benefit, of course, going to the owner with the mining operation. And my final point is again on economics. It's once this is completed by the owner's admission, the property is basically worthless. So once this activity occurs, then whatever else could have been cited there, whatever else value that land could be used for will be gone. We'll get four years of activity and then zero benefit forever into the future. As well, of course, a great deal of cost to the	2 3 4 5 6 7 8 9 10 11 12 13	understand we are neither a proponent or opponent of this development. Ms. Martha Magee. Thank you. Okay. I think this says coach I'm not sure what it says. 625 24th street, Gulfport. MR. STEPNEY: That's me. I'm going to yield to some of the parent, but I want to make one statement and I'm going to come back later. But I want to yield to some of the parents here that's going to affect them because they have
2 3 4 5 6 7 8 9 10 11 12 13 14	negative economic benefit to everyone in the community, and a sole economic benefit, of course, going to the owner with the mining operation. And my final point is again on economics. It's once this is completed by the owner's admission, the property is basically worthless. So once this activity occurs, then whatever else could have been cited there, whatever else value that land could be used for will be gone. We'll get four years of activity and then zero benefit forever into the future. As well, of course, a great deal of cost to the City of Gulfport to maintain this property. So	2 3 4 5 6 7 8 9 10 11 12 13 14	understand we are neither a proponent or opponent of this development. Ms. Martha Magee. Thank you. Okay. I think this says coach I'm not sure what it says. 625 24th street, Gulfport. MR. STEPNEY: That's me. I'm going to yield to some of the parent, but I want to make one statement and I'm going to come back later. But I want to yield to some of the parents here that's going to affect them because they have children in this area, but I will come back later. But that's Stepney, S-T-E-P-N-E-Y. MR. JERRY CAIN:
2 3 4 5 6 7 8 9 10 11 12 13 14 15	negative economic benefit to everyone in the community, and a sole economic benefit, of course, going to the owner with the mining operation. And my final point is again on economics. It's once this is completed by the owner's admission, the property is basically worthless. So once this activity occurs, then whatever else could have been cited there, whatever else value that land could be used for will be gone. We'll get four years of activity and then zero benefit forever into the future. As well, of course, a great deal of cost to the City of Gulfport to maintain this property. So thank you.	2 3 4 5 6 7 8 9 10 11 12 13 14 15	understand we are neither a proponent or opponent of this development. Ms. Martha Magee. Thank you. Okay. I think this says coach I'm not sure what it says. 625 24th street, Gulfport. MR. STEPNEY: That's me. I'm going to yield to some of the parent, but I want to make one statement and I'm going to come back later. But I want to yield to some of the parents here that's going to affect them because they have children in this area, but I will come back later. But that's Stepney, S-T-E-P-N-E-Y. MR. JERRY CAIN: Thank you.
2 3 4 5 6 7 8 9 10 11 12 13 14 15 16	negative economic benefit to everyone in the community, and a sole economic benefit, of course, going to the owner with the mining operation. And my final point is again on economics. It's once this is completed by the owner's admission, the property is basically worthless. So once this activity occurs, then whatever else could have been cited there, whatever else value that land could be used for will be gone. We'll get four years of activity and then zero benefit forever into the future. As well, of course, a great deal of cost to the City of Gulfport to maintain this property. So thank you. MR. JERRY CAIN:	2 3 4 5 6 7 8 9 10 11 12 13 14 15 16	understand we are neither a proponent or opponent of this development. Ms. Martha Magee. Thank you. Okay. I think this says coach I'm not sure what it says. 625 24th street, Gulfport. MR. STEPNEY: That's me. I'm going to yield to some of the parent, but I want to make one statement and I'm going to come back later. But I want to yield to some of the parents here that's going to affect them because they have children in this area, but I will come back later. But that's Stepney, S-T-E-P-N-E-Y. MR. JERRY CAIN: Thank you. Ms. Paula Vassey; is that right?
2 3 4 5 6 7 8 9 10 11 12 13 14 15 16 17	negative economic benefit to everyone in the community, and a sole economic benefit, of course, going to the owner with the mining operation. And my final point is again on economics. It's once this is completed by the owner's admission, the property is basically worthless. So once this activity occurs, then whatever else could have been cited there, whatever else value that land could be used for will be gone. We'll get four years of activity and then zero benefit forever into the future. As well, of course, a great deal of cost to the City of Gulfport to maintain this property. So thank you. MR. JERRY CAIN: Ms. Arlene Murphy.	2 3 4 5 6 7 8 9 10 11 12 13 14 15 16 17	understand we are neither a proponent or opponent of this development. Ms. Martha Magee. Thank you. Okay. I think this says coach I'm not sure what it says. 625 24th street, Gulfport. MR. STEPNEY: That's me. I'm going to yield to some of the parent, but I want to make one statement and I'm going to come back later. But I want to yield to some of the parents here that's going to affect them because they have children in this area, but I will come back later. But that's Stepney, S-T-E-P-N-E-Y. MR. JERRY CAIN: Thank you. Ms. Paula Vassey; is that right? PAULA VASSEY:
2 3 4 5 6 7 8 9 10 11 12 13 14 15 16 17 18	negative economic benefit to everyone in the community, and a sole economic benefit, of course, going to the owner with the mining operation. And my final point is again on economics. It's once this is completed by the owner's admission, the property is basically worthless. So once this activity occurs, then whatever else could have been cited there, whatever else value that land could be used for will be gone. We'll get four years of activity and then zero benefit forever into the future. As well, of course, a great deal of cost to the City of Gulfport to maintain this property. So thank you. MR. JERRY CAIN: Ms. Arlene Murphy. ARLENE MURPHY:	2 3 4 5 6 7 8 9 10 11 12 13 14 15 16 17 18	understand we are neither a proponent or opponent of this development. Ms. Martha Magee. Thank you. Okay. I think this says coach I'm not sure what it says. 625 24th street, Gulfport. MR. STEPNEY: That's me. I'm going to yield to some of the parent, but I want to make one statement and I'm going to come back later. But I want to yield to some of the parents here that's going to affect them because they have children in this area, but I will come back later. But that's Stepney, S-T-E-P-N-E-Y. MR. JERRY CAIN: Thank you. Ms. Paula Vassey; is that right? PAULA VASSEY: My name is Paula Vassey and I'm
2 3 4 5 6 7 8 9 10 11 12 13 14 15 16 17 18 19	negative economic benefit to everyone in the community, and a sole economic benefit, of course, going to the owner with the mining operation. And my final point is again on economics. It's once this is completed by the owner's admission, the property is basically worthless. So once this activity occurs, then whatever else could have been cited there, whatever else value that land could be used for will be gone. We'll get four years of activity and then zero benefit forever into the future. As well, of course, a great deal of cost to the City of Gulfport to maintain this property. So thank you. MR. JERRY CAIN: Ms. Arlene Murphy. ARLENE MURPHY: Good evening. I'm a member of	2 3 4 5 6 7 8 9 10 11 12 13 14 15 16 17 18 19	understand we are neither a proponent or opponent of this development. Ms. Martha Magee. Thank you. Okay. I think this says coach I'm not sure what it says. 625 24th street, Gulfport. MR. STEPNEY: That's me. I'm going to yield to some of the parent, but I want to make one statement and I'm going to come back later. But I want to yield to some of the parents here that's going to affect them because they have children in this area, but I will come back later. But that's Stepney, S-T-E-P-N-E-Y. MR. JERRY CAIN: Thank you. Ms. Paula Vassey; is that right? PAULA VASSEY: My name is Paula Vassey and I'm not near as well prepared as everybody else is.
2 3 4 5 6 7 8 9 10 11 12 13 14 15 16 17 18 19 20	negative economic benefit to everyone in the community, and a sole economic benefit, of course, going to the owner with the mining operation. And my final point is again on economics. It's once this is completed by the owner's admission, the property is basically worthless. So once this activity occurs, then whatever else could have been cited there, whatever else value that land could be used for will be gone. We'll get four years of activity and then zero benefit forever into the future. As well, of course, a great deal of cost to the City of Gulfport to maintain this property. So thank you. MR. JERRY CAIN: Ms. Arlene Murphy. ARLENE MURPHY: Good evening. I'm a member of Greater Mount Rest which sits right across from	2 3 4 5 6 7 8 9 10 11 12 13 14 15 16 17 18 19 20	understand we are neither a proponent or opponent of this development. Ms. Martha Magee. Thank you. Okay. I think this says coach I'm not sure what it says. 625 24th street, Gulfport. MR. STEPNEY: That's me. I'm going to yield to some of the parent, but I want to make one statement and I'm going to come back later. But I want to yield to some of the parents here that's going to affect them because they have children in this area, but I will come back later. But that's Stepney, S-T-E-P-N-E-Y. MR. JERRY CAIN: Thank you. Ms. Paula Vassey; is that right? PAULA VASSEY: My name is Paula Vassey and I'm not near as well prepared as everybody else is. I have some things I would like the DEQ to
2 3 4 5 6 7 8 9 10 11 12 13 14 15 16 17 18 19 20 21	negative economic benefit to everyone in the community, and a sole economic benefit, of course, going to the owner with the mining operation. And my final point is again on economics. It's once this is completed by the owner's admission, the property is basically worthless. So once this activity occurs, then whatever else could have been cited there, whatever else value that land could be used for will be gone. We'll get four years of activity and then zero benefit forever into the future. As well, of course, a great deal of cost to the City of Gulfport to maintain this property. So thank you. MR. JERRY CAIN: Ms. Arlene Murphy. ARLENE MURPHY: Good evening. I'm a member of Greater Mount Rest which sits right across from the proposed project you are going to try to	2 3 4 5 6 7 8 9 10 11 12 13 14 15 16 17 18 19 20 21	understand we are neither a proponent or opponent of this development. Ms. Martha Magee. Thank you. Okay. I think this says coach I'm not sure what it says. 625 24th street, Gulfport. MR. STEPNEY: That's me. I'm going to yield to some of the parent, but I want to make one statement and I'm going to come back later. But I want to yield to some of the parents here that's going to affect them because they have children in this area, but I will come back later. But that's Stepney, S-T-E-P-N-E-Y. MR. JERRY CAIN: Thank you. Ms. Paula Vassey; is that right? PAULA VASSEY: My name is Paula Vassey and I'm not near as well prepared as everybody else is. I have some things I would like the DEQ to consider.
2 3 4 5 6 7 8 9 10 11 12 13 14 15 16 17 18 19 20 21 22	negative economic benefit to everyone in the community, and a sole economic benefit, of course, going to the owner with the mining operation. And my final point is again on economics. It's once this is completed by the owner's admission, the property is basically worthless. So once this activity occurs, then whatever else could have been cited there, whatever else value that land could be used for will be gone. We'll get four years of activity and then zero benefit forever into the future. As well, of course, a great deal of cost to the City of Gulfport to maintain this property. So thank you. MR. JERRY CAIN: Ms. Arlene Murphy. ARLENE MURPHY: Good evening. I'm a member of Greater Mount Rest which sits right across from the proposed project you are going to try to build and we are going to try to not get you to	2 3 4 5 6 7 8 9 10 11 12 13 14 15 16 17 18 19 20 21 22	understand we are neither a proponent or opponent of this development. Ms. Martha Magee. Thank you. Okay. I think this says coach I'm not sure what it says. 625 24th street, Gulfport. MR. STEPNEY: That's me. I'm going to yield to some of the parent, but I want to make one statement and I'm going to come back later. But I want to yield to some of the parents here that's going to affect them because they have children in this area, but I will come back later. But that's Stepney, S-T-E-P-N-E-Y. MR. JERRY CAIN: Thank you. Ms. Paula Vassey; is that right? PAULA VASSEY: My name is Paula Vassey and I'm not near as well prepared as everybody else is. I have some things I would like the DEQ to consider. MR. JERRY CAIN:
2 3 4 5 6 7 8 9 10 11 12 13 14 15 16 17 18 19 20 21 22 23	negative economic benefit to everyone in the community, and a sole economic benefit, of course, going to the owner with the mining operation. And my final point is again on economics. It's once this is completed by the owner's admission, the property is basically worthless. So once this activity occurs, then whatever else could have been cited there, whatever else value that land could be used for will be gone. We'll get four years of activity and then zero benefit forever into the future. As well, of course, a great deal of cost to the City of Gulfport to maintain this property. So thank you. MR. JERRY CAIN: Ms. Arlene Murphy. ARLENE MURPHY: Good evening. I'm a member of Greater Mount Rest which sits right across from the proposed project you are going to try to build and we are going to try to not get you to build it. Praise God. But anyway, I am	2 3 4 5 6 7 8 9 10 11 12 13 14 15 16 17 18 19 20 21 22 23	understand we are neither a proponent or opponent of this development. Ms. Martha Magee. Thank you. Okay. I think this says coach I'm not sure what it says. 625 24th street, Gulfport. MR. STEPNEY: That's me. I'm going to yield to some of the parent, but I want to make one statement and I'm going to come back later. But I want to yield to some of the parents here that's going to affect them because they have children in this area, but I will come back later. But that's Stepney, S-T-E-P-N-E-Y. MR. JERRY CAIN: Thank you. Ms. Paula Vassey; is that right? PAULA VASSEY: My name is Paula Vassey and I'm not near as well prepared as everybody else is. I have some things I would like the DEQ to consider. MR. JERRY CAIN: Ms. Vassey, get a little closer
2 3 4 5 6 7 8 9 10 11 12 13 14 15 16 17 18 19 20 21 22 23 24	negative economic benefit to everyone in the community, and a sole economic benefit, of course, going to the owner with the mining operation. And my final point is again on economics. It's once this is completed by the owner's admission, the property is basically worthless. So once this activity occurs, then whatever else could have been cited there, whatever else value that land could be used for will be gone. We'll get four years of activity and then zero benefit forever into the future. As well, of course, a great deal of cost to the City of Gulfport to maintain this property. So thank you. MR. JERRY CAIN: Ms. Arlene Murphy. ARLENE MURPHY: Good evening. I'm a member of Greater Mount Rest which sits right across from the proposed project you are going to try to build and we are going to try to not get you to build it. Praise God. But anyway, I am opposed to it because of the safety concerns.	2 3 4 5 6 7 8 9 10 11 12 13 14 15 16 17 18 19 20 21 22 23 24	understand we are neither a proponent or opponent of this development. Ms. Martha Magee. Thank you. Okay. I think this says coach I'm not sure what it says. 625 24th street, Gulfport. MR. STEPNEY: That's me. I'm going to yield to some of the parent, but I want to make one statement and I'm going to come back later. But I want to yield to some of the parents here that's going to affect them because they have children in this area, but I will come back later. But that's Stepney, S-T-E-P-N-E-Y. MR. JERRY CAIN: Thank you. Ms. Paula Vassey; is that right? PAULA VASSEY: My name is Paula Vassey and I'm not near as well prepared as everybody else is. I have some things I would like the DEQ to consider. MR. JERRY CAIN: Ms. Vassey, get a little closer to the microphone, I'm sure the court reporter
2 3 4 5 6 7 8 9 10 11 12 13 14 15 16 17 18 19 20 21 22 23	negative economic benefit to everyone in the community, and a sole economic benefit, of course, going to the owner with the mining operation. And my final point is again on economics. It's once this is completed by the owner's admission, the property is basically worthless. So once this activity occurs, then whatever else could have been cited there, whatever else value that land could be used for will be gone. We'll get four years of activity and then zero benefit forever into the future. As well, of course, a great deal of cost to the City of Gulfport to maintain this property. So thank you. MR. JERRY CAIN: Ms. Arlene Murphy. ARLENE MURPHY: Good evening. I'm a member of Greater Mount Rest which sits right across from the proposed project you are going to try to build and we are going to try to not get you to build it. Praise God. But anyway, I am	2 3 4 5 6 7 8 9 10 11 12 13 14 15 16 17 18 19 20 21 22 23	understand we are neither a proponent or opponent of this development. Ms. Martha Magee. Thank you. Okay. I think this says coach I'm not sure what it says. 625 24th street, Gulfport. MR. STEPNEY: That's me. I'm going to yield to some of the parent, but I want to make one statement and I'm going to come back later. But I want to yield to some of the parents here that's going to affect them because they have children in this area, but I will come back later. But that's Stepney, S-T-E-P-N-E-Y. MR. JERRY CAIN: Thank you. Ms. Paula Vassey; is that right? PAULA VASSEY: My name is Paula Vassey and I'm not near as well prepared as everybody else is. I have some things I would like the DEQ to consider. MR. JERRY CAIN: Ms. Vassey, get a little closer

		T	
	Page 41		Page 43
1	PAULA VASSEY:	1	letter to the editor yesterday in The Sun
2	Is that better?	2	Herald, there's already a traffic problem in
3	MR. JERRY CAIN:	3	this area. I think DEQ is allowed to address
4	Yes.	4	quality of life issues here. And when there is
5	PAULA VASSEY:	5	already a traffic problem, to implement or
6	I have just a few issues I would	6	allow a permit, another three to 400 trucks per
7	like the DEQ to address. One of the facts is		day into a neighborhood that already has a
8	the project doesn't have local permitting yet.	8	problem should be given some serious
9	I attended two meetings, a zoning meeting and a	ŏ	consideration.
10	planning meeting, it was turned down. But not	10	The weight limits on the truck,
11	only was it turned down, the application wasn't		they indicated they would be using 20 cubic
12	even right. What was advertised was for a	12	yard trucks. They never said whether that was
13	park. We asked that that permit application be	13	wet or dry. We need to make sure that that's
14	taken off the board, off the table, and they	14	monitored and kept within the weight limits
15	refused to do that. The permit ap they	15	that are allowed. These are small residential
16	heard testimony and information was presented	16	roads out here. I don't think any of them
17	on the pit. We ask that that be taken off	17	should have big trucks on them.
18	since it hadn't been applied for. So we would	18	Two million gallons of water per
19	like first and foremost the DEQ to address the	10	day, it's not very considerate of DEQ to
20	issue that this really isn't even a project	20	continue to permit projects in areas that are
21	because it's not a properly applied for	20	known for flooding. Ms. Fredericks' house has
22	project. So any help y'all could give us in	22	flooded several times. They live in houses
23	getting that taken care of, to be readvertized,	23	with no carpet because they can't keep the
24	a new hearing on both issues of zoning and	23	
25	planning since it was improperly applied for	24	water. So to insinuate to this particular
	plaining since it was improperty applied for		group of people that two million gallons is not
1			
	Page 42		Page 44
1	would be a benefit to us.	1	Page 44 much, when they know it doesn't take one inch
1 2		1 2	-
1	would be a benefit to us.		much, when they know it doesn't take one inch
2	would be a benefit to us. If through any means y'all could	2	much, when they know it doesn't take one inch of rain to flood their house out, their sewage
2 3	would be a benefit to us. If through any means y'all could keep the general public informed on every time	2 3	much, when they know it doesn't take one inch of rain to flood their house out, their sewage overflows, their commodes would be non useable
2 3 4	would be a benefit to us. If through any means y'all could keep the general public informed on every time this project is changed, because every time I	2 3 4	much, when they know it doesn't take one inch of rain to flood their house out, their sewage overflows, their commodes would be non useable is not really a pertinent or polite comment in
2 3 4 5	would be a benefit to us. If through any means y'all could keep the general public informed on every time this project is changed, because every time I go to a meeting or hear it, the project changes. We have a hard time keeping up with what's going on. Some of the problems that we	2 3 4 5	much, when they know it doesn't take one inch of rain to flood their house out, their sewage overflows, their commodes would be non useable is not really a pertinent or polite comment in this particular neighborhood.
2 3 4 5 6	would be a benefit to us. If through any means y'all could keep the general public informed on every time this project is changed, because every time I go to a meeting or hear it, the project changes. We have a hard time keeping up with what's going on. Some of the problems that we think need to be addressed on this would be	2 3 4 5 6	much, when they know it doesn't take one inch of rain to flood their house out, their sewage overflows, their commodes would be non useable is not really a pertinent or polite comment in this particular neighborhood. We think the issue of water
2 3 4 5 6 7 8 9	would be a benefit to us. If through any means y'all could keep the general public informed on every time this project is changed, because every time I go to a meeting or hear it, the project changes. We have a hard time keeping up with what's going on. Some of the problems that we	2 3 4 5 6 7	much, when they know it doesn't take one inch of rain to flood their house out, their sewage overflows, their commodes would be non useable is not really a pertinent or polite comment in this particular neighborhood. We think the issue of water quality going into the streams with the testing and monitoring, we think other things should be tested and monitored for just besides PH. We
2 3 4 5 6 7 8 9 10	would be a benefit to us. If through any means y'all could keep the general public informed on every time this project is changed, because every time I go to a meeting or hear it, the project changes. We have a hard time keeping up with what's going on. Some of the problems that we think need to be addressed on this would be that the end result to reclaim the property as a park is not allowed in the zoning	2 3 4 5 6 7 8	much, when they know it doesn't take one inch of rain to flood their house out, their sewage overflows, their commodes would be non useable is not really a pertinent or polite comment in this particular neighborhood. We think the issue of water quality going into the streams with the testing and monitoring, we think other things should be tested and monitored for just besides PH. We know there is no numerical classification on
2 3 4 5 6 7 8 9 10 11	would be a benefit to us. If through any means y'all could keep the general public informed on every time this project is changed, because every time I go to a meeting or hear it, the project changes. We have a hard time keeping up with what's going on. Some of the problems that we think need to be addressed on this would be that the end result to reclaim the property as a park is not allowed in the zoning classification. So it would require a zoning	2 3 4 5 6 7 8 9 10 11	much, when they know it doesn't take one inch of rain to flood their house out, their sewage overflows, their commodes would be non useable is not really a pertinent or polite comment in this particular neighborhood. We think the issue of water quality going into the streams with the testing and monitoring, we think other things should be tested and monitored for just besides PH. We
2 3 4 5 6 7 8 9 10 11 12	would be a benefit to us. If through any means y'all could keep the general public informed on every time this project is changed, because every time I go to a meeting or hear it, the project changes. We have a hard time keeping up with what's going on. Some of the problems that we think need to be addressed on this would be that the end result to reclaim the property as a park is not allowed in the zoning classification. So it would require a zoning change before. And I think that zoning change	2 3 4 5 6 7 8 9 10	much, when they know it doesn't take one inch of rain to flood their house out, their sewage overflows, their commodes would be non useable is not really a pertinent or polite comment in this particular neighborhood. We think the issue of water quality going into the streams with the testing and monitoring, we think other things should be tested and monitored for just besides PH. We know there is no numerical classification on
2 3 4 5 6 7 8 9 10 11	would be a benefit to us. If through any means y'all could keep the general public informed on every time this project is changed, because every time I go to a meeting or hear it, the project changes. We have a hard time keeping up with what's going on. Some of the problems that we think need to be addressed on this would be that the end result to reclaim the property as a park is not allowed in the zoning classification. So it would require a zoning	2 3 4 5 6 7 8 9 10 11	much, when they know it doesn't take one inch of rain to flood their house out, their sewage overflows, their commodes would be non useable is not really a pertinent or polite comment in this particular neighborhood. We think the issue of water quality going into the streams with the testing and monitoring, we think other things should be tested and monitored for just besides PH. We know there is no numerical classification on turbidity of water. If you don't have one
2 3 4 5 6 7 8 9 10 11 12	would be a benefit to us. If through any means y'all could keep the general public informed on every time this project is changed, because every time I go to a meeting or hear it, the project changes. We have a hard time keeping up with what's going on. Some of the problems that we think need to be addressed on this would be that the end result to reclaim the property as a park is not allowed in the zoning classification. So it would require a zoning change before. And I think that zoning change	2 3 4 5 6 7 8 9 10 11 12 13 14	much, when they know it doesn't take one inch of rain to flood their house out, their sewage overflows, their commodes would be non useable is not really a pertinent or polite comment in this particular neighborhood. We think the issue of water quality going into the streams with the testing and monitoring, we think other things should be tested and monitored for just besides PH. We know there is no numerical classification on turbidity of water. If you don't have one established, it needs to be. We understand
2 3 4 5 6 7 8 9 10 11 12 13	would be a benefit to us. If through any means y'all could keep the general public informed on every time this project is changed, because every time I go to a meeting or hear it, the project changes. We have a hard time keeping up with what's going on. Some of the problems that we think need to be addressed on this would be that the end result to reclaim the property as a park is not allowed in the zoning classification. So it would require a zoning change before. And I think that zoning change needs to be established up front.	2 3 4 5 6 7 8 9 10 11 12 13	much, when they know it doesn't take one inch of rain to flood their house out, their sewage overflows, their commodes would be non useable is not really a pertinent or polite comment in this particular neighborhood. We think the issue of water quality going into the streams with the testing and monitoring, we think other things should be tested and monitored for just besides PH. We know there is no numerical classification on turbidity of water. If you don't have one established, it needs to be. We understand that most of the waters in this particular area
2 3 4 5 6 7 8 9 10 11 12 13 14	would be a benefit to us. If through any means y'all could keep the general public informed on every time this project is changed, because every time I go to a meeting or hear it, the project changes. We have a hard time keeping up with what's going on. Some of the problems that we think need to be addressed on this would be that the end result to reclaim the property as a park is not allowed in the zoning classification. So it would require a zoning change before. And I think that zoning change needs to be established up front. The other permit would be what	2 3 4 5 6 7 8 9 10 11 12 13 14	much, when they know it doesn't take one inch of rain to flood their house out, their sewage overflows, their commodes would be non useable is not really a pertinent or polite comment in this particular neighborhood. We think the issue of water quality going into the streams with the testing and monitoring, we think other things should be tested and monitored for just besides PH. We know there is no numerical classification on turbidity of water. If you don't have one established, it needs to be. We understand that most of the waters in this particular area are on the impaired water bodies list. DEQ is
2 3 4 5 6 7 8 9 10 11 12 13 14 15 16 17	would be a benefit to us. If through any means y'all could keep the general public informed on every time this project is changed, because every time I go to a meeting or hear it, the project changes. We have a hard time keeping up with what's going on. Some of the problems that we think need to be addressed on this would be that the end result to reclaim the property as a park is not allowed in the zoning classification. So it would require a zoning change before. And I think that zoning change needs to be established up front. The other permit would be what we're here for tonight, a mining permit from	2 3 4 5 6 7 8 9 10 11 12 13 14 15	much, when they know it doesn't take one inch of rain to flood their house out, their sewage overflows, their commodes would be non useable is not really a pertinent or polite comment in this particular neighborhood. We think the issue of water quality going into the streams with the testing and monitoring, we think other things should be tested and monitored for just besides PH. We know there is no numerical classification on turbidity of water. If you don't have one established, it needs to be. We understand that most of the waters in this particular area are on the impaired water bodies list. DEQ is working to try to establish some CMDLs. I
2 3 4 5 6 7 8 9 10 11 12 13 14 15 16 17 18	would be a benefit to us. If through any means y'all could keep the general public informed on every time this project is changed, because every time I go to a meeting or hear it, the project changes. We have a hard time keeping up with what's going on. Some of the problems that we think need to be addressed on this would be that the end result to reclaim the property as a park is not allowed in the zoning classification. So it would require a zoning change before. And I think that zoning change needs to be established up front. The other permit would be what we're here for tonight, a mining permit from DEQ. We need copies of the truck routes	2 3 4 5 6 7 8 9 10 11 12 13 14 15 16 17 18	much, when they know it doesn't take one inch of rain to flood their house out, their sewage overflows, their commodes would be non useable is not really a pertinent or polite comment in this particular neighborhood. We think the issue of water quality going into the streams with the testing and monitoring, we think other things should be tested and monitored for just besides PH. We know there is no numerical classification on turbidity of water. If you don't have one established, it needs to be. We understand that most of the waters in this particular area are on the impaired water bodies list. DEQ is working to try to establish some CMDLs. I don't know if there is one on Brickyard Bayou.
2 3 4 5 6 7 8 9 10 11 12 13 14 15 16 17	would be a benefit to us. If through any means y'all could keep the general public informed on every time this project is changed, because every time I go to a meeting or hear it, the project changes. We have a hard time keeping up with what's going on. Some of the problems that we think need to be addressed on this would be that the end result to reclaim the property as a park is not allowed in the zoning classification. So it would require a zoning change before. And I think that zoning change needs to be established up front. The other permit would be what we're here for tonight, a mining permit from DEQ. We need copies of the truck routes showing the routes that are traveled. The way	2 3 4 5 6 7 8 9 10 11 12 13 14 15 16 17	much, when they know it doesn't take one inch of rain to flood their house out, their sewage overflows, their commodes would be non useable is not really a pertinent or polite comment in this particular neighborhood. We think the issue of water quality going into the streams with the testing and monitoring, we think other things should be tested and monitored for just besides PH. We know there is no numerical classification on turbidity of water. If you don't have one established, it needs to be. We understand that most of the waters in this particular area are on the impaired water bodies list. DEQ is working to try to establish some CMDLs. I don't know if there is one on Brickyard Bayou. I know on Bernard Bayou and some of the other
2 3 4 5 6 7 8 9 10 11 12 13 14 15 16 17 18	would be a benefit to us. If through any means y'all could keep the general public informed on every time this project is changed, because every time I go to a meeting or hear it, the project changes. We have a hard time keeping up with what's going on. Some of the problems that we think need to be addressed on this would be that the end result to reclaim the property as a park is not allowed in the zoning classification. So it would require a zoning change before. And I think that zoning change needs to be established up front. The other permit would be what we're here for tonight, a mining permit from DEQ. We need copies of the truck routes showing the routes that are traveled. The way we figure the dirt coming out of that pit over	2 3 4 5 6 7 8 9 10 11 12 13 14 15 16 17 18	much, when they know it doesn't take one inch of rain to flood their house out, their sewage overflows, their commodes would be non useable is not really a pertinent or polite comment in this particular neighborhood. We think the issue of water quality going into the streams with the testing and monitoring, we think other things should be tested and monitored for just besides PH. We know there is no numerical classification on turbidity of water. If you don't have one established, it needs to be. We understand that most of the waters in this particular area are on the impaired water bodies list. DEQ is working to try to establish some CMDLs. I don't know if there is one on Brickyard Bayou. I know on Bernard Bayou and some of the other ones turbidity has been a problem.
2 3 4 5 6 7 8 9 10 11 12 13 14 15 16 17 18 19 20 21	would be a benefit to us. If through any means y'all could keep the general public informed on every time this project is changed, because every time I go to a meeting or hear it, the project changes. We have a hard time keeping up with what's going on. Some of the problems that we think need to be addressed on this would be that the end result to reclaim the property as a park is not allowed in the zoning classification. So it would require a zoning change before. And I think that zoning change needs to be established up front. The other permit would be what we're here for tonight, a mining permit from DEQ. We need copies of the truck routes showing the routes that are traveled. The way we figure the dirt coming out of that pit over a three to four-year project, which they said	2 3 4 5 6 7 8 9 10 11 12 13 14 15 16 17 18 19	much, when they know it doesn't take one inch of rain to flood their house out, their sewage overflows, their commodes would be non useable is not really a pertinent or polite comment in this particular neighborhood. We think the issue of water quality going into the streams with the testing and monitoring, we think other things should be tested and monitored for just besides PH. We know there is no numerical classification on turbidity of water. If you don't have one established, it needs to be. We understand that most of the waters in this particular area are on the impaired water bodies list. DEQ is working to try to establish some CMDLs. I don't know if there is one on Brickyard Bayou. I know on Bernard Bayou and some of the other ones turbidity has been a problem. Through the recent hearings on
2 3 4 5 6 7 8 9 10 11 12 13 14 15 16 17 18 19 20 21 22	would be a benefit to us. If through any means y'all could keep the general public informed on every time this project is changed, because every time I go to a meeting or hear it, the project changes. We have a hard time keeping up with what's going on. Some of the problems that we think need to be addressed on this would be that the end result to reclaim the property as a park is not allowed in the zoning classification. So it would require a zoning change before. And I think that zoning change needs to be established up front. The other permit would be what we're here for tonight, a mining permit from DEQ. We need copies of the truck routes showing the routes that are traveled. The way we figure the dirt coming out of that pit over a three to four-year project, which they said would only be a two-year project, so we need	2 3 4 5 6 7 8 9 10 11 12 13 14 15 16 17 18 19 20	much, when they know it doesn't take one inch of rain to flood their house out, their sewage overflows, their commodes would be non useable is not really a pertinent or polite comment in this particular neighborhood. We think the issue of water quality going into the streams with the testing and monitoring, we think other things should be tested and monitored for just besides PH. We know there is no numerical classification on turbidity of water. If you don't have one established, it needs to be. We understand that most of the waters in this particular area are on the impaired water bodies list. DEQ is working to try to establish some CMDLs. I don't know if there is one on Brickyard Bayou. I know on Bernard Bayou and some of the other ones turbidity has been a problem. Through the recent hearings on DEQ they are trying to de-list the waters in
2 3 4 5 6 7 8 9 10 11 12 13 14 15 16 17 18 19 20 21 22 23	would be a benefit to us. If through any means y'all could keep the general public informed on every time this project is changed, because every time I go to a meeting or hear it, the project changes. We have a hard time keeping up with what's going on. Some of the problems that we think need to be addressed on this would be that the end result to reclaim the property as a park is not allowed in the zoning classification. So it would require a zoning change before. And I think that zoning change needs to be established up front. The other permit would be what we're here for tonight, a mining permit from DEQ. We need copies of the truck routes showing the routes that are traveled. The way we figure the dirt coming out of that pit over a three to four-year project, which they said would only be a two-year project, so we need some clarification on that. We're talking	2 3 4 5 6 7 8 9 10 11 12 13 14 15 16 17 18 19 20 21	much, when they know it doesn't take one inch of rain to flood their house out, their sewage overflows, their commodes would be non useable is not really a pertinent or polite comment in this particular neighborhood. We think the issue of water quality going into the streams with the testing and monitoring, we think other things should be tested and monitored for just besides PH. We know there is no numerical classification on turbidity of water. If you don't have one established, it needs to be. We understand that most of the waters in this particular area are on the impaired water bodies list. DEQ is working to try to establish some CMDLs. I don't know if there is one on Brickyard Bayou. I know on Bernard Bayou and some of the other ones turbidity has been a problem. Through the recent hearings on DEQ they are trying to de-list the waters in this area. They've been after that for years
2 3 4 5 6 7 8 9 10 11 12 13 14 15 16 17 18 19 20 21 22 23 24	would be a benefit to us. If through any means y'all could keep the general public informed on every time this project is changed, because every time I go to a meeting or hear it, the project changes. We have a hard time keeping up with what's going on. Some of the problems that we think need to be addressed on this would be that the end result to reclaim the property as a park is not allowed in the zoning classification. So it would require a zoning change before. And I think that zoning change needs to be established up front. The other permit would be what we're here for tonight, a mining permit from DEQ. We need copies of the truck routes showing the routes that are traveled. The way we figure the dirt coming out of that pit over a three to four-year project, which they said would only be a two-year project, so we need some clarification on that. We're talking about minimum of 300 trucks per day traveling through this residential neighborhood and endangering people's lives.	2 3 4 5 6 7 8 9 10 11 12 13 14 15 16 17 18 19 20 21 22 23 24	much, when they know it doesn't take one inch of rain to flood their house out, their sewage overflows, their commodes would be non useable is not really a pertinent or polite comment in this particular neighborhood. We think the issue of water quality going into the streams with the testing and monitoring, we think other things should be tested and monitored for just besides PH. We know there is no numerical classification on turbidity of water. If you don't have one established, it needs to be. We understand that most of the waters in this particular area are on the impaired water bodies list. DEQ is working to try to establish some CMDLs. I don't know if there is one on Brickyard Bayou. I know on Bernard Bayou and some of the other ones turbidity has been a problem. Through the recent hearings on DEQ they are trying to de-list the waters in this area. They've been after that for years due to the slow down in economic development.
2 3 4 5 6 7 8 9 10 11 12 13 14 15 16 17 18 19 20 21 22 23	would be a benefit to us. If through any means y'all could keep the general public informed on every time this project is changed, because every time I go to a meeting or hear it, the project changes. We have a hard time keeping up with what's going on. Some of the problems that we think need to be addressed on this would be that the end result to reclaim the property as a park is not allowed in the zoning classification. So it would require a zoning change before. And I think that zoning change needs to be established up front. The other permit would be what we're here for tonight, a mining permit from DEQ. We need copies of the truck routes showing the routes that are traveled. The way we figure the dirt coming out of that pit over a three to four-year project, which they said would only be a two-year project, so we need some clarification on that. We're talking about minimum of 300 trucks per day traveling through this residential neighborhood and	2 3 4 5 6 7 8 9 10 11 12 13 14 15 16 17 18 19 20 21 22 23	much, when they know it doesn't take one inch of rain to flood their house out, their sewage overflows, their commodes would be non useable is not really a pertinent or polite comment in this particular neighborhood. We think the issue of water quality going into the streams with the testing and monitoring, we think other things should be tested and monitored for just besides PH. We know there is no numerical classification on turbidity of water. If you don't have one established, it needs to be. We understand that most of the waters in this particular area are on the impaired water bodies list. DEQ is working to try to establish some CMDLs. I don't know if there is one on Brickyard Bayou. I know on Bernard Bayou and some of the other ones turbidity has been a problem. Through the recent hearings on DEQ they are trying to de-list the waters in this area. They've been after that for years due to the slow down in economic development. But we have consent decree with EPA and DEQ, we
2 3 4 5 6 7 8 9 10 11 12 13 14 15 16 17 18 19 20 21 22 23 24	would be a benefit to us. If through any means y'all could keep the general public informed on every time this project is changed, because every time I go to a meeting or hear it, the project changes. We have a hard time keeping up with what's going on. Some of the problems that we think need to be addressed on this would be that the end result to reclaim the property as a park is not allowed in the zoning classification. So it would require a zoning change before. And I think that zoning change needs to be established up front. The other permit would be what we're here for tonight, a mining permit from DEQ. We need copies of the truck routes showing the routes that are traveled. The way we figure the dirt coming out of that pit over a three to four-year project, which they said would only be a two-year project, so we need some clarification on that. We're talking about minimum of 300 trucks per day traveling through this residential neighborhood and endangering people's lives.	2 3 4 5 6 7 8 9 10 11 12 13 14 15 16 17 18 19 20 21 22 23 24	much, when they know it doesn't take one inch of rain to flood their house out, their sewage overflows, their commodes would be non useable is not really a pertinent or polite comment in this particular neighborhood. We think the issue of water quality going into the streams with the testing and monitoring, we think other things should be tested and monitored for just besides PH. We know there is no numerical classification on turbidity of water. If you don't have one established, it needs to be. We understand that most of the waters in this particular area are on the impaired water bodies list. DEQ is working to try to establish some CMDLs. I don't know if there is one on Brickyard Bayou. I know on Bernard Bayou and some of the other ones turbidity has been a problem. Through the recent hearings on DEQ they are trying to de-list the waters in this area. They've been after that for years due to the slow down in economic development. But we have consent decree with EPA and DEQ, we need these waters cleaned up before we permit

11 (Pages 41 to 44)

Pa	ge	47
	BC.	<b>T</b> /

	Page 45	Page 4	47
1 2 3 4 5 6 7 8	flood and put pollutants into our lakes and streams. They are not safe for drinking, they are not safe for swimming, they are not safe for recreation, they're not safe for fishing. This water goes to the Gulf of Mexico. We live down here. We survive off of our tourism industry. Our beaches have been closed I can't	<ol> <li>other members who are here. I'm Deborah</li> <li>Dawkins. I'm a state senator for this area,</li> <li>District 48. I'm vice-chair of the Senate</li> <li>Environmental Committee, and I'm also on the</li> <li>public health committee, and I would argue this</li> <li>is an issue that concerns both of us. Some</li> <li>people have a problem making that connection.</li> </ol>	<b>+</b> /
8 9 10 11 12 13 14 15 16 17 18 19 20 21 22 23 24 25	tell you how many times. Whatever y'all permit north comes south. We need to look at the issue of polluted water, storm water runoff in a very strict manner. Thank you. MR. JERRY CAIN: Mr. Calvin Jackson. CALVIN JACKSON: Good evening. I am really concerned because I had some comments the other night on this. When you are talking about running that water to Turkey Creek, that's what they said, and that's almost a mile from where the dredging is going to be. And then you are going to Brickyard Bayou. We won't have no wild life within the water. The fish will be gone in Turkey Creek. The fish will be gone in Brickyard Bayou. And Turkey Creek now when it rains just a little bit becomes muddy. And the	<ul> <li>And there are health impacts I think that would</li> <li>be associated with this project if it were</li> <li>permitted. However, before I go into that, I</li> <li>know it's not customary to ask questions at</li> <li>these meetings, but this I only became aware</li> <li>of this meeting anecdotally. I'm sure that the</li> <li>department advertised it properly, I have no</li> <li>doubt of that, but it must have been in the</li> <li>legal section.</li> <li>MR. JERRY CAIN:</li> <li>Yes, ma'am. First off, you can</li> <li>certainly ask questions and we will try to</li> <li>answer them if we have an answer. We were in</li> <li>direct contact with a lot of community leaders,</li> <li>and I also understand that they made some</li> <li>sorted efforts to get people to be aware of</li> <li>this meeting. And, in fact, to this audience</li> <li>we should mention that there was notice.</li> </ul>	
1 2 3 4 5 6 7 8 9 10 11 12 13 14 15 16 17 18 19 20 21 22 23 24 25	Corps of Engineers, they haven't done anything yet but we're waiting. But I ask that you all will turn it down like the planning commission because we have no need for it. Thank you. MR. JERRY CAIN: Mr. Blakely. ALBERT BLAKELY: My name is Albert Blakely, and I've lived in this area practically all of my life. And I would just like to say if Mr. Fore really wants to do something that he would seek to get this area rezoned from commercial to a residential area and invest in people to put some homes out there would be the most thing that I see the benefit of out there. MR. JERRY CAIN: Johnny Lee. Johnny Lee. 3114 Harrison Drive? Okay. Reverend Arthur Gibbs? ARTHUR GIBBS: Yes, I would like to yield to those who are closer to the proposed area. MR. JERRY CAIN: Senator Deborah Dawkins. SENATOR DEBORAH DAWKINS: Thank you, Mr. Cain, and the	1SENATOR DEBORAH DAWKINS:2I think that this audience is an3indication that the people in the community got4notice, but and that you tell me that there5was legal notice that was given in the legals,6but I would argue once again as I often have to7the department, that it would be very useful to8people outside the community to have some sort9of ad that's not in the legals.10MR. JERRY CAIN:11Yes, ma'am.12SENATOR DEBORAH DAWKINS:13And you said something about a14June hearing which I'm completely unaware of, a15June hearing where there was an amended16application?17MR. JERRY CAIN:18I think what we said was that the19geology permit went before the June permit20board; is that right? And which we know the21permit board confirms the issuance of that22SENATOR DEBORAH DAWKINS:23SENATOR DEBORAH DAWKINS:24So just for future record, I25would like to be notified whenever there is	

	_
Page 49	

Page	5	t
r agc	2	1

	Page 49		Page 51
1 2 3 4 5 6 7 8 9 10 11 12 13 14 15 16 17 18 19 20 21 22 23 24	anything to do with this proposed application, whether it be geology, water quality, or anything else. And I'm sure Representative Fredericks would as we both represent this area at the state level. And I think maybe some of your remarks, and I'm sure you didn't mean to do this, Mr. Cain, but some of your remarks about the permit board might have been misleading. Yes, by statute the directors of those agencies are appointed to the permit board, but you all know here when was the last time you saw those directors there? They never come to those meetings. MR. JERRY CAIN: They send their designee. SENATOR DEBORAH DAWKINS: As they always do. MR. JERRY CAIN: That is SENATOR DEBORAH DAWKINS: Well, I've never seen any of the directors there and I've been going seven or eight years. So if you could provide to the people that you have been providing information	1 2 3 4 5 6 7 8 9 10 11 12 13 14 15 16 17 18 19 20 21 22 23 24	like the people here know Gulfport. But there is no other community in the city, maybe up and down the Coast, where a strip mine would be allowed as close to a school, to churches, and let me just tell you something about this school, this is a wonderful school. Until I was elected to office I had never spent any time here. But this is a wonderful school, and it provides not only service to the students, but a lot of services to the community. And to impact it negatively in any way from a health aspect, environmental aspects, or any other ways, the permit board will not be doing a service that it is supposed to do to the community. I appreciate your extension of the comment period, that's not an uncommon thing, and I think that's the least that could be offered to the folks here tonight. One thing that I would like to see addressed by that permit applicant is what are the intended hours of operation? I do not I haven't seen the permit application, I probably won't have a chance to read it. I probably won't have a
24	the names and addresses of all the members who	24	chance to read it. I probably won't have a chance to deal with this again until it goes
	The manies and addresses of an the members who	25	chance to deal with this again with it goes
	Page 50		Page 52
1 2 3 4 5 6 7 8 9 10 11 12 13 14 15 16 17 18 19 20 21 22 23 24 25	Page 50 are the designees at the permit board I think that would be very useful to the community so they can communicate with them. MR. JERRY CAIN: Yes, ma'am, we can. SENATOR DEBORAH DAWKINS: With regards to the surface mining, and I think the comments about that were very pertinent. But I was interested when I went to one of the meetings, which I also found out about anecdotally, that on the agenda this was listed as what I guess it is, a strip mine. And although we statutorily call strip mining in Mississippi surface mining, as Representative Fredericks noted, I don't think technically in my opinion something that's 25 feet deep qualifies as a surface mine. I don't know of any other community in Gulfport where a strip mine would be allowed this close to a residential community. Now, the designees on the permit board are going to read this document and they don't know Gulfport like I know Gulfport and	1 2 3 4 5 6 7 8 9 10 11 12 13 14 15 16 17 18 19 20 21 22 23 24 25	Page 52 before the permit board in Jackson, which I promise you I will be there. But the hours of operation should and must be addressed. This is a residential community and we need to know, you know, are they planning to operate around the clock six to six, ten to five, what is their intent. Also, Mr. Cain, I think by statute there are a lot of considerations, archives and history should look at this community. This is a very historic community. It's one of the first African American communities in the State of Mississippi, and archives and history should evaluate it as part of this permit application. I'm also concerned about the roads. If anyone thinks the State of Mississippi can afford to keep up this road or expand it or anything else they are sadly mistaken in this year. I don't know from the permit application, as I haven't seen it, if wildlife if the Department of Wildlife has fully evaluated it. I've seen marine resources who has evaluated what's going to be happening with

ł				rage
ŀ	1	the impact to Brickyard Bayou. I assume when	1	birds, the fish, the shrimp, the crabs, and
l	2	you put two million of freshwater a day into	2	other aquatic life, or even cause them to
l	3	brackish water that it changes the salinity	3	leave. The seafood industry is very important
l	4	somewhat, although I'm not a water quality	4	to our economy.
l	5	expert. I'm going to yield to some of the	5	Because of this proposed dirt pit
l	6	folks who are here tonight who live in the	6	location and the size, the African American
l	7	community, but I do represent the community and	7	residents are concerned about the increasing
ĺ	8	I will follow this all the way through. Thank	8	flooding from the on-site sediment pond after a
Į	9	you.	9	heavy rainfall. We have a community that
	10	MR. JERRY CAIN:	10	deserves protection. We have many needs in our
Į	11	Mr. Fore, would you like to speak	11	community such as flood control, water and
	12	to the hours of operation?	12	sewer upgrade, sidewalks, and roads
	13	W.C. FORE:	13	improvements. Under DEQ guidelines and
	14	Approximately nine to ten hours a	14	regulations, DEQ is allowed to consider
	15	day.	15	cumulative impacts to communities and
	16	MR. JERRY CAIN:	16	infrastructure such as quality of life issues.
	17	Mr. Fore said approximately nine	17	That includes flooding, air quality, water
	18	to ten hours a day.	18	quality, increased traffic from large trucks
	19	MEMBER OF THE AUDIENCE:	19	that would tear up our streets even worse.
	20	Too long.	20	Loud noise from heavy equipment operated, and
	21	MEMBER OF THE AUDIENCE:	21	more importantly, this project is too risky. A
	22	He said something different or	22	child could get hurt in the dirt pit or even
	23	his lawyer did at the last meeting.	23	drown. This pit is located near several
	24	MR. JERRY CAIN:	24	churches, an elementary school where children
	25	Ms. Rose Johnson.	25	walk to school. The safety of our children
_	_			

Page 56 1 **ROSE JOHNSON:** 1 must be paramount. 2 2 Hi, thank you very much. I'm The residents also fear when the 3 Rose Johnson. I am state chair of Sierra Club. 3 digging process starts it will disrupt the 4 Mr. Fore owns the property, and ordinarily it 4 resting place of large rats, snakes, and other 5 5 would be okay for him to do what he wants on reptiles that would invade their yards, homes, 6 his property, but unfortunately, in this case, 6 and streets and further disrupt the quality of 7 7 the impacts of the proposed dirt pit would life. We do not want, we do not need a dirt 8 significantly impact other people's property. 8 pit or so-called lake regardless of promises 9 9 Sierra club has great concerns about water made. 10 quality, and there are also concerns about the 10 Mr. Fore has already violated the 11 proposed dirt pit would create a blight to the 11 public trust and a public slap in the face to 12 community. We are also concerned about the 12 DEQ by beginning this project without proper 13 possibility of wetlands destructions, although 13 permit. How can we trust Mr. Fore or the city 14 you say that it won't affect the wetlands, but 14 to do as they are supposed to do in maintaining 15 we want this to go on the record. Wetlands 15 this project? There are alternatives where Mr. 16 have a significant value in filtering ground 16 Fore can get his dirt. He just has to pay a 17 water. This project would pump two million 17 little bit more to haul it a little bit 18 gallons of water a day into Brickyard Bayou, 18 farther, but that's just the cost of doing 19 which is an impaired water body. 19 business. Why should thousands of people 20 We have noticed in the storm 20 suffer for Mr. Fore to make a large profit from 21 water permit that there are only limits set for 21 his dirt pit? 22 total suspended solids in the permit. We want 22 MR. JERRY CAIN: 23 23 to know what's in the water that's going to be Thank you, Ms. Johnson. Let me 24 discharged into the bayou? There could be 24 clarify something. I did not say there would 25 pollutants and contaminants that could harm the 25 be no wetlands destroyed. What I did say was

Page 55

Page 53

	Page 57		Page 59
1 2 3 4 5 6 7 8	there are seven acres of wetlands that will be within the pit. If that's excavated, those wetlands will be destroyed, certainly. What I told you was the Corps of Engineers says it doesn't require a permit because under the regulations there is no fill. I just wanted to clarify that. ROSE JOHNSON:	1 2 3 4 5 6 7 8	I think it might be worthwhile to reiterate what I said earlier about the process. And this process, as I said, is for the purpose of gathering information and getting communities, the public's concerns about this. We are creating a verbatim record by the court reporter. Everything that's said
9	Thank you very much, we will be		here, everything that's presented, everything that's presented between now and 14 days will
10	watching.	10	be presented to each and every permit board
11	MR. JERRY CAIN:	11	member, verbatim. Verbatim. So I just want to
12	Mr. Booker Natson; is that right?	12	make sure that everybody understands that.
13	BOOKER NATSON:	13	Because that's really the whole purpose of this
14	Yes, sir. My name is Booker	14	meeting is to make sure that this information
15	Natson, and I have a couple of requests that I	15	gets to the permit board so that they can have
16	would like to make if I could. One is that if	16	it all to consider as they make a decision.
17	it were possible for us to get the names of the	17	Now, in regards to who the permit
18	people that are on the planning board	18	board members are. I believe if you go to our
19	MR. JERRY CAIN:	19	web page it's listed under, when you go to the
20	Permit board?	20	MDEQ web page, main page, it says permit board,
21	BOOKER NATSON:	21	and I believe the members are listed there.
22	Yes, sir, the permit board, I'm	22	But in addition, we will send copies of the
23	SOTTY.	23	members' names and addresses to Ms. Fredericks,
24	MR. JERRY CAIN:	24	is that all right, and Ms. Magee, and then let
25	Yes, sir.	25	you disseminate however you care to. Thank

Page 60 **BOOKER NATSON:** 1 1 you. 2 I would imagine that someone here 2 MEMBER OF THE AUDIENCE: 3 is going to report back to the planning board 3 And Ms. Dawkins wanted a copy. 4 as to what to what took place at this meeting; 4 MR. JERRY CAIN: 5 am I correct? 5 Yes, Senator Dawkins, we will 6 MR. JERRY CAIN: 6 make sure you get a copy, also. 7 Yes. sir. 7 Another one of these names that's 8 **BOOKER NATSON:** 8 hard for me to read the writing. I am going to 9 Well, I'm sure you are going to 9 say that this is Marcel Lawty? 10 state to the planning board that people of this 10 MARCEL FAIRLEY: 11 community does not want this pit in their 11 Marcel Fairley. 12 community. And I will appeal to Mr. Fore that 12 MR. JERRY CAIN: 13 if he would reconsider, I understand it's his 13 Fairley, I'm sorry. 14 land, his property, he can do with it like he 14 MARCEL FAIRLEY: 15 please, but I would appeal to Mr. Fore that if 15 Good evening. I own a house in 16 he could find another way to use this property 16 the area, and my daughter lives in that house, 17 and this land that's more constructive and more and she have a three year old. I do not want 17 18 creative to this community, that he would do 18 that pit. I would like for my granddaughter to 19 that, and that everyone in this room have the 19 be able to go to 28th Street School when she 20 names where they can contact these planning --20 becomes kindergarten, but I do not want that 21 I continue to say planning board, but I mean 21 pit for her safety. 22 the permit board so they can make their ---22 MR. JERRY CAIN: 23 their concerns known to the permit board. 23 Is it Edie or Eddie Potts? 24 Thank you, sir. 24 Russell Boulevard. Elizabeth Potts? 25 MR. JERRY CAIN: 25 **ELIZABETH POTTS:** 

15 (Pages 57 to 60)

#### 59

Page 63
---------

	rage of		Page 63
1	I just want to say good evening	1	now, the devil be trying to take over.
2		2	Because he say coming through to destroy and to
3		3	
4			kill. So that's somebody got to wake up,
		4	shake up, read the Bible and pray and let God
5		5	lead them what to do, not take on to us,
6		6	because we are nothing without Christ. We are
1 7	wouldn't want it there either. So now I'm just	7	nothing. Things we do, it's not pleasing
8	going to say what I feel because I want to	8	Christ. Let him lead, let him guide you. And
9		9	you will be live right.
10	j		
	······································	10	MR. JERRY CAIN:
11	0	11	I hope I have this right,
12		12	Reverend Laborde; is that right?
13		13	REVEREND LaBORDE:
14	different things and all of that, but you talk	14	I'm Reverend Oriel LaBorde. The
15	like you are planning to carry on while we're	15	first thing I would like to say, we don't want
16		16	this in the community. Number 2, it's not
17	D		
18	<b>j</b> , <b>j</b> ··· <b>B</b> ===- <b>B</b> ··· <b>J</b> -· <b>·j</b>	17	environmentally right. You said that
		18	Department of Environmental Protection are
19		19	sitting on the board to decide this permit.
20	0	20	You said that the zoning commission sat on the
21		21	board. Wildlife and Fisheries, nothing is
22	Because, see, I don't live down here, but I'm	22	mentioned of those doing anything about the
23	still a part of this. I live a little bit	23	fishery and the wildlife in the lake when it's
24	▲	24	finished. The environmental, forget it, they
25	F	25	
23	happens to ment happens to me whenever mere's	25	are totally out of sync. Now when you are
	Page 63		
	Page 62		Page 64
1	Page 62 a big rain.	1	-
12			building this thing, which is going to take
2	a big rain. MR. JERRY CAIN:	2	building this thing, which is going to take three years or four years, you are going to be
23	a big rain. MR. JERRY CAIN: Eugene Hawthorne. Ms. Vertie	2 3	building this thing, which is going to take three years or four years, you are going to be having large amount of trucks. There is going
2 3 4	a big rain. MR. JERRY CAIN: Eugene Hawthorne. Ms. Vertie Marie Bradley? Ms. Dorothy Wilson? Ms. Carla	2 3 4	building this thing, which is going to take three years or four years, you are going to be having large amount of trucks. There is going to be loud noises that is going to go above the
2 3 4 5	a big rain. MR. JERRY CAIN: Eugene Hawthorne. Ms. Vertie Marie Bradley? Ms. Dorothy Wilson? Ms. Carla Wilson? I said Carla, but it may be Carela	2 3 4 5	building this thing, which is going to take three years or four years, you are going to be having large amount of trucks. There is going to be loud noises that is going to go above the decibel, the allowable decibels for noise
2 3 4 5 6	a big rain. MR. JERRY CAIN: Eugene Hawthorne. Ms. Vertie Marie Bradley? Ms. Dorothy Wilson? Ms. Carla Wilson? I said Carla, but it may be Carela Wilson.	2 3 4 5 6	building this thing, which is going to take three years or four years, you are going to be having large amount of trucks. There is going to be loud noises that is going to go above the decibel, the allowable decibels for noise pollution definitely. Churches won't be able
2 3 4 5 6 7	a big rain. MR. JERRY CAIN: Eugene Hawthorne. Ms. Vertie Marie Bradley? Ms. Dorothy Wilson? Ms. Carla Wilson? I said Carla, but it may be Carela Wilson. CARELA WILSON:	2 3 4 5 6 7	building this thing, which is going to take three years or four years, you are going to be having large amount of trucks. There is going to be loud noises that is going to go above the decibel, the allowable decibels for noise pollution definitely. Churches won't be able to hold services, in your home you won't be
2 3 4 5 6 7 8	a big rain. MR. JERRY CAIN: Eugene Hawthorne. Ms. Vertie Marie Bradley? Ms. Dorothy Wilson? Ms. Carla Wilson? I said Carla, but it may be Carela Wilson. CARELA WILSON: My name is Carela Wilson, and	2 3 4 5 6 7 8	building this thing, which is going to take three years or four years, you are going to be having large amount of trucks. There is going to be loud noises that is going to go above the decibel, the allowable decibels for noise pollution definitely. Churches won't be able to hold services, in your home you won't be able to have conversations, then you end up
2 3 4 5 6 7 8 9	a big rain. MR. JERRY CAIN: Eugene Hawthorne. Ms. Vertie Marie Bradley? Ms. Dorothy Wilson? Ms. Carla Wilson? I said Carla, but it may be Carela Wilson. CARELA WILSON: My name is Carela Wilson, and I've been here in Gulfport ever since 1958 and	2 3 4 5 6 7	building this thing, which is going to take three years or four years, you are going to be having large amount of trucks. There is going to be loud noises that is going to go above the decibel, the allowable decibels for noise pollution definitely. Churches won't be able to hold services, in your home you won't be able to have conversations, then you end up
2 3 4 5 6 7 8	a big rain. MR. JERRY CAIN: Eugene Hawthorne. Ms. Vertie Marie Bradley? Ms. Dorothy Wilson? Ms. Carla Wilson? I said Carla, but it may be Carela Wilson. CARELA WILSON: My name is Carela Wilson, and	2 3 4 5 6 7 8	building this thing, which is going to take three years or four years, you are going to be having large amount of trucks. There is going to be loud noises that is going to go above the decibel, the allowable decibels for noise pollution definitely. Churches won't be able to hold services, in your home you won't be able to have conversations, then you end up with dust pollution. There is no way you are
2 3 4 5 6 7 8 9	a big rain. MR. JERRY CAIN: Eugene Hawthorne. Ms. Vertie Marie Bradley? Ms. Dorothy Wilson? Ms. Carla Wilson? I said Carla, but it may be Carela Wilson. CARELA WILSON: My name is Carela Wilson, and I've been here in Gulfport ever since 1958 and we have had floods. In our floods we lose	2 3 4 5 6 7 8 9 10	building this thing, which is going to take three years or four years, you are going to be having large amount of trucks. There is going to be loud noises that is going to go above the decibel, the allowable decibels for noise pollution definitely. Churches won't be able to hold services, in your home you won't be able to have conversations, then you end up with dust pollution. There is no way you are going to be able to in a dirt without on 400
2 3 4 5 6 7 8 9 10	a big rain. MR. JERRY CAIN: Eugene Hawthorne. Ms. Vertie Marie Bradley? Ms. Dorothy Wilson? Ms. Carla Wilson? I said Carla, but it may be Carela Wilson. CARELA WILSON: My name is Carela Wilson, and I've been here in Gulfport ever since 1958 and we have had floods. In our floods we lose things and when storms come we lose things.	2 3 4 5 6 7 8 9 10 11	building this thing, which is going to take three years or four years, you are going to be having large amount of trucks. There is going to be loud noises that is going to go above the decibel, the allowable decibels for noise pollution definitely. Churches won't be able to hold services, in your home you won't be able to have conversations, then you end up with dust pollution. There is no way you are going to be able to in a dirt without on 400 acres without the whole community is going to
2 3 4 5 6 7 8 9 10 11 12	a big rain. MR. JERRY CAIN: Eugene Hawthorne. Ms. Vertie Marie Bradley? Ms. Dorothy Wilson? Ms. Carla Wilson? I said Carla, but it may be Carela Wilson. CARELA WILSON: My name is Carela Wilson, and I've been here in Gulfport ever since 1958 and we have had floods. In our floods we lose things and when storms come we lose things. And now if this pond be built we sure enough	2 3 4 5 6 7 8 9 10 11 12	building this thing, which is going to take three years or four years, you are going to be having large amount of trucks. There is going to be loud noises that is going to go above the decibel, the allowable decibels for noise pollution definitely. Churches won't be able to hold services, in your home you won't be able to have conversations, then you end up with dust pollution. There is no way you are going to be able to in a dirt without on 400 acres without the whole community is going to be filled with dust. Everything is going to be
2 3 4 5 6 7 8 9 10 11 12 13	a big rain. MR. JERRY CAIN: Eugene Hawthorne. Ms. Vertie Marie Bradley? Ms. Dorothy Wilson? Ms. Carla Wilson? I said Carla, but it may be Carela Wilson. CARELA WILSON: My name is Carela Wilson, and I've been here in Gulfport ever since 1958 and we have had floods. In our floods we lose things and when storms come we lose things. And now if this pond be built we sure enough going to lose things. We're going to lose our	2 3 4 5 6 7 8 9 10 11 12 13	building this thing, which is going to take three years or four years, you are going to be having large amount of trucks. There is going to be loud noises that is going to go above the decibel, the allowable decibels for noise pollution definitely. Churches won't be able to hold services, in your home you won't be able to have conversations, then you end up with dust pollution. There is no way you are going to be able to in a dirt without on 400 acres without the whole community is going to be filled with dust. Everything is going to be covered with dust. Our cars are going to be
2 3 4 5 6 7 8 9 10 11 12 13 14	a big rain. MR. JERRY CAIN: Eugene Hawthorne. Ms. Vertie Marie Bradley? Ms. Dorothy Wilson? Ms. Carla Wilson? I said Carla, but it may be Carela Wilson. CARELA WILSON: My name is Carela Wilson, and I've been here in Gulfport ever since 1958 and we have had floods. In our floods we lose things and when storms come we lose things. And now if this pond be built we sure enough going to lose things. We're going to lose our children, and maybe some of us. See, it's	2 3 4 5 6 7 8 9 10 11 12 13 14	building this thing, which is going to take three years or four years, you are going to be having large amount of trucks. There is going to be loud noises that is going to go above the decibel, the allowable decibels for noise pollution definitely. Churches won't be able to hold services, in your home you won't be able to have conversations, then you end up with dust pollution. There is no way you are going to be able to in a dirt without on 400 acres without the whole community is going to be filled with dust. Everything is going to be covered with dust. Our cars are going to be covered with dust. Our cars are going to be
2 3 4 5 6 7 8 9 10 11 12 13 14 15	a big rain. MR. JERRY CAIN: Eugene Hawthorne. Ms. Vertie Marie Bradley? Ms. Dorothy Wilson? Ms. Carla Wilson? I said Carla, but it may be Carela Wilson. CARELA WILSON: My name is Carela Wilson, and I've been here in Gulfport ever since 1958 and we have had floods. In our floods we lose things and when storms come we lose things. And now if this pond be built we sure enough going to lose things. We're going to lose our children, and maybe some of us. See, it's danger. Main thing need building is some	2 3 4 5 6 7 8 9 10 11 12 13 14 15	building this thing, which is going to take three years or four years, you are going to be having large amount of trucks. There is going to be loud noises that is going to go above the decibel, the allowable decibels for noise pollution definitely. Churches won't be able to hold services, in your home you won't be able to have conversations, then you end up with dust pollution. There is no way you are going to be able to in a dirt without on 400 acres without the whole community is going to be filled with dust. Everything is going to be covered with dust. Our cars are going to be covered with dust. Our houses are going to be
2 3 4 5 6 7 8 9 10 11 12 13 14 15 16	a big rain. MR. JERRY CAIN: Eugene Hawthorne. Ms. Vertie Marie Bradley? Ms. Dorothy Wilson? Ms. Carla Wilson? I said Carla, but it may be Carela Wilson. CARELA WILSON: My name is Carela Wilson, and I've been here in Gulfport ever since 1958 and we have had floods. In our floods we lose things and when storms come we lose things. And now if this pond be built we sure enough going to lose things. We're going to lose our children, and maybe some of us. See, it's danger. Main thing need building is some churches to get people's souls saved to go to	2 3 4 5 6 7 8 9 10 11 12 13 14 15 16	building this thing, which is going to take three years or four years, you are going to be having large amount of trucks. There is going to be loud noises that is going to go above the decibel, the allowable decibels for noise pollution definitely. Churches won't be able to hold services, in your home you won't be able to have conversations, then you end up with dust pollution. There is no way you are going to be able to in a dirt without on 400 acres without the whole community is going to be filled with dust. Everything is going to be covered with dust. Our cars are going to be covered with dust. Our church is going to be covered with dust, we are going to be covered
2 3 4 5 6 7 8 9 10 11 12 13 14 15 16 17	a big rain. MR. JERRY CAIN: Eugene Hawthorne. Ms. Vertie Marie Bradley? Ms. Dorothy Wilson? Ms. Carla Wilson? I said Carla, but it may be Carela Wilson. CARELA WILSON: My name is Carela Wilson, and I've been here in Gulfport ever since 1958 and we have had floods. In our floods we lose things and when storms come we lose things. And now if this pond be built we sure enough going to lose things. We're going to lose our children, and maybe some of us. See, it's danger. Main thing need building is some churches to get people's souls saved to go to heaven. Do that. We will be pleased and God	2 3 4 5 6 7 8 9 10 11 12 13 14 15	building this thing, which is going to take three years or four years, you are going to be having large amount of trucks. There is going to be loud noises that is going to go above the decibel, the allowable decibels for noise pollution definitely. Churches won't be able to hold services, in your home you won't be able to have conversations, then you end up with dust pollution. There is no way you are going to be able to in a dirt without on 400 acres without the whole community is going to be filled with dust. Everything is going to be covered with dust. Our cars are going to be covered with dust. Our houses are going to be
2 3 4 5 6 7 8 9 10 11 12 13 14 15 16	a big rain. MR. JERRY CAIN: Eugene Hawthorne. Ms. Vertie Marie Bradley? Ms. Dorothy Wilson? Ms. Carla Wilson? I said Carla, but it may be Carela Wilson. CARELA WILSON: My name is Carela Wilson, and I've been here in Gulfport ever since 1958 and we have had floods. In our floods we lose things and when storms come we lose things. And now if this pond be built we sure enough going to lose things. We're going to lose our children, and maybe some of us. See, it's danger. Main thing need building is some churches to get people's souls saved to go to	2 3 4 5 6 7 8 9 10 11 12 13 14 15 16	building this thing, which is going to take three years or four years, you are going to be having large amount of trucks. There is going to be loud noises that is going to go above the decibel, the allowable decibels for noise pollution definitely. Churches won't be able to hold services, in your home you won't be able to have conversations, then you end up with dust pollution. There is no way you are going to be able to in a dirt without on 400 acres without the whole community is going to be filled with dust. Everything is going to be covered with dust. Our cars are going to be covered with dust. Our church is going to be covered with dust. Our church is going to be covered with dust, we are going to be covered with dust.
2 3 4 5 6 7 8 9 10 11 12 13 14 15 16 17 18	a big rain. MR. JERRY CAIN: Eugene Hawthorne. Ms. Vertie Marie Bradley? Ms. Dorothy Wilson? Ms. Carla Wilson? I said Carla, but it may be Carela Wilson. CARELA WILSON: My name is Carela Wilson, and I've been here in Gulfport ever since 1958 and we have had floods. In our floods we lose things and when storms come we lose things. And now if this pond be built we sure enough going to lose things. We're going to lose our children, and maybe some of us. See, it's danger. Main thing need building is some churches to get people's souls saved to go to heaven. Do that. We will be pleased and God at our side, not something here to take	2 3 4 5 6 7 8 9 10 11 12 13 14 15 16 17 18	building this thing, which is going to take three years or four years, you are going to be having large amount of trucks. There is going to be loud noises that is going to go above the decibel, the allowable decibels for noise pollution definitely. Churches won't be able to hold services, in your home you won't be able to have conversations, then you end up with dust pollution. There is no way you are going to be able to in a dirt without on 400 acres without the whole community is going to be filled with dust. Everything is going to be covered with dust. Our cars are going to be covered with dust. Our church is going to be covered with dust. Our church is going to be covered with dust. What about the people who has
2 3 4 5 6 7 8 9 10 11 12 13 14 15 16 17 18 19	a big rain. MR. JERRY CAIN: Eugene Hawthorne. Ms. Vertie Marie Bradley? Ms. Dorothy Wilson? Ms. Carla Wilson? I said Carla, but it may be Carela Wilson. CARELA WILSON: My name is Carela Wilson, and I've been here in Gulfport ever since 1958 and we have had floods. In our floods we lose things and when storms come we lose things. And now if this pond be built we sure enough going to lose things. We're going to lose our children, and maybe some of us. See, it's danger. Main thing need building is some churches to get people's souls saved to go to heaven. Do that. We will be pleased and God at our side, not something here to take people's lives. And if someone be took, won't	2 3 4 5 6 7 8 9 10 11 12 13 14 15 16 17 18 19	building this thing, which is going to take three years or four years, you are going to be having large amount of trucks. There is going to be loud noises that is going to go above the decibel, the allowable decibels for noise pollution definitely. Churches won't be able to hold services, in your home you won't be able to have conversations, then you end up with dust pollution. There is no way you are going to be able to in a dirt without on 400 acres without the whole community is going to be filled with dust. Everything is going to be covered with dust. Our cars are going to be covered with dust. Our church is going to be covered with dust. Our church is going to be covered with dust. What about the people who has different respiratory problems. There are lot
2 3 4 5 6 7 8 9 10 11 12 13 14 15 16 17 18 19 20	a big rain. MR. JERRY CAIN: Eugene Hawthorne. Ms. Vertie Marie Bradley? Ms. Dorothy Wilson? Ms. Carla Wilson? I said Carla, but it may be Carela Wilson. CARELA WILSON: My name is Carela Wilson, and I've been here in Gulfport ever since 1958 and we have had floods. In our floods we lose things and when storms come we lose things. And now if this pond be built we sure enough going to lose things. We're going to lose our children, and maybe some of us. See, it's danger. Main thing need building is some churches to get people's souls saved to go to heaven. Do that. We will be pleased and God at our side, not something here to take people's lives. And if someone be took, won't even be have time to look up to God ask God	2 3 4 5 6 7 8 9 10 11 12 13 14 15 16 17 18 19 20	building this thing, which is going to take three years or four years, you are going to be having large amount of trucks. There is going to be loud noises that is going to go above the decibel, the allowable decibels for noise pollution definitely. Churches won't be able to hold services, in your home you won't be able to have conversations, then you end up with dust pollution. There is no way you are going to be able to in a dirt without on 400 acres without the whole community is going to be filled with dust. Everything is going to be covered with dust. Our cars are going to be covered with dust. Our church is going to be covered with dust. Our church is going to be covered with dust. What about the people who has different respiratory problems. There are lot of people with respiratory problems has to be
2 3 4 5 6 7 8 9 10 11 12 13 14 15 16 17 18 19 20 21	a big rain. MR. JERRY CAIN: Eugene Hawthorne. Ms. Vertie Marie Bradley? Ms. Dorothy Wilson? Ms. Carla Wilson? I said Carla, but it may be Carela Wilson. CARELA WILSON: My name is Carela Wilson, and I've been here in Gulfport ever since 1958 and we have had floods. In our floods we lose things and when storms come we lose things. And now if this pond be built we sure enough going to lose things. We're going to lose our children, and maybe some of us. See, it's danger. Main thing need building is some churches to get people's souls saved to go to heaven. Do that. We will be pleased and God at our side, not something here to take people's lives. And if someone be took, won't even be have time to look up to God ask God forgiveness. The children won't live to ask	2 3 4 5 6 7 8 9 10 11 12 13 14 15 16 17 18 19 20 21	building this thing, which is going to take three years or four years, you are going to be having large amount of trucks. There is going to be loud noises that is going to go above the decibel, the allowable decibels for noise pollution definitely. Churches won't be able to hold services, in your home you won't be able to have conversations, then you end up with dust pollution. There is no way you are going to be able to in a dirt without on 400 acres without the whole community is going to be filled with dust. Everything is going to be covered with dust. Our cars are going to be covered with dust. Our church is going to be covered with dust. Our church is going to be covered with dust, we are going to be covered with dust. What about the people who has different respiratory problems. There are lot of people with respiratory problems has to be considered. Then the next thing is you are
2 3 4 5 6 7 8 9 10 11 12 13 14 15 16 17 18 19 20 21 22	a big rain. MR. JERRY CAIN: Eugene Hawthorne. Ms. Vertie Marie Bradley? Ms. Dorothy Wilson? Ms. Carla Wilson? I said Carla, but it may be Carela Wilson. CARELA WILSON: My name is Carela Wilson, and I've been here in Gulfport ever since 1958 and we have had floods. In our floods we lose things and when storms come we lose things. And now if this pond be built we sure enough going to lose things. We're going to lose our children, and maybe some of us. See, it's danger. Main thing need building is some churches to get people's souls saved to go to heaven. Do that. We will be pleased and God at our side, not something here to take people's lives. And if someone be took, won't even be have time to look up to God ask God forgiveness. The children won't live to ask God for forgiveness to go to heaven. That's	2 3 4 5 6 7 8 9 10 11 12 13 14 15 16 17 18 19 20 21 22	building this thing, which is going to take three years or four years, you are going to be having large amount of trucks. There is going to be loud noises that is going to go above the decibel, the allowable decibels for noise pollution definitely. Churches won't be able to hold services, in your home you won't be able to have conversations, then you end up with dust pollution. There is no way you are going to be able to in a dirt without on 400 acres without the whole community is going to be filled with dust. Everything is going to be covered with dust. Our cars are going to be covered with dust. Our church is going to be covered with dust. Our church is going to be covered with dust, we are going to be covered with dust. What about the people who has different respiratory problems. There are lot of people with respiratory problems has to be considered. Then the next thing is you are going to put you have water. A large body
2 3 4 5 6 7 8 9 10 11 12 13 14 15 16 17 18 19 20 21 22 23	a big rain. MR. JERRY CAIN: Eugene Hawthorne. Ms. Vertie Marie Bradley? Ms. Dorothy Wilson? Ms. Carla Wilson? I said Carla, but it may be Carela Wilson. CARELA WILSON: My name is Carela Wilson, and I've been here in Gulfport ever since 1958 and we have had floods. In our floods we lose things and when storms come we lose things. And now if this pond be built we sure enough going to lose things. We're going to lose our children, and maybe some of us. See, it's danger. Main thing need building is some churches to get people's souls saved to go to heaven. Do that. We will be pleased and God at our side, not something here to take people's lives. And if someone be took, won't even be have time to look up to God ask God forgiveness. The children won't live to ask God for forgiveness to go to heaven. That's what needs to be, is churches. Go around	2 3 4 5 6 7 8 9 10 11 12 13 14 15 16 17 18 19 20 21 22 23	building this thing, which is going to take three years or four years, you are going to be having large amount of trucks. There is going to be loud noises that is going to go above the decibel, the allowable decibels for noise pollution definitely. Churches won't be able to hold services, in your home you won't be able to have conversations, then you end up with dust pollution. There is no way you are going to be able to in a dirt without on 400 acres without the whole community is going to be filled with dust. Everything is going to be covered with dust. Our cars are going to be covered with dust. Our houses are going to be covered with dust. Our church is going to be covered with dust, we are going to be covered with dust. What about the people who has different respiratory problems. There are lot of people with respiratory problems has to be considered. Then the next thing is you are going to put you have water. A large body of water settling, settling, it breed on
2 3 4 5 6 7 8 9 10 11 12 13 14 15 16 17 18 19 20 21 22 23 24	a big rain. MR. JERRY CAIN: Eugene Hawthorne. Ms. Vertie Marie Bradley? Ms. Dorothy Wilson? Ms. Carla Wilson? I said Carla, but it may be Carela Wilson. CARELA WILSON: My name is Carela Wilson, and I've been here in Gulfport ever since 1958 and we have had floods. In our floods we lose things and when storms come we lose things. And now if this pond be built we sure enough going to lose things. We're going to lose our children, and maybe some of us. See, it's danger. Main thing need building is some churches to get people's souls saved to go to heaven. Do that. We will be pleased and God at our side, not something here to take people's lives. And if someone be took, won't even be have time to look up to God ask God forgiveness. The children won't live to ask God for forgiveness to go to heaven. That's what needs to be, is churches. Go around getting souls saved. He will be pleased in	2 3 4 5 6 7 8 9 10 11 12 13 14 15 16 17 18 19 20 21 22 23 24	building this thing, which is going to take three years or four years, you are going to be having large amount of trucks. There is going to be loud noises that is going to go above the decibel, the allowable decibels for noise pollution definitely. Churches won't be able to hold services, in your home you won't be able to have conversations, then you end up with dust pollution. There is no way you are going to be able to in a dirt without on 400 acres without the whole community is going to be filled with dust. Everything is going to be covered with dust. Our cars are going to be covered with dust. Our church is going to be covered with dust. Our church is going to be covered with dust, we are going to be covered with dust. What about the people who has different respiratory problems. There are lot of people with respiratory problems has to be considered. Then the next thing is you are going to put you have water. A large body
2 3 4 5 6 7 8 9 10 11 12 13 14 15 16 17 18 19 20 21 22 23	a big rain. MR. JERRY CAIN: Eugene Hawthorne. Ms. Vertie Marie Bradley? Ms. Dorothy Wilson? Ms. Carla Wilson? I said Carla, but it may be Carela Wilson. CARELA WILSON: My name is Carela Wilson, and I've been here in Gulfport ever since 1958 and we have had floods. In our floods we lose things and when storms come we lose things. And now if this pond be built we sure enough going to lose things. We're going to lose our children, and maybe some of us. See, it's danger. Main thing need building is some churches to get people's souls saved to go to heaven. Do that. We will be pleased and God at our side, not something here to take people's lives. And if someone be took, won't even be have time to look up to God ask God forgiveness. The children won't live to ask God for forgiveness to go to heaven. That's what needs to be, is churches. Go around	2 3 4 5 6 7 8 9 10 11 12 13 14 15 16 17 18 19 20 21 22 23	building this thing, which is going to take three years or four years, you are going to be having large amount of trucks. There is going to be loud noises that is going to go above the decibel, the allowable decibels for noise pollution definitely. Churches won't be able to hold services, in your home you won't be able to have conversations, then you end up with dust pollution. There is no way you are going to be able to in a dirt without on 400 acres without the whole community is going to be filled with dust. Everything is going to be covered with dust. Our cars are going to be covered with dust. Our houses are going to be covered with dust. Our church is going to be covered with dust, we are going to be covered with dust. What about the people who has different respiratory problems. There are lot of people with respiratory problems has to be considered. Then the next thing is you are going to put you have water. A large body of water settling, settling, it breed on

# 16 (Pages 61 to 64)

1	Page 65		Dage 67
1	-		Page 67
1 2	algae, all these different things form into the		water when the rain comes or something, even
2	water. It creates a it changes the environmental imbalance in the area, not only	2	though you build an embankment, that water
3 4	water area, but around the area. All of that	3	rises, erodes all the side of the embankment.
4 5	changes. Now during our salvation, during the	4	The next thing you know our house won't be
6	working period, water is going to be drained	5	flooded, they will be washed away. I'm
7	off to where that's going to the different	0	speaking as a civil engineer who knows what I'm
8	areas. Now when this water drains, yes, there	8	talking about, and environmental concerns. And
9	is one main tributary that's running, but there		we got to he has left, he has raised a
10	are side streams. These side streams, they are	10	concern of sediments in the water. When you build the lake after you have built this thing
11	settling holes, breeding holes for mosquitos,	11	build the lake after you have built this thing and you have it, all the water settles on the
12	not only mosquitos, but snakes, all these	12	bottom. There are sediments settled inside,
13	different things have to be taken into	12	all the dirt and thing that comes and settles
14	consideration in granting a permit to do such a	14	on the bottom of that. There is a lot of dirty
15	work. You have allowed this is a	15	water that settles there, but you have to give
16	residential area close to one of our main	16	that water enough time to settle itself so that
17	highway, our main thoroughfare, which is 49. 49	17	the clearer water can drain off.
18	on the highway map is listed as a main highway.	18	Now, is there any allowance made
19	It's not a small highway. It goes right	19	for these things? There are no allowance made
20	through town. And you have a large body of	20	for these things. So I would say emphatically,
21	water sitting with no protection whatsoever.	21	it does not meet the environmental quality,
22	You are just creating danger. You have school	22	wildlife and fisheries haven't explained
23	areas, we have the children around, and you	23	themselves as to what they're going to do.
24	have not given us anything concrete, concrete	24	Are they going to put some fish in there? Are
25	as to when you are through doing your work with	25	they going to do different things to keep the
		<b>├</b> ───	
	Page 66		Page 68
1	this large body of water sitting here. Now,	1	
2	this large body of water sitting here. Now, you supposed to have fenced this water as when	1 2	Page 68 water to keep the PH of the water quality okay? That even if we want to fish there we
2 3	this large body of water sitting here. Now, you supposed to have fenced this water as when they build lakes, you know, they build the		water to keep the PH of the water quality
2 3 4	this large body of water sitting here. Now, you supposed to have fenced this water as when they build lakes, you know, they build the dams, they put the big large fences around	2 3 4	water to keep the PH of the water quality okay? That even if we want to fish there we can? It's not addressed. So all we are left with at the end of beside the horror during
2 3 4 5	this large body of water sitting here. Now, you supposed to have fenced this water as when they build lakes, you know, they build the dams, they put the big large fences around these dams, they have security protection, we	2 3 4 5	water to keep the PH of the water quality okay? That even if we want to fish there we can? It's not addressed. So all we are left with at the end of beside the horror during construction, because during construction is
2 3 4 5 6	this large body of water sitting here. Now, you supposed to have fenced this water as when they build lakes, you know, they build the dams, they put the big large fences around these dams, they have security protection, we wouldn't have any of that. It would be a large	2 3 4 5 6	water to keep the PH of the water quality okay? That even if we want to fish there we can? It's not addressed. So all we are left with at the end of beside the horror during construction, because during construction is going to be a nightmare, then we have small
2 3 4 5 6 7	this large body of water sitting here. Now, you supposed to have fenced this water as when they build lakes, you know, they build the dams, they put the big large fences around these dams, they have security protection, we wouldn't have any of that. It would be a large a big hole sitting there. The bank of this	2 3 4 5 6 7	water to keep the PH of the water quality okay? That even if we want to fish there we can? It's not addressed. So all we are left with at the end of beside the horror during construction, because during construction is going to be a nightmare, then we have small shops. The small shops in the area usually
2 3 4 5 6 7 8	this large body of water sitting here. Now, you supposed to have fenced this water as when they build lakes, you know, they build the dams, they put the big large fences around these dams, they have security protection, we wouldn't have any of that. It would be a large a big hole sitting there. The bank of this you say you are going to build it and you are	2 3 4 5 6 7 8	water to keep the PH of the water quality okay? That even if we want to fish there we can? It's not addressed. So all we are left with at the end of beside the horror during construction, because during construction is going to be a nightmare, then we have small shops. The small shops in the area usually during construction, they lose customers and
2 3 4 5 6 7 8 9	this large body of water sitting here. Now, you supposed to have fenced this water as when they build lakes, you know, they build the dams, they put the big large fences around these dams, they have security protection, we wouldn't have any of that. It would be a large a big hole sitting there. The bank of this you say you are going to build it and you are going to slope the bank, you may put some	2 3 4 5 6 7 8 9	water to keep the PH of the water quality okay? That even if we want to fish there we can? It's not addressed. So all we are left with at the end of beside the horror during construction, because during construction is going to be a nightmare, then we have small shops. The small shops in the area usually during construction, they lose customers and have to be closed. These are our these are
2 3 4 5 6 7 8 9 10	this large body of water sitting here. Now, you supposed to have fenced this water as when they build lakes, you know, they build the dams, they put the big large fences around these dams, they have security protection, we wouldn't have any of that. It would be a large a big hole sitting there. The bank of this you say you are going to build it and you are going to slope the bank, you may put some landscaping. After a while erosion takes	2 3 4 5 6 7 8 9 10	water to keep the PH of the water quality okay? That even if we want to fish there we can? It's not addressed. So all we are left with at the end of beside the horror during construction, because during construction is going to be a nightmare, then we have small shops. The small shops in the area usually during construction, they lose customers and have to be closed. These are our these are us trying to make a living. We lost a living.
2 3 4 5 6 7 8 9 10 11	this large body of water sitting here. Now, you supposed to have fenced this water as when they build lakes, you know, they build the dams, they put the big large fences around these dams, they have security protection, we wouldn't have any of that. It would be a large a big hole sitting there. The bank of this you say you are going to build it and you are going to slope the bank, you may put some landscaping. After a while erosion takes place. If you go to walk on that walkway that	2 3 4 5 6 7 8 9 10 11	water to keep the PH of the water quality okay? That even if we want to fish there we can? It's not addressed. So all we are left with at the end of beside the horror during construction, because during construction is going to be a nightmare, then we have small shops. The small shops in the area usually during construction, they lose customers and have to be closed. These are our these are us trying to make a living. We lost a living. So these are some of the concerns we have. We
2 3 4 5 6 7 8 9 10 11 12	this large body of water sitting here. Now, you supposed to have fenced this water as when they build lakes, you know, they build the dams, they put the big large fences around these dams, they have security protection, we wouldn't have any of that. It would be a large a big hole sitting there. The bank of this you say you are going to build it and you are going to slope the bank, you may put some landscaping. After a while erosion takes place. If you go to walk on that walkway that they put around the edges of that lake, not	2 3 4 5 6 7 8 9 10 11 12	water to keep the PH of the water quality okay? That even if we want to fish there we can? It's not addressed. So all we are left with at the end of beside the horror during construction, because during construction is going to be a nightmare, then we have small shops. The small shops in the area usually during construction, they lose customers and have to be closed. These are our these are us trying to make a living. We lost a living. So these are some of the concerns we have. We do not want that horrendous thing in our
2 3 4 5 6 7 8 9 10 11 12 13	this large body of water sitting here. Now, you supposed to have fenced this water as when they build lakes, you know, they build the dams, they put the big large fences around these dams, they have security protection, we wouldn't have any of that. It would be a large a big hole sitting there. The bank of this you say you are going to build it and you are going to slope the bank, you may put some landscaping. After a while erosion takes place. If you go to walk on that walkway that they put around the edges of that lake, not only the children slipping, but maybe I may	2 3 4 5 6 7 8 9 10 11 12 13	water to keep the PH of the water quality okay? That even if we want to fish there we can? It's not addressed. So all we are left with at the end of beside the horror during construction, because during construction is going to be a nightmare, then we have small shops. The small shops in the area usually during construction, they lose customers and have to be closed. These are our these are us trying to make a living. We lost a living. So these are some of the concerns we have. We do not want that horrendous thing in our community.
2 3 4 5 6 7 8 9 10 11 12 13 14	this large body of water sitting here. Now, you supposed to have fenced this water as when they build lakes, you know, they build the dams, they put the big large fences around these dams, they have security protection, we wouldn't have any of that. It would be a large a big hole sitting there. The bank of this you say you are going to build it and you are going to slope the bank, you may put some landscaping. After a while erosion takes place. If you go to walk on that walkway that they put around the edges of that lake, not only the children slipping, but maybe I may slip into there. I may tend to walk on there	2 3 4 5 6 7 8 9 10 11 12 13 14	water to keep the PH of the water quality okay? That even if we want to fish there we can? It's not addressed. So all we are left with at the end of beside the horror during construction, because during construction is going to be a nightmare, then we have small shops. The small shops in the area usually during construction, they lose customers and have to be closed. These are our these are us trying to make a living. We lost a living. So these are some of the concerns we have. We do not want that horrendous thing in our community. MR. JERRY CAIN:
2 3 4 5 6 7 8 9 10 11 12 13 14 15	this large body of water sitting here. Now, you supposed to have fenced this water as when they build lakes, you know, they build the dams, they put the big large fences around these dams, they have security protection, we wouldn't have any of that. It would be a large a big hole sitting there. The bank of this you say you are going to build it and you are going to slope the bank, you may put some landscaping. After a while erosion takes place. If you go to walk on that walkway that they put around the edges of that lake, not only the children slipping, but maybe I may slip into there. I may tend to walk on there or walk there and I may slip into that lake.	2 3 4 5 6 7 8 9 10 11 12 13 14 15	water to keep the PH of the water quality okay? That even if we want to fish there we can? It's not addressed. So all we are left with at the end of beside the horror during construction, because during construction is going to be a nightmare, then we have small shops. The small shops in the area usually during construction, they lose customers and have to be closed. These are our these are us trying to make a living. We lost a living. So these are some of the concerns we have. We do not want that horrendous thing in our community. MR. JERRY CAIN: Dale McShawn?
2 3 4 5 6 7 8 9 10 11 12 13 14 15 16	this large body of water sitting here. Now, you supposed to have fenced this water as when they build lakes, you know, they build the dams, they put the big large fences around these dams, they have security protection, we wouldn't have any of that. It would be a large a big hole sitting there. The bank of this you say you are going to build it and you are going to slope the bank, you may put some landscaping. After a while erosion takes place. If you go to walk on that walkway that they put around the edges of that lake, not only the children slipping, but maybe I may slip into there. I may tend to walk on there or walk there and I may slip into that lake. That's one too many.	2 3 4 5 6 7 8 9 10 11 12 13 14 15 16	water to keep the PH of the water quality okay? That even if we want to fish there we can? It's not addressed. So all we are left with at the end of beside the horror during construction, because during construction is going to be a nightmare, then we have small shops. The small shops in the area usually during construction, they lose customers and have to be closed. These are our these are us trying to make a living. We lost a living. So these are some of the concerns we have. We do not want that horrendous thing in our community. MR. JERRY CAIN: Dale McShawn? DALE McGEE:
2 3 4 5 6 7 8 9 10 11 12 13 14 15 16 17	this large body of water sitting here. Now, you supposed to have fenced this water as when they build lakes, you know, they build the dams, they put the big large fences around these dams, they have security protection, we wouldn't have any of that. It would be a large a big hole sitting there. The bank of this you say you are going to build it and you are going to slope the bank, you may put some landscaping. After a while erosion takes place. If you go to walk on that walkway that they put around the edges of that lake, not only the children slipping, but maybe I may slip into there. I may tend to walk on there or walk there and I may slip into that lake. That's one too many. The other problem that I have,	2 3 4 5 6 7 8 9 10 11 12 13 14 15 16 17	water to keep the PH of the water quality okay? That even if we want to fish there we can? It's not addressed. So all we are left with at the end of beside the horror during construction, because during construction is going to be a nightmare, then we have small shops. The small shops in the area usually during construction, they lose customers and have to be closed. These are our these are us trying to make a living. We lost a living. So these are some of the concerns we have. We do not want that horrendous thing in our community. MR. JERRY CAIN: Dale McShawn? DALE McGEE: McGhee.
2 3 4 5 6 7 8 9 10 11 12 13 14 15 16 17 18	this large body of water sitting here. Now, you supposed to have fenced this water as when they build lakes, you know, they build the dams, they put the big large fences around these dams, they have security protection, we wouldn't have any of that. It would be a large a big hole sitting there. The bank of this you say you are going to build it and you are going to slope the bank, you may put some landscaping. After a while erosion takes place. If you go to walk on that walkway that they put around the edges of that lake, not only the children slipping, but maybe I may slip into there. I may tend to walk on there or walk there and I may slip into that lake. That's one too many. The other problem that I have, the other concern I have is the flooding. This	2 3 4 5 6 7 8 9 10 11 12 13 14 15 16 17 18	water to keep the PH of the water quality okay? That even if we want to fish there we can? It's not addressed. So all we are left with at the end of beside the horror during construction, because during construction is going to be a nightmare, then we have small shops. The small shops in the area usually during construction, they lose customers and have to be closed. These are our these are us trying to make a living. We lost a living. So these are some of the concerns we have. We do not want that horrendous thing in our community. MR. JERRY CAIN: Dale McShawn? DALE McGEE: McGhee. MR. JERRY CAIN:
2 3 4 5 6 7 8 9 10 11 12 13 14 15 16 17 18 19	this large body of water sitting here. Now, you supposed to have fenced this water as when they build lakes, you know, they build the dams, they put the big large fences around these dams, they have security protection, we wouldn't have any of that. It would be a large a big hole sitting there. The bank of this you say you are going to build it and you are going to slope the bank, you may put some landscaping. After a while erosion takes place. If you go to walk on that walkway that they put around the edges of that lake, not only the children slipping, but maybe I may slip into there. I may tend to walk on there or walk there and I may slip into that lake. That's one too many. The other problem that I have, the other concern I have is the flooding. This area floods. Two years ago we were going to	2 3 4 5 6 7 8 9 10 11 12 13 14 15 16 17 18 19	<ul> <li>water to keep the PH of the water quality okay? That even if we want to fish there we can? It's not addressed. So all we are left with at the end of beside the horror during construction, because during construction is going to be a nightmare, then we have small shops. The small shops in the area usually during construction, they lose customers and have to be closed. These are our these are us trying to make a living. We lost a living. So these are some of the concerns we have. We do not want that horrendous thing in our community.</li> <li>MR. JERRY CAIN: Dale McShawn?</li> <li>DALE McGEE: McGhee.</li> <li>MR. JERRY CAIN: I'm sorry. Yes, sir, Mr. McGhee.</li> </ul>
2 3 4 5 6 7 8 9 10 11 12 13 14 15 16 17 18 19 20	this large body of water sitting here. Now, you supposed to have fenced this water as when they build lakes, you know, they build the dams, they put the big large fences around these dams, they have security protection, we wouldn't have any of that. It would be a large a big hole sitting there. The bank of this you say you are going to build it and you are going to slope the bank, you may put some landscaping. After a while erosion takes place. If you go to walk on that walkway that they put around the edges of that lake, not only the children slipping, but maybe I may slip into there. I may tend to walk on there or walk there and I may slip into that lake. That's one too many. The other problem that I have, the other concern I have is the flooding. This area floods. Two years ago we were going to have the Baptist Seminary Conference here at	2 3 4 5 6 7 8 9 10 11 12 13 14 15 16 17 18 19 20	<ul> <li>water to keep the PH of the water quality okay? That even if we want to fish there we can? It's not addressed. So all we are left with at the end of beside the horror during construction, because during construction is going to be a nightmare, then we have small shops. The small shops in the area usually during construction, they lose customers and have to be closed. These are our these are us trying to make a living. We lost a living. So these are some of the concerns we have. We do not want that horrendous thing in our community.</li> <li>MR. JERRY CAIN: Dale McShawn?</li> <li>DALE McGEE: McGhee.</li> <li>MR. JERRY CAIN: I'm sorry. Yes, sir, Mr. McGhee.</li> <li>DALE McGHEE:</li> </ul>
2 3 4 5 6 7 8 9 10 11 12 13 14 15 16 17 18 19	this large body of water sitting here. Now, you supposed to have fenced this water as when they build lakes, you know, they build the dams, they put the big large fences around these dams, they have security protection, we wouldn't have any of that. It would be a large a big hole sitting there. The bank of this you say you are going to build it and you are going to slope the bank, you may put some landscaping. After a while erosion takes place. If you go to walk on that walkway that they put around the edges of that lake, not only the children slipping, but maybe I may slip into there. I may tend to walk on there or walk there and I may slip into that lake. That's one too many. The other problem that I have, the other concern I have is the flooding. This area floods. Two years ago we were going to have the Baptist Seminary Conference here at St. Johns. We couldn't have it that same year.	2 3 4 5 6 7 8 9 10 11 12 13 14 15 16 17 18 19 20 21	<ul> <li>water to keep the PH of the water quality okay? That even if we want to fish there we can? It's not addressed. So all we are left with at the end of beside the horror during construction, because during construction is going to be a nightmare, then we have small shops. The small shops in the area usually during construction, they lose customers and have to be closed. These are our these are us trying to make a living. We lost a living. So these are some of the concerns we have. We do not want that horrendous thing in our community.</li> <li>MR. JERRY CAIN: Dale McShawn?</li> <li>DALE McGEE: McGhee.</li> <li>MR. JERRY CAIN: I'm sorry. Yes, sir, Mr. McGhee.</li> <li>DALE McGHEE: You made the statement earlier</li> </ul>
2 3 4 5 6 7 8 9 10 11 12 13 14 15 16 17 18 19 20 21	this large body of water sitting here. Now, you supposed to have fenced this water as when they build lakes, you know, they build the dams, they put the big large fences around these dams, they have security protection, we wouldn't have any of that. It would be a large a big hole sitting there. The bank of this you say you are going to build it and you are going to slope the bank, you may put some landscaping. After a while erosion takes place. If you go to walk on that walkway that they put around the edges of that lake, not only the children slipping, but maybe I may slip into there. I may tend to walk on there or walk there and I may slip into that lake. That's one too many. The other problem that I have, the other concern I have is the flooding. This area floods. Two years ago we were going to have the Baptist Seminary Conference here at St. Johns. We couldn't have it that same year. It was no major rain, it was just a little	2 3 4 5 6 7 8 9 10 11 12 13 14 15 16 17 18 19 20	<ul> <li>water to keep the PH of the water quality okay? That even if we want to fish there we can? It's not addressed. So all we are left with at the end of beside the horror during construction, because during construction is going to be a nightmare, then we have small shops. The small shops in the area usually during construction, they lose customers and have to be closed. These are our these are us trying to make a living. We lost a living. So these are some of the concerns we have. We do not want that horrendous thing in our community.</li> <li>MR. JERRY CAIN: Dale McShawn?</li> <li>DALE McGEE: McGhee.</li> <li>MR. JERRY CAIN: I'm sorry. Yes, sir, Mr. McGhee.</li> <li>DALE McGHEE: You made the statement earlier</li> <li>that you were not an opponent or proponent of</li> </ul>
2 3 4 5 6 7 8 9 10 11 12 13 14 15 16 17 18 19 20 21 22	this large body of water sitting here. Now, you supposed to have fenced this water as when they build lakes, you know, they build the dams, they put the big large fences around these dams, they have security protection, we wouldn't have any of that. It would be a large a big hole sitting there. The bank of this you say you are going to build it and you are going to slope the bank, you may put some landscaping. After a while erosion takes place. If you go to walk on that walkway that they put around the edges of that lake, not only the children slipping, but maybe I may slip into there. I may tend to walk on there or walk there and I may slip into that lake. That's one too many. The other problem that I have, the other concern I have is the flooding. This area floods. Two years ago we were going to have the Baptist Seminary Conference here at St. Johns. We couldn't have it that same year. It was no major rain, it was just a little storm. We couldn't have it, the place was	2 3 4 5 6 7 8 9 10 11 12 13 14 15 16 17 18 19 20 21 22	<ul> <li>water to keep the PH of the water quality okay? That even if we want to fish there we can? It's not addressed. So all we are left with at the end of beside the horror during construction, because during construction is going to be a nightmare, then we have small shops. The small shops in the area usually during construction, they lose customers and have to be closed. These are our these are us trying to make a living. We lost a living. So these are some of the concerns we have. We do not want that horrendous thing in our community.</li> <li>MR JERRY CAIN: Dale McShawn?</li> <li>DALE McGEE: McGhee.</li> <li>MR. JERRY CAIN: I'm sorry. Yes, sir, Mr. McGhee.</li> <li>DALE McGHEE: You made the statement earlier</li> <li>that you were not an opponent or proponent of this project, but you do have a responsibility.</li> </ul>
2 3 4 5 6 7 8 9 10 11 12 13 14 15 16 17 18 19 20 21 22 23	this large body of water sitting here. Now, you supposed to have fenced this water as when they build lakes, you know, they build the dams, they put the big large fences around these dams, they have security protection, we wouldn't have any of that. It would be a large a big hole sitting there. The bank of this you say you are going to build it and you are going to slope the bank, you may put some landscaping. After a while erosion takes place. If you go to walk on that walkway that they put around the edges of that lake, not only the children slipping, but maybe I may slip into there. I may tend to walk on there or walk there and I may slip into that lake. That's one too many. The other problem that I have, the other concern I have is the flooding. This area floods. Two years ago we were going to have the Baptist Seminary Conference here at St. Johns. We couldn't have it that same year. It was no major rain, it was just a little	2 3 4 5 6 7 8 9 10 11 12 13 14 15 16 17 18 19 20 21 22 23	<ul> <li>water to keep the PH of the water quality okay? That even if we want to fish there we can? It's not addressed. So all we are left with at the end of beside the horror during construction, because during construction is going to be a nightmare, then we have small shops. The small shops in the area usually during construction, they lose customers and have to be closed. These are our these are us trying to make a living. We lost a living. So these are some of the concerns we have. We do not want that horrendous thing in our community.</li> <li>MR. JERRY CAIN: Dale McShawn?</li> <li>DALE McGEE: McGhee.</li> <li>MR. JERRY CAIN: I'm sorry. Yes, sir, Mr. McGhee.</li> <li>DALE McGHEE: You made the statement earlier that you were not an opponent or proponent of</li> </ul>

	Page 69		Page 71
1 2 3 4 5 6 7 8 9 10 11 12 13 14 15 16 17 18 19 20 21 22 23 24 25	mission statement reads like this. The mission of the Mississippi Department of Environmental Quality is to safeguard the health, safety, and welfare of present and future generations of Mississippians by conserving and improving our environment and in fostering wise, wise economic growth through focused research and responsible regulation. That is your statement. I grew up in Meadowpark just southeast of here as a child. There is not a person or an engineer in this room that knows these ditches better than I do. I caught crawfish, minnows, and tadpoles out of these ditches. But one thing that I can remember as a child, that any time that it rained, it would always flood, even today. Now, my environmental question to you is this, on the southeast portion of Mr. Fore's property, looking south towards 30th Avenue, can you tell me the elevation from his property to the average elevation of Meadowpark elevation? MR. JERRY CAIN: I can't.	1 2 3 4 5 6 7 8 9 10 11 12 13 14 15 16 17 18 19 20 21 22 23 24 25	unwanted act against people who have spoke against this hazard that you all are about to make a decision. It's very important, the ones we speaking to here, even though the board is not here. It's very important you take this information back to them in the same way that it have been given to you, because if they make any other decision besides deny this permit, they are immoral, they are wrong, and there is no justice and no cause. MR. JERRY CAIN: Mr. Joshua Anderson. Joshua Anderson. Mr. Mark Lee. MARK LEE: Good evening. My name is Mark Lee and I'm a resident here in the City of Gulfport, and I'm also a member of the Anointed Temple Church of God located right down the street here on behind the trucking company. We are very concerned about this particular project that is being taking place in our city. And our residents have already been spoken and they've been said many, many times here tonight, the reason we don't want this project in our community. My question to the board is,
	Page 70		Page 72
1	DALE McGHEE:		why from time to time you continuously come
2	DALE McGHEE: The reason I ask that question is	2	why from time to time you continuously come into the black folks' community and bring
	DALE McGHEE: The reason I ask that question is if there is a torrential rain, the worst case		why from time to time you continuously come into the black folks' community and bring problems?
2 3 4 5	DALE McGHEE: The reason I ask that question is if there is a torrential rain, the worst case scenario, what is going to happen to that water? It is going to run downhill, downhill	2 3 4 5	why from time to time you continuously come into the black folks' community and bring
2 3 4 5 6	DALE McGHEE: The reason I ask that question is if there is a torrential rain, the worst case scenario, what is going to happen to that water? It is going to run downhill, downhill to where, Meadowpark. That is a question I	2 3 4 5 6	why from time to time you continuously come into the black folks' community and bring problems? MR. JERRY CAIN: Mr. William Young. Mr. Young. WILLIAM YOUNG:
2 3 4 5 6 7	DALE McGHEE: The reason I ask that question is if there is a torrential rain, the worst case scenario, what is going to happen to that water? It is going to run downhill, downhill to where, Meadowpark. That is a question I would like you to address. Thank you.	2 3 4 5 6 7	why from time to time you continuously come into the black folks' community and bring problems? MR. JERRY CAIN: Mr. William Young. Mr. Young.
2 3 4 5 6 7 8	DALE McGHEE: The reason I ask that question is if there is a torrential rain, the worst case scenario, what is going to happen to that water? It is going to run downhill, downhill to where, Meadowpark. That is a question I would like you to address. Thank you. MR. JERRY CAIN:	2 3 4 5 6 7 8	why from time to time you continuously come into the black folks' community and bring problems? MR. JERRY CAIN: Mr. William Young. Mr. Young. WILLIAM YOUNG: I yield. I yield my time, that's my pastor over there to speak.
2 3 4 5 6 7 8 9	DALE McGHEE: The reason I ask that question is if there is a torrential rain, the worst case scenario, what is going to happen to that water? It is going to run downhill, downhill to where, Meadowpark. That is a question I would like you to address. Thank you. MR. JERRY CAIN: Ms. Betty Magee. Reverend Billy	2 3 4 5 6 7 8 9	why from time to time you continuously come into the black folks' community and bring problems? MR. JERRY CAIN: Mr. William Young. Mr. Young. WILLIAM YOUNG: I yield. I yield my time, that's my pastor over there to speak. MR. JERRY CAIN:
2 3 4 5 6 7 8	DALE McGHEE: The reason I ask that question is if there is a torrential rain, the worst case scenario, what is going to happen to that water? It is going to run downhill, downhill to where, Meadowpark. That is a question I would like you to address. Thank you. MR. JERRY CAIN: Ms. Betty Magee. Reverend Billy Barnes?	2 3 4 5 6 7 8 9 10	why from time to time you continuously come into the black folks' community and bring problems? MR. JERRY CAIN: Mr. William Young. Mr. Young. WILLIAM YOUNG: I yield. I yield my time, that's my pastor over there to speak. MR. JERRY CAIN: Mrs. Sammie Gray.
2 3 4 5 6 7 8 9 10 11 12	DALE McGHEE: The reason I ask that question is if there is a torrential rain, the worst case scenario, what is going to happen to that water? It is going to run downhill, downhill to where, Meadowpark. That is a question I would like you to address. Thank you. MR. JERRY CAIN: Ms. Betty Magee. Reverend Billy Barnes? REVEREND BILLY BARNES: Good evening. I stand and I	2 3 4 5 6 7 8 9	why from time to time you continuously come into the black folks' community and bring problems? MR. JERRY CAIN: Mr. William Young. Mr. Young. WILLIAM YOUNG: I yield. I yield my time, that's my pastor over there to speak. MR. JERRY CAIN: Mrs. Sammie Gray. SAMMIE GRAY:
2 3 4 5 6 7 8 9 10 11 12 13	DALE McGHEE: The reason I ask that question is if there is a torrential rain, the worst case scenario, what is going to happen to that water? It is going to run downhill, downhill to where, Meadowpark. That is a question I would like you to address. Thank you. MR. JERRY CAIN: Ms. Betty Magee. Reverend Billy Barnes? REVEREND BILLY BARNES: Good evening. I stand and I believe nothing has been said about the	2 3 4 5 6 7 8 9 10 11	why from time to time you continuously come into the black folks' community and bring problems? MR. JERRY CAIN: Mr. William Young. Mr. Young. WILLIAM YOUNG: I yield. I yield my time, that's my pastor over there to speak. MR. JERRY CAIN: Mrs. Sammie Gray.
2 3 4 5 6 7 8 9 10 11 12 13 14	DALE McGHEE: The reason I ask that question is if there is a torrential rain, the worst case scenario, what is going to happen to that water? It is going to run downhill, downhill to where, Meadowpark. That is a question I would like you to address. Thank you. MR. JERRY CAIN: Ms. Betty Magee. Reverend Billy Barnes? REVEREND BILLY BARNES: Good evening. I stand and I believe nothing has been said about the environment. There is no question that it is	2 3 4 5 6 7 8 9 10 11 12 13 14	why from time to time you continuously come into the black folks' community and bring problems? MR. JERRY CAIN: Mr. William Young. Mr. Young. WILLIAM YOUNG: I yield. I yield my time, that's my pastor over there to speak. MR. JERRY CAIN: Mrs. Sammie Gray. SAMMIE GRAY: Good evening. My name is Sammie Gray, and my question is strictly to DEQ and I would like to know what has the DEQ said about
2 3 4 5 6 7 8 9 10 11 12 13 14 15	DALE McGHEE: The reason I ask that question is if there is a torrential rain, the worst case scenario, what is going to happen to that water? It is going to run downhill, downhill to where, Meadowpark. That is a question I would like you to address. Thank you. MR. JERRY CAIN: Ms. Betty Magee. Reverend Billy Barnes? REVEREND BILLY BARNES: Good evening. I stand and I believe nothing has been said about the environment. There is no question that it is an environmental hazard. I heard different	2 3 4 5 6 7 8 9 10 11 12 13 14 15	why from time to time you continuously come into the black folks' community and bring problems? MR. JERRY CAIN: Mr. William Young. Mr. Young. WILLIAM YOUNG: I yield. I yield my time, that's my pastor over there to speak. MR. JERRY CAIN: Mrs. Sammie Gray. SAMMIE GRAY: Good evening. My name is Sammie Gray, and my question is strictly to DEQ and I would like to know what has the DEQ said about the state tolls crossing this property, and how
2 3 4 5 6 7 8 9 10 11 12 13 14 15 16	DALE McGHEE: The reason I ask that question is if there is a torrential rain, the worst case scenario, what is going to happen to that water? It is going to run downhill, downhill to where, Meadowpark. That is a question I would like you to address. Thank you. MR. JERRY CAIN: Ms. Betty Magee. Reverend Billy Barnes? REVEREND BILLY BARNES: Good evening. I stand and I believe nothing has been said about the environment. There is no question that it is an environmental hazard. I heard different names, a pit, a ditch, and a lake. First	2 3 4 5 6 7 8 9 10 11 12 13 14 15 16	why from time to time you continuously come into the black folks' community and bring problems? MR. JERRY CAIN: Mr. William Young. Mr. Young. WILLIAM YOUNG: I yield. I yield my time, that's my pastor over there to speak. MR. JERRY CAIN: Mrs. Sammie Gray. SAMMIE GRAY: Good evening. My name is Sammie Gray, and my question is strictly to DEQ and I would like to know what has the DEQ said about the state tolls crossing this property, and how far above the water level is this. And to Mr.
2 3 4 5 6 7 8 9 10 11 12 13 14 15 16 17	DALE McGHEE: The reason I ask that question is if there is a torrential rain, the worst case scenario, what is going to happen to that water? It is going to run downhill, downhill to where, Meadowpark. That is a question I would like you to address. Thank you. MR. JERRY CAIN: MS. Betty Magee. Reverend Billy Barnes? REVEREND BILLY BARNES: Good evening. I stand and I believe nothing has been said about the environment. There is no question that it is an environmental hazard. I heard different names, a pit, a ditch, and a lake. First question I want to ask you is why do you want	2 3 4 5 6 7 8 9 10 11 12 13 14 15 16 17	why from time to time you continuously come into the black folks' community and bring problems? MR. JERRY CAIN: Mr. William Young. Mr. Young. WILLIAM YOUNG: I yield. I yield my time, that's my pastor over there to speak. MR. JERRY CAIN: Mrs. Sammie Gray. SAMMIE GRAY: Good evening. My name is Sammie Gray, and my question is strictly to DEQ and I would like to know what has the DEQ said about the state tolls crossing this property, and how far above the water level is this. And to Mr. Fore I would also like to say, Mr. Fore, we
2 3 4 5 6 7 8 9 10 11 12 13 14 15 16 17 18	DALE McGHEE: The reason I ask that question is if there is a torrential rain, the worst case scenario, what is going to happen to that water? It is going to run downhill, downhill to where, Meadowpark. That is a question I would like you to address. Thank you. MR. JERRY CAIN: MS. Betty Magee. Reverend Billy Barnes? REVEREND BILLY BARNES: Good evening. I stand and I believe nothing has been said about the environment. There is no question that it is an environmental hazard. I heard different names, a pit, a ditch, and a lake. First question I want to ask you is why do you want to put a lake on the Gulf Coast? That lets me	2 3 4 5 6 7 8 9 10 11 12 13 14 15 16 17 18	why from time to time you continuously come into the black folks' community and bring problems? MR. JERRY CAIN: Mr. William Young. Mr. Young. WILLIAM YOUNG: I yield. I yield my time, that's my pastor over there to speak. MR. JERRY CAIN: Mrs. Sammie Gray. SAMMIE GRAY: Good evening. My name is Sammie Gray, and my question is strictly to DEQ and I would like to know what has the DEQ said about the state tolls crossing this property, and how far above the water level is this. And to Mr. Fore I would also like to say, Mr. Fore, we live in this neighborhood and it's ridiculous,
2 3 4 5 6 7 8 9 10 11 12 13 14 15 16 17	DALE McGHEE: The reason I ask that question is if there is a torrential rain, the worst case scenario, what is going to happen to that water? It is going to run downhill, downhill to where, Meadowpark. That is a question I would like you to address. Thank you. MR. JERRY CAIN: MS. Betty Magee. Reverend Billy Barnes? REVEREND BILLY BARNES: Good evening. I stand and I believe nothing has been said about the environment. There is no question that it is an environmental hazard. I heard different names, a pit, a ditch, and a lake. First question I want to ask you is why do you want	2 3 4 5 6 7 8 9 10 11 12 13 14 15 16 17	why from time to time you continuously come into the black folks' community and bring problems? MR. JERRY CAIN: Mr. William Young. Mr. Young. WILLIAM YOUNG: I yield. I yield my time, that's my pastor over there to speak. MR. JERRY CAIN: Mrs. Sammie Gray. SAMMIE GRAY: Good evening. My name is Sammie Gray, and my question is strictly to DEQ and I would like to know what has the DEQ said about the state tolls crossing this property, and how far above the water level is this. And to Mr. Fore I would also like to say, Mr. Fore, we live in this neighborhood and it's ridiculous, not just you, but anybody who wants to do
2 3 4 5 6 7 8 9 10 11 12 13 14 15 16 17 18 19 20 21	DALE McGHEE: The reason I ask that question is if there is a torrential rain, the worst case scenario, what is going to happen to that water? It is going to run downhill, downhill to where, Meadowpark. That is a question I would like you to address. Thank you. MR. JERRY CAIN: Ms. Betty Magee. Reverend Billy Barnes? REVEREND BILLY BARNES: Good evening. I stand and I believe nothing has been said about the environment. There is no question that it is an environmental hazard. I heard different names, a pit, a ditch, and a lake. First question I want to ask you is why do you want to put a lake on the Gulf Coast? That lets me know that this is not about a park, this is about greed. This is not about the environment because it has been proven that it's an	2 3 4 5 6 7 8 9 10 11 12 13 14 15 16 17 18 19 20 21	why from time to time you continuously come into the black folks' community and bring problems? MR. JERRY CAIN: Mr. William Young. Mr. Young. WILLIAM YOUNG: I yield. I yield my time, that's my pastor over there to speak. MR. JERRY CAIN: Mrs. Sammie Gray. SAMMIE GRAY: Good evening. My name is Sammie Gray, and my question is strictly to DEQ and I would like to know what has the DEQ said about the state tolls crossing this property, and how far above the water level is this. And to Mr. Fore I would also like to say, Mr. Fore, we live in this neighborhood and it's ridiculous,
2 3 4 5 6 7 8 9 10 11 12 13 14 15 16 17 18 19 20 21 22	DALE McGHEE: The reason I ask that question is if there is a torrential rain, the worst case scenario, what is going to happen to that water? It is going to run downhill, downhill to where, Meadowpark. That is a question I would like you to address. Thank you. MR. JERRY CAIN: Ms. Betty Magee. Reverend Billy Barnes? REVEREND BILLY BARNES: Good evening. I stand and I believe nothing has been said about the environment. There is no question that it is an environmental hazard. I heard different names, a pit, a ditch, and a lake. First question I want to ask you is why do you want to put a lake on the Gulf Coast? That lets me know that this is not about a park, this is about greed. This is not about the environment because it has been proven that it's an environmental hazard. It's only about greed	2 3 4 5 6 7 8 9 10 11 12 13 14 15 16 17 18 19 20 21 22	why from time to time you continuously come into the black folks' community and bring problems? MR. JERRY CAIN: Mr. William Young. Mr. Young. WILLIAM YOUNG: I yield. I yield my time, that's my pastor over there to speak. MR. JERRY CAIN: Mrs. Sammie Gray. SAMMIE GRAY: Good evening. My name is Sammie Gray, and my question is strictly to DEQ and I would like to know what has the DEQ said about the state tolls crossing this property, and how far above the water level is this. And to Mr. Fore I would also like to say, Mr. Fore, we live in this neighborhood and it's ridiculous, not just you, but anybody who wants to do anything comes to north Gulfport or any black section of our community and just throw something at us. Now, had this been my company
2 3 4 5 6 7 8 9 10 11 12 13 14 15 16 17 18 19 20 21 22 23	DALE McGHEE: The reason I ask that question is if there is a torrential rain, the worst case scenario, what is going to happen to that water? It is going to run downhill, downhill to where, Meadowpark. That is a question I would like you to address. Thank you. MR. JERRY CAIN: Ms. Betty Magee. Reverend Billy Barnes? REVEREND BILLY BARNES: Good evening. I stand and I believe nothing has been said about the environment. There is no question that it is an environmental hazard. I heard different names, a pit, a ditch, and a lake. First question I want to ask you is why do you want to put a lake on the Gulf Coast? That lets me know that this is not about a park, this is about greed. This is not about the environment because it has been proven that it's an environmental hazard. It's only about greed and someone making a involved decision. If	2 3 4 5 6 7 8 9 10 11 12 13 14 15 16 17 18 19 20 21 22 23	why from time to time you continuously come into the black folks' community and bring problems? MR. JERRY CAIN: Mr. William Young. Mr. Young. WILLIAM YOUNG: I yield. I yield my time, that's my pastor over there to speak. MR. JERRY CAIN: Mrs. Sammie Gray. SAMMIE GRAY: Good evening. My name is Sammie Gray, and my question is strictly to DEQ and I would like to know what has the DEQ said about the state tolls crossing this property, and how far above the water level is this. And to Mr. Fore I would also like to say, Mr. Fore, we live in this neighborhood and it's ridiculous, not just you, but anybody who wants to do anything comes to north Gulfport or any black section of our community and just throw something at us. Now, had this been my company and I went behind Bayou View, I don't think I
2 3 4 5 6 7 8 9 10 11 12 13 14 15 16 17 18 19 20 21 22	DALE McGHEE: The reason I ask that question is if there is a torrential rain, the worst case scenario, what is going to happen to that water? It is going to run downhill, downhill to where, Meadowpark. That is a question I would like you to address. Thank you. MR. JERRY CAIN: Ms. Betty Magee. Reverend Billy Barnes? REVEREND BILLY BARNES: Good evening. I stand and I believe nothing has been said about the environment. There is no question that it is an environmental hazard. I heard different names, a pit, a ditch, and a lake. First question I want to ask you is why do you want to put a lake on the Gulf Coast? That lets me know that this is not about a park, this is about greed. This is not about the environment because it has been proven that it's an environmental hazard. It's only about greed	2 3 4 5 6 7 8 9 10 11 12 13 14 15 16 17 18 19 20 21 22	why from time to time you continuously come into the black folks' community and bring problems? MR. JERRY CAIN: Mr. William Young. Mr. Young. WILLIAM YOUNG: I yield. I yield my time, that's my pastor over there to speak. MR. JERRY CAIN: Mrs. Sammie Gray. SAMMIE GRAY: Good evening. My name is Sammie Gray, and my question is strictly to DEQ and I would like to know what has the DEQ said about the state tolls crossing this property, and how far above the water level is this. And to Mr. Fore I would also like to say, Mr. Fore, we live in this neighborhood and it's ridiculous, not just you, but anybody who wants to do anything comes to north Gulfport or any black section of our community and just throw something at us. Now, had this been my company

I

	Page 73	ĺ	Page
1	whatever that you want to do when it comes to	1	I'm a pastor in this area, and
2	our neighborhood. And you won't develop it,	2	did pastor over here, but I'm a pastor in
3	you won't clean it up, we can't get we're	3	Gulfport, and what I would like to know is, who
4	overcharged taxes, we're flooding now, we can't	4	is going to pay for all this water? The city
5	afford flood insurance, I mean, I live right	5	is half broke now, if they've got money to pay
6	around the corner here. My grand babies stand	6	for this, I would like for them to give me some
7	out here mornings right here to walk to school.	7	of my money back.
8	Now you talk about a truck passing by. My	8	MR. JERRY CAIN:
9	daughter got to get up at five to get kids	9	Is your question who is going to
10	ready, but now you got a truck going to run	10	pay
11	down the street, so I don't think we even	11	TRAVIS ANDERSON:
12	should be considering this because this does	12	This two million gallons of water
13	not happen in your neighborhood, you won't let	13	a day going to cost money?
14	it happen at Swan Lake, you won't let it happen	14	MR. JERRY CAIN:
15	at wherever, but you want to do it in our	15	This is not water that comes from
16	neighborhood. If you wanted this property,	16	the tap or from a pipe, this is water that is
17	come out here with some real money, talk to	17	produced from the groundwater. As I said,
18	these people, and fix it up so we can leave our	18	that's three to five feet below the surface, so
19	house where we pay \$65,000 taxes on \$30,000	19	when you are digging a maximum of 25 feet,
20	homes, which we can only sell for 20,000.	20	which this project is for, so you are going to
21	Now you want to come in here and	21	hit groundwater three to five feet below. So
22	put a big pit. This is not right. This is not	22	it's going to produce water. And to be able to
23	right. And there is no concern given to this	23	mine that water will have to be discharged.
24	community at all, whether you be black, white,	24	TRAVIS ANDERSON:
25	Asian, or whatsoever, we're not even being	25	Next question I have, why are
25	Page 74	25	Page
1	Page 74 considered as human beings the way these people	1	Page these projects, as someone else has stated,
1 2	Page 74 considered as human beings the way these people are treating us. That's for the city all the	1 2	Page these projects, as someone else has stated, always coming to the black community? Is there
1 2 3	Page 74 considered as human beings the way these people are treating us. That's for the city all the way back to Jackson. I thank you, sir.	1 2 3	Page these projects, as someone else has stated, always coming to the black community? Is there another area other than our area that some
1 2 3 4	Page 74 considered as human beings the way these people are treating us. That's for the city all the way back to Jackson. I thank you, sir. MR. JERRY CAIN:	1 2 3 4	Page these projects, as someone else has stated, always coming to the black community? Is there another area other than our area that some holes could be dug, and if there are, why
1 2 3 4 5	Page 74 considered as human beings the way these people are treating us. That's for the city all the way back to Jackson. I thank you, sir. MR. JERRY CAIN: Ms. Gray, if I may, at the	1 2 3 4 5	Page these projects, as someone else has stated, always coming to the black community? Is there another area other than our area that some
1 2 3 4	Page 74 considered as human beings the way these people are treating us. That's for the city all the way back to Jackson. I thank you, sir. MR. JERRY CAIN: Ms. Gray, if I may, at the beginning, and I did know understand what you	1 2 3 4	Page these projects, as someone else has stated, always coming to the black community? Is there another area other than our area that some holes could be dug, and if there are, why aren't they being pursued? Thirdly, it's good for all of us to be here, but it would be
1 2 3 4 5 6 7	Page 74 considered as human beings the way these people are treating us. That's for the city all the way back to Jackson. I thank you, sir. MR. JERRY CAIN: Ms. Gray, if I may, at the beginning, and I did know understand what you said, you asked what about the state tolls,	1 2 3 4 5	Page these projects, as someone else has stated, always coming to the black community? Is there another area other than our area that some holes could be dug, and if there are, why aren't they being pursued? Thirdly, it's good for all of us to be here, but it would be better for us to call 60 Minutes or PrimeTime,
1 2 3 4 5 6 7 8	Page 74 considered as human beings the way these people are treating us. That's for the city all the way back to Jackson. I thank you, sir. MR. JERRY CAIN: MS. Gray, if I may, at the beginning, and I did know understand what you said, you asked what about the state tolls, T-O-L-L-S?	1 2 3 4 5 6 7 8	Page these projects, as someone else has stated, always coming to the black community? Is there another area other than our area that some holes could be dug, and if there are, why aren't they being pursued? Thirdly, it's good for all of us to be here, but it would be better for us to call 60 Minutes or PrimeTime, Dateline, CNN. This is worse than the worst
1 2 3 4 5 6 7 8 9	Page 74 considered as human beings the way these people are treating us. That's for the city all the way back to Jackson. I thank you, sir. MR. JERRY CAIN: Ms. Gray, if I may, at the beginning, and I did know understand what you said, you asked what about the state tolls, T-O-L-L-S? SAMMIE GRAY:	1 2 3 4 5 6 7 8 9	Page these projects, as someone else has stated, always coming to the black community? Is there another area other than our area that some holes could be dug, and if there are, why aren't they being pursued? Thirdly, it's good for all of us to be here, but it would be better for us to call 60 Minutes or PrimeTime, Dateline, CNN. This is worse than the worst nightmare. This is a joke that should never
1 2 3 4 5 6 7 8 9 10	Page 74 considered as human beings the way these people are treating us. That's for the city all the way back to Jackson. I thank you, sir. MR. JERRY CAIN: Ms. Gray, if I may, at the beginning, and I did know understand what you said, you asked what about the state tolls, T-O-L-L-S? SAMMIE GRAY: Tolls crossing this property.	1 2 3 4 5 6 7 8 9 10	Page these projects, as someone else has stated, always coming to the black community? Is there another area other than our area that some holes could be dug, and if there are, why aren't they being pursued? Thirdly, it's good for all of us to be here, but it would be better for us to call 60 Minutes or PrimeTime, Dateline, CNN. This is worse than the worst nightmare. This is a joke that should never have been told. I'm opposed. I'm happy that
1 2 3 4 5 6 7 8 9 10 11	Page 74 considered as human beings the way these people are treating us. That's for the city all the way back to Jackson. I thank you, sir. MR. JERRY CAIN: Ms. Gray, if I may, at the beginning, and I did know understand what you said, you asked what about the state tolls, T-O-L-L-S? SAMMIE GRAY: Tolls crossing this property. The other one was how far above	1 2 3 4 5 6 7 8 9 10 11	Page these projects, as someone else has stated, always coming to the black community? Is there another area other than our area that some holes could be dug, and if there are, why aren't they being pursued? Thirdly, it's good for all of us to be here, but it would be better for us to call 60 Minutes or PrimeTime, Dateline, CNN. This is worse than the worst nightmare. This is a joke that should never have been told. I'm opposed. I'm happy that all of these folks showed up. I hope that they
1 2 3 4 5 6 7 8 9 10 11 12	Page 74 considered as human beings the way these people are treating us. That's for the city all the way back to Jackson. I thank you, sir. MR. JERRY CAIN: Ms. Gray, if I may, at the beginning, and I did know understand what you said, you asked what about the state tolls, T-O-L-L-S? SAMMIE GRAY: Tolls crossing this property. The other one was how far above the water table is this project?	1 2 3 4 5 6 7 8 9 10 11 12	Page these projects, as someone else has stated, always coming to the black community? Is there another area other than our area that some holes could be dug, and if there are, why aren't they being pursued? Thirdly, it's good for all of us to be here, but it would be better for us to call 60 Minutes or PrimeTime, Dateline, CNN. This is worse than the worst nightmare. This is a joke that should never have been told. I'm opposed. I'm happy that all of these folks showed up. I hope that they go home, call their different representatives,
1 2 3 4 5 6 7 8 9 10 11 12 13	Page 74 considered as human beings the way these people are treating us. That's for the city all the way back to Jackson. I thank you, sir. MR. JERRY CAIN: Ms. Gray, if I may, at the beginning, and I did know understand what you said, you asked what about the state tolls, T-O-L-L-S? SAMMIE GRAY: Tolls crossing this property. The other one was how far above the water table is this project? MR. JERRY CAIN:	1 2 3 4 5 6 7 8 9 10 11 12 13	Page these projects, as someone else has stated, always coming to the black community? Is there another area other than our area that some holes could be dug, and if there are, why aren't they being pursued? Thirdly, it's good for all of us to be here, but it would be better for us to call 60 Minutes or PrimeTime, Dateline, CNN. This is worse than the worst nightmare. This is a joke that should never have been told. I'm opposed. I'm happy that all of these folks showed up. I hope that they go home, call their different representatives, call 60 Minutes, get on the computer and send
1 3 4 5 6 7 8 9 10 11 12 13 14	Page 74 considered as human beings the way these people are treating us. That's for the city all the way back to Jackson. I thank you, sir. MR. JERRY CAIN: Ms. Gray, if I may, at the beginning, and I did know understand what you said, you asked what about the state tolls, T-O-L-L-S? SAMMIE GRAY: Tolls crossing this property. The other one was how far above the water table is this project? MR. JERRY CAIN: The water table, as I understand	1 2 3 4 5 6 7 8 9 10 11 12 13 14	Page these projects, as someone else has stated, always coming to the black community? Is there another area other than our area that some holes could be dug, and if there are, why aren't they being pursued? Thirdly, it's good for all of us to be here, but it would be better for us to call 60 Minutes or PrimeTime, Dateline, CNN. This is worse than the worst nightmare. This is a joke that should never have been told. I'm opposed. I'm happy that all of these folks showed up. I hope that they go home, call their different representatives, call 60 Minutes, get on the computer and send some e-mails, maybe we can get some real crowd
1 2 3 4 5 6 7 8 9 10 11 12 13 14 15	Page 74 considered as human beings the way these people are treating us. That's for the city all the way back to Jackson. I thank you, sir. MR. JERRY CAIN: Ms. Gray, if I may, at the beginning, and I did know understand what you said, you asked what about the state tolls, T-O-L-L-S? SAMMIE GRAY: Tolls crossing this property. The other one was how far above the water table is this project? MR. JERRY CAIN: The water table, as I understand it, is three to five feet below the surface.	1 2 3 4 5 6 7 8 9 10 11 12 13 14 15	Page these projects, as someone else has stated, always coming to the black community? Is there another area other than our area that some holes could be dug, and if there are, why aren't they being pursued? Thirdly, it's good for all of us to be here, but it would be better for us to call 60 Minutes or PrimeTime, Dateline, CNN. This is worse than the worst nightmare. This is a joke that should never have been told. I'm opposed. I'm happy that all of these folks showed up. I hope that they go home, call their different representatives, call 60 Minutes, get on the computer and send some e-mails, maybe we can get some real crowd down here. I think what has happened here is I
1 3 4 5 6 7 8 9 10 11 12 13 14 15 16	Page 74 considered as human beings the way these people are treating us. That's for the city all the way back to Jackson. I thank you, sir. MR. JERRY CAIN: MS. Gray, if I may, at the beginning, and I did know understand what you said, you asked what about the state tolls, T-O-L-L-S? SAMMIE GRAY: Tolls crossing this property. The other one was how far above the water table is this project? MR. JERRY CAIN: The water table, as I understand it, is three to five feet below the surface. Three to five feet below the surface.	1 2 3 4 5 6 7 8 9 10 11 12 13 14 15 16	Page these projects, as someone else has stated, always coming to the black community? Is there another area other than our area that some holes could be dug, and if there are, why aren't they being pursued? Thirdly, it's good for all of us to be here, but it would be better for us to call 60 Minutes or PrimeTime, Dateline, CNN. This is worse than the worst nightmare. This is a joke that should never have been told. I'm opposed. I'm happy that all of these folks showed up. I hope that they go home, call their different representatives, call 60 Minutes, get on the computer and send some e-mails, maybe we can get some real crowd down here. I think what has happened here is I think you all have stirred up some folks that
1 3 4 5 6 7 8 9 10 11 12 13 14 15 16 17	Page 74 considered as human beings the way these people are treating us. That's for the city all the way back to Jackson. I thank you, sir. MR. JERRY CAIN: Ms. Gray, if I may, at the beginning, and I did know understand what you said, you asked what about the state tolls, T-O-L-L-S? SAMMIE GRAY: Tolls crossing this property. The other one was how far above the water table is this project? MR. JERRY CAIN: The water table, as I understand it, is three to five feet below the surface. Three to five feet below the surface. MEMBER OF THE AUDIENCE:	1 2 3 4 5 6 7 8 9 10 11 12 13 14 15 16 17	Page these projects, as someone else has stated, always coming to the black community? Is there another area other than our area that some holes could be dug, and if there are, why aren't they being pursued? Thirdly, it's good for all of us to be here, but it would be better for us to call 60 Minutes or PrimeTime, Dateline, CNN. This is worse than the worst nightmare. This is a joke that should never have been told. I'm opposed. I'm happy that all of these folks showed up. I hope that they go home, call their different representatives, call 60 Minutes, get on the computer and send some e-mails, maybe we can get some real crowd down here. I think what has happened here is I think you all have stirred up some folks that probably you shouldn't have stirred up. I
1 3 4 5 6 7 8 9 10 11 12 13 14 15 16 17 18	Page 74 considered as human beings the way these people are treating us. That's for the city all the way back to Jackson. I thank you, sir. MR. JERRY CAIN: Ms. Gray, if I may, at the beginning, and I did know understand what you said, you asked what about the state tolls, T-O-L-L-S? SAMMIE GRAY: Tolls crossing this property. The other one was how far above the water table is this project? MR. JERRY CAIN: The water table, as I understand it, is three to five feet below the surface. Three to five feet below the surface. MEMBER OF THE AUDIENCE: What is the elevation right now?	1 2 3 4 5 6 7 8 9 10 11 12 13 14 15 16 17 18	Page these projects, as someone else has stated, always coming to the black community? Is there another area other than our area that some holes could be dug, and if there are, why aren't they being pursued? Thirdly, it's good for all of us to be here, but it would be better for us to call 60 Minutes or PrimeTime, Dateline, CNN. This is worse than the worst nightmare. This is a joke that should never have been told. I'm opposed. I'm happy that all of these folks showed up. I hope that they go home, call their different representatives, call 60 Minutes, get on the computer and send some e-mails, maybe we can get some real crowd down here. I think what has happened here is I think you all have stirred up some folks that probably you shouldn't have stirred up. I don't think it's going to get no better. I
1 2 3 4 5 6 7 8 9 10 11 12 13 14 15 16 17 18 19	Page 74 considered as human beings the way these people are treating us. That's for the city all the way back to Jackson. I thank you, sir. MR. JERRY CAIN: Ms. Gray, if I may, at the beginning, and I did know understand what you said, you asked what about the state tolls, T-O-L-L-S? SAMMIE GRAY: Tolls crossing this property. The other one was how far above the water table is this project? MR. JERRY CAIN: The water table, as I understand it, is three to five feet below the surface. Three to five feet below the surface. MEMBER OF THE AUDIENCE: What is the elevation right now? MR. JERRY CAIN:	1 2 3 4 5 6 7 8 9 10 11 12 13 14 15 16 17 18 19	Page these projects, as someone else has stated, always coming to the black community? Is there another area other than our area that some holes could be dug, and if there are, why aren't they being pursued? Thirdly, it's good for all of us to be here, but it would be better for us to call 60 Minutes or PrimeTime, Dateline, CNN. This is worse than the worst nightmare. This is a joke that should never have been told. I'm opposed. I'm happy that all of these folks showed up. I hope that they go home, call their different representatives, call 60 Minutes, get on the computer and send some e-mails, maybe we can get some real crowd down here. I think what has happened here is I think you all have stirred up some folks that probably you shouldn't have stirred up. I don't think it's going to get no better. I think it's going to get a lot worse. And my
1 2 3 4 5 6 7 8 9 10 11 12 13 14 15 16 17 18 19 20	Page 74 considered as human beings the way these people are treating us. That's for the city all the way back to Jackson. I thank you, sir. MR. JERRY CAIN: Ms. Gray, if I may, at the beginning, and I did know understand what you said, you asked what about the state tolls, T-O-L-L-S? SAMMIE GRAY: Tolls crossing this property. The other one was how far above the water table is this project? MR. JERRY CAIN: The water table, as I understand it, is three to five feet below the surface. Three to five feet below the surface. MEMBER OF THE AUDIENCE: What is the elevation right now? MR. JERRY CAIN: I don't know what the ground	1 2 3 4 5 6 7 8 9 10 11 12 13 14 15 16 17 18 19 20	Page these projects, as someone else has stated, always coming to the black community? Is there another area other than our area that some holes could be dug, and if there are, why aren't they being pursued? Thirdly, it's good for all of us to be here, but it would be better for us to call 60 Minutes or PrimeTime, Dateline, CNN. This is worse than the worst nightmare. This is a joke that should never have been told. I'm opposed. I'm happy that all of these folks showed up. I hope that they go home, call their different representatives, call 60 Minutes, get on the computer and send some e-mails, maybe we can get some real crowd down here. I think what has happened here is I think you all have stirred up some folks that probably you shouldn't have stirred up. I don't think it's going to get no better. I think it's going to get a lot worse. And my suggestion would be to the rest of our friends
1 2 3 4 5 6 7 8 9 10 11 12 3 14 15 16 17 18 9 20 21	Page 74 considered as human beings the way these people are treating us. That's for the city all the way back to Jackson. I thank you, sir. MR. JERRY CAIN: Ms. Gray, if I may, at the beginning, and I did know understand what you said, you asked what about the state tolls, T-O-L-L-S? SAMMIE GRAY: Tolls crossing this property. The other one was how far above the water table is this project? MR. JERRY CAIN: The water table, as I understand it, is three to five feet below the surface. Three to five feet below the surface. MEMBER OF THE AUDIENCE: What is the elevation right now? MR. JERRY CAIN: I don't know what the ground elevation is. We have that in a file. I don't	1 2 3 4 5 6 7 8 9 10 11 12 13 14 15 16 17 18 19 20 21	Page these projects, as someone else has stated, always coming to the black community? Is there another area other than our area that some holes could be dug, and if there are, why aren't they being pursued? Thirdly, it's good for all of us to be here, but it would be better for us to call 60 Minutes or PrimeTime, Dateline, CNN. This is worse than the worst nightmare. This is a joke that should never have been told. I'm opposed. I'm happy that all of these folks showed up. I hope that they go home, call their different representatives, call 60 Minutes, get on the computer and send some e-mails, maybe we can get some real crowd down here. I think what has happened here is I think you all have stirred up some folks that probably you shouldn't have stirred up. I don't think it's going to get no better. I think it's going to get a lot worse. And my suggestion would be to the rest of our friends and neighbors is we all bus folks into the next
1 2 3 4 5 6 7 8 9 10 11 12 13 14 15 16 17 18 19 20 1 22 122	Page 74 considered as human beings the way these people are treating us. That's for the city all the way back to Jackson. I thank you, sir. MR. JERRY CAIN: Ms. Gray, if I may, at the beginning, and I did know understand what you said, you asked what about the state tolls, T-O-L-L-S? SAMMIE GRAY: Tolls crossing this property. The other one was how far above the water table is this project? MR. JERRY CAIN: The water table, as I understand it, is three to five feet below the surface. Three to five feet below the surface. MEMBER OF THE AUDIENCE: What is the elevation right now? MR. JERRY CAIN: I don't know what the ground elevation is. We have that in a file. I don't personally know it. I do know that the	1 2 3 4 5 6 7 8 9 10 11 12 13 14 15 16 17 18 19 20 21 22	Page these projects, as someone else has stated, always coming to the black community? Is there another area other than our area that some holes could be dug, and if there are, why aren't they being pursued? Thirdly, it's good for all of us to be here, but it would be better for us to call 60 Minutes or PrimeTime, Dateline, CNN. This is worse than the worst nightmare. This is a joke that should never have been told. I'm opposed. I'm happy that all of these folks showed up. I hope that they go home, call their different representatives, call 60 Minutes, get on the computer and send some e-mails, maybe we can get some real crowd down here. I think what has happened here is I think you all have stirred up some folks that probably you shouldn't have stirred up. I don't think it's going to get no better. I think it's going to get a lot worse. And my suggestion would be to the rest of our friends and neighbors is we all bus folks into the next meeting and we all make sure that we get some
1 2 3 4 5 6 7 8 9 10 11 12 13 14 15 16 17 18 19 20 1 22 23	Page 74 considered as human beings the way these people are treating us. That's for the city all the way back to Jackson. I thank you, sir. MR. JERRY CAIN: MS. Gray, if I may, at the beginning, and I did know understand what you said, you asked what about the state tolls, T-O-L-L-S? SAMMIE GRAY: Tolls crossing this property. The other one was how far above the water table is this project? MR. JERRY CAIN: The water table, as I understand it, is three to five feet below the surface. Three to five feet below the surface. MEMBER OF THE AUDIENCE: What is the elevation right now? MR. JERRY CAIN: I don't know what the ground elevation is. We have that in a file. I don't personally know it. I do know that the groundwater is three to five feet below the	1 2 3 4 5 6 7 8 9 10 11 12 13 14 15 16 17 18 19 20 21 22 23	Page these projects, as someone else has stated, always coming to the black community? Is there another area other than our area that some holes could be dug, and if there are, why aren't they being pursued? Thirdly, it's good for all of us to be here, but it would be better for us to call 60 Minutes or PrimeTime, Dateline, CNN. This is worse than the worst nightmare. This is a joke that should never have been told. I'm opposed. I'm happy that all of these folks showed up. I hope that they go home, call their different representatives, call 60 Minutes, get on the computer and send some e-mails, maybe we can get some real crowd down here. I think what has happened here is I think you all have stirred up some folks that probably you shouldn't have stirred up. I don't think it's going to get no better. I think it's going to get a lot worse. And my suggestion would be to the rest of our friends and neighbors is we all bus folks into the next meeting and we all make sure that we get some cameras that's going to stay throughout the
1 2 3 4 5 6 7 8 9 10 11 12 13 14 15 16 17 18 19 20 12 22 12 22	Page 74 considered as human beings the way these people are treating us. That's for the city all the way back to Jackson. I thank you, sir. MR. JERRY CAIN: Ms. Gray, if I may, at the beginning, and I did know understand what you said, you asked what about the state tolls, T-O-L-L-S? SAMMIE GRAY: Tolls crossing this property. The other one was how far above the water table is this project? MR. JERRY CAIN: The water table, as I understand it, is three to five feet below the surface. Three to five feet below the surface. MEMBER OF THE AUDIENCE: What is the elevation right now? MR. JERRY CAIN: I don't know what the ground elevation is. We have that in a file. I don't personally know it. I do know that the	1 2 3 4 5 6 7 8 9 10 11 12 13 14 15 16 17 18 19 20 21 22	Page <sup>2</sup> these projects, as someone else has stated, always coming to the black community? Is there another area other than our area that some holes could be dug, and if there are, why aren't they being pursued? Thirdly, it's good for all of us to be here, but it would be better for us to call 60 Minutes or PrimeTime, Dateline, CNN. This is worse than the worst nightmare. This is a joke that should never have been told. I'm opposed. I'm happy that all of these folks showed up. I hope that they go home, call their different representatives, call 60 Minutes, get on the computer and send some e-mails, maybe we can get some real crowd down here. I think what has happened here is I think you all have stirred up some folks that probably you shouldn't have stirred up. I don't think it's going to get no better. I think it's going to get a lot worse. And my suggestion would be to the rest of our friends and neighbors is we all bus folks into the next meeting and we all make sure that we get some

19 (Pages 73 to 76)

Page	77

6

17

18

19

21

22

23

24

25

1 Mississippi need to know some of the things 2 we're trying to do to some of our 3 neighborhoods. It's ridiculous. 4 But we're still in the year 2003, 5 what we're still trying to do and pull off in 6 our communities. Snakes and everything else is 7 going to be coming out of there. Who is going 8 to pay for the first child that drowns in that 9 water? If Mr. Fore would want to make some 10 money, why don't he insure that if anything 11 happen, any disaster, any homes flood, any 12 homes washed away, I know this man, anybody, we 13 ought to ask him who is going to pay for this? 14 Is he going to pay for it, or you all, the 15 board that's going to pass this, are they going 16 to have some insurance in case, listen, we're 17 going to do it anyway, but what we're going to 18 do, we're going to be responsible if any child 19 gets drowned in that water, we're going to make 20 sure that family never works again, never have 21 to live in this community. This is a 22 ridiculous act. And I don't know about the 23 other, I think everybody -- I voice the 24 sentiment of everybody, we're outraged. 25 MR. JERRY CAIN:

1 off, and then just nothing but ground. The kids go over there and play and they've had a 2 3 lot of incidents. As a matter of fact they had 4 a kid get killed over there on a four wheeler. 5 They had a kid get drowned over there in the lake. And they always having problems, and the 7 residents where these trucks go in and bring 8 out dirt, which happens to be one of Mr. Fore's 9 dirt pits, okay, neighbors down that road are 10 complaining constantly. But what they say is 11 they can't get DEQ to look at their complaints. 12 So one of the things there is a 13 real serious problem in Gulfport, it's kind of 14 corrupt, you know. Our elected officials down 15 here only don't care about the citizens, only 16 about the dollars. So when they failed last week, or week before last to get approval from planning, there was an appeal. Now, I can tell you right now how that appeal is going to 20 happen. I've been watching for eight years. The vote is going to be four to three or five to two. That's how it's going to come out. It happens like that all the time. Okay. Now, generally what happens down there, the mayor and our city council members

Page 78 1 I want to go back to the people 1 only care about people with dollars. So we 2 2 that deferred when their names were called know -- well, except one, okay. We know 3 first. Mr. Walter Thomas, would you like to 3 exactly how it's coming. Your board is the 4 4 speak now? only one going to get a chance to make a just 5 5 WALTER THOMAS: decision because I know you are going to have 6 6 My name is Walter Thomas. And to make it. Mr. Fore is going to get his 7 it's hard for me to believe that we're having 7 approval from planning once he have an override 8 this discussion tonight. There were some 8 from the city council. The only thing going to 9 people asking a question earlier about were 9 happen is he is going to get tied up in court. 10 there any other dirt pits located within 10 So that's what going to happen before the fight 11 residential areas, and I'm quite sure you know 11 even gets started. He can get the planning, 12 where they are, here in Gulfport. 12 but it's going on to court before it comes to 13 Now, in Orange Grove about three 13 you for your approval. We do not have a city 14 blocks from my house is a dirt pit. And I want 14 of leadership here that is doing very much for 15 to tell you that these dirt pits were put there 15 the citizens. 16 back when the county, when Orange Grove was in 16 As a matter of fact, just a few 17 the county. However, they -- back there, and 17 months ago the mayor of this city called this 18 there's a lot of holes back there. And I think 18 community we are standing in here tonight dumb 19 if anybody here would go up there and look at 19 bastards. That gives you some kind of 20 these dirt holes, you wouldn't have to stand 20 indication of how things work. There is no 21 trust here for the government, I can tell you around and think long about what the city need 21 22 to be made about putting a hole in this 22 that right now. But to go back and talk about 23 community. Now what's interesting about these 23 the dirt pits that are located over in Orange 24 holes, they back up to one of these -- Wildwood 24 Grove, consider what you are going to do right 25 Subdivision, and it's one straight large drop 25 here in this community which is a much larger

#### Page 80

	Page 81		Page 83
1 2 3 4 5 6 7 8 9 10 11 12 13 14 15 16 17 18 19 20 21 22 23 24 25	area. Orange Grove where the pits are all kind of back in the back, but they all still have to come through the residential area. Here you are putting it right smack dab of all these people, kids, schools, and churches. Doesn't make sense. MR. JERRY CAIN: I want to make sure I know where this pit is you are talking about. In the Orange Grove community is near Wildwood Subdivision. WALTER THOMAS: Ask Mr. Fore to give you the address, sir. It's on Ladner Road where it is, but Mr. Fore can tell you exactly where it. MR. JERRY CAIN: You said it was W.C. FORE: Jerry, I don't own the pit over there against Wildwood. MR. JERRY CAIN: What you said was, what you described, shear cliff, it's what's called a high wall. WALTER THOMAS:	1 2 3 4 5 6 7 8 9 10 11 12 13 14 15 16 17 18 19 20 21 22 23 24 25	Page 83 of hot air? Let me ask you, this panel here, you all live here or somewhere else? MR. JERRY CAIN: Everyone here lives in the Jackson area. REVEREND DAVIS: So we already have two strikes against us besides what Brother Thomas said, money. We have people who don't live here. Secondly, we have people here to catch the heat who don't make the decision. I would like for the record to show that when you present this to this board, ask them this question, how many of them would want this in their neighborhood? We would like to question the addressed, also, what's going to happen to the property value of these houses in this neighborhood if Mr. Fore is allowed to do what he wants to do? We understand also that we're at this level right now tonight because the people who are supposed to represent our people continue to do what they always do. I want to say tonight since there are so many of us here, we need to make sure that the folks downtown representing us need to start representing us.

Page 84 1 It's an unsightly thing next to a 1 Mr. Thomas had said it's all 2 house. And the way that you go up in there and 2 about money and we know that to be true. In 3 3 go around in that thing is really not very fact, we need to start making sure that folk 4 worthy of -- the people that own the property 4 who are black going to represent start 5 5 back there would have a hard time selling the representing us. There is a question in my 6 house, no doubt about it. 6 mind, if I understand correctly, this property 7 MR. JERRY CAIN: 7 was not first zoned for what Mr. Fore wants lis 8 Reverend Davis, would you like to 8 that correct? 9 speak? 9 MR. JERRY CAIN: 10 **REVEREND DAVIS:** 10 That's my understanding, yes, Thank you. First before I say 11 11 sir. 12 anything, I would like to ask, because I'm a 12 **REVEREND DAVIS:** 13 pastor of the Faith Missionary Baptist Church, 13 All right. If that be true, but also represent the alliance. I would like 14 14 unless I am missing something, there are 15 supposed to be some letters that go out to the for the alliance and every minister in the 15 16 house who would stand, to stand right now, and 16 citizens of that neighborhood so that if you 17 some who are standing to raise your hand. 17 have an objection to it it can be addressed. 18 Thank you, brothers. 18 What happened to the letter? 19 Now, these brothers are here, as 19 MR. JERRY CAIN: 20 well as myself, because some live in the 20 The department does not make 21 community, we pastor people in the community, 21 those decisions. Zoning is a local issue 22 and we are here because we're black. All this 22 that's decided by city government. So we're 23 conversation has been taking place I, like 23 not part of that process. That's a parallel 24 others, have sat here and wondered, is this 24 process that goes on locally, and part of the 25 really meaning anything, or is it just a bunch 25 zoning issue and planning is to determine --

	Page 85		Page 87
1	local people to determine the appropriateness	1	makes it very limited to those who are
2	of an activity in an area. And as you very	2	accessing the particular discussion of zoning
3	correctly pointed out, it should be determined	3	and planning, which is not correct. But we
4	by local people, not by people in Jackson. So	4	didn't do our work in the City of Gulfport,
5	that's a process that the councilwoman	5	neither did DEQ in notifying about this
6	described as going forward, and it will be	6	meeting, sir.
7	appealed eventually to the city council. We	7	REVEREND DAVIS:
8	don't deal with that in Jackson.	8	Best I can tell, if I understand
9	So I'm not familiar with their	9	correctly, zoning did not send out any letters?
10	process if they send letters out or how they	10	ELLA HOLMES-HINES:
11	give their notice. I can't address that.		No.
12	REVEREND DAVIS:	12	REVEREND DAVIS:
13	With all due respect to you, sir,	12	
14			But if we want to put a church in
15	I understand you don't know the answer to that, but perhaps Ms. Hines.	14	an area that was not zoned for it, the Gospel,
16		15	we would need the permission for the citizens
10	ELLA HOLMES-HINES:	16	to put a church there to save souls but a man
	The process should have afforded	17	can put a ditch there to take a soul? My final
18	those residents an opportunity to receive	18	comment is really a question, Mr. Fore, would
19	letters that this was a discussion for special	19	you want this in your neighborhood?
20	exception use for an I-1. It has been upon the	20	W.C. FORE:
21	discussion of Mrs. Fredericks, Senator Dawkins,	21	What I propose to put in would be
22	and myself to try and run ahead, the reason I	22	very, very nice and it would upgrade the
23	say Senator Dawkins is that she has been so	23	neighborhood.
24	helpful with keeping a discussion with the	24	REVEREND DAVIS:
25	agencies of communication for things that is	25	If you don't want it in your
	Page 86		Page 88
1	_		-
1	very helpful as well as Mrs. Fredericks has	1	neighborhood, it's not qualified to be in our
2	been untirely running this information to get	2	neighborhood.
3	to get to all of the constituency. That was	3	MR. JERRY CAIN:
4	not her charge, but she did that, Mrs.	4	I appreciate your comments, but
5	Fredericks, and paid her money to do that. The	5	please direct the questions and comments to the
6	notification should have come from the City of	6	podium. We do not want to have interchange
7	Gulfport, and some notification other than	7	back and forth. We want to try to do this in
8	legal notice should have come from DEQ. But	8	order and make sure we keep a record of all the
9	Mrs. Fredericks and others took upon themselves	9	comments that are made. Mr. Paul Gates.
10	to notify people that are here today, and	10	PAUL GATES:
11	that's really your and What if we had not	11	Theorem 1 - 1 - C - C

- 11 that's really very sad. What if we had not
- 12 gotten involved as what the pastor is telling 13 you, is that you would have had a record that
- you, is that you would have had a record thatwould have been documented by minimally those
- would have been documented by minimally those
  who are in the area.
- 16 If you don't do the planning as 17 the minimum was done, legal notice for DEQ, the 18 minimum was done for the City of Gulfport, you 19 are not going to get a great population of 20 people who are going to tell you what they need 21 and what they do not want. So it is important. 22 The city did not follow it, I'm very sure of 23 that, and we have a tendency to do that quite 24 often of not notifying adjacent areas, but we 25 also have in our ordinance a discussion that
- 11 I've only been here for a few 12 minutes, you know, and listening at the 13 reverend and all the other people speak on 14 this, you know, it's been my estimation of 15 every time someone, you know, want to put 16 anything bad as opposed to something good,
- 17 whatever, they come to the black neighborhoods
- 18 and things. They come to the black
- 19 neighborhoods when we got property, homes or
- 20 whatever, they go down to the tax office, they
- 21 come there, they want to get our home, get our
- 22 properties and stuff like that. It leaves a
- 23 bad taste in your mouth. As opposed to like
- 24 the ditch being in Bayou View or some place
- 25 where a majority of white people live, so far

	Page 89		Page 91
1	as middle class and things like that, then you	1	doing is going to determine whether the hole
	go down to the black people, what they got,		will adversely impact a community that hasn't
3	what they try to build on and everything and		been studied; is that not true?
4	you put things in their neighborhood. You	4	MR. JERRY CAIN:
5	don't ask their permission to do anything, you	5	There is no requirement for an
6	just do things. You don't ask no one	6	environmental impact study. What we are
7	permission, how they feel about this, how they		reviewing is whether or not the application
8	feel about that, you just do things. But then	8	submitted to DEQ for the activity is complying
9	when we need and grieve, you give that hand	9	with the law. The law does not require an
10	there, but are you feeling us? Are you really	10	environmental impact study.
11	feeling what we feel inside? We got eyes, we	11	RIP DANIELS:
12	got dreams, we got kids and grand kids, we have	12	Is it proper for the citizens of
13	all that. We would like to get along to the	13	this area to request that a study be done on
14	point wherever you put your hand in mine and I	14	this area prior to any approval of a permit for
15	put my hand in yours, it's about something,	15	this project?
16	it's about each other, it's about real, it's	16	MR. JERRY CAIN:
17	about our dreams and your dreams together, not	17	It's certainly proper to ask the
18	taking, not dumping things over on us that we	18	question and we would consider that.
19	don't want. Putting things on us that we don't	19	RIP DANIELS:
20	want. There is a trust level there that's	20	I asked the question, I know, but
21	really bad.	21	that's not what I said. Is it proper for the
22	When you look at someone, someone	22	North Gulfport Civic Club to request a study on
23	is looking at you, also. And you need to step	23	this area, environmentally, before any
24	up to the plate for what's real and don't give	24	consideration is given to the approval of a
25	us this garbage, because that's what it is,	25	permit?
		1	
	Page 90		Page 92
1	Page 90 that's all.	1	Page 92 MR. JERRY CAIN:
2	-	12	MR. JERRY CAIN:
2 3	that's all. MR. JERRY CAIN: Reverend Gibbs. Mr. William		MR. JERRY CAIN: And my answer was, yes, it certainly can be asked.
2 3 4	that's all. MR. JERRY CAIN: Reverend Gibbs. Mr. William Young? Johnny Lee I'm sorry, Mr. Young?	2 3 4	MR. JERRY CAIN: And my answer was, yes, it
2 3 4 5	that's all. MR. JERRY CAIN: Reverend Gibbs. Mr. William Young? Johnny Lee I'm sorry, Mr. Young? WILLIAM YOUNG:	2 3 4 5	MR. JERRY CAIN: And my answer was, yes, it certainly can be asked. RIP DANIELS: Ask the question is what I
2 3 4 5 6	that's all. MR. JERRY CAIN: Reverend Gibbs. Mr. William Young? Johnny Lee I'm sorry, Mr. Young? WILLIAM YOUNG: No, no, Reverend Davis spoke for	2 3 4 5 6	MR. JERRY CAIN: And my answer was, yes, it certainly can be asked. RIP DANIELS: Ask the question is what I thought I heard you say, but not to require a
2 3 4 5 6 7	that's all. MR. JERRY CAIN: Reverend Gibbs. Mr. William Young? Johnny Lee I'm sorry, Mr. Young? WILLIAM YOUNG: No, no, Reverend Davis spoke for all the pastors. I was part of that group.	2 3 4 5 6 7	MR. JERRY CAIN: And my answer was, yes, it certainly can be asked. RIP DANIELS: Ask the question is what I thought I heard you say, but not to require a in other words
2 3 4 5 6 7 8	that's all. MR. JERRY CAIN: Reverend Gibbs. Mr. William Young? Johnny Lee I'm sorry, Mr. Young? WILLIAM YOUNG: No, no, Reverend Davis spoke for all the pastors. I was part of that group. MR. JERRY CAIN:	2 3 4 5 6 7 8	MR. JERRY CAIN: And my answer was, yes, it certainly can be asked. RIP DANIELS: Ask the question is what I thought I heard you say, but not to require a in other words MR. JERRY CAIN:
2 3 4 5 6 7 8 9	that's all. MR. JERRY CAIN: Reverend Gibbs. Mr. William Young? Johnny Lee I'm sorry, Mr. Young? WILLIAM YOUNG: No, no, Reverend Davis spoke for all the pastors. I was part of that group. MR. JERRY CAIN: Johnny Lee? Mr. Rip Daniels?	2 3 4 5 6 7 8 9	MR. JERRY CAIN: And my answer was, yes, it certainly can be asked. RIP DANIELS: Ask the question is what I thought I heard you say, but not to require a in other words MR. JERRY CAIN: I don't make that decision. I
2 3 4 5 6 7 8 9 10	that's all. MR. JERRY CAIN: Reverend Gibbs. Mr. William Young? Johnny Lee I'm sorry, Mr. Young? WILLIAM YOUNG: No, no, Reverend Davis spoke for all the pastors. I was part of that group. MR. JERRY CAIN: Johnny Lee? Mr. Rip Daniels? RIP DANIELS:	2 3 4 5 6 7 8 9 10	MR. JERRY CAIN: And my answer was, yes, it certainly can be asked. RIP DANIELS: Ask the question is what I thought I heard you say, but not to require a in other words MR. JERRY CAIN: I don't make that decision. I don't make that decision is
2 3 4 5 6 7 8 9 10 11	that's all. MR. JERRY CAIN: Reverend Gibbs. Mr. William Young? Johnny Lee I'm sorry, Mr. Young? WILLIAM YOUNG: No, no, Reverend Davis spoke for all the pastors. I was part of that group. MR. JERRY CAIN: Johnny Lee? Mr. Rip Daniels? RIP DANIELS: Good evening. And I've always	2 3 4 5 6 7 8 9 10 11	MR. JERRY CAIN: And my answer was, yes, it certainly can be asked. RIP DANIELS: Ask the question is what I thought I heard you say, but not to require a in other words MR. JERRY CAIN: I don't make that decision. I don't make that decision. I the record, and it is now part of the
2 3 4 5 6 7 8 9 10 11 12	that's all. MR. JERRY CAIN: Reverend Gibbs. Mr. William Young? Johnny Lee I'm sorry, Mr. Young? WILLIAM YOUNG: No, no, Reverend Davis spoke for all the pastors. I was part of that group. MR. JERRY CAIN: Johnny Lee? Mr. Rip Daniels? RIP DANIELS: Good evening. And I've always said that there are simple answers to complex	2 3 4 5 6 7 8 9 10 11 12	MR. JERRY CAIN: And my answer was, yes, it certainly can be asked. RIP DANIELS: Ask the question is what I thought I heard you say, but not to require a in other words MR. JERRY CAIN: I don't make that decision. I don't make that decision. I don't make that decision. That decision is part of the record, and it is now part of the record, and will be considered.
2 3 4 5 6 7 8 9 10 11 12 13	that's all. MR. JERRY CAIN: Reverend Gibbs. Mr. William Young? Johnny Lee I'm sorry, Mr. Young? WILLIAM YOUNG: No, no, Reverend Davis spoke for all the pastors. I was part of that group. MR. JERRY CAIN: Johnny Lee? Mr. Rip Daniels? RIP DANIELS: Good evening. And I've always said that there are simple answers to complex questions. I've got some simple questions that	2 3 4 5 6 7 8 9 10 11 12 13	MR. JERRY CAIN: And my answer was, yes, it certainly can be asked. RIP DANIELS: Ask the question is what I thought I heard you say, but not to require a in other words MR. JERRY CAIN: I don't make that decision. I don't make that decision. I don't make that decision. That decision is part of the record, and it is now part of the record, and will be considered. RIP DANIELS:
2 3 4 5 6 7 8 9 10 11 12 13 14	that's all. MR. JERRY CAIN: Reverend Gibbs. Mr. William Young? Johnny Lee I'm sorry, Mr. Young? WILLIAM YOUNG: No, no, Reverend Davis spoke for all the pastors. I was part of that group. MR. JERRY CAIN: Johnny Lee? Mr. Rip Daniels? RIP DANIELS: Good evening. And I've always said that there are simple answers to complex questions. I've got some simple questions that I think merit some answering. It's more than	2 3 4 5 6 7 8 9 10 11 12 13 14	MR. JERRY CAIN: And my answer was, yes, it certainly can be asked. RIP DANIELS: Ask the question is what I thought I heard you say, but not to require a in other words MR. JERRY CAIN: I don't make that decision. I don't make that decision. I don't make that decision. That decision is part of the record, and it is now part of the record, and will be considered. RIP DANIELS: So let me ask you this, is it
2 3 4 5 6 7 8 9 10 11 12 13 14 15	that's all. MR. JERRY CAIN: Reverend Gibbs. Mr. William Young? Johnny Lee I'm sorry, Mr. Young? WILLIAM YOUNG: No, no, Reverend Davis spoke for all the pastors. I was part of that group. MR. JERRY CAIN: Johnny Lee? Mr. Rip Daniels? RIP DANIELS: Good evening. And I've always said that there are simple answers to complex questions. I've got some simple questions that I think merit some answering. It's more than obvious that what the people here are saying,	2 3 4 5 6 7 8 9 10 11 12 13 14 15	MR. JERRY CAIN: And my answer was, yes, it certainly can be asked. RIP DANIELS: Ask the question is what I thought I heard you say, but not to require a in other words MR. JERRY CAIN: I don't make that decision. I don't make that decision. I don't make that decision. That decision is part of the record, and it is now part of the record, and will be considered. RIP DANIELS: So let me ask you this, is it proper for the North Gulfport Civic Club to
2 3 4 5 6 7 8 9 10 11 12 13 14	that's all. MR. JERRY CAIN: Reverend Gibbs. Mr. William Young? Johnny Lee I'm sorry, Mr. Young? WILLIAM YOUNG: No, no, Reverend Davis spoke for all the pastors. I was part of that group. MR. JERRY CAIN: Johnny Lee? Mr. Rip Daniels? RIP DANIELS: Good evening. And I've always said that there are simple answers to complex questions. I've got some simple questions that I think merit some answering. It's more than obvious that what the people here are saying, that the quality of life that they're	2 3 4 5 6 7 8 9 10 11 12 13 14 15 16	MR. JERRY CAIN: And my answer was, yes, it certainly can be asked. RIP DANIELS: Ask the question is what I thought I heard you say, but not to require a in other words MR. JERRY CAIN: I don't make that decision. I don't make that decision. I don't make that decision. That decision is part of the record, and it is now part of the record, and will be considered. RIP DANIELS: So let me ask you this, is it proper for the North Gulfport Civic Club to submit a permit or request a permit, would that
2 3 4 5 6 7 8 9 10 11 12 13 14 15 16	that's all. MR. JERRY CAIN: Reverend Gibbs. Mr. William Young? Johnny Lee I'm sorry, Mr. Young? WILLIAM YOUNG: No, no, Reverend Davis spoke for all the pastors. I was part of that group. MR. JERRY CAIN: Johnny Lee? Mr. Rip Daniels? RIP DANIELS: Good evening. And I've always said that there are simple answers to complex questions. I've got some simple questions that I think merit some answering. It's more than obvious that what the people here are saying, that the quality of life that they're experiencing here environmentally is already	2 3 4 5 6 7 8 9 10 11 12 13 14 15 16 17	MR. JERRY CAIN: And my answer was, yes, it certainly can be asked. RIP DANIELS: Ask the question is what I thought I heard you say, but not to require a in other words MR. JERRY CAIN: I don't make that decision. I don't make that decision. I don't make that decision. That decision is part of the record, and it is now part of the record, and will be considered. RIP DANIELS: So let me ask you this, is it proper for the North Gulfport Civic Club to submit a permit or request a permit, would that be the process whereby they can actually
2 3 4 5 6 7 8 9 10 11 12 13 14 15 16 17	that's all. MR. JERRY CAIN: Reverend Gibbs. Mr. William Young? Johnny Lee I'm sorry, Mr. Young? WILLIAM YOUNG: No, no, Reverend Davis spoke for all the pastors. I was part of that group. MR. JERRY CAIN: Johnny Lee? Mr. Rip Daniels? RIP DANIELS: Good evening. And I've always said that there are simple answers to complex questions. I've got some simple questions that I think merit some answering. It's more than obvious that what the people here are saying, that the quality of life that they're experiencing here environmentally is already bad. My question is, is whether there has been	2 3 4 5 6 7 8 9 10 11 12 13 14 15 16	MR. JERRY CAIN: And my answer was, yes, it certainly can be asked. RIP DANIELS: Ask the question is what I thought I heard you say, but not to require a in other words MR. JERRY CAIN: I don't make that decision. I don't make that decision. I don't make that decision. That decision is part of the record, and it is now part of the record, and will be considered. RIP DANIELS: So let me ask you this, is it proper for the North Gulfport Civic Club to submit a permit or request a permit, would that be the process whereby they can actually achieve a study on the quality of the
2 3 4 5 6 7 8 9 10 11 12 13 14 15 16 17 18 19 20	that's all. MR. JERRY CAIN: Reverend Gibbs. Mr. William Young? Johnny Lee I'm sorry, Mr. Young? WILLIAM YOUNG: No, no, Reverend Davis spoke for all the pastors. I was part of that group. MR. JERRY CAIN: Johnny Lee? Mr. Rip Daniels? RIP DANIELS: Good evening. And I've always said that there are simple answers to complex questions. I've got some simple questions that I think merit some answering. It's more than obvious that what the people here are saying, that the quality of life that they're experiencing here environmentally is already	2 3 4 5 6 7 8 9 10 11 12 13 14 15 16 17 18	MR. JERRY CAIN: And my answer was, yes, it certainly can be asked. RIP DANIELS: Ask the question is what I thought I heard you say, but not to require a in other words MR. JERRY CAIN: I don't make that decision. I don't make that decision. I don't make that decision. That decision is part of the record, and it is now part of the record, and will be considered. RIP DANIELS: So let me ask you this, is it proper for the North Gulfport Civic Club to submit a permit or request a permit, would that be the process whereby they can actually
2 3 4 5 6 7 8 9 10 11 12 13 14 15 16 17 18 19 20 21	that's all. MR. JERRY CAIN: Reverend Gibbs. Mr. William Young? Johnny Lee I'm sorry, Mr. Young? WILLIAM YOUNG: No, no, Reverend Davis spoke for all the pastors. I was part of that group. MR. JERRY CAIN: Johnny Lee? Mr. Rip Daniels? RIP DANIELS: Good evening. And I've always said that there are simple answers to complex questions. I've got some simple questions that I think merit some answering. It's more than obvious that what the people here are saying, that the quality of life that they're experiencing here environmentally is already bad. My question is, is whether there has been an environmental study on this area before the	2 3 4 5 6 7 8 9 10 11 12 13 14 15 16 17 18 19 20 21	MR. JERRY CAIN: And my answer was, yes, it certainly can be asked. RIP DANIELS: Ask the question is what I thought I heard you say, but not to require a in other words MR. JERRY CAIN: I don't make that decision. I don't make that decision. I don't make that decision. That decision is part of the record, and it is now part of the record, and will be considered. RIP DANIELS: So let me ask you this, is it proper for the North Gulfport Civic Club to submit a permit or request a permit, would that be the process whereby they can actually achieve a study on the quality of the environment that they have here now?
2 3 4 5 6 7 8 9 10 11 12 13 14 15 16 17 18 19 20 21 22	that's all. MR. JERRY CAIN: Reverend Gibbs. Mr. William Young? Johnny Lee I'm sorry, Mr. Young? WILLIAM YOUNG: No, no, Reverend Davis spoke for all the pastors. I was part of that group. MR. JERRY CAIN: Johnny Lee? Mr. Rip Daniels? RIP DANIELS: Good evening. And I've always said that there are simple answers to complex questions. I've got some simple questions that I think merit some answering. It's more than obvious that what the people here are saying, that the quality of life that they're experiencing here environmentally is already bad. My question is, is whether there has been an environmental study on this area before the hole? MR. JERRY CAIN: No.	2 3 4 5 6 7 8 9 10 11 12 13 14 15 16 17 18 19 20 21 22	MR. JERRY CAIN: And my answer was, yes, it certainly can be asked. RIP DANIELS: Ask the question is what I thought I heard you say, but not to require a in other words MR. JERRY CAIN: I don't make that decision. I don't make that decision. I don't make that decision. That decision is part of the record, and it is now part of the record, and will be considered. RIP DANIELS: So let me ask you this, is it proper for the North Gulfport Civic Club to submit a permit or request a permit, would that be the process whereby they can actually achieve a study on the quality of the environment that they have here now? MR. JERRY CAIN: I guess I don't understand the question.
2 3 4 5 6 7 8 9 10 11 12 13 14 15 16 17 18 19 20 21 22 23	that's all. MR. JERRY CAIN: Reverend Gibbs. Mr. William Young? Johnny Lee I'm sorry, Mr. Young? WILLIAM YOUNG: No, no, Reverend Davis spoke for all the pastors. I was part of that group. MR. JERRY CAIN: Johnny Lee? Mr. Rip Daniels? RIP DANIELS: Good evening. And I've always said that there are simple answers to complex questions. I've got some simple questions that I think merit some answering. It's more than obvious that what the people here are saying, that the quality of life that they're experiencing here environmentally is already bad. My question is, is whether there has been an environmental study on this area before the hole? MR. JERRY CAIN: No. RIP DANIELS:	2 3 4 5 6 7 8 9 10 11 12 13 14 15 16 17 18 19 20 21 22 23	MR. JERRY CAIN: And my answer was, yes, it certainly can be asked. RIP DANIELS: Ask the question is what I thought I heard you say, but not to require a in other words MR. JERRY CAIN: I don't make that decision. I don't make that decision. I don't make that decision. That decision is part of the record, and it is now part of the record, and will be considered. RIP DANIELS: So let me ask you this, is it proper for the North Gulfport Civic Club to submit a permit or request a permit, would that be the process whereby they can actually achieve a study on the quality of the environment that they have here now? MR. JERRY CAIN: I guess I don't understand the question. RIP DANIELS:
2 3 4 5 6 7 8 9 10 11 12 13 14 15 16 17 18 19 20 21 22 23 24	that's all. MR. JERRY CAIN: Reverend Gibbs. Mr. William Young? Johnny Lee I'm sorry, Mr. Young? WILLIAM YOUNG: No, no, Reverend Davis spoke for all the pastors. I was part of that group. MR. JERRY CAIN: Johnny Lee? Mr. Rip Daniels? RIP DANIELS: Good evening. And I've always said that there are simple answers to complex questions. I've got some simple questions that I think merit some answering. It's more than obvious that what the people here are saying, that the quality of life that they're experiencing here environmentally is already bad. My question is, is whether there has been an environmental study on this area before the hole? MR. JERRY CAIN: No. RIP DANIELS: Well, then my next question is,	2 3 4 5 6 7 8 9 10 11 12 13 14 15 16 17 18 19 20 21 22 23 24	MR. JERRY CAIN: And my answer was, yes, it certainly can be asked. RIP DANIELS: Ask the question is what I thought I heard you say, but not to require a in other words MR. JERRY CAIN: I don't make that decision. I don't make that decision. That decision is part of the record, and it is now part of the record, and will be considered. RIP DANIELS: So let me ask you this, is it proper for the North Gulfport Civic Club to submit a permit or request a permit, would that be the process whereby they can actually achieve a study on the quality of the environment that they have here now? MR. JERRY CAIN: I guess I don't understand the question. RIP DANIELS: Let me tell you the direction I'm
2 3 4 5 6 7 8 9 10 11 12 13 14 15 16 17 18 19 20 21 22 23	that's all. MR. JERRY CAIN: Reverend Gibbs. Mr. William Young? Johnny Lee I'm sorry, Mr. Young? WILLIAM YOUNG: No, no, Reverend Davis spoke for all the pastors. I was part of that group. MR. JERRY CAIN: Johnny Lee? Mr. Rip Daniels? RIP DANIELS: Good evening. And I've always said that there are simple answers to complex questions. I've got some simple questions that I think merit some answering. It's more than obvious that what the people here are saying, that the quality of life that they're experiencing here environmentally is already bad. My question is, is whether there has been an environmental study on this area before the hole? MR. JERRY CAIN: No. RIP DANIELS:	2 3 4 5 6 7 8 9 10 11 12 13 14 15 16 17 18 19 20 21 22 23	MR. JERRY CAIN: And my answer was, yes, it certainly can be asked. RIP DANIELS: Ask the question is what I thought I heard you say, but not to require a in other words MR. JERRY CAIN: I don't make that decision. I don't make that decision. I don't make that decision. That decision is part of the record, and it is now part of the record, and will be considered. RIP DANIELS: So let me ask you this, is it proper for the North Gulfport Civic Club to submit a permit or request a permit, would that be the process whereby they can actually achieve a study on the quality of the environment that they have here now? MR. JERRY CAIN: I guess I don't understand the question. RIP DANIELS:

23 (Pages 89 to 92)

		1	
	Page 93		Page 95
1	what I'm hearing is, and I don't certainly	1	particular group of streams have monitoring
2	blame you guys, it's obviously as a result of	2	when, I don't know.
3	deterioration and how things have been kept	3	RID DANIELS:
4	here, and basically the typography of the area.	4	Do you evaluate the amount of
5	What I'm hearing here is that you are	5	water that travels down the ditches, the
6	evaluating whether or not a project will impact	6	volume?
7	an area that hasn't, to this day, been	7	MR. JERRY CAIN:
8	evaluated?	8	And we are our agency is
9	MR. JERRY CAIN:	9	primarily charged with the quality of water.
10	I understand the question, and	10	Quality of water, not volume of water. Now, we
11	let me first off, the purpose of this	11	consider those things, but again, our primary
12	hearing is to evaluate the permit. Everyone	12	charge is quality of water. And what we do do
13	will be considered. We have limitations to	13	when we get concerns like this regarding the
14	what we can evaluate or not. There are things	14	quantity of water, is to make those concerns
15	that fall within the purview of the Department	15	known to those or to those people who do
16	of Environmental Quality, and we look at those	16	consider those things and are aware of those
17	things. The record, obviously, has gone way	17	concerns, provide that information to them.
18	afar of what's within our responsibility.	18	RIP DANIELS:
19	Particularly it goes to the area of local	19	So within your mission statement
20	planning and zoning and local land use.	20	that the gentleman read whereby it indicated
21	I would venture to say, though,	21	you were committed to maintaining a certain
22	that these kind of concerns will be heard by	22	quality and safety, could you explain the
23	those people who make these kind of decisions,	23	considerations that the DEQ gives to safety, is that to safety of the water, the safety of the
24 25	and it is a part of a public record that can be asked for by anyone, and be provided to	25	people in the area?
25	asked for by anyone, and be provided to		people in the area.
	Page 94		Page 96
1	whomever.	1	MR. JERRY CAIN:
2	RIP DANIELS:	2	It's another one of those
3	Let me be a little bit more	3	two-part answers. There are those things that
4	specific. In your evaluation of this project,	4	we have clear authority to require, and in the
5	do you evaluate the thoroughfare that the	5	sense of our authority, is the water quality
6	trucks will be traveling?	6	such that it will harm fish and wildlife, is
7	MR. JERRY CAIN:	7	the water of a quality such that it will harm
8	No, sir.	8	the use of it for recreation. If it were to be
9	RIP DANIELS:	9	a drinking water source, would it be safe to
10	Do you evaluate the ditches that	10	drink, those are the kind of safety issues that
11	the water will be traveling?	11	we look at. Second part of this question is,
12	MR. JERRY CAIN:	12	when there are other concerns, even though we
13	Yes, sir.	13	may not have direct regulatory authority, we
	MEMBER OF THE AUDIENCE:	14	try to influence the people that are doing the
14		15	activity to consider those things and to try to
15	Do you evaluate the quality of		address them Do we have regulatory outhority
15 16	that water that is traveling down the ditches?	16	address them. Do we have regulatory authority
15 16 17	that water that is traveling down the ditches? MR. JERRY CAIN:	16 17	on some of these bigger issues regarding safety
15 16 17 18	that water that is traveling down the ditches? MR. JERRY CAIN: Okay. And it's a two-part	16 17 18	on some of these bigger issues regarding safety after the mining is done, no, we don't.
15 16 17 18 19	that water that is traveling down the ditches? MR. JERRY CAIN: Okay. And it's a two-part answer. We will evaluate that condition for	16 17 18 19	on some of these bigger issues regarding safety after the mining is done, no, we don't. RIP DANIELS:
15 16 17 18 19 20	that water that is traveling down the ditches? MR. JERRY CAIN: Okay. And it's a two-part answer. We will evaluate that condition for discharge from the mining operation and those	16 17 18 19 20	on some of these bigger issues regarding safety after the mining is done, no, we don't. RIP DANIELS: Well, I'm asking about regulatory
15 16 17 18 19 20 21	that water that is traveling down the ditches? MR. JERRY CAIN: Okay. And it's a two-part answer. We will evaluate that condition for discharge from the mining operation and those conditions will be structured to protect the	16 17 18 19 20 21	on some of these bigger issues regarding safety after the mining is done, no, we don't. RIP DANIELS: Well, I'm asking about regulatory authority, now. I'm asking as to your what
15 16 17 18 19 20 21 22	that water that is traveling down the ditches? MR. JERRY CAIN: Okay. And it's a two-part answer. We will evaluate that condition for discharge from the mining operation and those conditions will be structured to protect the downstream waters. We as an agency have to do	16 17 18 19 20	on some of these bigger issues regarding safety after the mining is done, no, we don't. RIP DANIELS: Well, I'm asking about regulatory authority, now. I'm asking as to your what you are the information you gather and the
15 16 17 18 19 20 21 22 23	that water that is traveling down the ditches? MR. JERRY CAIN: Okay. And it's a two-part answer. We will evaluate that condition for discharge from the mining operation and those conditions will be structured to protect the downstream waters. We as an agency have to do monitoring upstream, and that is part of an	16 17 18 19 20 21 22	on some of these bigger issues regarding safety after the mining is done, no, we don't. RIP DANIELS: Well, I'm asking about regulatory authority, now. I'm asking as to your what
15 16 17 18 19 20 21 22	that water that is traveling down the ditches? MR. JERRY CAIN: Okay. And it's a two-part answer. We will evaluate that condition for discharge from the mining operation and those conditions will be structured to protect the downstream waters. We as an agency have to do	16 17 18 19 20 21 22 23	on some of these bigger issues regarding safety after the mining is done, no, we don't. RIP DANIELS: Well, I'm asking about regulatory authority, now. I'm asking as to your what you are the information you gather and the extent to which you use it, because it's not so

24 (Pages 93 to 96)

		1	
	Page 97		Page 99
1	I understand, but there are very	1	In other words, if, in fact, it
2	fine lines we have to operate by.	2	makes worse an area that is determined
3	RIP DANIELS:	3	stressed, then you would obviously consider
4	So you don't evaluate the air?	4	that?
5	MR. JERRY CAIN:	5	MR. JERRY CAIN:
6	We do evaluate the air.	6	Absolutely.
7	RIP DANIELS:	7	RID DANIELS:
8	Oh, okay. So you do evaluate the	8	So with that said then it would
9	air.	9	stand to reason you would have already
10	MR. JERRY CAIN:	10	evaluated the area.
11	I'm sorry, but you asked me about	11	MR. JERRY CAIN:
12	water. We evaluate air, water, and land. So	12 13	I understand now. In terms of
14	yes. RIP DANIELS:	13	water quality, air quality, and land, I'm being honest.
15	So you evaluate the air, water,	14	RIP DANIELS:
16	and land as per the safety then of the	16	I can understand, but you didn't
17	citizens?	17	say volume.
18	MR. JERRY CAIN:	18	MR. JERRY CAIN;
19	Yes, sir, in the context of does	19	Volume is outside of our
20	it meet standards, can it meet the designated	20	authority.
21	uses.	21	RIP DANIELS:
22	RIP DANIELS:	22	Did I not hear you, you evaluate
23	So given those perimeters, and I	23	the amount of water in the ditches?
24	promise you, I'm about at the end of this.	24	MR. JERRY CAIN:
25	Given those parameters, you are evaluating this	25	Quality of the water in the
	Page 98		Page 100
1	project's impact on the safety and the quality	1	ditches.
	of life?	2	RIP DANIELS:
3	MR. JERRY CAIN:	3	So the volume is not something,
4	Yes.	4	the amount of water, the two million
5	RIP DANIELS:	5	MR. JERRY CAIN:
6	As per the environment for these	6	We do not have the regulatory
7	people?	7	authority, but it is something there are
8	MR. JERRY CAIN:	8	agencies who consider that. Local city
9	Yes, sir.	9	government has, and I don't know who in
10	RIP DANIELS:	10	Gulfport, but many times local and county
11	Without evaluating the quality of	11	governments have requirements that speak
12	life now? In other words, at what point do you	12	directly to volumes of water.
13	come up with a normal. Are you saying did	13	RIP DANIELS:
14	here is my question, are you saying with your	14	Lastly, I would simply request
15	evaluation, what you are giving the board to	15	this, I would hope that the DEQ would give some
16	permit, are you suggesting that it would not	16	consideration, particularly in this project, to
17	adversely impact an area that is already impacted?	17 18	the fact that had it been submitted as a development of an unscale need to improve the
18	MR. JERRY CAIN:	18	development of an upscale pond to improve the area, it may have been a different story, but
20	If it has an adverse impact it	20	what we're talking about here is a strip mine.
20	would adversely impact an area whether it was	20	Now, granted, obviously that's not within your
22	impacted before or not. If it has an adverse	22	parameter, but I think what is within your
23	impact, it would impact burdened areas as	23	parameter is this, please gauge this project
24	opposed to previously impacted areas.	24	now based not upon the environmental quality of
25	RIP DANIELS:	25	the project going forward, but evaluate it
L			

25 (Pages 97 to 100)

	Page 101		Page 103
1	based upon the environmental impact of an	1	already has asthma kids and other breathing
2	already stressed area. It is not whether it is	2	related problems at the highest in the school
3	an environmentally friendly development, it is	3	district.
4	whether it is an environmentally unfriendly	4	Also, as well, someone else said,
5	project based upon an environment that is not	5	if this community has to be stuck with this
6	conducive. Thank you.	6	project, my question to Mr. Fore is this, are
7	MR. JERRY CAIN:	7	you going to put some money where your mouth is
8	Mr. Daniels, what you are	8	and where your project is and fund us to
9	describing is called cumulative effects, and	9	educate the parents, the community, and the
10	that's something that we will.	10	children on preventative measures for the
11	We have gone through, I believe,	11	illnesses that may arise because I assure you
12	everyone that had indicated that they would	12	they will. These children are in recess out
13	like to speak. I would now like to open the	13	here in the yard, so when this digging and the
14	floor up to anyone that has not yet spoken	14	dust is going on, these children are out here
15	here.	15	playing. So I've watched Mr. Fore throughout
16	MR. PHIL BASS:	16	this night smile, and laugh, asthma is a life
17	Let me say something real quick,	17	threatening emergency.
18	because we have some folks who are getting up	18	Mr. Fore has every right to do
19	to leave. We've been here for about two and a	19	what he wants to do with his property, but he
20	half hours, why don't we take about two minutes	20	has no right to endanger the lives of our
21	to stand up and stretch and then we will start	21	children.
22	this again.	22	MR. JERRY CAIN:
23	(SHORT BREAK)	23	I believe this gentleman.
24	MR. JERRY CAIN:	24	LAWRENCE COLLIN:
25	I want to open the floor now to	25	Lawrence Collins, I live at 3503
	Page 102		Page 104
1	people that have not spoken, and I believe	1	Meadowlark Drive across from Mrs. Fredericks,
2	would you please state your name.	2	and I've been there since 1966. I came here
3	MARJORIE HOLSLEY:	3	with the Air Force, and Gulfport is not the
4	My name is Marjorie Holsley, and	4	only place I've lived but it is my home now and
5	I would like to address this project from a	5	where we reared our children.
6	health perspective. First of all, I am a	6	Now, I have sat and listened and
7	school nurse here at 28th Street Elementary,	7	this is not the first meeting I have been in.
8	and I've heard a loft of talk about the quality	8	We are at a great disadvantage. We're required
9	of air. This school has a 23 percent asthma	9	to come, and plead, and cry, and beg, and
10	rate already. As opposed to other schools in	10	explain to you that you might tell the board
11	the district that have a seven percent, nine	11	how we feel. And Mr. Fore can sit over there
12	percent, twelve percent asthma rate, this	12	and not have to say a word because his money

- 21 I heard Mr. Fore said that --22 make a statement that we don't understand,
- 23 about some of our statements are not true, we

school already has an asthma rate of 23

I'm concerned about the stagnant

water because the kids are going to play in it,

not eradicated the West Nile Virus yet and all

that's naturally attractive to them. We have

along with other water born diseases that

13

14

15

16

17

18

19

20

percent.

follow that.

- 24 don't understand. Mr. Fore, I do understand 25
  - that the particular area you are talking about
- give that board, you can't tell them how I feel right now. They're not looking at me, they
- 20 21 didn't hear that senior mother or grandmother

pays for you and your salary and we pay as

taxpayers, but he get the benefit and we've got

And nothing against you all

but this statement I want to make, you can't

because I don't know you and you don't know me,

- 22 over there. They didn't hear Reverend Davis,
- 23 president of our ministers alliance, you see.
- 24 And so we're being already slighted. The next
- 25 thing is, we -- maybe somebody else thinks like

13

14

15

16

17

18

19

to sweat.

	Page 105		Page 10
1	the mayor did, that we're all dumb bastards.	1	I understand. Let me speak to
	Now we don't need Reverend Jesse		that. That's a good opportunity. I sit here,
2		$\begin{vmatrix} 2\\ 3 \end{vmatrix}$	and the first thing I did when I looked at this
3	Jackson and the other nationally known artistic		
4	people, we live here. This is our home. And	4	pane, it was obviously a difference, but let me
5	so there ought to come a time when we ought to	5	tell you, I think what we bring is people that
6	be able to get together and be able to do	6	are working on the particular project we are
7	things decent and in order. Together we	7	discussing. Now, I could bring people here
8	achieve the extraordinary. Amen. We can do	8	that weren't working on this project, but that
9	that. And I would like to at this time just	9	would be disingenuous of us. We have engineers
10	quote a saying from Albert Einstein, since I'm	10	and geologists that are black and are women
11	not so bright. Albert Einstein said, "Peace	11	that work on my staff, and they get the same
12	cannot be kept by force, it can only be	12	opportunities to come to these meetings and to
13	achieved by understanding." Amen. That's all	13	discuss this. But we don't make I mean,
		14	that's kind of like lying and deceitful to you
14	we're asking, that somebody would understand		
15	our predicament. That's all we're asking.	15	if we bring people here that aren't working on
16	That's all we're asking. That's all we're	16	this project. Then you ask them a question and
17	asking tonight, is that somebody would	17	they don't know what you are talking about. So
18	understand. And I hope when you go back to	18	what does that do for us?
19	make your report, tell them, those people are	19	WILLIAM MARTIN:
20	serious. This is not a game to us. And if	20	I understand that.
21	not, tell us what the next step is after you	21	MR. PHIL BASS:
22	approve the permit. Tell us what the next step	22	Let me add to that, Mr. Martin.
23	is. Amen.	23	We have a young lady, she is my age and she
23 24	MR. JERRY CAIN:	24	looks a lot better than I do, Gloria Tatum,
	MIR. JERRI CAIN.		
	Descend Calling again I will	1 25	who is our environmental justice coordinator
25	Reverend Collins, again, I will Page 106	25	who is our environmental justice coordinator,
	Page 106	25	Page 1 and Gloria would be here tonight except she is
25	Page 106 talk to you about the process, where we go from		Page 1 and Gloria would be here tonight except she is giving birth to a grand baby. So she had
25 1 2	Page 106 talk to you about the process, where we go from here. Before I do that, though, let me see if	1	Page 1 and Gloria would be here tonight except she is giving birth to a grand baby. So she had
25 1 2 3	Page 106 talk to you about the process, where we go from here. Before I do that, though, let me see if some of these other people want to go ahead and	1 2 3	Page 1 and Gloria would be here tonight except she is giving birth to a grand baby. So she had another priority. But Gloria wanted to be
25 1 2 3 4	Page 106 talk to you about the process, where we go from here. Before I do that, though, let me see if some of these other people want to go ahead and make their comments.	1 2 3 4	Page 1 and Gloria would be here tonight except she is giving birth to a grand baby. So she had another priority. But Gloria wanted to be here. You are going to see Gloria down here
25 1 2 3 4 5	Page 106 talk to you about the process, where we go from here. Before I do that, though, let me see if some of these other people want to go ahead and make their comments. WILLIAM MARTIN:	1 2 3 4 5	Page 1 and Gloria would be here tonight except she is giving birth to a grand baby. So she had another priority. But Gloria wanted to be here. You are going to see Gloria down here working with your community. DEQ recognizes
25 1 2 3 4 5 6	Page 106 talk to you about the process, where we go from here. Before I do that, though, let me see if some of these other people want to go ahead and make their comments. WILLIAM MARTIN: Good evening, my name is William	1 2 3 4 5 6	Page 1 and Gloria would be here tonight except she is giving birth to a grand baby. So she had another priority. But Gloria wanted to be here. You are going to see Gloria down here working with your community. DEQ recognizes that we need to be working in the environmental
25 1 2 3 4 5 6 7	Page 106 talk to you about the process, where we go from here. Before I do that, though, let me see if some of these other people want to go ahead and make their comments. WILLIAM MARTIN: Good evening, my name is William Martin. I'm the supervisor of District 4 which	1 2 3 4 5 6 7	Page 1 and Gloria would be here tonight except she is giving birth to a grand baby. So she had another priority. But Gloria wanted to be here. You are going to see Gloria down here working with your community. DEQ recognizes that we need to be working in the environmental justice arena and Gloria is doing a very good
25 1 2 3 4 5 6 7 8	Page 106 talk to you about the process, where we go from here. Before I do that, though, let me see if some of these other people want to go ahead and make their comments. WILLIAM MARTIN: Good evening, my name is William Martin. I'm the supervisor of District 4 which represents this area. Now, let me ask a	1 2 3 4 5 6 7 8	Page 1 and Gloria would be here tonight except she is giving birth to a grand baby. So she had another priority. But Gloria wanted to be here. You are going to see Gloria down here working with your community. DEQ recognizes that we need to be working in the environmental justice arena and Gloria is doing a very good job in helping us do that. So you will have
25 1 2 3 4 5 6 7 8 9	Page 106 talk to you about the process, where we go from here. Before I do that, though, let me see if some of these other people want to go ahead and make their comments. WILLIAM MARTIN: Good evening, my name is William Martin. I'm the supervisor of District 4 which represents this area. Now, let me ask a question first of all, is everybody up here	1 2 3 4 5 6 7 8 9	Page 1 and Gloria would be here tonight except she is giving birth to a grand baby. So she had another priority. But Gloria wanted to be here. You are going to see Gloria down here working with your community. DEQ recognizes that we need to be working in the environmental justice arena and Gloria is doing a very good job in helping us do that. So you will have the opportunity to work with Gloria and other
25 1 2 3 4 5 6 7 8 9 10	Page 106 talk to you about the process, where we go from here. Before I do that, though, let me see if some of these other people want to go ahead and make their comments. WILLIAM MARTIN: Good evening, my name is William Martin. I'm the supervisor of District 4 which represents this area. Now, let me ask a question first of all, is everybody up here from the DEQ?	1 2 3 4 5 6 7 8 9 10	Page 1 and Gloria would be here tonight except she is giving birth to a grand baby. So she had another priority. But Gloria wanted to be here. You are going to see Gloria down here working with your community. DEQ recognizes that we need to be working in the environmental justice arena and Gloria is doing a very good job in helping us do that. So you will have the opportunity to work with Gloria and other members of our staff.
25 1 2 3 4 5 6 7 8 9 10 11	Page 106 talk to you about the process, where we go from here. Before I do that, though, let me see if some of these other people want to go ahead and make their comments. WILLIAM MARTIN: Good evening, my name is William Martin. I'm the supervisor of District 4 which represents this area. Now, let me ask a question first of all, is everybody up here from the DEQ? MR. JERRY CAIN:	1 2 3 4 5 6 7 8 9 10 11	Page 1 and Gloria would be here tonight except she is giving birth to a grand baby. So she had another priority. But Gloria wanted to be here. You are going to see Gloria down here working with your community. DEQ recognizes that we need to be working in the environmental justice arena and Gloria is doing a very good job in helping us do that. So you will have the opportunity to work with Gloria and other members of our staff. WILLIAM MARTIN:
25 1 2 3 4 5 6 7 8 9 10	Page 106 talk to you about the process, where we go from here. Before I do that, though, let me see if some of these other people want to go ahead and make their comments. WILLIAM MARTIN: Good evening, my name is William Martin. I'm the supervisor of District 4 which represents this area. Now, let me ask a question first of all, is everybody up here from the DEQ?	1 2 3 4 5 6 7 8 9 10 11 12	Page 1 and Gloria would be here tonight except she is giving birth to a grand baby. So she had another priority. But Gloria wanted to be here. You are going to see Gloria down here working with your community. DEQ recognizes that we need to be working in the environmental justice arena and Gloria is doing a very good job in helping us do that. So you will have the opportunity to work with Gloria and other members of our staff. WILLIAM MARTIN: Thank you. Secondly, in the last
25 1 2 3 4 5 6 7 8 9 10 11	Page 106 talk to you about the process, where we go from here. Before I do that, though, let me see if some of these other people want to go ahead and make their comments. WILLIAM MARTIN: Good evening, my name is William Martin. I'm the supervisor of District 4 which represents this area. Now, let me ask a question first of all, is everybody up here from the DEQ? MR. JERRY CAIN:	1 2 3 4 5 6 7 8 9 10 11	Page 1 and Gloria would be here tonight except she is giving birth to a grand baby. So she had another priority. But Gloria wanted to be here. You are going to see Gloria down here working with your community. DEQ recognizes that we need to be working in the environmental justice arena and Gloria is doing a very good job in helping us do that. So you will have the opportunity to work with Gloria and other members of our staff. WILLIAM MARTIN: Thank you. Secondly, in the last several months, I've had unfortunately too much
25 1 2 3 4 5 6 7 8 9 10 11 12 13	Page 106 talk to you about the process, where we go from here. Before I do that, though, let me see if some of these other people want to go ahead and make their comments. WILLIAM MARTIN: Good evening, my name is William Martin. I'm the supervisor of District 4 which represents this area. Now, let me ask a question first of all, is everybody up here from the DEQ? MR. JERRY CAIN: Except for the court reporter,	1 2 3 4 5 6 7 8 9 10 11 12	Page 14 and Gloria would be here tonight except she is giving birth to a grand baby. So she had another priority. But Gloria wanted to be here. You are going to see Gloria down here working with your community. DEQ recognizes that we need to be working in the environmental justice arena and Gloria is doing a very good job in helping us do that. So you will have the opportunity to work with Gloria and other members of our staff. WILLIAM MARTIN: Thank you. Secondly, in the last
25 1 2 3 4 5 6 7 8 9 10 11 12 13 14	Page 106 talk to you about the process, where we go from here. Before I do that, though, let me see if some of these other people want to go ahead and make their comments. WILLIAM MARTIN: Good evening, my name is William Martin. I'm the supervisor of District 4 which represents this area. Now, let me ask a question first of all, is everybody up here from the DEQ? MR. JERRY CAIN: Except for the court reporter, yes. WILLIAM MARTIN:	1 2 3 4 5 6 7 8 9 10 11 12 13	Page 1 and Gloria would be here tonight except she is giving birth to a grand baby. So she had another priority. But Gloria wanted to be here. You are going to see Gloria down here working with your community. DEQ recognizes that we need to be working in the environmental justice arena and Gloria is doing a very good job in helping us do that. So you will have the opportunity to work with Gloria and other members of our staff. WILLIAM MARTIN: Thank you. Secondly, in the last several months, I've had unfortunately too much
25 1 2 3 4 5 6 7 8 9 10 11 12 13 14 15	Page 106 talk to you about the process, where we go from here. Before I do that, though, let me see if some of these other people want to go ahead and make their comments. WILLIAM MARTIN: Good evening, my name is William Martin. I'm the supervisor of District 4 which represents this area. Now, let me ask a question first of all, is everybody up here from the DEQ? MR. JERRY CAIN: Except for the court reporter, yes. WILLIAM MARTIN: Are there any black people at	1 2 3 4 5 6 7 8 9 10 11 12 13 14 15	Page 14 and Gloria would be here tonight except she is giving birth to a grand baby. So she had another priority. But Gloria wanted to be here. You are going to see Gloria down here working with your community. DEQ recognizes that we need to be working in the environmental justice arena and Gloria is doing a very good job in helping us do that. So you will have the opportunity to work with Gloria and other members of our staff. WILLIAM MARTIN: Thank you. Secondly, in the last several months, I've had unfortunately too much contact with DEQ. And it has involved the Turkey Creek area, so I understand that you
25 1 2 3 4 5 6 7 8 9 10 11 12 13 14 15 16	Page 106 talk to you about the process, where we go from here. Before I do that, though, let me see if some of these other people want to go ahead and make their comments. WILLIAM MARTIN: Good evening, my name is William Martin. I'm the supervisor of District 4 which represents this area. Now, let me ask a question first of all, is everybody up here from the DEQ? MR. JERRY CAIN: Except for the court reporter, yes. WILLIAM MARTIN: Are there any black people at DEQ?	1 2 3 4 5 6 7 8 9 10 11 12 13 14 15 16	Page 14 and Gloria would be here tonight except she is giving birth to a grand baby. So she had another priority. But Gloria wanted to be here. You are going to see Gloria down here working with your community. DEQ recognizes that we need to be working in the environmental justice arena and Gloria is doing a very good job in helping us do that. So you will have the opportunity to work with Gloria and other members of our staff. WILLIAM MARTIN: Thank you. Secondly, in the last several months, I've had unfortunately too much contact with DEQ. And it has involved the Turkey Creek area, so I understand that you have a permitting part and you have an
25 1 2 3 4 5 6 7 8 9 10 11 12 13 14 15 16 17	Page 106 talk to you about the process, where we go from here. Before I do that, though, let me see if some of these other people want to go ahead and make their comments. WILLIAM MARTIN: Good evening, my name is William Martin. I'm the supervisor of District 4 which represents this area. Now, let me ask a question first of all, is everybody up here from the DEQ? MR. JERRY CAIN: Except for the court reporter, yes. WILLIAM MARTIN: Are there any black people at DEQ? MR. JERRY CAIN:	1 2 3 4 5 6 7 8 9 10 11 12 13 14 15 16 17	Page 11 and Gloria would be here tonight except she is giving birth to a grand baby. So she had another priority. But Gloria wanted to be here. You are going to see Gloria down here working with your community. DEQ recognizes that we need to be working in the environmental justice arena and Gloria is doing a very good job in helping us do that. So you will have the opportunity to work with Gloria and other members of our staff. WILLIAM MARTIN: Thank you. Secondly, in the last several months, I've had unfortunately too much contact with DEQ. And it has involved the Turkey Creek area, so I understand that you have a permitting part and you have an enforcement part. Now, the enforcement part is
25 1 2 3 4 5 6 7 8 9 10 11 12 13 14 15 16 17 18	Page 106 talk to you about the process, where we go from here. Before I do that, though, let me see if some of these other people want to go ahead and make their comments. WILLIAM MARTIN: Good evening, my name is William Martin. I'm the supervisor of District 4 which represents this area. Now, let me ask a question first of all, is everybody up here from the DEQ? MR. JERRY CAIN: Except for the court reporter, yes. WILLIAM MARTIN: Are there any black people at DEQ? MR. JERRY CAIN: Yes, there are.	1 2 3 4 5 6 7 8 9 10 11 12 13 14 15 16 17 18	Page 11 and Gloria would be here tonight except she is giving birth to a grand baby. So she had another priority. But Gloria wanted to be here. You are going to see Gloria down here working with your community. DEQ recognizes that we need to be working in the environmental justice arena and Gloria is doing a very good job in helping us do that. So you will have the opportunity to work with Gloria and other members of our staff. WILLIAM MARTIN: Thank you. Secondly, in the last several months, I've had unfortunately too much contact with DEQ. And it has involved the Turkey Creek area, so I understand that you have a permitting part and you have an enforcement part. Now, the enforcement part is supposed to make sure that the permitting
25 1 2 3 4 5 6 7 8 9 10 11 12 13 14 15 16 17 18 19	Page 106 talk to you about the process, where we go from here. Before I do that, though, let me see if some of these other people want to go ahead and make their comments. WILLIAM MARTIN: Good evening, my name is William Martin. I'm the supervisor of District 4 which represents this area. Now, let me ask a question first of all, is everybody up here from the DEQ? MR. JERRY CAIN: Except for the court reporter, yes. WILLIAM MARTIN: Are there any black people at DEQ? MR. JERRY CAIN: Yes, there are. WILLIAM MARTIN:	1 2 3 4 5 6 7 8 9 10 11 12 13 14 15 16 17 18 19	Page 1 and Gloria would be here tonight except she is giving birth to a grand baby. So she had another priority. But Gloria wanted to be here. You are going to see Gloria down here working with your community. DEQ recognizes that we need to be working in the environmental justice arena and Gloria is doing a very good job in helping us do that. So you will have the opportunity to work with Gloria and other members of our staff. WILLIAM MARTIN: Thank you. Secondly, in the last several months, I've had unfortunately too much contact with DEQ. And it has involved the Turkey Creek area, so I understand that you have a permitting part and you have an enforcement part. Now, the enforcement part is supposed to make sure that the permitting whoever receives the permit does what they're
25 1 2 3 4 5 6 7 8 9 10 11 12 13 14 15 16 17 18 19 20	Page 106 talk to you about the process, where we go from here. Before I do that, though, let me see if some of these other people want to go ahead and make their comments. WILLIAM MARTIN: Good evening, my name is William Martin. I'm the supervisor of District 4 which represents this area. Now, let me ask a question first of all, is everybody up here from the DEQ? MR. JERRY CAIN: Except for the court reporter, yes. WILLIAM MARTIN: Are there any black people at DEQ? MR. JERRY CAIN: Yes, there are. WILLIAM MARTIN: I would like the next time you	1 2 3 4 5 6 7 8 9 10 11 12 13 14 15 16 17 18 19 20	Page 1 and Gloria would be here tonight except she is giving birth to a grand baby. So she had another priority. But Gloria wanted to be here. You are going to see Gloria down here working with your community. DEQ recognizes that we need to be working in the environmental justice arena and Gloria is doing a very good job in helping us do that. So you will have the opportunity to work with Gloria and other members of our staff. WILLIAM MARTIN: Thank you. Secondly, in the last several months, I've had unfortunately too much contact with DEQ. And it has involved the Turkey Creek area, so I understand that you have a permitting part and you have an enforcement part. Now, the enforcement part is supposed to make sure that the permitting whoever receives the permit does what they're supposed to do. But we've learned dealing with
25 1 2 3 4 5 6 7 8 9 10 11 12 13 14 15 16 17 18 19 20 21	Page 106 talk to you about the process, where we go from here. Before I do that, though, let me see if some of these other people want to go ahead and make their comments. WILLIAM MARTIN: Good evening, my name is William Martin. I'm the supervisor of District 4 which represents this area. Now, let me ask a question first of all, is everybody up here from the DEQ? MR. JERRY CAIN: Except for the court reporter, yes. WILLIAM MARTIN: Are there any black people at DEQ? MR. JERRY CAIN: Yes, there are. WILLIAM MARTIN: I would like the next time you come to a minority neighborhood where the	1 2 3 4 5 6 7 8 9 10 11 12 13 14 15 16 17 18 19 20 21	Page 1 and Gloria would be here tonight except she is giving birth to a grand baby. So she had another priority. But Gloria wanted to be here. You are going to see Gloria down here working with your community. DEQ recognizes that we need to be working in the environmental justice arena and Gloria is doing a very good job in helping us do that. So you will have the opportunity to work with Gloria and other members of our staff. WILLIAM MARTIN: Thank you. Secondly, in the last several months, I've had unfortunately too much contact with DEQ. And it has involved the Turkey Creek area, so I understand that you have a permitting part and you have an enforcement part. Now, the enforcement part is supposed to make sure that the permitting whoever receives the permit does what they're supposed to do. But we've learned dealing with the Turkey Creek that an area that's been
25 1 2 3 4 5 6 7 8 9 10 11 12 13 14 15 16 17 18 19 20 21 22	Page 106 talk to you about the process, where we go from here. Before I do that, though, let me see if some of these other people want to go ahead and make their comments. WILLIAM MARTIN: Good evening, my name is William Martin. I'm the supervisor of District 4 which represents this area. Now, let me ask a question first of all, is everybody up here from the DEQ? MR. JERRY CAIN: Except for the court reporter, yes. WILLIAM MARTIN: Are there any black people at DEQ? MR. JERRY CAIN: Yes, there are. WILLIAM MARTIN: I would like the next time you come to a minority neighborhood where the issues are what's going to affect the minority	1 2 3 4 5 6 7 8 9 10 11 12 13 14 15 16 17 18 19 20 21 22	Page 1 and Gloria would be here tonight except she is giving birth to a grand baby. So she had another priority. But Gloria wanted to be here. You are going to see Gloria down here working with your community. DEQ recognizes that we need to be working in the environmental justice arena and Gloria is doing a very good job in helping us do that. So you will have the opportunity to work with Gloria and other members of our staff. WILLIAM MARTIN: Thank you. Secondly, in the last several months, I've had unfortunately too much contact with DEQ. And it has involved the Turkey Creek area, so I understand that you have a permitting part and you have an enforcement part. Now, the enforcement part is supposed to make sure that the permitting whoever receives the permit does what they're supposed to do. But we've learned dealing with the Turkey Creek that an area that's been dumping into the Turkey Creek with a permit
25 1 2 3 4 5 6 7 8 9 10 11 12 13 14 15 16 17 18 19 20 21 22 23	Page 106 talk to you about the process, where we go from here. Before I do that, though, let me see if some of these other people want to go ahead and make their comments. WILLIAM MARTIN: Good evening, my name is William Martin. I'm the supervisor of District 4 which represents this area. Now, let me ask a question first of all, is everybody up here from the DEQ? MR. JERRY CAIN: Except for the court reporter, yes. WILLIAM MARTIN: Are there any black people at DEQ? MR. JERRY CAIN: Yes, there are. WILLIAM MARTIN: I would like the next time you come to a minority neighborhood where the	1 2 3 4 5 6 7 8 9 10 11 12 13 14 15 16 17 18 19 20 21 22 23	Page 14 and Gloria would be here tonight except she is giving birth to a grand baby. So she had another priority. But Gloria wanted to be here. You are going to see Gloria down here working with your community. DEQ recognizes that we need to be working in the environmental justice arena and Gloria is doing a very good job in helping us do that. So you will have the opportunity to work with Gloria and other members of our staff. WILLIAM MARTIN: Thank you. Secondly, in the last several months, I've had unfortunately too much contact with DEQ. And it has involved the Turkey Creek area, so I understand that you have a permitting part and you have an enforcement part. Now, the enforcement part is supposed to make sure that the permitting whoever receives the permit does what they're supposed to do. But we've learned dealing with the Turkey Creek that an area that's been dumping into the Turkey Creek with a permit hasn't been permitted for a year and a half.
25 1 2 3 4 5 6 7 8 9 10 11 12 13 14 15 16 17 18 19 20 21 22	Page 106 talk to you about the process, where we go from here. Before I do that, though, let me see if some of these other people want to go ahead and make their comments. WILLIAM MARTIN: Good evening, my name is William Martin. I'm the supervisor of District 4 which represents this area. Now, let me ask a question first of all, is everybody up here from the DEQ? MR. JERRY CAIN: Except for the court reporter, yes. WILLIAM MARTIN: Are there any black people at DEQ? MR. JERRY CAIN: Yes, there are. WILLIAM MARTIN: I would like the next time you come to a minority neighborhood where the issues are what's going to affect the minority	1 2 3 4 5 6 7 8 9 10 11 12 13 14 15 16 17 18 19 20 21 22	Page 14 and Gloria would be here tonight except she is giving birth to a grand baby. So she had another priority. But Gloria wanted to be here. You are going to see Gloria down here working with your community. DEQ recognizes that we need to be working in the environmental justice arena and Gloria is doing a very good job in helping us do that. So you will have the opportunity to work with Gloria and other members of our staff. WILLIAM MARTIN: Thank you. Secondly, in the last several months, I've had unfortunately too much contact with DEQ. And it has involved the Turkey Creek area, so I understand that you have a permitting part and you have an enforcement part. Now, the enforcement part is supposed to make sure that the permitting whoever receives the permit does what they're supposed to do. But we've learned dealing with the Turkey Creek that an area that's been dumping into the Turkey Creek with a permit

27 (Pages 105 to 108)

	Page 109		Page 111
1	completed that permit, reapplication for that	1	that you're on the permitting end of this, we
2	permit.	2	understand that the final decision is going to
$\begin{vmatrix} 2\\3 \end{vmatrix}$	So are we going to be assured	3	be made by the city, but I think we need to
4	that we are going to have, if in fact this	4	bring as citizens, we are going to have to
5	project is allowed, that the enforcement part	5	bring the power to bear on the city officials.
6	of DEQ is going to enforce?	6	That's where we are going to have to stop this.
7	MR. JERRY CAIN:	7	I see that. And we have to let our officials
8	Yes, sir.	8	know that if they're not going to support us,
9	WILLIAM MARTIN:	9	they're not going to represent us in our best
10	That's my question, because it's	10	interest, then when it's time to vote, we've
11	been my experience right now that it hasn't	11	got to go and vote. Find somebody that will.
12	been done right now in the Turkey Creek area.	12	Thank you.
13	MR. JERRY CAIN:	13	MR. JERRY CAIN:
14	Yes, sir. And I'm familiar with	14	Just a couple things real quick.
15	the specific project you are talking about.	15	I've heard over and over again this is a
16	All I can say is that we have a limited number	16	decision that's been made. That is not true.
17	of resources, we're trying to issue permits as	17	You know, we could certainly all, and you might
18	quickly as we can for those facilities that	18	imagine, find other things to do on a Tuesday
19	already have permits and have insured that	19	evening than stand up here and have to feel
20	they're within compliance, and I'm going to be	20	compassion that we have. But we have to do
21	completely honest with you, with the limited	21	that so that we can gather all the information,
22	resources we have we literally cannot be on	22	and that information is being made available so
23	every day, on every project. So we have to	23	that everything can be considered before the
24	rely on the public to tell us when they see	24	decision is made. I can't tell you whether it
25	things, and then we, I can assure you, that we	25	will or will not be made. And I can tell you
	Page 110		Page 112
1	investigate every complaint we receive. Every	1	that everything that has been said here and is
2	single one. And sometimes there's merit,	2	submitted will be presented to the permitting
3	sometimes there's not, but one of the tools we	3	board. Yes, sir.
4	use because Mississippi is like every other	4	JAMES BLACK:
5	state, we can't just fund everything we would	5	I'm James Black, I'm with Faith
6	like to have. We would like to have twice the	6	Chapel (INAUDIBLE) environmental justice. This
7	staff we have, but there are other priorities	7	is, as much as anything, an EJ issue,
8	in the state.	8	environmental justice issue. You mentioned
9	WILLIAM MARTIN:	9	Gloria Tatum, I wish she was here tonight, too.
10	I understand. I understand that,		Historically in Afro-American
11	but all I'm saying is, if we're already	11 12	communities manufacturing and other capacities always end up in our communities. I believe
12	experiencing a situation with other water	12	Mr. Fore owns some 100 acres over there in
13	quality issues that aren't being enforced, you	14	Edgewater Estates, if I'm correct, building a
14	know, and now we're going to add to that potential, if this is approved, then we're	15	subdivision there. I live in Edgewater
15 16	going to have to increase the number of people	16	Estates. There is no way in the world those
10	that are enforcing, or something is going to	17	white folks would let him cover over there and
18	have to be done. I mean, I called DEQ first	18	dig some holes in that ground. In District 4,
19		19	according to CDC has it's Number 2 in the state
	I called, and then I said it on a state	0	in lead poisoning of children. Right over here
20	I called, and then I said it on a state television program, then I wrote two letters.	20	· · · ·
20 21	television program, then I wrote two letters. Then I had to finally have a meeting before I	21	in Turkey Creek, the Navy base, and DEQ did the
	television program, then I wrote two letters.	21 22	in Turkey Creek, the Navy base, and DEQ did the testing, dioxin spilled from the Navy base that
21 22 23	television program, then I wrote two letters. Then I had to finally have a meeting before I got a response, and I'm an elected official. But I will say, they finally did respond, but	21 22 23	in Turkey Creek, the Navy base, and DEQ did the testing, dioxin spilled from the Navy base that flowed through Turkey Creek. Whenever Turkey
21 22 23 24	television program, then I wrote two letters. Then I had to finally have a meeting before I got a response, and I'm an elected official. But I will say, they finally did respond, but it took all of that for something to happen.	21 22 23 24	in Turkey Creek, the Navy base, and DEQ did the testing, dioxin spilled from the Navy base that flowed through Turkey Creek. Whenever Turkey Creek overflows they have dioxin sediments
21 22 23	television program, then I wrote two letters. Then I had to finally have a meeting before I got a response, and I'm an elected official. But I will say, they finally did respond, but	21 22 23	in Turkey Creek, the Navy base, and DEQ did the testing, dioxin spilled from the Navy base that flowed through Turkey Creek. Whenever Turkey

L

28 (Pages 109 to 112)

	Page 113		Page 11
1	know that over here. Now we're adding another	1	And I would ask Mr. Fore, please do not put
2	problem to this area, and someone said stressed	2	your pit in our neighborhood.
3	area.	3	MR. JERRY CAIN:
4	I would like to see DEQ, and I'm	4	I want to see if there is anybody
5	going to call Ms. Tatum, Gloria, when I get	5	else who has not spoken yet? Yes, ma'am, and
6	back to the office, because this is as much as	6	then you will be next, ma'am.
7	anything an environmental justice issue, and it	7	PATRICIA SPHINX:
8	is an injustice to the community.	8	My name is Patricia Sphinx. I
9	Now, EPA need to be involved, and	9	just want to agree with the gentleman who said
10	I believe people in this community are prepared	10	that we need to put a face to these words and
11	to sue Fore and DEQ and anybody else if	11	this transcript. $\hat{I}$ would like to be entered
12	necessary because it has to stop. This project	12	into the official record. The tape that Walter
13	will not go through, Mr. Fore. Now we are	13	Thomas is now making of the proceeding, so that
14	praying people we are praying people, we've	14	the permitting board can see the people who are
15	got folks in here to speak the word of God, and	15	speaking these words.
16	when you speak it and believe it it shall	16	MR. JERRY CAIN:
17	happen. This project will not go forward. I	17	Yes, ma'am, that's fine. If
18	say that in the name of our Lord Jesus Christ,	18	that's provided to us.
19	and I say (INAUDIBLE) our work today, we're not	19	MEMBER OF THE AUDIENCE:
20	just sitting down and pray people, we're going	20	We will do that.
21	to act, too. This thing, again, I will repeat	21	MR. JERRY CAIN:
22	myself, this is an environmental justice issue,	22	Ma'am.
23	we already have a lead problem here, we have	23	MEMBER OF THE AUDIENCE:
		24	I just want to say I was born and
	dioxin problems over here with Turkey Creek	1 24	
24	dioxin problems over here with Turkey Creek	24	raised here in Gulfport. I walked these
	dioxin problems over here with Turkey Creek overflowing, and now they want to put a big Page 114		
24 25 1 2 3 4 5 6 7 8 9 10	overflowing, and now they want to put a big Page 114 trash hole right in this community. Believe me I say tonight it will not happen. And we want DEQ, we want the EJ department which has really not done anything, I hate to say it, but it is one of the sorriest environmental justice departments in the country, in our DEQ, it really is. So we will be contacting Ms. (INAUDIBLE) for the EPA, I will be calling her tomorrow. I want them to get involved in this project because what is	25 1 2 3 4 5 6 7 8 9 10	raised here in Gulfport. I walked these Page 1 streets when I was a child. The area he is trying to put it in is called the old Rosalyn yard, I lived there, (INAUDIBLE) there's several different places here that we lived played when we were a kid. And we feel invaded. We feel like what we're saying is nobody's listening. And my children was raised up here, went to this same school, and it's just, to me, I feel like it's worse than 9/11. When 9/11 come, you all were scared to death,
24 25 1 2 3 4 5 6 7 8 9 10 11	overflowing, and now they want to put a big Page 114 trash hole right in this community. Believe me I say tonight it will not happen. And we want DEQ, we want the EJ department which has really not done anything, I hate to say it, but it is one of the sorriest environmental justice departments in the country, in our DEQ, it really is. So we will be contacting Ms. (INAUDIBLE) for the EPA, I will be calling her tomorrow. I want them to get involved in this project because what is happening here is wrong, and again I say	25 1 2 3 4 5 6 7 8 9 10 11	raised here in Gulfport. I walked these Page 1 streets when I was a child. The area he is trying to put it in is called the old Rosalyn yard, I lived there, (INAUDIBLE) there's several different places here that we lived played when we were a kid. And we feel invaded. We feel like what we're saying is nobody's listening. And my children was raised up here, went to this same school, and it's just, to me, I feel like it's worse than 9/11. When 9/11 come, you all were scared to death, but that's the way we feel right about now, but
24 25 1 2 3 4 5 6 7 8 9 10 11 12	overflowing, and now they want to put a big Page 114 trash hole right in this community. Believe me I say tonight it will not happen. And we want DEQ, we want the EJ department which has really not done anything, I hate to say it, but it is one of the sorriest environmental justice departments in the country, in our DEQ, it really is. So we will be contacting Ms. (INAUDIBLE) for the EPA, I will be calling her tomorrow. I want them to get involved in this project because what is happening here is wrong, and again I say emphatically, it will not happen.	25 1 2 3 4 5 6 7 8 9 10 11 12	raised here in Gulfport. I walked these Page 1 streets when I was a child. The area he is trying to put it in is called the old Rosalyn yard, I lived there, (INAUDIBLE) there's several different places here that we lived played when we were a kid. And we feel invaded. We feel like what we're saying is nobody's listening. And my children was raised up here, went to this same school, and it's just, to me, I feel like it's worse than 9/11. When 9/11 come, you all were scared to death, but that's the way we feel right about now, but we're scared in a different way, because we
24 25 1 2 3 4 5 6 7 8 9 10 11 12 13	overflowing, and now they want to put a big Page 114 trash hole right in this community. Believe me I say tonight it will not happen. And we want DEQ, we want the EJ department which has really not done anything, I hate to say it, but it is one of the sorriest environmental justice departments in the country, in our DEQ, it really is. So we will be contacting Ms. (INAUDIBLE) for the EPA, I will be calling her tomorrow. I want them to get involved in this project because what is happening here is wrong, and again I say emphatically, it will not happen. MR. JERRY CAIN:	25 1 2 3 4 5 6 7 8 9 10 11 12 13	raised here in Gulfport. I walked these Page I streets when I was a child. The area he is trying to put it in is called the old Rosalyn yard, I lived there, (INAUDIBLE) there's several different places here that we lived played when we were a kid. And we feel invaded. We feel like what we're saying is nobody's listening. And my children was raised up here, went to this same school, and it's just, to me, I feel like it's worse than 9/11. When 9/11 come, you all were scared to death, but that's the way we feel right about now, but we're scared in a different way, because we know like Reverend Davis said, the money. We
24 25 1 2 3 4 5 6 7 8 9 10 11 12 13 14	overflowing, and now they want to put a big Page 114 trash hole right in this community. Believe me I say tonight it will not happen. And we want DEQ, we want the EJ department which has really not done anything, I hate to say it, but it is one of the sorriest environmental justice departments in the country, in our DEQ, it really is. So we will be contacting Ms. (INAUDIBLE) for the EPA, I will be calling her tomorrow. I want them to get involved in this project because what is happening here is wrong, and again I say emphatically, it will not happen. MR. JERRY CAIN: Yes.	25 1 2 3 4 5 6 7 8 9 10 11 12 13 14	raised here in Gulfport. I walked these Page 1 streets when I was a child. The area he is trying to put it in is called the old Rosalyn yard, I lived there, (INAUDIBLE) there's several different places here that we lived played when we were a kid. And we feel invaded. We feel like what we're saying is nobody's listening. And my children was raised up here, went to this same school, and it's just, to me, I feel like it's worse than 9/11. When 9/11 come, you all were scared to death, but that's the way we feel right about now, but we're scared in a different way, because we know like Reverend Davis said, the money. We may not have the money, but we have God in our
24 25 1 2 3 4 5 6 7 8 9 10 11 12 13 14 15	overflowing, and now they want to put a big Page 114 trash hole right in this community. Believe me I say tonight it will not happen. And we want DEQ, we want the EJ department which has really not done anything, I hate to say it, but it is one of the sorriest environmental justice departments in the country, in our DEQ, it really is. So we will be contacting Ms. (INAUDIBLE) for the EPA, I will be calling her tomorrow. I want them to get involved in this project because what is happening here is wrong, and again I say emphatically, it will not happen. MR. JERRY CAIN: Yes. JUANITA MAYS:	25 1 2 3 4 5 6 7 8 9 10 11 12 13 14 15	raised here in Gulfport. I walked these Page 1 streets when I was a child. The area he is trying to put it in is called the old Rosalyn yard, I lived there, (INAUDIBLE) there's several different places here that we lived played when we were a kid. And we feel invaded. We feel like what we're saying is nobody's listening. And my children was raised up here, went to this same school, and it's just, to me, I feel like it's worse than 9/11. When 9/11 come, you all were scared to death, but that's the way we feel right about now, but we're scared in a different way, because we know like Reverend Davis said, the money. We may not have the money, but we have God in our life, and we have faith. We have faith that
24 25 1 2 3 4 5 6 7 8 9 10 11 12 13 14 15 16	overflowing, and now they want to put a big Page 114 trash hole right in this community. Believe me I say tonight it will not happen. And we want DEQ, we want the EJ department which has really not done anything, I hate to say it, but it is one of the sorriest environmental justice departments in the country, in our DEQ, it really is. So we will be contacting Ms. (INAUDIBLE) for the EPA, I will be calling her tomorrow. I want them to get involved in this project because what is happening here is wrong, and again I say emphatically, it will not happen. MR. JERRY CAIN: Yes. JUANITA MAYS: Hi, my name is Juanita Mays and I	25 1 2 3 4 5 6 7 8 9 10 11 12 13 14 15 16	raised here in Gulfport. I walked these Page 1 streets when I was a child. The area he is trying to put it in is called the old Rosalyn yard, I lived there, (INAUDIBLE) there's several different places here that we lived played when we were a kid. And we feel invaded. We feel like what we're saying is nobody's listening. And my children was raised up here, went to this same school, and it's just, to me, I feel like it's worse than 9/11. When 9/11 come, you all were scared to death, but that's the way we feel right about now, but we're scared in a different way, because we know like Reverend Davis said, the money. We may not have the money, but we have God in our life, and we have faith. We have faith that you can't even measure. And, you know, this
24 25 1 2 3 4 5 6 7 8 9 10 11 12 13 14 15 16 17	overflowing, and now they want to put a big Page 114 trash hole right in this community. Believe me I say tonight it will not happen. And we want DEQ, we want the EJ department which has really not done anything, I hate to say it, but it is one of the sorriest environmental justice departments in the country, in our DEQ, it really is. So we will be contacting Ms. (INAUDIBLE) for the EPA, I will be calling her tomorrow. I want them to get involved in this project because what is happening here is wrong, and again I say emphatically, it will not happen. MR. JERRY CAIN: Yes. JUANITA MAYS: Hi, my name is Juanita Mays and I live in the area. I bought a home here three	25 1 2 3 4 5 6 7 8 9 10 11 12 13 14 15 16 17	raised here in Gulfport. I walked these Page 1 streets when I was a child. The area he is trying to put it in is called the old Rosalyn yard, I lived there, (INAUDIBLE) there's several different places here that we lived played when we were a kid. And we feel invaded. We feel like what we're saying is nobody's listening. And my children was raised up here, went to this same school, and it's just, to me, I feel like it's worse than 9/11. When 9/11 come, you all were scared to death, but that's the way we feel right about now, but we're scared in a different way, because we know like Reverend Davis said, the money. We may not have the money, but we have God in our life, and we have faith. We have faith that you can't even measure. And, you know, this town, this area is our home. We have memories
24 25 1 2 3 4 5 6 7 8 9 10 11 12 13 14 15 16 17 18	overflowing, and now they want to put a big Page 114 trash hole right in this community. Believe me I say tonight it will not happen. And we want DEQ, we want the EJ department which has really not done anything, I hate to say it, but it is one of the sorriest environmental justice departments in the country, in our DEQ, it really is. So we will be contacting Ms. (INAUDIBLE) for the EPA, I will be calling her tomorrow. I want them to get involved in this project because what is happening here is wrong, and again I say emphatically, it will not happen. MR. JERRY CAIN: Yes. JUANITA MAYS: Hi, my name is Juanita Mays and I live in the area. I bought a home here three years	25 1 2 3 4 5 6 7 8 9 10 11 12 13 14 15 16 17 18	raised here in Gulfport. I walked these Page 1 streets when I was a child. The area he is trying to put it in is called the old Rosalyn yard, I lived there, (INAUDIBLE) there's several different places here that we lived played when we were a kid. And we feel invaded. We feel like what we're saying is nobody's listening. And my children was raised up here, went to this same school, and it's just, to me, I feel like it's worse than 9/11. When 9/11 come, you all were scared to death, but that's the way we feel right about now, but we're scared in a different way, because we know like Reverend Davis said, the money. We may not have the money, but we have God in our life, and we have faith. We have faith that you can't even measure. And, you know, this town, this area is our home. We have memories here, my kids have memories here, I have
24 25 1 2 3 4 5 6 7 8 9 10 11 12 13 14 15 16 17 18 19	overflowing, and now they want to put a big Page 114 trash hole right in this community. Believe me I say tonight it will not happen. And we want DEQ, we want the EJ department which has really not done anything, I hate to say it, but it is one of the sorriest environmental justice departments in the country, in our DEQ, it really is. So we will be contacting Ms. (INAUDIBLE) for the EPA, I will be calling her tomorrow. I want them to get involved in this project because what is happening here is wrong, and again I say emphatically, it will not happen. MR. JERRY CAIN: Yes. JUANITA MAYS: Hi, my name is Juanita Mays and I live in the area. I bought a home here three years MR. JERRY CAIN:	25 1 2 3 4 5 6 7 8 9 10 11 12 13 14 15 16 17 18 19	raised here in Gulfport. I walked these Page 1 streets when I was a child. The area he is trying to put it in is called the old Rosalyn yard, I lived there, (INAUDIBLE) there's several different places here that we lived played when we were a kid. And we feel invaded. We feel like what we're saying is nobody's listening. And my children was raised up here, went to this same school, and it's just, to me, I feel like it's worse than 9/11. When 9/11 come, you all were scared to death, but that's the way we feel right about now, but we're scared in a different way, because we know like Reverend Davis said, the money. We may not have the money, but we have God in our life, and we have faith. We have faith that you can't even measure. And, you know, this town, this area is our home. We have memories here, my kids have memories here, I have memories here. And what Mr. Fore is trying to
24 25 1 2 3 4 5 6 7 8 9 10 11 12 13 14 15 16 17 18 19 20	overflowing, and now they want to put a big Page 114 trash hole right in this community. Believe me I say tonight it will not happen. And we want DEQ, we want the EJ department which has really not done anything, I hate to say it, but it is one of the sorriest environmental justice departments in the country, in our DEQ, it really is. So we will be contacting Ms. (INAUDIBLE) for the EPA, I will be calling her tomorrow. I want them to get involved in this project because what is happening here is wrong, and again I say emphatically, it will not happen. MR. JERRY CAIN: Yes. JUANITA MAYS: Hi, my name is Juanita Mays and I live in the area. I bought a home here three years MR. JERRY CAIN: Juanita Mays?	25 1 2 3 4 5 6 7 8 9 10 11 12 13 14 15 16 17 18 19 20	raised here in Gulfport. I walked these Page 1 streets when I was a child. The area he is trying to put it in is called the old Rosalyn yard, I lived there, (INAUDIBLE) there's several different places here that we lived played when we were a kid. And we feel invaded. We feel like what we're saying is nobody's listening. And my children was raised up here, went to this same school, and it's just, to me, I feel like it's worse than 9/11. When 9/11 come, you all were scared to death, but that's the way we feel right about now, but we're scared in a different way, because we know like Reverend Davis said, the money. We may not have the money, but we have God in our life, and we have faith. We have faith that you can't even measure. And, you know, this town, this area is our home. We have memories here, my kids have memories here, I have memories here. And what Mr. Fore is trying to do is wrong. And he need to go home and pray
24 25 1 2 3 4 5 6 7 8 9 10 11 12 13 14 15 16 17 18 19 20 21	overflowing, and now they want to put a big Page 114 trash hole right in this community. Believe me I say tonight it will not happen. And we want DEQ, we want the EJ department which has really not done anything, I hate to say it, but it is one of the sorriest environmental justice departments in the country, in our DEQ, it really is. So we will be contacting Ms. (INAUDIBLE) for the EPA, I will be calling her tomorrow. I want them to get involved in this project because what is happening here is wrong, and again I say emphatically, it will not happen. MR. JERRY CAIN: Yes. JUANITA MAYS: Hi, my name is Juanita Mays and I live in the area. I bought a home here three years MR. JERRY CAIN: Juanita Mays? JUANITA MAYS:	25 1 2 3 4 5 6 7 8 9 10 11 12 13 14 15 16 17 18 19 20 21	raised here in Gulfport. I walked these Page 1 streets when I was a child. The area he is trying to put it in is called the old Rosalyn yard, I lived there, (INAUDIBLE) there's several different places here that we lived played when we were a kid. And we feel invaded. We feel like what we're saying is nobody's listening. And my children was raised up here, went to this same school, and it's just, to me, I feel like it's worse than 9/11. When 9/11 come, you all were scared to death, but that's the way we feel right about now, but we're scared in a different way, because we know like Reverend Davis said, the money. We may not have the money, but we have God in our life, and we have faith. We have faith that you can't even measure. And, you know, this town, this area is our home. We have memories here, my kids have memories here, I have memories here. And what Mr. Fore is trying to do is wrong. And he need to go home and pray and ask God is this what you will have me to
24 25 1 2 3 4 5 6 7 8 9 10 11 12 13 14 15 16 17 18 19 20 21 22	overflowing, and now they want to put a big Page 114 trash hole right in this community. Believe me I say tonight it will not happen. And we want DEQ, we want the EJ department which has really not done anything, I hate to say it, but it is one of the sorriest environmental justice departments in the country, in our DEQ, it really is. So we will be contacting Ms. (INAUDIBLE) for the EPA, I will be calling her tomorrow. I want them to get involved in this project because what is happening here is wrong, and again I say emphatically, it will not happen. MR. JERRY CAIN: Yes. JUANITA MAYS: Hi, my name is Juanita Mays and I live in the area. I bought a home here three years MR. JERRY CAIN: JUANITA MAYS: Yes. I bought a home here three	25 1 2 3 4 5 6 7 8 9 10 11 12 13 14 15 16 17 18 19 20 21 22	raised here in Gulfport. I walked these Page 1 streets when I was a child. The area he is trying to put it in is called the old Rosalyn yard, I lived there, (INAUDIBLE) there's several different places here that we lived played when we were a kid. And we feel invaded. We feel like what we're saying is nobody's listening. And my children was raised up here, went to this same school, and it's just, to me, I feel like it's worse than 9/11. When 9/11 come, you all were scared to death, but that's the way we feel right about now, but we're scared in a different way, because we know like Reverend Davis said, the money. We may not have the money, but we have God in our life, and we have faith. We have faith that you can't even measure. And, you know, this town, this area is our home. We have memories here, my kids have memories here, I have memories here. And what Mr. Fore is trying to do is wrong. And he need to go home and pray and ask God is this what you will have me to do, because there's too many people here crying
24 25 1 2 3 4 5 6 7 8 9 10 11 12 13 14 15 16 17 18 19 20 21 22 23	overflowing, and now they want to put a big Page 114 trash hole right in this community. Believe me I say tonight it will not happen. And we want DEQ, we want the EJ department which has really not done anything, I hate to say it, but it is one of the sorriest environmental justice departments in the country, in our DEQ, it really is. So we will be contacting Ms. (INAUDIBLE) for the EPA, I will be calling her tomorrow. I want them to get involved in this project because what is happening here is wrong, and again I say emphatically, it will not happen. MR. JERRY CAIN: Yes. JUANITA MAYS: Hi, my name is Juanita Mays and I live in the area. I bought a home here three years MR. JERRY CAIN: JUANITA MAYS: Yes. I bought a home here three years ago, and it's a nice area for me and my	25 1 2 3 4 5 6 7 8 9 10 11 12 13 14 15 16 17 18 19 20 21 22 23	raised here in Gulfport. I walked these Page 1 streets when I was a child. The area he is trying to put it in is called the old Rosalyn yard, I lived there, (INAUDIBLE) there's several different places here that we lived played when we were a kid. And we feel invaded. We feel like what we're saying is nobody's listening. And my children was raised up here, went to this same school, and it's just, to me, I feel like it's worse than 9/11. When 9/11 come, you all were scared to death, but that's the way we feel right about now, but we're scared in a different way, because we know like Reverend Davis said, the money. We may not have the money, but we have God in our life, and we have faith. We have faith that you can't even measure. And, you know, this town, this area is our home. We have memories here, my kids have memories here, I have memories here. And what Mr. Fore is trying to do is wrong. And he need to go home and pray and ask God is this what you will have me to do, because there's too many people here crying out don't do this. Somebody needs to hear.
24 25 1 2 3 4 5 6 7 8 9 10 11 12 13 14 15 16 17 18 19 20 21 22	overflowing, and now they want to put a big Page 114 trash hole right in this community. Believe me I say tonight it will not happen. And we want DEQ, we want the EJ department which has really not done anything, I hate to say it, but it is one of the sorriest environmental justice departments in the country, in our DEQ, it really is. So we will be contacting Ms. (INAUDIBLE) for the EPA, I will be calling her tomorrow. I want them to get involved in this project because what is happening here is wrong, and again I say emphatically, it will not happen. MR. JERRY CAIN: Yes. JUANITA MAYS: Hi, my name is Juanita Mays and I live in the area. I bought a home here three years MR. JERRY CAIN: JUANITA MAYS: Yes. I bought a home here three	25 1 2 3 4 5 6 7 8 9 10 11 12 13 14 15 16 17 18 19 20 21 22	raised here in Gulfport. I walked these Page 1 streets when I was a child. The area he is trying to put it in is called the old Rosalyn yard, I lived there, (INAUDIBLE) there's several different places here that we lived played when we were a kid. And we feel invaded. We feel like what we're saying is nobody's listening. And my children was raised up here, went to this same school, and it's just, to me, I feel like it's worse than 9/11. When 9/11 come, you all were scared to death, but that's the way we feel right about now, but we're scared in a different way, because we know like Reverend Davis said, the money. We may not have the money, but we have God in our life, and we have faith. We have faith that you can't even measure. And, you know, this town, this area is our home. We have memories here, my kids have memories here, I have memories here. And what Mr. Fore is trying to do is wrong. And he need to go home and pray and ask God is this what you will have me to do, because there's too many people here crying

29 (Pages 113 to 116)

Page	117
------	-----

drown or get hurt or ran over by a truck, I want to know how he is going to sleep at night. I wish God could just come down and say Deborah, Mr. Fore is resting, you know. I wish he could. So, Mr. Fore, I ask you, don't do this. You don't have any grandchildren out here, you don't even have any children up out here, you don't even have any children up out here, I'm sure you don't. I don't even think you know a black person's name out here in this neighborhood personally you could call your friend. So I ask you in God's name. This is worse than 9/11. MR. JERRY CAIN: Anyone who has not spoken. MR. JERRY CAIN: Yes, ma'am. ROSIE GARNER: Good evening, my name is Rosie Garner, and I'm the pastor of the House of Prayer For All People Outreach, and I rose to say first of all I thank God for blessing all of us to be here tonight. And I heard so many opposes tonight, and I rose to say that I am in agreement with all the opposers that have taken place this night. And I also wanted to say	1 2 3 4 5 6 7 8 9 10 11 12 13 14 15 16 17 18 19 20 21 22 23 24 25	grew up in this neighborhood, and seems like you should know and the committee should know that everyone is against this from all parts of Gulfport. And I would ask that Mr. Fore, he seem like a man that know how to make money, would he take it somewhere else, because we have kids and grandchildren here, and I grew up here. And it's dumping right into this area. We have a church here, a church over there. I ask him to please find it in his heart where these people are crying out that we don't want this. And I ask you to please, Mr. Fore, you can go somewhere else and make your dollar. Don't make it here. MR. JERRY CAIN: Anyone else who has not yet spoken? DORIS JULIAN: Good evening, my name is Doris Julian and I'm also a resident in this area for over 30 years and I'm just trying to find out with all that's been going on, we got MDOT, we got the pipes that just been put through, and with Turkey Creek, are we getting an invitation to move?
Page 118		Page 120
that we do know that the eyes of the Lord is in every place beholding the evil and the good, and he is in control of all things. And I also thank God for Pastor Black for saying that faith without work is dead. And we're here tonight and it's clearly understood that we do oppose. Whether anyone said anything or whether the rest of them have a chance to say anything, it is obvious that we oppose. I have lived in this neighborhood for over 30 years. Have raised my children and now grandchildren. And also speaking on flooding, I have watched the area flood. Looking out of the window to see the water after a couple of hours almost reach into my home. And the drainage system have been very poor. And to dig a pit, a lake, a hole, or whatever you call it would be a disaster. And I pray that God will not allow this to take place in this area. Thank you, sir. MR. JERRY CAIN: Anyone that has not yet spoken that would like to address? Yes, sir.	1 2 3 4 5 6 7 8 9 10 11 12 13 14 15 16 17 18 19 20 21 22 23	GEORGE TATE: I would just like to ask a question. I know someone has already mentioned MR. JERRY CAIN: Please state your name. GEORGE TATE: George Tate. And my dad has the church right here, right across the street from where he's trying to put the pit. I would like to ask the question, if you all decide to go ahead on and do this regardless of how the community feel, would the ditch or the hole, can it be filled in where it wouldn't cause anyone to I mean, is he going to fill it in or is he just going to leave it a hole there? If you fill it in, maybe it won't be you know. And are these trucks going to replace the road that the trucks cause? From my understanding, they've already got a pit there on Menge Avenue that they're pulling sand out of. Have they run out of sand there, because

- he's already pulling out of Menge Avenue over
- there somewhere. So.

**REVEREND KIMBALL OTIS:** 

I'm Reverend Kimball Otis. I

	Page 121		Page 123
1	MR. JERRY CAIN:	1	Anyone else who has not yet
2	Regarding whether the hole can be	2	spoken? Sir, I believe
3	filled up or not, we can't require that it be	3	BILL MAGEE:
4	filled up. That's out of our authority. The	4	Bill Magee, again, can you tell
5	question regarding whether the roads will be	5	me, has there been a study done on the quality
6	repaired, I assume that they're city streets, I	6	of the water in the Meadowpark area?
7	guess the City of Gulfport would have to	7	MR. JERRY CAIN:
8	address that issue. Anyone, yes, sir?	8	I can't tell you if there has, I
9	LUTHER FAIRLEY:	9	can't tell you if there haven't.
10	I want to say good evening. I'm	10	MEMBER OF THE AUDIENCE:
11	Luther Fairley, pastor of St. John Baptist	11	But that would take place prior
12	Church. I know we have spent a whole lot of	12	to you issuing the permit? MR. JERRY CAIN:
13	time here tonight, and I'm convinced that it	13	
14	was well worth it. The scripture says in Roman	14	No, sir. BILL MAGEE:
15	8 and 28, in this we know all things, work	15	I thought that's what you told
16	together for the good of them. That love the	10	Brother Daniels, that your mission statement is
17	Lord and a (INAUDIBLE) call him to his purpose. We all are gathered here and a whole has been	18	kind of wide, but your scope is very narrow,
18	said, and I know we are not supposed to call	19	and the only thing you look at is the quality
20	names, but I do want to say first of all when	20	of the water, so that would seem to be one of
20	you all go back to your review board and the	21	the questions that you could look at.
22	board, the one who grants permission, I would	22	MR. JERRY CAIN:
23	like for you to say to them that Pastor Fairley	23	It's absolutely a question we can
24	of the St. John Baptist Church at Gulfport,	24	look at. But whether or not we need to go in
25	Mississippi, said that don't discuss about a	25	that area, I can't promise you.
	Page 122		Page 124
1		1	Page 124 BILL MAGEE:
1 2	pit, don't discuss about a pond, don't discuss	1 2	BILL MAGEE: How would we know like Reverend
2	pit, don't discuss about a pond, don't discuss about the quality of the water, the volume,		BILL MAGEE: How would we know like Reverend Black said that we don't know that there's
	pit, don't discuss about a pond, don't discuss about the quality of the water, the volume, just let them know point blank, those people do not want a hole to be digged in their	2 3 4	BILL MAGEE: How would we know like Reverend Black said that we don't know that there's dioxins in the water currently?
2 3	pit, don't discuss about a pond, don't discuss about the quality of the water, the volume, just let them know point blank, those people do not want a hole to be digged in their neighborhood. Because if you go and do it	2 3 4 5	BILL MAGEE: How would we know like Reverend Black said that we don't know that there's dioxins in the water currently? MR. JERRY CAIN:
2 3 4	pit, don't discuss about a pond, don't discuss about the quality of the water, the volume, just let them know point blank, those people do not want a hole to be digged in their neighborhood. Because if you go and do it anyway, and someone has already said the blood	2 3 4 5 6	BILL MAGEE: How would we know like Reverend Black said that we don't know that there's dioxins in the water currently? MR. JERRY CAIN: The only answer I have to that is
2 3 4 5	pit, don't discuss about a pond, don't discuss about the quality of the water, the volume, just let them know point blank, those people do not want a hole to be digged in their neighborhood. Because if you go and do it anyway, and someone has already said the blood will be on your hand, you already know how this	2 3 4 5 6 7	BILL MAGEE: How would we know like Reverend Black said that we don't know that there's dioxins in the water currently? MR. JERRY CAIN: The only answer I have to that is that I don't know.
2 3 4 5 6 7 8	pit, don't discuss about a pond, don't discuss about the quality of the water, the volume, just let them know point blank, those people do not want a hole to be digged in their neighborhood. Because if you go and do it anyway, and someone has already said the blood will be on your hand, you already know how this group feels already. It took two and a half	2 3 4 5 6 7 8	BILL MAGEE: How would we know like Reverend Black said that we don't know that there's dioxins in the water currently? MR. JERRY CAIN: The only answer I have to that is that I don't know. BILL MAGEE:
2 3 4 5 6 7 8 9	pit, don't discuss about a pond, don't discuss about the quality of the water, the volume, just let them know point blank, those people do not want a hole to be digged in their neighborhood. Because if you go and do it anyway, and someone has already said the blood will be on your hand, you already know how this group feels already. It took two and a half hours to discover how they feel. Now, I think	2 3 4 5 6 7 8 9	BILL MAGEE: How would we know like Reverend Black said that we don't know that there's dioxins in the water currently? MR. JERRY CAIN: The only answer I have to that is that I don't know. BILL MAGEE: When will we know?
2 3 4 5 6 7 8 9 10	pit, don't discuss about a pond, don't discuss about the quality of the water, the volume, just let them know point blank, those people do not want a hole to be digged in their neighborhood. Because if you go and do it anyway, and someone has already said the blood will be on your hand, you already know how this group feels already. It took two and a half hours to discover how they feel. Now, I think quality and assurance ought to be about people	2 3 4 5 6 7 8 9 10	BILL MAGEE: How would we know like Reverend Black said that we don't know that there's dioxins in the water currently? MR. JERRY CAIN: The only answer I have to that is that I don't know. BILL MAGEE: When will we know? MR. PHIL BASS:
2 3 4 5 6 7 8 9 10 11	pit, don't discuss about a pond, don't discuss about the quality of the water, the volume, just let them know point blank, those people do not want a hole to be digged in their neighborhood. Because if you go and do it anyway, and someone has already said the blood will be on your hand, you already know how this group feels already. It took two and a half hours to discover how they feel. Now, I think quality and assurance ought to be about people and how they feel and how they live in their	2 3 4 5 6 7 8 9 10 11	BILL MAGEE: How would we know like Reverend Black said that we don't know that there's dioxins in the water currently? MR. JERRY CAIN: The only answer I have to that is that I don't know. BILL MAGEE: When will we know? MR. PHIL BASS: Let me try to answer the dioxin
2 3 4 5 6 7 8 9 10 11 12	pit, don't discuss about a pond, don't discuss about the quality of the water, the volume, just let them know point blank, those people do not want a hole to be digged in their neighborhood. Because if you go and do it anyway, and someone has already said the blood will be on your hand, you already know how this group feels already. It took two and a half hours to discover how they feel. Now, I think quality and assurance ought to be about people and how they feel and how they live in their community. I do want to say this to Mr. Fore,	2 3 4 5 6 7 8 9 10 11 12	BILL MAGEE: How would we know like Reverend Black said that we don't know that there's dioxins in the water currently? MR. JERRY CAIN: The only answer I have to that is that I don't know. BILL MAGEE: When will we know? MR. PHIL BASS: Let me try to answer the dioxin issue. First off, we know the source of the
2 3 4 5 6 7 8 9 10 11 12 13	pit, don't discuss about a pond, don't discuss about the quality of the water, the volume, just let them know point blank, those people do not want a hole to be digged in their neighborhood. Because if you go and do it anyway, and someone has already said the blood will be on your hand, you already know how this group feels already. It took two and a half hours to discover how they feel. Now, I think quality and assurance ought to be about people and how they feel and how they live in their community. I do want to say this to Mr. Fore, and we've already spoke before, but I want to	2 3 4 5 6 7 8 9 10 11 12 13	BILL MAGEE: How would we know like Reverend Black said that we don't know that there's dioxins in the water currently? MR. JERRY CAIN: The only answer I have to that is that I don't know. BILL MAGEE: When will we know? MR. PHIL BASS: Let me try to answer the dioxin issue. First off, we know the source of the dioxin and we have followed the source. We
2 3 4 5 6 7 8 9 10 11 12 13 14	pit, don't discuss about a pond, don't discuss about the quality of the water, the volume, just let them know point blank, those people do not want a hole to be digged in their neighborhood. Because if you go and do it anyway, and someone has already said the blood will be on your hand, you already know how this group feels already. It took two and a half hours to discover how they feel. Now, I think quality and assurance ought to be about people and how they feel and how they live in their community. I do want to say this to Mr. Fore, and we've already spoke before, but I want to say this to him and I want to say it in the	2 3 4 5 6 7 8 9 10 11 12 13 14	BILL MAGEE: How would we know like Reverend Black said that we don't know that there's dioxins in the water currently? MR. JERRY CAIN: The only answer I have to that is that I don't know. BILL MAGEE: When will we know? MR. PHIL BASS: Let me try to answer the dioxin issue. First off, we know the source of the dioxin and we have followed the source. We think we have a good handle on where the dioxin
2 3 4 5 6 7 8 9 10 11 12 13 14 15	pit, don't discuss about a pond, don't discuss about the quality of the water, the volume, just let them know point blank, those people do not want a hole to be digged in their neighborhood. Because if you go and do it anyway, and someone has already said the blood will be on your hand, you already know how this group feels already. It took two and a half hours to discover how they feel. Now, I think quality and assurance ought to be about people and how they feel and how they live in their community. I do want to say this to Mr. Fore, and we've already spoke before, but I want to say this to him and I want to say it in the presence of this body, I'm not a politician,	2 3 4 5 6 7 8 9 10 11 12 13 14 15	BILL MAGEE: How would we know like Reverend Black said that we don't know that there's dioxins in the water currently? MR. JERRY CAIN: The only answer I have to that is that I don't know. BILL MAGEE: When will we know? MR. PHIL BASS: Let me try to answer the dioxin issue. First off, we know the source of the dioxin and we have followed the source. We think we have a good handle on where the dioxin has moved and where it hasn't. So that's, you
2 3 4 5 6 7 8 9 10 11 12 13 14 15 16	pit, don't discuss about a pond, don't discuss about the quality of the water, the volume, just let them know point blank, those people do not want a hole to be digged in their neighborhood. Because if you go and do it anyway, and someone has already said the blood will be on your hand, you already know how this group feels already. It took two and a half hours to discover how they feel. Now, I think quality and assurance ought to be about people and how they feel and how they live in their community. I do want to say this to Mr. Fore, and we've already spoke before, but I want to say this to him and I want to say it in the presence of this body, I'm not a politician, I'm just an area concerned pastor who concerned	2 3 4 5 6 7 8 9 10 11 12 13 14 15 16	BILL MAGEE: How would we know like Reverend Black said that we don't know that there's dioxins in the water currently? MR. JERRY CAIN: The only answer I have to that is that I don't know. BILL MAGEE: When will we know? MR. PHIL BASS: Let me try to answer the dioxin issue. First off, we know the source of the dioxin and we have followed the source. We think we have a good handle on where the dioxin has moved and where it hasn't. So that's, you know, we worked with the CB Base, we worked
2 3 4 5 6 7 8 9 10 11 12 13 14 15 16 17	pit, don't discuss about a pond, don't discuss about the quality of the water, the volume, just let them know point blank, those people do not want a hole to be digged in their neighborhood. Because if you go and do it anyway, and someone has already said the blood will be on your hand, you already know how this group feels already. It took two and a half hours to discover how they feel. Now, I think quality and assurance ought to be about people and how they feel and how they live in their community. I do want to say this to Mr. Fore, and we've already spoke before, but I want to say this to him and I want to say it in the presence of this body, I'm not a politician, I'm just an area concerned pastor who concerned about their members. I want to say to him if	2 3 4 5 6 7 8 9 10 11 12 13 14 15	BILL MAGEE: How would we know like Reverend Black said that we don't know that there's dioxins in the water currently? MR. JERRY CAIN: The only answer I have to that is that I don't know. BILL MAGEE: When will we know? MR. PHIL BASS: Let me try to answer the dioxin issue. First off, we know the source of the dioxin and we have followed the source. We think we have a good handle on where the dioxin has moved and where it hasn't. So that's, you know, we worked with the CB Base, we worked with the community for a number of years, done an awful lot of analysis, so we think we
2 3 4 5 6 7 8 9 10 11 12 13 14 15 16 17 18	pit, don't discuss about a pond, don't discuss about the quality of the water, the volume, just let them know point blank, those people do not want a hole to be digged in their neighborhood. Because if you go and do it anyway, and someone has already said the blood will be on your hand, you already know how this group feels already. It took two and a half hours to discover how they feel. Now, I think quality and assurance ought to be about people and how they feel and how they live in their community. I do want to say this to Mr. Fore, and we've already spoke before, but I want to say this to him and I want to say it in the presence of this body, I'm not a politician, I'm just an area concerned pastor who concerned about their members. I want to say to him if you want to be remembered throughout the City	2 3 4 5 6 7 8 9 10 11 12 13 14 15 16 17	BILL MAGEE: How would we know like Reverend Black said that we don't know that there's dioxins in the water currently? MR. JERRY CAIN: The only answer I have to that is that I don't know. BILL MAGEE: When will we know? MR. PHIL BASS: Let me try to answer the dioxin issue. First off, we know the source of the dioxin and we have followed the source. We think we have a good handle on where the dioxin has moved and where it hasn't. So that's, you know, we worked with the CB Base, we worked with the community for a number of years, done
2 3 4 5 6 7 8 9 10 11 12 13 14 15 16 17	pit, don't discuss about a pond, don't discuss about the quality of the water, the volume, just let them know point blank, those people do not want a hole to be digged in their neighborhood. Because if you go and do it anyway, and someone has already said the blood will be on your hand, you already know how this group feels already. It took two and a half hours to discover how they feel. Now, I think quality and assurance ought to be about people and how they feel and how they live in their community. I do want to say this to Mr. Fore, and we've already spoke before, but I want to say this to him and I want to say it in the presence of this body, I'm not a politician, I'm just an area concerned pastor who concerned about their members. I want to say to him if you want to be remembered throughout the City of Gulfport for something good, you can sell St. John about five acres of that land and I	2 3 4 5 6 7 8 9 10 11 12 13 14 15 16 17 18 19 20	BILL MAGEE: How would we know like Reverend Black said that we don't know that there's dioxins in the water currently? MR. JERRY CAIN: The only answer I have to that is that I don't know. BILL MAGEE: When will we know? MR. PHIL BASS: Let me try to answer the dioxin issue. First off, we know the source of the dioxin and we have followed the source. We think we have a good handle on where the dioxin has moved and where it hasn't. So that's, you know, we worked with the CB Base, we worked with the community for a number of years, done an awful lot of analysis, so we think we understand where it is and where it isn't. BILL MAGEE:
2 3 4 5 6 7 8 9 10 11 12 13 14 15 16 17 18 19	pit, don't discuss about a pond, don't discuss about the quality of the water, the volume, just let them know point blank, those people do not want a hole to be digged in their neighborhood. Because if you go and do it anyway, and someone has already said the blood will be on your hand, you already know how this group feels already. It took two and a half hours to discover how they feel. Now, I think quality and assurance ought to be about people and how they feel and how they live in their community. I do want to say this to Mr. Fore, and we've already spoke before, but I want to say this to him and I want to say it in the presence of this body, I'm not a politician, I'm just an area concerned pastor who concerned about their members. I want to say to him if you want to be remembered throughout the City of Gulfport for something good, you can sell	2 3 4 5 6 7 8 9 10 11 12 13 14 15 16 17 18 19 20 21	BILL MAGEE: How would we know like Reverend Black said that we don't know that there's dioxins in the water currently? MR. JERRY CAIN: The only answer I have to that is that I don't know. BILL MAGEE: When will we know? MR. PHIL BASS: Let me try to answer the dioxin issue. First off, we know the source of the dioxin and we have followed the source. We think we have a good handle on where the dioxin has moved and where it hasn't. So that's, you know, we worked with the CB Base, we worked with the community for a number of years, done an awful lot of analysis, so we think we understand where it is and where it isn't. BILL MAGEE: Okay, but have there ever been a
2 3 4 5 6 7 8 9 10 11 12 13 14 15 16 17 18 19 20	pit, don't discuss about a pond, don't discuss about the quality of the water, the volume, just let them know point blank, those people do not want a hole to be digged in their neighborhood. Because if you go and do it anyway, and someone has already said the blood will be on your hand, you already know how this group feels already. It took two and a half hours to discover how they feel. Now, I think quality and assurance ought to be about people and how they feel and how they live in their community. I do want to say this to Mr. Fore, and we've already spoke before, but I want to say this to him and I want to say it in the presence of this body, I'm not a politician, I'm just an area concerned pastor who concerned about their members. I want to say to him if you want to be remembered throughout the City of Gulfport for something good, you can sell St. John about five acres of that land and I guarantee when we build our church you will never be forgotten in the City of Gulfport	2 3 4 5 6 7 8 9 10 11 12 13 14 15 16 17 18 19 20 21 22	BILL MAGEE: How would we know like Reverend Black said that we don't know that there's dioxins in the water currently? MR. JERRY CAIN: The only answer I have to that is that I don't know. BILL MAGEE: When will we know? MR. PHIL BASS: Let me try to answer the dioxin issue. First off, we know the source of the dioxin and we have followed the source. We think we have a good handle on where the dioxin has moved and where it hasn't. So that's, you know, we worked with the CB Base, we worked with the community for a number of years, done an awful lot of analysis, so we think we understand where it is and where it isn't. BILL MAGEE: Okay, but have there ever been a study done in Meadowpark.
2 3 4 5 6 7 8 9 10 11 12 13 14 15 16 17 18 19 20 21 22 23	pit, don't discuss about a pond, don't discuss about the quality of the water, the volume, just let them know point blank, those people do not want a hole to be digged in their neighborhood. Because if you go and do it anyway, and someone has already said the blood will be on your hand, you already know how this group feels already. It took two and a half hours to discover how they feel. Now, I think quality and assurance ought to be about people and how they feel and how they live in their community. I do want to say this to Mr. Fore, and we've already spoke before, but I want to say this to him and I want to say it in the presence of this body, I'm not a politician, I'm just an area concerned pastor who concerned about their members. I want to say to him if you want to be remembered throughout the City of Gulfport for something good, you can sell St. John about five acres of that land and I guarantee when we build our church you will	2 3 4 5 6 7 8 9 10 11 12 13 14 15 16 17 18 19 20 21 22 23	BILL MAGEE: How would we know like Reverend Black said that we don't know that there's dioxins in the water currently? MR. JERRY CAIN: The only answer I have to that is that I don't know. BILL MAGEE: When will we know? MR. PHIL BASS: Let me try to answer the dioxin issue. First off, we know the source of the dioxin and we have followed the source. We think we have a good handle on where the dioxin has moved and where it hasn't. So that's, you know, we worked with the CB Base, we worked with the community for a number of years, done an awful lot of analysis, so we think we understand where it is and where it isn't. BILL MAGEE: Okay, but have there ever been a study done in Meadowpark. MR. PHIL BASS:
2 3 4 5 6 7 8 9 10 11 12 13 14 15 16 17 18 19 20 21 22	pit, don't discuss about a pond, don't discuss about the quality of the water, the volume, just let them know point blank, those people do not want a hole to be digged in their neighborhood. Because if you go and do it anyway, and someone has already said the blood will be on your hand, you already know how this group feels already. It took two and a half hours to discover how they feel. Now, I think quality and assurance ought to be about people and how they feel and how they live in their community. I do want to say this to Mr. Fore, and we've already spoke before, but I want to say this to him and I want to say it in the presence of this body, I'm not a politician, I'm just an area concerned pastor who concerned about their members. I want to say to him if you want to be remembered throughout the City of Gulfport for something good, you can sell St. John about five acres of that land and I guarantee when we build our church you will never be forgotten in the City of Gulfport	2 3 4 5 6 7 8 9 10 11 12 13 14 15 16 17 18 19 20 21 22	BILL MAGEE: How would we know like Reverend Black said that we don't know that there's dioxins in the water currently? MR. JERRY CAIN: The only answer I have to that is that I don't know. BILL MAGEE: When will we know? MR. PHIL BASS: Let me try to answer the dioxin issue. First off, we know the source of the dioxin and we have followed the source. We think we have a good handle on where the dioxin has moved and where it hasn't. So that's, you know, we worked with the CB Base, we worked with the community for a number of years, done an awful lot of analysis, so we think we understand where it is and where it isn't. BILL MAGEE: Okay, but have there ever been a study done in Meadowpark.

Т

31 (Pages 121 to 124)

	Page 125		Page 127
1	doing it analytically, you've got to remember,	1	issues, so that's what I'm saying.
2	it's awful expensive. I don't have a price of	2	PAULA VASSEY:
3	dioxin now, it's been a number of years, up to	3	We are telling you there are
4	\$2,000 a test. So you follow the trail, you	4	human health issues in the Turkey Creek north
5	don't go out, you know, if the trail leads to	5	Gulfport area. They need to be monitored.
6	the left, you don't go off to the right. Once	6	They need to be tested. We're back to consent
7	you establish by a systematic study that this	7	decree between Sierra Club, DEQ, TMDL Program,
1		8	implementations, monitor and testing. We are
8	is where the trail is leading, you follow the	9	
9	trail and that's what we've done with the		tire of hearing inadequate funding, inadequate
10	dioxin issue because it's very specific with	10	testing, and inadequate personnel. This is an
11	this particular kind of dioxin.		issue that's of dire importance. You yourself
12	BILL MAGEE:	12	know how many phone calls, letters, comments,
13	Let me tell you where I'm leading	13	newspaper articles, on the TV, the radio,
14	with my question. You say you are not	14	newspaper, that mention the north Gulfport
15	concerned about the amount of water, correct?	15	Turkey Creek area. We would like more
16	MR. JERRY CAIN:	16	resources pumped into this area.
17	I didn't say that we were not	17	MR. PHIL BASS:
18	concerned. What I told you is we don't have	18	And I can tell you that as it
19	regulatory authority.	19	rotates back into the Turkey Creek area, we
20	BILL MAGEE:	20	will be doing that. I'm very proud of the
21	Because the way the Meadowpark	21	increased monitoring we've got going on in the
22	water discharge, it's going to meet right there	22	State of Mississippi and we are working very
23	at the southeast corner of Mississippi Power	23	hard to rotate those places and gather as much
24	and right where Mr. Fore's water is going.	24	data as we can. And these young men and women
25	When it backs up, you know what happens to	25	who are out there doing that today are working
	Page 126		Page 128
			_
1	sewage when it floods? I've been in a house	1	extremely long hours, and we're doing much
2	that has flooded three times, you know what	2	better than we ever have, and we intend to keep
3	happens to the sewage?	3	that up?
4	MR. JERRY CAIN:	4	PAULA VASSEY:
			FAULA VASSEI.
5	Yes, sir.	5	The other thing is, as part of
5	Yes, sir. Anyone else? Yes, ma'am, Ms.		
6	Anyone else? Yes, ma'am, Ms.	5	The other thing is, as part of
6 7	Anyone else? Yes, ma'am, Ms. Vassey.	5 6 7	The other thing is, as part of the permitting process, things to be looked at. Has MEMA or can we involve MEMA or FEMA to
6 7 8	Anyone else? Yes, ma'am, Ms. Vassey. PAULA VASSEY:	5 6 7 8	The other thing is, as part of the permitting process, things to be looked at. Has MEMA or can we involve MEMA or FEMA to discuss the benefits of adding more water into
6 7 8 9	Anyone else? Yes, ma'am, Ms. Vassey. PAULA VASSEY: There are a few more issues of	5 6 7 8 9	The other thing is, as part of the permitting process, things to be looked at. Has MEMA or can we involve MEMA or FEMA to discuss the benefits of adding more water into this area versus buying out more houses? I
6 7 8 9 10	Anyone else? Yes, ma'am, Ms. Vassey. PAULA VASSEY: There are a few more issues of concern. First, I'm going to address Mr. Bass.	5 6 7 8 9 10	The other thing is, as part of the permitting process, things to be looked at. Has MEMA or can we involve MEMA or FEMA to discuss the benefits of adding more water into this area versus buying out more houses? I would think that would be a step in the right
6 7 8 9 10 11	Anyone else? Yes, ma'am, Ms. Vassey. PAULA VASSEY: There are a few more issues of concern. First, I'm going to address Mr. Bass. You mentioned the cost of a test for dioxin,	5 6 7 8 9 10 11	The other thing is, as part of the permitting process, things to be looked at. Has MEMA or can we involve MEMA or FEMA to discuss the benefits of adding more water into this area versus buying out more houses? I would think that would be a step in the right direction. Some more issues of concern would
6 7 8 9 10 11 12	Anyone else? Yes, ma'am, Ms. Vassey. PAULA VASSEY: There are a few more issues of concern. First, I'm going to address Mr. Bass. You mentioned the cost of a test for dioxin, are you saying that the people in this	5 6 7 8 9 10 11 12	The other thing is, as part of the permitting process, things to be looked at. Has MEMA or can we involve MEMA or FEMA to discuss the benefits of adding more water into this area versus buying out more houses? I would think that would be a step in the right direction. Some more issues of concern would be the stated hours and days of operation. A
6 7 8 9 10 11 12 13	Anyone else? Yes, ma'am, Ms. Vassey. PAULA VASSEY: There are a few more issues of concern. First, I'm going to address Mr. Bass. You mentioned the cost of a test for dioxin, are you saying that the people in this community are not worth the \$2,000 that it	5 6 7 8 9 10 11 12 13	The other thing is, as part of the permitting process, things to be looked at. Has MEMA or can we involve MEMA or FEMA to discuss the benefits of adding more water into this area versus buying out more houses? I would think that would be a step in the right direction. Some more issues of concern would be the stated hours and days of operation. A responsible party should be part of the permit
6 7 8 9 10 11 12 13 14	Anyone else? Yes, ma'am, Ms. Vassey. PAULA VASSEY: There are a few more issues of concern. First, I'm going to address Mr. Bass. You mentioned the cost of a test for dioxin, are you saying that the people in this community are not worth the \$2,000 that it costs to do the dioxin test?	5 6 7 8 9 10 11 12 13 14	The other thing is, as part of the permitting process, things to be looked at. Has MEMA or can we involve MEMA or FEMA to discuss the benefits of adding more water into this area versus buying out more houses? I would think that would be a step in the right direction. Some more issues of concern would be the stated hours and days of operation. A responsible party should be part of the permit process to keep the roads clean so these
6 7 8 9 10 11 12 13 14 15	Anyone else? Yes, ma'am, Ms. Vassey. PAULA VASSEY: There are a few more issues of concern. First, I'm going to address Mr. Bass. You mentioned the cost of a test for dioxin, are you saying that the people in this community are not worth the \$2,000 that it costs to do the dioxin test? MR. PHIL BASS:	5 6 7 8 9 10 11 12 13 14 15	The other thing is, as part of the permitting process, things to be looked at. Has MEMA or can we involve MEMA or FEMA to discuss the benefits of adding more water into this area versus buying out more houses? I would think that would be a step in the right direction. Some more issues of concern would be the stated hours and days of operation. A responsible party should be part of the permit process to keep the roads clean so these residents do not have to have a health hazard
6 7 8 9 10 11 12 13 14 15 16	Anyone else? Yes, ma'am, Ms. Vassey. PAULA VASSEY: There are a few more issues of concern. First, I'm going to address Mr. Bass. You mentioned the cost of a test for dioxin, are you saying that the people in this community are not worth the \$2,000 that it costs to do the dioxin test? MR. PHIL BASS: Absolutely not. What I'm saying	5 6 7 8 9 10 11 12 13 14 15 16	The other thing is, as part of the permitting process, things to be looked at. Has MEMA or can we involve MEMA or FEMA to discuss the benefits of adding more water into this area versus buying out more houses? I would think that would be a step in the right direction. Some more issues of concern would be the stated hours and days of operation. A responsible party should be part of the permit process to keep the roads clean so these residents do not have to have a health hazard riding up and down their roads every day. They
6 7 8 9 10 11 12 13 14 15 16 17	Anyone else? Yes, ma'am, Ms. Vassey. PAULA VASSEY: There are a few more issues of concern. First, I'm going to address Mr. Bass. You mentioned the cost of a test for dioxin, are you saying that the people in this community are not worth the \$2,000 that it costs to do the dioxin test? MR. PHIL BASS: Absolutely not. What I'm saying to you is, that we have to be good stewards of	5 6 7 8 9 10 11 12 13 14 15 16 17	The other thing is, as part of the permitting process, things to be looked at. Has MEMA or can we involve MEMA or FEMA to discuss the benefits of adding more water into this area versus buying out more houses? I would think that would be a step in the right direction. Some more issues of concern would be the stated hours and days of operation. A responsible party should be part of the permit process to keep the roads clean so these residents do not have to have a health hazard riding up and down their roads every day. They should also appoint a citizens watch dog
6 7 8 9 10 11 12 13 14 15 16 17 18	Anyone else? Yes, ma'am, Ms. Vassey. PAULA VASSEY: There are a few more issues of concern. First, I'm going to address Mr. Bass. You mentioned the cost of a test for dioxin, are you saying that the people in this community are not worth the \$2,000 that it costs to do the dioxin test? MR. PHIL BASS: Absolutely not. What I'm saying to you is, that we have to be good stewards of the state's money. We have to make decisions	5 6 7 8 9 10 11 12 13 14 15 16 17 18	The other thing is, as part of the permitting process, things to be looked at. Has MEMA or can we involve MEMA or FEMA to discuss the benefits of adding more water into this area versus buying out more houses? I would think that would be a step in the right direction. Some more issues of concern would be the stated hours and days of operation. A responsible party should be part of the permit process to keep the roads clean so these residents do not have to have a health hazard riding up and down their roads every day. They should also appoint a citizens watch dog community of some of the local residents here.
6 7 8 9 10 11 12 13 14 15 16 17 18 19	Anyone else? Yes, ma'am, Ms. Vassey. PAULA VASSEY: There are a few more issues of concern. First, I'm going to address Mr. Bass. You mentioned the cost of a test for dioxin, are you saying that the people in this community are not worth the \$2,000 that it costs to do the dioxin test? MR. PHIL BASS: Absolutely not. What I'm saying to you is, that we have to be good stewards of the state's money. We have to make decisions as to where we get the most value and where the	5 6 7 8 9 10 11 12 13 14 15 16 17 18 19	The other thing is, as part of the permitting process, things to be looked at. Has MEMA or can we involve MEMA or FEMA to discuss the benefits of adding more water into this area versus buying out more houses? I would think that would be a step in the right direction. Some more issues of concern would be the stated hours and days of operation. A responsible party should be part of the permit process to keep the roads clean so these residents do not have to have a health hazard riding up and down their roads every day. They should also appoint a citizens watch dog community of some of the local residents here. As you've seen, they can be very good at
6 7 8 9 10 11 12 13 14 15 16 17 18 19 20	Anyone else? Yes, ma'am, Ms. Vassey. PAULA VASSEY: There are a few more issues of concern. First, I'm going to address Mr. Bass. You mentioned the cost of a test for dioxin, are you saying that the people in this community are not worth the \$2,000 that it costs to do the dioxin test? MR. PHIL BASS: Absolutely not. What I'm saying to you is, that we have to be good stewards of the state's money. We have to make decisions as to where we get the most value and where the contamination is because we want to deal with	5 6 7 8 9 10 11 12 13 14 15 16 17 18 19 20	The other thing is, as part of the permitting process, things to be looked at. Has MEMA or can we involve MEMA or FEMA to discuss the benefits of adding more water into this area versus buying out more houses? I would think that would be a step in the right direction. Some more issues of concern would be the stated hours and days of operation. A responsible party should be part of the permit process to keep the roads clean so these residents do not have to have a health hazard riding up and down their roads every day. They should also appoint a citizens watch dog community of some of the local residents here. As you've seen, they can be very good at networking in their neighborhood. They need a
6 7 8 9 10 11 12 13 14 15 16 17 18 19	Anyone else? Yes, ma'am, Ms. Vassey. PAULA VASSEY: There are a few more issues of concern. First, I'm going to address Mr. Bass. You mentioned the cost of a test for dioxin, are you saying that the people in this community are not worth the \$2,000 that it costs to do the dioxin test? MR. PHIL BASS: Absolutely not. What I'm saying to you is, that we have to be good stewards of the state's money. We have to make decisions as to where we get the most value and where the	5 6 7 8 9 10 11 12 13 14 15 16 17 18 19 20 21	The other thing is, as part of the permitting process, things to be looked at. Has MEMA or can we involve MEMA or FEMA to discuss the benefits of adding more water into this area versus buying out more houses? I would think that would be a step in the right direction. Some more issues of concern would be the stated hours and days of operation. A responsible party should be part of the permit process to keep the roads clean so these residents do not have to have a health hazard riding up and down their roads every day. They should also appoint a citizens watch dog community of some of the local residents here. As you've seen, they can be very good at networking in their neighborhood. They need a voice in this project. A responsible person to
6 7 8 9 10 11 12 13 14 15 16 17 18 19 20	Anyone else? Yes, ma'am, Ms. Vassey. PAULA VASSEY: There are a few more issues of concern. First, I'm going to address Mr. Bass. You mentioned the cost of a test for dioxin, are you saying that the people in this community are not worth the \$2,000 that it costs to do the dioxin test? MR. PHIL BASS: Absolutely not. What I'm saying to you is, that we have to be good stewards of the state's money. We have to make decisions as to where we get the most value and where the contamination is because we want to deal with	5 6 7 8 9 10 11 12 13 14 15 16 17 18 19 20 21 22	The other thing is, as part of the permitting process, things to be looked at. Has MEMA or can we involve MEMA or FEMA to discuss the benefits of adding more water into this area versus buying out more houses? I would think that would be a step in the right direction. Some more issues of concern would be the stated hours and days of operation. A responsible party should be part of the permit process to keep the roads clean so these residents do not have to have a health hazard riding up and down their roads every day. They should also appoint a citizens watch dog community of some of the local residents here. As you've seen, they can be very good at networking in their neighborhood. They need a voice in this project. A responsible person to repair the roads before, during, and after this
6 7 8 9 10 11 12 13 14 15 16 17 18 19 20 21	Anyone else? Yes, ma'am, Ms. Vassey. PAULA VASSEY: There are a few more issues of concern. First, I'm going to address Mr. Bass. You mentioned the cost of a test for dioxin, are you saying that the people in this community are not worth the \$2,000 that it costs to do the dioxin test? MR. PHIL BASS: Absolutely not. What I'm saying to you is, that we have to be good stewards of the state's money. We have to make decisions as to where we get the most value and where the contamination is because we want to deal with where the real issues are, where the health	5 6 7 8 9 10 11 12 13 14 15 16 17 18 19 20 21	The other thing is, as part of the permitting process, things to be looked at. Has MEMA or can we involve MEMA or FEMA to discuss the benefits of adding more water into this area versus buying out more houses? I would think that would be a step in the right direction. Some more issues of concern would be the stated hours and days of operation. A responsible party should be part of the permit process to keep the roads clean so these residents do not have to have a health hazard riding up and down their roads every day. They should also appoint a citizens watch dog community of some of the local residents here. As you've seen, they can be very good at networking in their neighborhood. They need a voice in this project. A responsible person to
6 7 8 9 10 11 12 13 14 15 16 17 18 19 20 21 22	Anyone else? Yes, ma'am, Ms. Vassey. PAULA VASSEY: There are a few more issues of concern. First, I'm going to address Mr. Bass. You mentioned the cost of a test for dioxin, are you saying that the people in this community are not worth the \$2,000 that it costs to do the dioxin test? MR. PHIL BASS: Absolutely not. What I'm saying to you is, that we have to be good stewards of the state's money. We have to make decisions as to where we get the most value and where the contamination is because we want to deal with where the real issues are, where the health impacts are. If we're out going somewhere where we know or believe very strongly that the	5 6 7 8 9 10 11 12 13 14 15 16 17 18 19 20 21 22	The other thing is, as part of the permitting process, things to be looked at. Has MEMA or can we involve MEMA or FEMA to discuss the benefits of adding more water into this area versus buying out more houses? I would think that would be a step in the right direction. Some more issues of concern would be the stated hours and days of operation. A responsible party should be part of the permit process to keep the roads clean so these residents do not have to have a health hazard riding up and down their roads every day. They should also appoint a citizens watch dog community of some of the local residents here. As you've seen, they can be very good at networking in their neighborhood. They need a voice in this project. A responsible person to repair the roads before, during, and after this
6 7 8 9 10 11 12 13 14 15 16 17 18 19 20 21 22 23	Anyone else? Yes, ma'am, Ms. Vassey. PAULA VASSEY: There are a few more issues of concern. First, I'm going to address Mr. Bass. You mentioned the cost of a test for dioxin, are you saying that the people in this community are not worth the \$2,000 that it costs to do the dioxin test? MR. PHIL BASS: Absolutely not. What I'm saying to you is, that we have to be good stewards of the state's money. We have to make decisions as to where we get the most value and where the contamination is because we want to deal with where the real issues are, where the health impacts are. If we're out going somewhere	5 6 7 8 9 10 11 12 13 14 15 16 17 18 19 20 21 22 23	The other thing is, as part of the permitting process, things to be looked at. Has MEMA or can we involve MEMA or FEMA to discuss the benefits of adding more water into this area versus buying out more houses? I would think that would be a step in the right direction. Some more issues of concern would be the stated hours and days of operation. A responsible party should be part of the permit process to keep the roads clean so these residents do not have to have a health hazard riding up and down their roads every day. They should also appoint a citizens watch dog community of some of the local residents here. As you've seen, they can be very good at networking in their neighborhood. They need a voice in this project. A responsible person to repair the roads before, during, and after this project. A responsible person for improved
6 7 8 9 10 11 12 13 14 15 16 17 18 19 20 21 22 23 24	Anyone else? Yes, ma'am, Ms. Vassey. PAULA VASSEY: There are a few more issues of concern. First, I'm going to address Mr. Bass. You mentioned the cost of a test for dioxin, are you saying that the people in this community are not worth the \$2,000 that it costs to do the dioxin test? MR. PHIL BASS: Absolutely not. What I'm saying to you is, that we have to be good stewards of the state's money. We have to make decisions as to where we get the most value and where the contamination is because we want to deal with where the real issues are, where the health impacts are. If we're out going somewhere where we know or believe very strongly that the evidence says there is not an issue, then we	5 6 7 8 9 10 11 12 13 14 15 16 17 18 19 20 21 22 23 24	The other thing is, as part of the permitting process, things to be looked at. Has MEMA or can we involve MEMA or FEMA to discuss the benefits of adding more water into this area versus buying out more houses? I would think that would be a step in the right direction. Some more issues of concern would be the stated hours and days of operation. A responsible party should be part of the permit process to keep the roads clean so these residents do not have to have a health hazard riding up and down their roads every day. They should also appoint a citizens watch dog community of some of the local residents here. As you've seen, they can be very good at networking in their neighborhood. They need a voice in this project. A responsible person to repair the roads before, during, and after this project. A responsible person for improved drainage during and after this project.

5	Page 129		Page 131
1	would like an explanation of what that cash	1	Yes, ma'am.
	bond would cover. Another one would be a		ELLA HOLMES-HINES:
$\overline{3}$	responsible person to provide security on site	3	Ella Holmes-Hines, City of
4	to protect the neighborhood children. An	4	Gulfport. One of the things I wanted to ask,
5	endowment to the City of Gulfport if y'all are	5	do you know how soon that the second public
6	going to permit this project and try to give	6	hearing can be held?
	them a park they don't want, then an endowment		MR. JERRY CAIN:
8		8	
	that would help to pay the cost of maintaining	9	I think what you're asking is do
	and overseeing this site would be a benefit.	10	we know there is not a second public hearing
10	There is a couple more. They need a person in		that happens before there is a decision made by
11	their neighborhood that can wash cars and	11	the permit board. Can I talk to you a little
12	houses on a regular basis. Four years of	12	bit about the process?
13	eating dust from Fore's dump trucks, sucks.	13	ELLA HOLMES-HINES:
14	Thank you.	14	But before you move from there,
15	MR. JERRY CAIN:	15	when does the permit board meet? We would like
16	Anyone else that would like to	16	to have a caravan coming into that meeting.
17	speak?	17	MR. JERRY CAIN:
18	HOWARD PAGE:	18	First off, the permit board meets
19	Howard Page, I would like to say	19	on the second Tuesday of every month. That's
20	thank you. I would like to quickly add one	20	their regular scheduled meeting. I don't know
21	more point that I think has been brought up and	21	when this issue will go before them, but I will
22	I had mentioned it. There is a coast wide EIS	22	insure you that
23	being done right now, as I'm sure y'all are	23	ELLA HOLMES-HINES:
24	aware. I believe we expect the results in	24	We will be notified?
25	October or so. And I think that because of the	25	MR. JERRY CAIN:
	Page 130		Page 132
1		1	
1	cumulative impacts of the large project at	1	Yes.
2	cumulative impacts of the large project at Turkey Creek wetland fill and a project of this	2	Yes. ELLA HOLMES-HINES:
23	cumulative impacts of the large project at Turkey Creek wetland fill and a project of this magnitude that I would like you to pass onto	23	Yes. ELLA HOLMES-HINES: We would like to be present in
2 3 4	cumulative impacts of the large project at Turkey Creek wetland fill and a project of this magnitude that I would like you to pass onto the permit board that I would like for them to	2 3 4	Yes. ELLA HOLMES-HINES: We would like to be present in that meeting to listen to the process so they
2 3 4 5	cumulative impacts of the large project at Turkey Creek wetland fill and a project of this magnitude that I would like you to pass onto the permit board that I would like for them to wait for the results of that EIS and to	2 3 4 5	Yes. ELLA HOLMES-HINES: We would like to be present in that meeting to listen to the process so they can put faces with the people who are talking.
2 3 4 5 6	cumulative impacts of the large project at Turkey Creek wetland fill and a project of this magnitude that I would like you to pass onto the permit board that I would like for them to wait for the results of that EIS and to consider all of that information at once. I	2 3 4 5 6	Yes. ELLA HOLMES-HINES: We would like to be present in that meeting to listen to the process so they can put faces with the people who are talking. MR. JERRY CAIN:
2 3 4 5 6 7	cumulative impacts of the large project at Turkey Creek wetland fill and a project of this magnitude that I would like you to pass onto the permit board that I would like for them to wait for the results of that EIS and to consider all of that information at once. I think a lot of the information that the	2 3 4 5 6 7	Yes. ELLA HOLMES-HINES: We would like to be present in that meeting to listen to the process so they can put faces with the people who are talking. MR. JERRY CAIN: Yes, ma'am.
2 3 4 5 6 7 8	cumulative impacts of the large project at Turkey Creek wetland fill and a project of this magnitude that I would like you to pass onto the permit board that I would like for them to wait for the results of that EIS and to consider all of that information at once. I think a lot of the information that the citizens were asking for here tonight will be	2 3 4 5 6 7 8	Yes. ELLA HOLMES-HINES: We would like to be present in that meeting to listen to the process so they can put faces with the people who are talking. MR. JERRY CAIN: Yes, ma'am. ELLA HOLMES-HINES:
2 3 4 5 6 7 8 9	cumulative impacts of the large project at Turkey Creek wetland fill and a project of this magnitude that I would like you to pass onto the permit board that I would like for them to wait for the results of that EIS and to consider all of that information at once. I think a lot of the information that the citizens were asking for here tonight will be in that EIS, so I just wanted to mention that.	2 3 4 5 6 7 8 9	Yes. ELLA HOLMES-HINES: We would like to be present in that meeting to listen to the process so they can put faces with the people who are talking. MR. JERRY CAIN: Yes, ma'am. ELLA HOLMES-HINES: This board, this panel that has
2 3 4 5 6 7 8 9 10	cumulative impacts of the large project at Turkey Creek wetland fill and a project of this magnitude that I would like you to pass onto the permit board that I would like for them to wait for the results of that EIS and to consider all of that information at once. I think a lot of the information that the citizens were asking for here tonight will be in that EIS, so I just wanted to mention that. MEMBER OF THE AUDIENCE:	2 3 4 5 6 7 8 9 10	Yes. ELLA HOLMES-HINES: We would like to be present in that meeting to listen to the process so they can put faces with the people who are talking. MR. JERRY CAIN: Yes, ma'am. ELLA HOLMES-HINES: This board, this panel that has endured three hours of discussion, will you
2 3 4 5 6 7 8 9 10 11	cumulative impacts of the large project at Turkey Creek wetland fill and a project of this magnitude that I would like you to pass onto the permit board that I would like for them to wait for the results of that EIS and to consider all of that information at once. I think a lot of the information that the citizens were asking for here tonight will be in that EIS, so I just wanted to mention that. MEMBER OF THE AUDIENCE: I'm going to be very brief. I	2 3 4 5 6 7 8 9 10 11	Yes. ELLA HOLMES-HINES: We would like to be present in that meeting to listen to the process so they can put faces with the people who are talking. MR. JERRY CAIN: Yes, ma'am. ELLA HOLMES-HINES: This board, this panel that has endured three hours of discussion, will you make a recommendation to the permit board?
2 3 4 5 6 7 8 9 10 11 12	cumulative impacts of the large project at Turkey Creek wetland fill and a project of this magnitude that I would like you to pass onto the permit board that I would like for them to wait for the results of that EIS and to consider all of that information at once. I think a lot of the information that the citizens were asking for here tonight will be in that EIS, so I just wanted to mention that. MEMBER OF THE AUDIENCE: I'm going to be very brief. I just wanted to thank God	2 3 4 5 6 7 8 9 10 11 12	Yes. ELLA HOLMES-HINES: We would like to be present in that meeting to listen to the process so they can put faces with the people who are talking. MR. JERRY CAIN: Yes, ma'am. ELLA HOLMES-HINES: This board, this panel that has endured three hours of discussion, will you make a recommendation to the permit board? MR. JERRY CAIN:
2 3 4 5 6 7 8 9 10 11 12 13	cumulative impacts of the large project at Turkey Creek wetland fill and a project of this magnitude that I would like you to pass onto the permit board that I would like for them to wait for the results of that EIS and to consider all of that information at once. I think a lot of the information that the citizens were asking for here tonight will be in that EIS, so I just wanted to mention that. MEMBER OF THE AUDIENCE: I'm going to be very brief. I just wanted to thank God MR. JERRY CAIN:	2 3 4 5 6 7 8 9 10 11 12 13	Yes. ELLA HOLMES-HINES: We would like to be present in that meeting to listen to the process so they can put faces with the people who are talking. MR. JERRY CAIN: Yes, ma'am. ELLA HOLMES-HINES: This board, this panel that has endured three hours of discussion, will you make a recommendation to the permit board? MR. JERRY CAIN: I will make a recommendation to
2 3 4 5 6 7 8 9 10 11 12 13 14	cumulative impacts of the large project at Turkey Creek wetland fill and a project of this magnitude that I would like you to pass onto the permit board that I would like for them to wait for the results of that EIS and to consider all of that information at once. I think a lot of the information that the citizens were asking for here tonight will be in that EIS, so I just wanted to mention that. MEMBER OF THE AUDIENCE: I'm going to be very brief. I just wanted to thank God MR. JERRY CAIN: Please state your name.	2 3 4 5 6 7 8 9 10 11 12 13 14	Yes. ELLA HOLMES-HINES: We would like to be present in that meeting to listen to the process so they can put faces with the people who are talking. MR. JERRY CAIN: Yes, ma'am. ELLA HOLMES-HINES: This board, this panel that has endured three hours of discussion, will you make a recommendation to the permit board? MR. JERRY CAIN: I will make a recommendation to the permit board.
2 3 4 5 6 7 8 9 10 11 12 13 14 15	cumulative impacts of the large project at Turkey Creek wetland fill and a project of this magnitude that I would like you to pass onto the permit board that I would like for them to wait for the results of that EIS and to consider all of that information at once. I think a lot of the information that the citizens were asking for here tonight will be in that EIS, so I just wanted to mention that. MEMBER OF THE AUDIENCE: I'm going to be very brief. I just wanted to thank God MR. JERRY CAIN: Please state your name. ROSIE GARNER:	2 3 4 5 6 7 8 9 10 11 12 13 14 15	Yes. ELLA HOLMES-HINES: We would like to be present in that meeting to listen to the process so they can put faces with the people who are talking. MR. JERRY CAIN: Yes, ma'am. ELLA HOLMES-HINES: This board, this panel that has endured three hours of discussion, will you make a recommendation to the permit board? MR. JERRY CAIN: I will make a recommendation to the permit board. ELLA HOLMES-HINES AUDIENCE:
2 3 4 5 6 7 8 9 10 11 12 13 14 15 16	cumulative impacts of the large project at Turkey Creek wetland fill and a project of this magnitude that I would like you to pass onto the permit board that I would like for them to wait for the results of that EIS and to consider all of that information at once. I think a lot of the information that the citizens were asking for here tonight will be in that EIS, so I just wanted to mention that. MEMBER OF THE AUDIENCE: I'm going to be very brief. I just wanted to thank God MR. JERRY CAIN: Please state your name. ROSIE GARNER: Rosie Garner. I just wanted to	2 3 4 5 6 7 8 9 10 11 12 13 14 15 16	Yes. ELLA HOLMES-HINES: We would like to be present in that meeting to listen to the process so they can put faces with the people who are talking. MR. JERRY CAIN: Yes, ma'am. ELLA HOLMES-HINES: This board, this panel that has endured three hours of discussion, will you make a recommendation to the permit board? MR. JERRY CAIN: I will make a recommendation to the permit board. ELLA HOLMES-HINES AUDIENCE: In that, what have you gathered
2 3 4 5 6 7 8 9 10 11 12 13 14 15 16 17	cumulative impacts of the large project at Turkey Creek wetland fill and a project of this magnitude that I would like you to pass onto the permit board that I would like for them to wait for the results of that EIS and to consider all of that information at once. I think a lot of the information that the citizens were asking for here tonight will be in that EIS, so I just wanted to mention that. MEMBER OF THE AUDIENCE: I'm going to be very brief. I just wanted to thank God MR. JERRY CAIN: Please state your name. ROSIE GARNER: Rosie Garner. I just wanted to say that I thank God for the key people that	2 3 4 5 6 7 8 9 10 11 12 13 14 15 16 17	Yes. ELLA HOLMES-HINES: We would like to be present in that meeting to listen to the process so they can put faces with the people who are talking. MR. JERRY CAIN: Yes, ma'am. ELLA HOLMES-HINES: This board, this panel that has endured three hours of discussion, will you make a recommendation to the permit board? MR. JERRY CAIN: I will make a recommendation to the permit board. ELLA HOLMES-HINES AUDIENCE: In that, what have you gathered from this meeting that you can say you will
2 3 4 5 6 7 8 9 10 11 12 13 14 15 16 17 18	cumulative impacts of the large project at Turkey Creek wetland fill and a project of this magnitude that I would like you to pass onto the permit board that I would like for them to wait for the results of that EIS and to consider all of that information at once. I think a lot of the information that the citizens were asking for here tonight will be in that EIS, so I just wanted to mention that. MEMBER OF THE AUDIENCE: I'm going to be very brief. I just wanted to thank God MR. JERRY CAIN: Please state your name. ROSIE GARNER: Rosie Garner. I just wanted to say that I thank God for the key people that are working on our behalf, State Representative	2 3 4 5 6 7 8 9 10 11 12 13 14 15 16 17 18	Yes. ELLA HOLMES-HINES: We would like to be present in that meeting to listen to the process so they can put faces with the people who are talking. MR. JERRY CAIN: Yes, ma'am. ELLA HOLMES-HINES: This board, this panel that has endured three hours of discussion, will you make a recommendation to the permit board? MR. JERRY CAIN: I will make a recommendation to the permit board. ELLA HOLMES-HINES AUDIENCE: In that, what have you gathered from this meeting that you can say you will communicate to that board.
2 3 4 5 6 7 8 9 10 11 12 13 14 15 16 17 18 19	cumulative impacts of the large project at Turkey Creek wetland fill and a project of this magnitude that I would like you to pass onto the permit board that I would like for them to wait for the results of that EIS and to consider all of that information at once. I think a lot of the information that the citizens were asking for here tonight will be in that EIS, so I just wanted to mention that. MEMBER OF THE AUDIENCE: I'm going to be very brief. I just wanted to thank God MR. JERRY CAIN: Please state your name. ROSIE GARNER: Rosie Garner. I just wanted to say that I thank God for the key people that are working on our behalf, State Representative Ms. Frances, I wouldn't have known about so	2 3 4 5 6 7 8 9 10 11 12 13 14 15 16 17 18 19	Yes. ELLA HOLMES-HINES: We would like to be present in that meeting to listen to the process so they can put faces with the people who are talking. MR. JERRY CAIN: Yes, ma'am. ELLA HOLMES-HINES: This board, this panel that has endured three hours of discussion, will you make a recommendation to the permit board? MR. JERRY CAIN: I will make a recommendation to the permit board. ELLA HOLMES-HINES AUDIENCE: In that, what have you gathered from this meeting that you can say you will communicate to that board. MR. JERRY CAIN:
2 3 4 5 6 7 8 9 10 11 12 13 14 15 16 17 18 19 20	cumulative impacts of the large project at Turkey Creek wetland fill and a project of this magnitude that I would like you to pass onto the permit board that I would like for them to wait for the results of that EIS and to consider all of that information at once. I think a lot of the information that the citizens were asking for here tonight will be in that EIS, so I just wanted to mention that. MEMBER OF THE AUDIENCE: I'm going to be very brief. I just wanted to thank God MR. JERRY CAIN: Please state your name. ROSIE GARNER: Rosie Garner. I just wanted to say that I thank God for the key people that are working on our behalf, State Representative Ms. Frances, I wouldn't have known about so much if she had not kept me informed. And I	2 3 4 5 6 7 8 9 10 11 12 13 14 15 16 17 18 19 20	Yes. ELLA HOLMES-HINES: We would like to be present in that meeting to listen to the process so they can put faces with the people who are talking. MR. JERRY CAIN: Yes, ma'am. ELLA HOLMES-HINES: This board, this panel that has endured three hours of discussion, will you make a recommendation to the permit board? MR. JERRY CAIN: I will make a recommendation to the permit board. ELLA HOLMES-HINES AUDIENCE: In that, what have you gathered from this meeting that you can say you will communicate to that board. MR. JERRY CAIN: Well, I can certainly say that it
2 3 4 5 6 7 8 9 10 11 12 13 14 15 16 17 18 19 20 21	cumulative impacts of the large project at Turkey Creek wetland fill and a project of this magnitude that I would like you to pass onto the permit board that I would like for them to wait for the results of that EIS and to consider all of that information at once. I think a lot of the information that the citizens were asking for here tonight will be in that EIS, so I just wanted to mention that. MEMBER OF THE AUDIENCE: I'm going to be very brief. I just wanted to thank God MR. JERRY CAIN: Please state your name. ROSIE GARNER: Rosie Garner. I just wanted to say that I thank God for the key people that are working on our behalf, State Representative Ms. Frances, I wouldn't have known about so much if she had not kept me informed. And I thank God for also our city council, Ms.	2 3 4 5 6 7 8 9 10 11 12 13 14 15 16 17 18 19 20 21	Yes. ELLA HOLMES-HINES: We would like to be present in that meeting to listen to the process so they can put faces with the people who are talking. MR. JERRY CAIN: Yes, ma'am. ELLA HOLMES-HINES: This board, this panel that has endured three hours of discussion, will you make a recommendation to the permit board? MR. JERRY CAIN: I will make a recommendation to the permit board. ELLA HOLMES-HINES AUDIENCE: In that, what have you gathered from this meeting that you can say you will communicate to that board. MR. JERRY CAIN: Well, I can certainly say that it is not something that is wanted by the
2 3 4 5 6 7 8 9 10 11 12 13 14 15 16 17 18 19 20 21 22	cumulative impacts of the large project at Turkey Creek wetland fill and a project of this magnitude that I would like you to pass onto the permit board that I would like for them to wait for the results of that EIS and to consider all of that information at once. I think a lot of the information that the citizens were asking for here tonight will be in that EIS, so I just wanted to mention that. MEMBER OF THE AUDIENCE: I'm going to be very brief. I just wanted to thank God MR. JERRY CAIN: Please state your name. ROSIE GARNER: Rosie Garner. I just wanted to say that I thank God for the key people that are working on our behalf, State Representative Ms. Frances, I wouldn't have known about so much if she had not kept me informed. And I thank God for also our city council, Ms. Holmes, and also Ms. Magee, and all the key	2 3 4 5 6 7 8 9 10 11 12 13 14 15 16 17 18 19 20 21 22	Yes. ELLA HOLMES-HINES: We would like to be present in that meeting to listen to the process so they can put faces with the people who are talking. MR. JERRY CAIN: Yes, ma'am. ELLA HOLMES-HINES: This board, this panel that has endured three hours of discussion, will you make a recommendation to the permit board? MR. JERRY CAIN: I will make a recommendation to the permit board. ELLA HOLMES-HINES AUDIENCE: In that, what have you gathered from this meeting that you can say you will communicate to that board. MR. JERRY CAIN: Well, I can certainly say that it is not something that is wanted by the community. There are very strong compassionS
2 3 4 5 6 7 8 9 10 11 12 13 14 15 16 17 18 19 20 21 22 23	cumulative impacts of the large project at Turkey Creek wetland fill and a project of this magnitude that I would like you to pass onto the permit board that I would like for them to wait for the results of that EIS and to consider all of that information at once. I think a lot of the information that the citizens were asking for here tonight will be in that EIS, so I just wanted to mention that. MEMBER OF THE AUDIENCE: I'm going to be very brief. I just wanted to thank God MR. JERRY CAIN: Please state your name. ROSIE GARNER: Rosie Garner. I just wanted to say that I thank God for the key people that are working on our behalf, State Representative Ms. Frances, I wouldn't have known about so much if she had not kept me informed. And I thank God for also our city council, Ms. Holmes, and also Ms. Magee, and all the key people that have really kept us abreast of	2 3 4 5 6 7 8 9 10 11 12 13 14 15 16 17 18 19 20 21 22 23	Yes. ELLA HOLMES-HINES: We would like to be present in that meeting to listen to the process so they can put faces with the people who are talking. MR. JERRY CAIN: Yes, ma'am. ELLA HOLMES-HINES: This board, this panel that has endured three hours of discussion, will you make a recommendation to the permit board? MR. JERRY CAIN: I will make a recommendation to the permit board. ELLA HOLMES-HINES AUDIENCE: In that, what have you gathered from this meeting that you can say you will communicate to that board. MR. JERRY CAIN: Well, I can certainly say that it is not something that is wanted by the community. There are very strong compassionS to this.
2 3 4 5 6 7 8 9 10 11 12 13 14 15 16 17 18 19 20 21 22	cumulative impacts of the large project at Turkey Creek wetland fill and a project of this magnitude that I would like you to pass onto the permit board that I would like for them to wait for the results of that EIS and to consider all of that information at once. I think a lot of the information that the citizens were asking for here tonight will be in that EIS, so I just wanted to mention that. MEMBER OF THE AUDIENCE: I'm going to be very brief. I just wanted to thank God MR. JERRY CAIN: Please state your name. ROSIE GARNER: Rosie Garner. I just wanted to say that I thank God for the key people that are working on our behalf, State Representative Ms. Frances, I wouldn't have known about so much if she had not kept me informed. And I thank God for also our city council, Ms. Holmes, and also Ms. Magee, and all the key	2 3 4 5 6 7 8 9 10 11 12 13 14 15 16 17 18 19 20 21 22	Yes. ELLA HOLMES-HINES: We would like to be present in that meeting to listen to the process so they can put faces with the people who are talking. MR. JERRY CAIN: Yes, ma'am. ELLA HOLMES-HINES: This board, this panel that has endured three hours of discussion, will you make a recommendation to the permit board? MR. JERRY CAIN: I will make a recommendation to the permit board. ELLA HOLMES-HINES AUDIENCE: In that, what have you gathered from this meeting that you can say you will communicate to that board. MR. JERRY CAIN: Well, I can certainly say that it is not something that is wanted by the community. There are very strong compassionS

	Page 133		Page 135
1	tonight that you can take back and say these	1	looking for.
2	are valid reasons that we really need to look a	2	PAULA VASSEY:
3	this project?	3	On that issue, you said the
4	MR. JERRY CAIN:	4	comment period is closed, but you can still
5	Trust me, I mean, this verbatim	5	address letters to the commissioner
6	record is going to be given to the permit	6	individually.
7	board. We will review this record and we will	7	MR. JERRY CAIN:
8	go through and summarize it and identify the	8	You can write a letter if you
9	points and the issues and bring all of those	9	-
10		10	want to. ELLA HOLMES HINES:
10	concerns to the permit board. There's a lot		We will do that also. Also with
11	that's been said here. But surely, let me	12	
	assure you that we will review it and it will	12	the citizen watchdog area that was a very good
13	be shared with the permit board.		comment that came from this side of the room.
14	ELLA HOLMES-HINES:	14	But let me assure you if we talk about the
15	Do you have any doubt at this	15	park. The City of Gulfport is broke. I will
16	time whether this community wants a park? I	16	say that again, the City of Gulfport is broke.
17	feel sometimes that that's going to be the	17	It cannot fix roads that are torn up from this
18	softest tone that people can adhere to. Have	18	project. It's not going to be able to monitor
19	you heard loudly and clear that the park is not	19	the pond. It will not be able to look at
20	what the citizens want?	20	safety measures. That is just not something
21	MR. JERRY CAIN:	21	now that the City of Gulfport can afford. So
22	Yes, ma'am. I think the best way	22	please educate your board that this is not
23	to reply to that is, I may not be smart, but I	23	about a park that the city can maintain. It
24	am not stupid.	24	will speak very closely to that. And our
25	ELLA HOLMES-HINES:	25	budget which we just approved, which will be
	Page 134		Page 136
1	Thank you. The transcript, we	1	effective tomorrow, that there is not money to
2	are struggling with transcript costs. How much	2	take on such a vast discussion that the
3	would this transcript cost, or can it be given	3	citizens are expecting that when this is turned
4	to one of the representatives of the state,	4	over that we can do this. Thank you, sir.
5	send it to I mean, representative Frances	5	MR. JERRY CAIN:
6	Fredericks or Senator Dawkins, one of the	6	If I may these local issues are
7	MR. JERRY CAIN:	7	decided by the local bodies who hear this
8	We will provide a copy of the	8	information.
9	transcript.	9	ELLA HOLMES-HINES:
10	ELLA HOLMES-HINES:	10	And that will be heard October
11	That will be most helpful because	11	21st at 2:30 is when it will be heard on both
12	we don't have the money to do that.	12	appeals. You at this time do not have a
13	MR. JERRY CAIN:	13	clearance from the city on this project. It
14			
15			will be held October 21st at 2:30.
	Let me say this, we will provide	14 15	will be held October 21st at 2:30. MR, JERRY CAIN:
16	Let me say this, we will provide a copy of the transcript. That will not be for	14	
16 17	Let me say this, we will provide a copy of the transcript. That will not be for the purpose of receiving additional comments.	14 15	MR. JERRY CAIN:
17	Let me say this, we will provide a copy of the transcript. That will not be for the purpose of receiving additional comments. When that comment period is closed. That is	14 15 16	MR. JERRY CAIN: I understand. ELLA HOLMES-HINES:
17 18	Let me say this, we will provide a copy of the transcript. That will not be for the purpose of receiving additional comments. When that comment period is closed. That is the transcript, and that is the documentation	14 15 16 17 18	MR. JERRY CAIN: I understand.
17 18 19	Let me say this, we will provide a copy of the transcript. That will not be for the purpose of receiving additional comments. When that comment period is closed. That is the transcript, and that is the documentation that will be used.	14 15 16 17	MR. JERRY CAIN: I understand. ELLA HOLMES-HINES: Thank you, sir. MR. JERRY CAIN:
17 18 19 20	Let me say this, we will provide a copy of the transcript. That will not be for the purpose of receiving additional comments. When that comment period is closed. That is the transcript, and that is the documentation that will be used. ELLA HOLMES-HINES:	14 15 16 17 18 19	<ul> <li>MR. JERRY CAIN:</li> <li>I understand.</li> <li>ELLA HOLMES-HINES:</li> <li>Thank you, sir.</li> <li>MR. JERRY CAIN:</li> <li>Is there anybody else that would</li> </ul>
17 18 19 20 21	Let me say this, we will provide a copy of the transcript. That will not be for the purpose of receiving additional comments. When that comment period is closed. That is the transcript, and that is the documentation that will be used. ELLA HOLMES-HINES: In that permitting board process?	14 15 16 17 18 19 20 21	MR. JERRY CAIN: I understand. ELLA HOLMES-HINES: Thank you, sir. MR. JERRY CAIN:
17 18 19 20	Let me say this, we will provide a copy of the transcript. That will not be for the purpose of receiving additional comments. When that comment period is closed. That is the transcript, and that is the documentation that will be used. ELLA HOLMES-HINES:	14 15 16 17 18 19 20	MR. JERRY CAIN: I understand. ELLA HOLMES-HINES: Thank you, sir. MR. JERRY CAIN: Is there anybody else that would like to speak?

- I have one more thing I want to
- 24
- say. Walter Thomas. I just want to respond to a comment you made a moment ago about your 25

24

25

ELLA HOLMES-HINES:

No, sir, that's not what I'm

_		-	_
Page	1	3	7
1 10 50		~	

1 board and getting a transcript and the speech. 1 last resort. Possibly our last resort. And we 2 We have a city council down here that don't 2 would wish you all would remember the golden 3 even read their minutes, they know how they're 3 rule, the one that sits on the higher board 4 4 going to vote when they walk into the room. So than any of us will ever sit on says, love your 5 we hope that your board down there is going to 5 neighbor like you love yourself. Do unto 6 others as you would have them do unto you. do a lot better job than ours. This is how 6 7 elected officials in Gulfport do, because they 7 None of you would want your children exposed to 8 never read it what they get. 8 the things, the dangers and the hazards and the 9 9 MR. JERRY CAIN: detriment to your community overloading the 10 Our permit board takes this 10 infrastructure that's already vastly 11 seriously, these issues. And really and truly, 11 undermaintained, the funds, the councilwoman 12 12 as you might imagine, this is going to be quite has just said we don't have the funds to 13 a voluminous transcript. And as I have to 13 maintain it in the shape that it's in. 14 present things to the permit board and answer 14 So how in good conscience, how in 15 questions from them, it's obvious if you read 15 good conscience could we issue a permit to 16 this stuff. I can't say that every permit 16 bring about further detriment, further 17 17 board member reads every word, but I can say deprivation than is already here. I pray that 18 that I feel when I stand before them they have 18 you all will indeed hear the hearts of these 19 considered the issue. 19 people. We're not against development. There 20 20 MEMBER OF THE AUDIENCE: is nobody in this town that knows that we need 21 I might just have one word, my 21 money and jobs anymore than those of us that 22 president left before I got a chance to speak. 22 have been in this room tonight. But we just 23 MR. JERRY CAIN: 23 don't need it to further tear down the little 24 Can you state your name? 24 bit that's already here. Thank you. 25 EDDIE HARTWELL: 25 MR. JERRY CAIN:

#### Page 138


Page 140 1 My name is Eddie Hartwell, I'm a 1 I want to talk about next steps, 2 pastor of the St. James Baptist Church, and I 2 but before I do that I want to know if there is 3 3 have members of our church that live in this anybody that would like to add anything else 4 community. 4 before we go on? 5 5 I know it's probably an ugly The next steps. Well, obviously 6 6 thing to even have to say in this day and time, the next steps are that this record will be 7 7 but on sometimes on issues like this, this developed by the court reporter, we will 8 8 group of people are not fairly represented. continue to receive written comments. I didn't 9 There are times when things come into our 9 look at the calendar, but whatever 14 days is 10 10 community and it's shoved right straight down from now. October 14th, that's an easy one. 11 our throat, I know y'all heard it a while ago. 11 And so if you want additional 12 There is a thing, I don't know exactly how to 12 written comments to be received they need to be 13 define it, as environmental racism. It looks 13 received in our office by close of business on 14 like the dirty projects wind up in our 14 October 14th. 15 15 communities. This development, Mr. Fore owns Once that record is completed, 16 property all over Harrison County, I know, I 16 the staff will begin the work of reviewing all 17 serve on the Harrison County Zoning Commission. 17 the comments that you've made. And we will be 18 We pass good projects, you know, for him, and 18 for sure identifying those issues that are 19 19 sometimes with opposition, sometimes without clearly environmental, and those issues that 20 opposition, but we always way it and do it 20 are technical, and those issues that go to 21 fairly. But each one of those times we've 21 quality of life and community concerns. 22 22 never had the kind of outcry against a project As we identify those, we will 23 from the community like we have with this one. 23 flush out wherever it goes in terms of 24 24 providing an adequate response to the permit Your organization that you all 25 are representing here tonight is possibly our 25 board to consider. We will give -- once

	Page 141		Page 143
1.			
1	completed, this matter will be scheduled before	1 of whatever testimony of those witnesses who	
2	the permit board. I do not know at this date	2 submitted the pretrial testimony.	
3	which permit board meeting it will be. I do	3 Then the permit board based on	
4	not know how long it is going to take to go	4 all of that makes a decision. The decision can	
5	through this process.	5 be to affirm whatever their original decision	
6	I will tell you that we will	6 was, it could be to change their original	
7	insure that the community representatives that	7 decision, or it could be to modify it. That	
8	have been identified through this hearing will	8 decision then is appealable to the Chancery	
9	be notified in advance, typically two weeks is	9 Court, and you have to request for the appeal,	
10	what we try to do, ten working days, so that	10 and then based on the record that is generated	
11	you will have an opportunity to be present if	11 during the formal evidentiary hearing before	
12	you care to at that meeting. Again, but I need	12 the permit board, it then goes to Chancery	
13	to be genuine with you, the next meeting of the	13 Court. And then there is a decision there and	
14	permit board is not a hearing. It is a meeting	14 ultimately it can go to the State Supreme Court	
		15 that if aggrieved parties continue to appeal	
15	where we will tell the permit board the results	16 it. That's the process.	
16	of this hearing and, of course, they will have	17 Next step is to formalize a	
17	the record and then they will decide whether	•	
18	they want to make a decision on the issue or	18 transcript, then to the staff to prepare the	
19	(INAUDIBLE) whatever it is.	19 information for the permit board and bring it	
20	What the permit board typically	20 to the permit board, the permit board to make a	
21	allows for is for a representative of both	21 decision. I do not know today what day that	
22	sides of the issue to make a brief	22 will be. Yes, ma'am.	
23	presentation, generally five to ten minutes,	23 REPRESENTATIVE FRANCES FREDE	RICKS:
24	before the permit board. And I think in large	24 Do I need to send another letter	
25	part it's done just for the very reason that	25 to you to ask, because I've already requested	
1 2 3 4 5 6 7 8 9 10 11 12 13 14 15 16 17 18 19 20	Page 142 you said, so that some of the compassion, the feeling, emotion can be shared with the permit board. But again, it is not a hearing. And this is something that the permit board traditionally does. Once the permit board makes a decision, and whatever the decision is, it's going to potentially aggrieve someone on one side. If the aggrieved party requests an evidentiary hearing, then there will be an evidentiary hearing. What an evidentiary hearing is, is something very much akin to a trial. There will be the applicant, there will be the department, and then whoever requests the hearing. And then they will be in a formal quasi-courtroom setting, sworn witnesses and evidence presented regarding the issue. The process is that once that hearing has been requested, then we notify the party that they are involved with that they are	1an evidentiary hearing because I was afraid of2what was going to happen, do I need to3MR. JERRY CAIN:4Yes, ma'am. I'm sorry, I should5have remembered. That's correct. You have6already appealed the mining permit, and what7the staff expects, there may be appeals of the8wastewater, the water permits, and so if there9are appeals we will handle all of those10together. So you will not necessarily have to11re-request an appeal of the mining permit. If12the decision on the wastewater permit is13adverse to your position, then you would need14to request an appeal, if you care to, of that15permit, the wastewater permit.16REPRESENTATIVE FRANCES FREDE17Would those two hearings be at18the same time?19MR. JERRY CAIN:20Yes. ma'am.	Page 144
2 3 4 5 6 7 8 9 10 11 12 13 14 15 16 17 18 19 20	you said, so that some of the compassion, the feeling, emotion can be shared with the permit board. But again, it is not a hearing. And this is something that the permit board traditionally does. Once the permit board makes a decision, and whatever the decision is, it's going to potentially aggrieve someone on one side. If the aggrieved party requests an evidentiary hearing, then there will be an evidentiary hearing. What an evidentiary hearing is, is something very much akin to a trial. There will be the applicant, there will be the department, and then whoever requests the hearing. And then they will be in a formal quasi-courtroom setting, sworn witnesses and evidence presented regarding the issue. The process is that once that hearing has been requested, then we notify the party that they are involved with that they are	<ul> <li>what was going to happen, do I need to</li> <li>MR. JERRY CAIN:</li> <li>Yes, ma'am. I'm sorry, I should</li> <li>have remembered. That's correct. You have</li> <li>already appealed the mining permit, and what</li> <li>the staff expects, there may be appeals of the</li> <li>wastewater, the water permits, and so if there</li> <li>are appeals we will handle all of those</li> <li>together. So you will not necessarily have to</li> <li>re-request an appeal of the mining permit. If</li> <li>the decision on the wastewater permit is</li> <li>adverse to your position, then you would need</li> <li>to request an appeal, if you care to, of that</li> <li>permit, the wastewater permit.</li> <li>REPRESENTATIVE FRANCES FREDE</li> <li>Would those two hearings be at</li> <li>the same time?</li> <li>MR. JERRY CAIN:</li> <li>Yes, ma'am.</li> </ul>	RICKS:
2 3 4 5 6 7 8 9 10 11 12 13 14 15 16 17 18 19 20 21	you said, so that some of the compassion, the feeling, emotion can be shared with the permit board. But again, it is not a hearing. And this is something that the permit board traditionally does. Once the permit board makes a decision, and whatever the decision is, it's going to potentially aggrieve someone on one side. If the aggrieved party requests an evidentiary hearing, then there will be an evidentiary hearing. What an evidentiary hearing is, is something very much akin to a trial. There will be the applicant, there will be the department, and then whoever requests the hearing. And then they will be in a formal quasi-courtroom setting, sworn witnesses and evidence presented regarding the issue. The process is that once that hearing has been requested, then we notify the party that they are involved with that they are to submit pretrial testimony, and there is a	<ul> <li>what was going to happen, do I need to</li> <li>MR. JERRY CAIN:</li> <li>Yes, ma'am. I'm sorry, I should</li> <li>have remembered. That's correct. You have</li> <li>already appealed the mining permit, and what</li> <li>the staff expects, there may be appeals of the</li> <li>wastewater, the water permits, and so if there</li> <li>are appeals we will handle all of those</li> <li>together. So you will not necessarily have to</li> <li>re-request an appeal of the mining permit. If</li> <li>the decision on the wastewater permit is</li> <li>adverse to your position, then you would need</li> <li>to request an appeal, if you care to, of that</li> <li>permit, the wastewater permit.</li> <li>REPRESENTATIVE FRANCES FREDE</li> <li>MR. JERRY CAIN:</li> <li>Yes, ma'am.</li> <li>REPRESENTATIVE FRANCES FREDE</li> </ul>	RICKS:
2 3 4 5 6 7 8 9 10 11 12 13 14 15 16 17 18 19 20 21 22	you said, so that some of the compassion, the feeling, emotion can be shared with the permit board. But again, it is not a hearing. And this is something that the permit board traditionally does. Once the permit board makes a decision, and whatever the decision is, it's going to potentially aggrieve someone on one side. If the aggrieved party requests an evidentiary hearing, then there will be an evidentiary hearing. What an evidentiary hearing is, is something very much akin to a trial. There will be the applicant, there will be the department, and then whoever requests the hearing. And then they will be in a formal quasi-courtroom setting, sworn witnesses and evidence presented regarding the issue. The process is that once that hearing has been requested, then we notify the party that they are involved with that they are to submit pretrial testimony, and there is a process where we try to get most of the	<ul> <li>what was going to happen, do I need to</li> <li>MR. JERRY CAIN:</li> <li>Yes, ma'am. I'm sorry, I should</li> <li>have remembered. That's correct. You have</li> <li>already appealed the mining permit, and what</li> <li>the staff expects, there may be appeals of the</li> <li>wastewater, the water permits, and so if there</li> <li>are appeals we will handle all of those</li> <li>together. So you will not necessarily have to</li> <li>re-request an appeal of the mining permit. If</li> <li>the decision on the wastewater permit is</li> <li>adverse to your position, then you would need</li> <li>to request an appeal, if you care to, of that</li> <li>permit, the wastewater permit.</li> <li>REPRESENTATIVE FRANCES FREDE</li> <li>MR. JERRY CAIN:</li> <li>Yes, ma'am.</li> <li>REPRESENTATIVE FRANCES FREDE</li> <li>Okay. Do I have to go through</li> </ul>	RICKS:
2 3 4 5 6 7 8 9 10 11 12 13 14 15 16 17 18 19 20 21 22 23	you said, so that some of the compassion, the feeling, emotion can be shared with the permit board. But again, it is not a hearing. And this is something that the permit board traditionally does. Once the permit board makes a decision, and whatever the decision is, it's going to potentially aggrieve someone on one side. If the aggrieved party requests an evidentiary hearing, then there will be an evidentiary hearing. What an evidentiary hearing is, is something very much akin to a trial. There will be the applicant, there will be the department, and then whoever requests the hearing. And then they will be in a formal quasi-courtroom setting, sworn witnesses and evidence presented regarding the issue. The process is that once that hearing has been requested, then we notify the party that they are involved with that they are to submit pretrial testimony, and there is a process where we try to get most of the testimony (INAUDIBLE) in advance. Those issues	<ul> <li>what was going to happen, do I need to</li> <li>MR. JERRY CAIN:</li> <li>Yes, ma'am. I'm sorry, I should</li> <li>have remembered. That's correct. You have</li> <li>already appealed the mining permit, and what</li> <li>the staff expects, there may be appeals of the</li> <li>wastewater, the water permits, and so if there</li> <li>are appeals we will handle all of those</li> <li>together. So you will not necessarily have to</li> <li>re-request an appeal of the mining permit. If</li> <li>the decision on the wastewater permit is</li> <li>adverse to your position, then you would need</li> <li>to request an appeal, if you care to, of that</li> <li>permit, the wastewater permit.</li> <li>REPRESENTATIVE FRANCES FREDE</li> <li>Would those two hearings be at</li> <li>the same time?</li> <li>MR. JERRY CAIN:</li> <li>Yes, ma'am.</li> <li>REPRESENTATIVE FRANCES FREDE</li> <li>Okay. Do I have to go through</li> <li>that in order to get to Chancery Court, is that</li> </ul>	RICKS:
2 3 4 5 6 7 8 9 10 11 12 13 14 15 16 17 18 19 20 21 22 23 24	you said, so that some of the compassion, the feeling, emotion can be shared with the permit board. But again, it is not a hearing. And this is something that the permit board traditionally does. Once the permit board makes a decision, and whatever the decision is, it's going to potentially aggrieve someone on one side. If the aggrieved party requests an evidentiary hearing, then there will be an evidentiary hearing. What an evidentiary hearing is, is something very much akin to a trial. There will be the applicant, there will be the department, and then whoever requests the hearing. And then they will be in a formal quasi-courtroom setting, sworn witnesses and evidence presented regarding the issue. The process is that once that hearing has been requested, then we notify the party that they are involved with that they are to submit pretrial testimony, and there is a process where we try to get most of the testimony (INAUDIBLE) in advance. Those issues can then be review by the permit board and then	<ul> <li>what was going to happen, do I need to</li> <li>MR. JERRY CAIN:</li> <li>Yes, ma'am. I'm sorry, I should</li> <li>have remembered. That's correct. You have</li> <li>already appealed the mining permit, and what</li> <li>the staff expects, there may be appeals of the</li> <li>wastewater, the water permits, and so if there</li> <li>are appeals we will handle all of those</li> <li>together. So you will not necessarily have to</li> <li>re-request an appeal of the mining permit. If</li> <li>the decision on the wastewater permit is</li> <li>adverse to your position, then you would need</li> <li>to request an appeal, if you care to, of that</li> <li>permit, the wastewater permit.</li> <li>REPRESENTATIVE FRANCES FREDE</li> <li>Would those two hearings be at</li> <li>the same time?</li> <li>MR. JERRY CAIN:</li> <li>Yes, ma'am.</li> <li>REPRESENTATIVE FRANCES FREDE</li> <li>Okay. Do I have to go through</li> <li>that in order to get to Chancery Court, is that</li> <li>what you are saying?</li> </ul>	RICKS:
2 3 4 5 6 7 8 9 10 11 12 13 14 15 16 17 18 19 20 21 22 23	you said, so that some of the compassion, the feeling, emotion can be shared with the permit board. But again, it is not a hearing. And this is something that the permit board traditionally does. Once the permit board makes a decision, and whatever the decision is, it's going to potentially aggrieve someone on one side. If the aggrieved party requests an evidentiary hearing, then there will be an evidentiary hearing. What an evidentiary hearing is, is something very much akin to a trial. There will be the applicant, there will be the department, and then whoever requests the hearing. And then they will be in a formal quasi-courtroom setting, sworn witnesses and evidence presented regarding the issue. The process is that once that hearing has been requested, then we notify the party that they are involved with that they are to submit pretrial testimony, and there is a process where we try to get most of the testimony (INAUDIBLE) in advance. Those issues	<ul> <li>what was going to happen, do I need to</li> <li>MR. JERRY CAIN:</li> <li>Yes, ma'am. I'm sorry, I should</li> <li>have remembered. That's correct. You have</li> <li>already appealed the mining permit, and what</li> <li>the staff expects, there may be appeals of the</li> <li>wastewater, the water permits, and so if there</li> <li>are appeals we will handle all of those</li> <li>together. So you will not necessarily have to</li> <li>re-request an appeal of the mining permit. If</li> <li>the decision on the wastewater permit is</li> <li>adverse to your position, then you would need</li> <li>to request an appeal, if you care to, of that</li> <li>permit, the wastewater permit.</li> <li>REPRESENTATIVE FRANCES FREDE</li> <li>Would those two hearings be at</li> <li>the same time?</li> <li>MR. JERRY CAIN:</li> <li>Yes, ma'am.</li> <li>REPRESENTATIVE FRANCES FREDE</li> <li>Okay. Do I have to go through</li> <li>that in order to get to Chancery Court, is that</li> </ul>	RICKS:
2 3 4 5 6 7 8 9 10 11 12 13 14 15 16 17 18 19 20 21 22 23 24	you said, so that some of the compassion, the feeling, emotion can be shared with the permit board. But again, it is not a hearing. And this is something that the permit board traditionally does. Once the permit board makes a decision, and whatever the decision is, it's going to potentially aggrieve someone on one side. If the aggrieved party requests an evidentiary hearing, then there will be an evidentiary hearing. What an evidentiary hearing is, is something very much akin to a trial. There will be the applicant, there will be the department, and then whoever requests the hearing. And then they will be in a formal quasi-courtroom setting, sworn witnesses and evidence presented regarding the issue. The process is that once that hearing has been requested, then we notify the party that they are involved with that they are to submit pretrial testimony, and there is a process where we try to get most of the testimony (INAUDIBLE) in advance. Those issues can then be review by the permit board and then	<ul> <li>what was going to happen, do I need to</li> <li>MR. JERRY CAIN:</li> <li>Yes, ma'am. I'm sorry, I should</li> <li>have remembered. That's correct. You have</li> <li>already appealed the mining permit, and what</li> <li>the staff expects, there may be appeals of the</li> <li>wastewater, the water permits, and so if there</li> <li>are appeals we will handle all of those</li> <li>together. So you will not necessarily have to</li> <li>re-request an appeal of the mining permit. If</li> <li>the decision on the wastewater permit is</li> <li>adverse to your position, then you would need</li> <li>to request an appeal, if you care to, of that</li> <li>permit, the wastewater permit.</li> <li>REPRESENTATIVE FRANCES FREDE</li> <li>Would those two hearings be at</li> <li>the same time?</li> <li>MR. JERRY CAIN:</li> <li>Yes, ma'am.</li> <li>REPRESENTATIVE FRANCES FREDE</li> <li>Okay. Do I have to go through</li> <li>that in order to get to Chancery Court, is that</li> <li>what you are saying?</li> </ul>	RICKS:

	Page 145		Page
1	Yes, ma'am.	1	listening to us, and I'm praying and I'm asking
2	REPRESENTATIVE FRANCES FREDERICKS:	2	you all, I'm asking the people in this room
3	Have to do the evidentiary	3	that know how to pray, let's pray. We do not,
4	hearing in order to get into Chancery Court?	4	if you don't get anything else out of this
5	MR. JERRY CAIN:	5	tonight, we do not, do not. We're not talking
6	Yes, ma'am. Again, that all	6	about no park, I don't even want a park to come
7	depends on whatever the decisions are and who	7	up when you all are talking about this, we just
8	is aggrieved and so forth. So it's a process.	8	plain simple do not want this. Just that plain
9	And it's 30 days from the date of the permit	9	and simple. No park to come up. We just don't
10	board action to request a hearing; is that	10	want that pit. Thank you.
11	right? So the date the permit board makes a	11	MR. JERRY CAIN:
12	decision on the modification of the mining	12	Yes, ma'am.
13	permit and to the wastewater permit, there is	12	BOOKER NATSON:
14	30 days from that point to request the hearing.	13	Sir, before you close out. My
15	REPRESENTATIVE FRANCES FREDERICKS:	15	name is Booker Natson, again. And here in
16	So I need to do another request?	16	America we are supposed to be a nation, one
17	MR. JERRY CAIN:	17	
18		18	nation under God where the will of the people
10	If you feel aggrieved and are so moved to do so.	18	is the mandated, but we saw in the last
			presidential election where the man that got
20	REPRESENTATIVE FRANCES FREDERICKS:	20	the popular vote didn't become the president.
21	I feel I'm going to be aggrieved,	21	That hurt me because I thought that this was
22	that's why I'm trying to stay ahead. I'm	22	America was striving to be that ideal that we
23	trying to keep it moving.	23	preach to all the world about.
24	MR. JERRY CAIN:	24	If this board ignore the will of
~ -	I am not traing to discourses you	25	the people then what we're saving to the world
25	I am not trying to discourage you	23	the people, then what we're saying to the world
	Page 146		Page
1	Page 146 from doing that. I just want to be careful	1	Page that we are hypocrites. We don't respect the
1 2	Page 146 from doing that. I just want to be careful that this record isn't showing that Mr. Jerry	1 2	Page that we are hypocrites. We don't respect the will of the majority, but the minority with the
1 2 3	Page 146 from doing that. I just want to be careful that this record isn't showing that Mr. Jerry Cain is recommending that all this stuff be	1 2 3	Page that we are hypocrites. We don't respect the will of the majority, but the minority with the money. We are at war right now in Iraq. We're
1 2 3 4	Page 146 from doing that. I just want to be careful that this record isn't showing that Mr. Jerry Cain is recommending that all this stuff be appealed. That's the process. I'm giving a	1 2 3 4	Page that we are hypocrites. We don't respect the will of the majority, but the minority with the money. We are at war right now in Iraq. We're trying to prevail and to tell the world that
1 2 3 4 5	Page 146 from doing that. I just want to be careful that this record isn't showing that Mr. Jerry Cain is recommending that all this stuff be appealed. That's the process. I'm giving a last opportunity for anybody that would like to	1 2 3 4 5	Page that we are hypocrites. We don't respect the will of the majority, but the minority with the money. We are at war right now in Iraq. We're trying to prevail and to tell the world that democracy and peace is what we're all about.
1 2 3 4 5 6	Page 146 from doing that. I just want to be careful that this record isn't showing that Mr. Jerry Cain is recommending that all this stuff be appealed. That's the process. I'm giving a last opportunity for anybody that would like to make a comment?	1 2 3 4 5 6	Page that we are hypocrites. We don't respect the will of the majority, but the minority with the money. We are at war right now in Iraq. We're trying to prevail and to tell the world that democracy and peace is what we're all about. But when we still have areas like here in
1 2 3 4 5 6 7	Page 146 from doing that. I just want to be careful that this record isn't showing that Mr. Jerry Cain is recommending that all this stuff be appealed. That's the process. I'm giving a last opportunity for anybody that would like to make a comment? MEMBER OF THE AUDIENCE:	1 2 3 4 5 6 7	Page that we are hypocrites. We don't respect the will of the majority, but the minority with the money. We are at war right now in Iraq. We're trying to prevail and to tell the world that democracy and peace is what we're all about. But when we still have areas like here in Mississippi where if the people's will do not
1 2 3 4 5 6 7 8	Page 146 from doing that. I just want to be careful that this record isn't showing that Mr. Jerry Cain is recommending that all this stuff be appealed. That's the process. I'm giving a last opportunity for anybody that would like to make a comment? MEMBER OF THE AUDIENCE: I would like to say, I just	1 2 3 4 5 6 7 8	Page that we are hypocrites. We don't respect the will of the majority, but the minority with the money. We are at war right now in Iraq. We're trying to prevail and to tell the world that democracy and peace is what we're all about. But when we still have areas like here in Mississippi where if the people's will do not go forward, then all we're saying is nothing.
1 2 3 4 5 6 7 8 9	Page 146 from doing that. I just want to be careful that this record isn't showing that Mr. Jerry Cain is recommending that all this stuff be appealed. That's the process. I'm giving a last opportunity for anybody that would like to make a comment? MEMBER OF THE AUDIENCE: I would like to say, I just recently started walking a while back here, as	1 2 3 4 5 6 7 8 9	Page that we are hypocrites. We don't respect the will of the majority, but the minority with the money. We are at war right now in Iraq. We're trying to prevail and to tell the world that democracy and peace is what we're all about. But when we still have areas like here in Mississippi where if the people's will do not go forward, then all we're saying is nothing. It's absolutely nothing.
1 2 3 4 5 6 7 8 9 10	Page 146 from doing that. I just want to be careful that this record isn't showing that Mr. Jerry Cain is recommending that all this stuff be appealed. That's the process. I'm giving a last opportunity for anybody that would like to make a comment? MEMBER OF THE AUDIENCE: I would like to say, I just recently started walking a while back here, as you can see I need to, and it's rather nice	1 2 3 4 5 6 7 8 9 10	Page that we are hypocrites. We don't respect the will of the majority, but the minority with the money. We are at war right now in Iraq. We're trying to prevail and to tell the world that democracy and peace is what we're all about. But when we still have areas like here in Mississippi where if the people's will do not go forward, then all we're saying is nothing. It's absolutely nothing. And I would pray that the time
1 2 3 4 5 6 7 8 9 10 11	Page 146 from doing that. I just want to be careful that this record isn't showing that Mr. Jerry Cain is recommending that all this stuff be appealed. That's the process. I'm giving a last opportunity for anybody that would like to make a comment? MEMBER OF THE AUDIENCE: I would like to say, I just recently started walking a while back here, as you can see I need to, and it's rather nice right there on 34th. We've got the sidewalks	1 2 3 4 5 6 7 8 9 10 11	Page that we are hypocrites. We don't respect the will of the majority, but the minority with the money. We are at war right now in Iraq. We're trying to prevail and to tell the world that democracy and peace is what we're all about. But when we still have areas like here in Mississippi where if the people's will do not go forward, then all we're saying is nothing. It's absolutely nothing. And I would pray that the time would come when this country will live up to
1 2 3 4 5 6 7 8 9 10 11 12	Page 146 from doing that. I just want to be careful that this record isn't showing that Mr. Jerry Cain is recommending that all this stuff be appealed. That's the process. I'm giving a last opportunity for anybody that would like to make a comment? MEMBER OF THE AUDIENCE: I would like to say, I just recently started walking a while back here, as you can see I need to, and it's rather nice right there on 34th. We've got the sidewalks there and it's nice and now you want to take	1 2 3 4 5 6 7 8 9 10 11 11 12	Page that we are hypocrites. We don't respect the will of the majority, but the minority with the money. We are at war right now in Iraq. We're trying to prevail and to tell the world that democracy and peace is what we're all about. But when we still have areas like here in Mississippi where if the people's will do not go forward, then all we're saying is nothing. It's absolutely nothing. And I would pray that the time would come when this country will live up to the ideas that all the founding fathers wanted
1 2 3 4 5 6 7 8 9 10 11 12 13	Page 146 from doing that. I just want to be careful that this record isn't showing that Mr. Jerry Cain is recommending that all this stuff be appealed. That's the process. I'm giving a last opportunity for anybody that would like to make a comment? MEMBER OF THE AUDIENCE: I would like to say, I just recently started walking a while back here, as you can see I need to, and it's rather nice right there on 34th. We've got the sidewalks there and it's nice and now you want to take the application to let the guy put the pit	1 2 3 4 5 6 7 8 9 10 11 12 13	Page that we are hypocrites. We don't respect the will of the majority, but the minority with the money. We are at war right now in Iraq. We're trying to prevail and to tell the world that democracy and peace is what we're all about. But when we still have areas like here in Mississippi where if the people's will do not go forward, then all we're saying is nothing. It's absolutely nothing. And I would pray that the time would come when this country will live up to the ideas that all the founding fathers wanted it to be, and I believe that here in this room
1 2 3 4 5 6 7 8 9 10 11 12 13 14	Page 146 from doing that. I just want to be careful that this record isn't showing that Mr. Jerry Cain is recommending that all this stuff be appealed. That's the process. I'm giving a last opportunity for anybody that would like to make a comment? MEMBER OF THE AUDIENCE: I would like to say, I just recently started walking a while back here, as you can see I need to, and it's rather nice right there on 34th. We've got the sidewalks there and it's nice and now you want to take the application to let the guy put the pit there or whatever. I'm asking, please don't do	1 2 3 4 5 6 7 8 9 10 11 12 13 14	Page that we are hypocrites. We don't respect the will of the majority, but the minority with the money. We are at war right now in Iraq. We're trying to prevail and to tell the world that democracy and peace is what we're all about. But when we still have areas like here in Mississippi where if the people's will do not go forward, then all we're saying is nothing. It's absolutely nothing. And I would pray that the time would come when this country will live up to the ideas that all the founding fathers wanted it to be, and I believe that here in this room tonight and the world today, I believe America
1 2 3 4 5 6 7 8 9 10 11 12 13 14 15	Page 146 from doing that. I just want to be careful that this record isn't showing that Mr. Jerry Cain is recommending that all this stuff be appealed. That's the process. I'm giving a last opportunity for anybody that would like to make a comment? MEMBER OF THE AUDIENCE: I would like to say, I just recently started walking a while back here, as you can see I need to, and it's rather nice right there on 34th. We've got the sidewalks there and it's nice and now you want to take the application to let the guy put the pit there or whatever. I'm asking, please don't do it because our people in our neighborhood are	1 2 3 4 5 6 7 8 9 10 11 12 13 14 15	Page that we are hypocrites. We don't respect the will of the majority, but the minority with the money. We are at war right now in Iraq. We're trying to prevail and to tell the world that democracy and peace is what we're all about. But when we still have areas like here in Mississippi where if the people's will do not go forward, then all we're saying is nothing. It's absolutely nothing. And I would pray that the time would come when this country will live up to the ideas that all the founding fathers wanted it to be, and I believe that here in this room tonight and the world today, I believe America is still in the developing process, and we
1 2 3 4 5 6 7 8 9 10 11 12 13 14 15 16	Page 146 from doing that. I just want to be careful that this record isn't showing that Mr. Jerry Cain is recommending that all this stuff be appealed. That's the process. I'm giving a last opportunity for anybody that would like to make a comment? MEMBER OF THE AUDIENCE: I would like to say, I just recently started walking a while back here, as you can see I need to, and it's rather nice right there on 34th. We've got the sidewalks there and it's nice and now you want to take the application to let the guy put the pit there or whatever. I'm asking, please don't do it because our people in our neighborhood are getting out more and exercising more, and	1 2 3 4 5 6 7 8 9 10 11 12 13 14 15 16	Page that we are hypocrites. We don't respect the will of the majority, but the minority with the money. We are at war right now in Iraq. We're trying to prevail and to tell the world that democracy and peace is what we're all about. But when we still have areas like here in Mississippi where if the people's will do not go forward, then all we're saying is nothing. It's absolutely nothing. And I would pray that the time would come when this country will live up to the ideas that all the founding fathers wanted it to be, and I believe that here in this room tonight and the world today, I believe America is still in the developing process, and we tonight can still allow the will of the people
1 2 3 4 5 6 7 8 9 10 11 12 13 14 15 16 17	Page 146 from doing that. I just want to be careful that this record isn't showing that Mr. Jerry Cain is recommending that all this stuff be appealed. That's the process. I'm giving a last opportunity for anybody that would like to make a comment? MEMBER OF THE AUDIENCE: I would like to say, I just recently started walking a while back here, as you can see I need to, and it's rather nice right there on 34th. We've got the sidewalks there and it's nice and now you want to take the application to let the guy put the pit there or whatever. I'm asking, please don't do it because our people in our neighborhood are getting out more and exercising more, and that's better than putting a pit there and	1 2 3 4 5 6 7 8 9 10 11 12 13 14 15 16 17	Page that we are hypocrites. We don't respect the will of the majority, but the minority with the money. We are at war right now in Iraq. We're trying to prevail and to tell the world that democracy and peace is what we're all about. But when we still have areas like here in Mississippi where if the people's will do not go forward, then all we're saying is nothing. It's absolutely nothing. And I would pray that the time would come when this country will live up to the ideas that all the founding fathers wanted it to be, and I believe that here in this room tonight and the world today, I believe America is still in the developing process, and we tonight can still allow the will of the people and the ideas that our founding fathers founded
1 2 3 4 5 6 7 8 9 10 11 12 13 14 15 16 17 18	Page 146 from doing that. I just want to be careful that this record isn't showing that Mr. Jerry Cain is recommending that all this stuff be appealed. That's the process. I'm giving a last opportunity for anybody that would like to make a comment? MEMBER OF THE AUDIENCE: I would like to say, I just recently started walking a while back here, as you can see I need to, and it's rather nice right there on 34th. We've got the sidewalks there and it's nice and now you want to take the application to let the guy put the pit there or whatever. I'm asking, please don't do it because our people in our neighborhood are getting out more and exercising more, and that's better than putting a pit there and people getting sicker than what they already	1 2 3 4 5 6 7 8 9 10 11 12 13 14 15 16 17 18	Page that we are hypocrites. We don't respect the will of the majority, but the minority with the money. We are at war right now in Iraq. We're trying to prevail and to tell the world that democracy and peace is what we're all about. But when we still have areas like here in Mississippi where if the people's will do not go forward, then all we're saying is nothing. It's absolutely nothing. And I would pray that the time would come when this country will live up to the ideas that all the founding fathers wanted it to be, and I believe that here in this room tonight and the world today, I believe America is still in the developing process, and we tonight can still allow the will of the people and the ideas that our founding fathers founded this land on to go forward by not allowing the
1 2 3 4 5 6 7 8 9 10 11 12 13 14 15 16 17 18 19	Page 146 from doing that. I just want to be careful that this record isn't showing that Mr. Jerry Cain is recommending that all this stuff be appealed. That's the process. I'm giving a last opportunity for anybody that would like to make a comment? MEMBER OF THE AUDIENCE: I would like to say, I just recently started walking a while back here, as you can see I need to, and it's rather nice right there on 34th. We've got the sidewalks there and it's nice and now you want to take the application to let the guy put the pit there or whatever. I'm asking, please don't do it because our people in our neighborhood are getting out more and exercising more, and that's better than putting a pit there and people getting sicker than what they already are. Please do not do it.	1 2 3 4 5 6 7 8 9 10 11 12 13 14 15 16 17 18 19	Page that we are hypocrites. We don't respect the will of the majority, but the minority with the money. We are at war right now in Iraq. We're trying to prevail and to tell the world that democracy and peace is what we're all about. But when we still have areas like here in Mississippi where if the people's will do not go forward, then all we're saying is nothing. It's absolutely nothing. And I would pray that the time would come when this country will live up to the ideas that all the founding fathers wanted it to be, and I believe that here in this room tonight and the world today, I believe America is still in the developing process, and we tonight can still allow the will of the people and the ideas that our founding fathers founded this land on to go forward by not allowing the minority with the money to override the will of
1 2 3 4 5 6 7 8 9 10 11 12 13 14 15 16 17 18 19 20	Page 146 from doing that. I just want to be careful that this record isn't showing that Mr. Jerry Cain is recommending that all this stuff be appealed. That's the process. I'm giving a last opportunity for anybody that would like to make a comment? MEMBER OF THE AUDIENCE: I would like to say, I just recently started walking a while back here, as you can see I need to, and it's rather nice right there on 34th. We've got the sidewalks there and it's nice and now you want to take the application to let the guy put the pit there or whatever. I'm asking, please don't do it because our people in our neighborhood are getting out more and exercising more, and that's better than putting a pit there and people getting sicker than what they already are. Please do not do it. MR. JERRY CAIN:	1 2 3 4 5 6 7 8 9 10 11 12 13 14 15 16 17 18 19 20	Page that we are hypocrites. We don't respect the will of the majority, but the minority with the money. We are at war right now in Iraq. We're trying to prevail and to tell the world that democracy and peace is what we're all about. But when we still have areas like here in Mississippi where if the people's will do not go forward, then all we're saying is nothing. It's absolutely nothing. And I would pray that the time would come when this country will live up to the ideas that all the founding fathers wanted it to be, and I believe that here in this room tonight and the world today, I believe America is still in the developing process, and we tonight can still allow the will of the people and the ideas that our founding fathers founded this land on to go forward by not allowing the minority with the money to override the will of the majority on this project. And that's all I
1 2 3 4 5 6 7 8 9 10 11 12 13 14 15 16 17 18 19 20 21	Page 146 from doing that. I just want to be careful that this record isn't showing that Mr. Jerry Cain is recommending that all this stuff be appealed. That's the process. I'm giving a last opportunity for anybody that would like to make a comment? MEMBER OF THE AUDIENCE: I would like to say, I just recently started walking a while back here, as you can see I need to, and it's rather nice right there on 34th. We've got the sidewalks there and it's nice and now you want to take the application to let the guy put the pit there or whatever. I'm asking, please don't do it because our people in our neighborhood are getting out more and exercising more, and that's better than putting a pit there and people getting sicker than what they already are. Please do not do it. MR. JERRY CAIN: Yes, ma'am. Anybody else before	1 2 3 4 5 6 7 8 9 10 11 12 13 14 15 16 17 18 19 20 21	Page that we are hypocrites. We don't respect the will of the majority, but the minority with the money. We are at war right now in Iraq. We're trying to prevail and to tell the world that democracy and peace is what we're all about. But when we still have areas like here in Mississippi where if the people's will do not go forward, then all we're saying is nothing. It's absolutely nothing. And I would pray that the time would come when this country will live up to the ideas that all the founding fathers wanted it to be, and I believe that here in this room tonight and the world today, I believe America is still in the developing process, and we tonight can still allow the will of the people and the ideas that our founding fathers founded this land on to go forward by not allowing the minority with the money to override the will of the majority on this project. And that's all I have to say. Thank you, sir.
1 2 3 4 5 6 7 8 9 10 11 12 13 14 15 16 17 18 19 20 12 22	Page 146 from doing that. I just want to be careful that this record isn't showing that Mr. Jerry Cain is recommending that all this stuff be appealed. That's the process. I'm giving a last opportunity for anybody that would like to make a comment? MEMBER OF THE AUDIENCE: I would like to say, I just recently started walking a while back here, as you can see I need to, and it's rather nice right there on 34th. We've got the sidewalks there and it's nice and now you want to take the application to let the guy put the pit there or whatever. I'm asking, please don't do it because our people in our neighborhood are getting out more and exercising more, and that's better than putting a pit there and people getting sicker than what they already are. Please do not do it. MR. JERRY CAIN: Yes, ma'am. Anybody else before I close this hearing?	1 2 3 4 5 6 7 8 9 10 11 12 13 14 15 16 17 18 19 20 21 22	Page that we are hypocrites. We don't respect the will of the majority, but the minority with the money. We are at war right now in Iraq. We're trying to prevail and to tell the world that democracy and peace is what we're all about. But when we still have areas like here in Mississippi where if the people's will do not go forward, then all we're saying is nothing. It's absolutely nothing. And I would pray that the time would come when this country will live up to the ideas that all the founding fathers wanted it to be, and I believe that here in this room tonight and the world today, I believe America is still in the developing process, and we tonight can still allow the will of the people and the ideas that our founding fathers founded this land on to go forward by not allowing the minority with the money to override the will of the majority on this project. And that's all I have to say. Thank you, sir. MR. JERRY CAIN:
1 2 3 4 5 6 7 8 9 10 11 12 13 14 15 16 17 18 19 20 12 22 23	Page 146 from doing that. I just want to be careful that this record isn't showing that Mr. Jerry Cain is recommending that all this stuff be appealed. That's the process. I'm giving a last opportunity for anybody that would like to make a comment? MEMBER OF THE AUDIENCE: I would like to say, I just recently started walking a while back here, as you can see I need to, and it's rather nice right there on 34th. We've got the sidewalks there and it's nice and now you want to take the application to let the guy put the pit there or whatever. I'm asking, please don't do it because our people in our neighborhood are getting out more and exercising more, and that's better than putting a pit there and people getting sicker than what they already are. Please do not do it. MR. JERRY CAIN: Yes, ma'am. Anybody else before I close this hearing? MEMBER OF THE AUDIENCE:	1 2 3 4 5 6 7 8 9 10 11 12 13 14 15 16 17 18 19 20 21 22 23	Page that we are hypocrites. We don't respect the will of the majority, but the minority with the money. We are at war right now in Iraq. We're trying to prevail and to tell the world that democracy and peace is what we're all about. But when we still have areas like here in Mississippi where if the people's will do not go forward, then all we're saying is nothing. It's absolutely nothing. And I would pray that the time would come when this country will live up to the ideas that all the founding fathers wanted it to be, and I believe that here in this room tonight and the world today, I believe America is still in the developing process, and we tonight can still allow the will of the people and the ideas that our founding fathers founded this land on to go forward by not allowing the minority with the money to override the will of the majority on this project. And that's all I have to say. Thank you, sir. MR. JERRY CAIN: Yes, ma'am.
1 2 3 4 5 6 7 8 9 10 11 12 13 14 15 16 17 18 19 20 12 22	Page 146 from doing that. I just want to be careful that this record isn't showing that Mr. Jerry Cain is recommending that all this stuff be appealed. That's the process. I'm giving a last opportunity for anybody that would like to make a comment? MEMBER OF THE AUDIENCE: I would like to say, I just recently started walking a while back here, as you can see I need to, and it's rather nice right there on 34th. We've got the sidewalks there and it's nice and now you want to take the application to let the guy put the pit there or whatever. I'm asking, please don't do it because our people in our neighborhood are getting out more and exercising more, and that's better than putting a pit there and people getting sicker than what they already are. Please do not do it. MR. JERRY CAIN: Yes, ma'am. Anybody else before I close this hearing?	1 2 3 4 5 6 7 8 9 10 11 12 13 14 15 16 17 18 19 20 21 22	Page that we are hypocrites. We don't respect the will of the majority, but the minority with the money. We are at war right now in Iraq. We're trying to prevail and to tell the world that democracy and peace is what we're all about. But when we still have areas like here in Mississippi where if the people's will do not go forward, then all we're saying is nothing. It's absolutely nothing. And I would pray that the time would come when this country will live up to the ideas that all the founding fathers wanted it to be, and I believe that here in this room tonight and the world today, I believe America is still in the developing process, and we tonight can still allow the will of the people and the ideas that our founding fathers founded this land on to go forward by not allowing the minority with the money to override the will of the majority on this project. And that's all I have to say. Thank you, sir. MR. JERRY CAIN:

1       the environmental justice division of yours.       1         2       We do consider this an environmental reals or insistic sisse. We know that in a ork the white community in this area would like to the holdse to munities in this area.       1         4       This when dealing with issues that an environmental reals or into your office on this issue would quote your mission statement, it just needs to be - it just needs to the mathige near the - it just needs to be - it just needs to the - it just needs to be - it just needs to be - it just needs to the - it just needs to the - it just needs to - it just needs to the - it just needs to the - it ju		Page 149		Page 151	
2       We do consider this an environmental recist or injustice issue. We know that in on rich white community in this area would this be even on the table, okay. And then there is another thing which is when dealing with issues that affect quality of life, we would like for the BCB to a lways consider their mission statement, and I would hope that every letter that comes into your office on this issue would guote your mission statement back to you. It's a good statement, it just needs to be it just needs to be included in every issue. You know and I future, in this particular neighborhood and future, are killing this community. This is one of the oldest communities in this area. They deserve the chance to survive. They've out because they can't afford it. They can't asell where they're at, they're tard to death a ford agencies to prevent afford it. They deserve the chance to survive. The dist to be a considered. They deserve the right to have a community to raise their a family, and you heard comments, most of the sell where they're at, they're tard to death a field agencies to represent them and take a care of them and keep their community as a whole. Thank you. Mex JERKY CAN: Werd project, they have the airport is taking project going in where the airport is taking project, they have ne ainminent domain twetland fill. They have an imminent domain project, they have ne ais that would like to make a community as a whole. Thank you.         M. JERKY CAN: Okay, anyone ease that would like to make a community as a whole. Thank you.       Mex TERKY CAN: Okay, anyone ease that would like to make a community as a whole. Thank you.         May conserve get time to rest and enjoy living because theyre always fighting in their community to ke	1	the environmental justice division of yours.			
3       injustice issue. We know that in no rich white       3         4       community in this area would this be even on       4         5       the table, okay. And then there is another       5         6       thing which is when dealing with issues that       5         7       affect quality of life, we would like to run.       5         8       DEQ to always consider their mission statement, and would hope that every letter that comes       7         10       into your office on this issue would quote your       1         11       mission statement hack to you. It's good       1         12       statement, it just needs to be it just needs       1         13       to be included in every issue. You know and I       1         14       know on cumulative impacts, past, present, and       1         15       enteeds to be emphasized. Cumulative       1         17       ene of he oldest communities in this area.       18         18       HUEY L. BANG       CERTIFIED SHORTHAND REPORTER #1147         19       the oldest communities in this area.       18         10       the oldest communities in this area.       18         10       the state and comments, most of the       23         10       people in this area have owned their house					
5       the table, okay. And then there is another       5       REPORTERS CERTIFICATE         6       thing which is when dealing with issues that       faffet quality of lifk, we would like to the       1         7       affect quality of lifk, we would like to the       7       7         8       DEQ to always consider their mission statement, and is would quote your       7       7         10       into your office on this issue would quote your       10       and it asscribed under my personal supervision, and tarscribed under the state       9         11       to be included in every issue. You know and I       1       and it are and order the state       10         12       statement, it just needs to be e-niphasized. Cumulative impacts, past, present, and in ne way initrate and or founder the oldest communities in this area.       10       10       10       10       10       10       10       10       10       10       10       10       10       11       10       1		injustice issue. We know that in no rich white	1		
<ul> <li>thing which is when dealing with issues that a fifter quality of life, we would like for the DEQ to always consistent the term of the state of Mississippi do bereby certify that the proceedings were reported by me is shorthand and its at the anascribed under my personal supervision, and is a true and correct transcript to the anascribed under my personal supervision to fit the state of my ability and understanding;</li> <li>to be included in every issue. You know and I know on cumulative impacts, past, present, and future are, it needs to be -rit just needs to be complasized. Cumulative impacts past, present, and future they rate its community. This is one of the oldest community. This is one of the oldest community. This is an one of the oldest community to raise their community on size their to have a comment to main the 30 to 60 year range. They can't afford to 3 go anywhere les. They can't afford to</li></ul>	4	community in this area would this be even on			
7       affect quality of life, we would like for the       8         8       DEQ to always consider their mission statement, and low uld hope that every letter that comes       9         10       into your office on this issue would quote your       11         11       and I would hope that every letter that comes       9         12       statement, if just needs to be - it just needs       11         13       to be included in every issue. You know and I       1         14       know on cumulative impacts, past, present, and       10         15       future, in this particular neighborhood and       13         16       area, in needs to be emphasized. Cumulative       16         17       moe of the oldest community. This is       17         18       one of the oldest community. This is       17         19       one of the oldest community. This is       17         10       one of the oldest community or raise their       12         20       been herded into an area where they cart get       20         21       on it, it needs to be considered. They deserve       14         23       on it, it needs to be considered. They deserve       24         24       family, and you heard communities safe       25         1       people in this area	5	the table, okay. And then there is another			
a) DEC to always consider their mission statement, and I would hope that every letter that comes into your office on this issue would quote your mission statement back to you. It's a good statement, it just needs to be it just needs to be included in every issue. You know and I tak hnow on cumulative impacts, past, present, and future, in this particular neighborhood and area, it needs to be e- it just needs future, in this particular neighborhood and future, in the iso community. This is one of the oldest community. This is one of the oldest community. They we to the edgest ether chance to survive. They've to been herded into an area where they can't get out because they can't afford it. They cart sell where fury're at, they're taxed to death on it, it needs to be considered. They deserve the right to have a community to raise their 25       1         Page 150       Page 150         Page 150       Page 150         1       people in this area have owned their houses in the 30 to 60 year range. They and tafford to 3 go anywhere else. They look to our state and 5 consider commutating garage that gets more consider in the mark. They have an imminent domain project going in where the airynot is taking 3 people's property. They have just issue after issue. They have also more consideration than they do. It's a 13 acre wetand fill. They have an imminent domain project going in where the airynot is taking 3 people's property. They have just issue after issue. They new get alse they real ways fighting in their community to keep their community to sa whole. Thank you.	6	thing which is when dealing with issues that		-	
<ul> <li>and I would hope that every letter that comes</li> <li>and I would hope that every letter that comes</li> <li>and I would hope that every letter that comes</li> <li>and your office on this issue would quote your</li> <li>mission statement back to you. It's a good</li> <li>to be included in every issue. You know and I</li> <li>the included in every issue. You know and I</li> <li>the oncluded in every issue. You know and I</li> <li>the oldest communities in this area.</li> <li>the right to have a community to raise their</li> <li>family, and you heard communities and</li> <li>the 30 to 60 year range. They cant afford it.</li> <li>the 30 to 60 year range. They and their houses in</li> <li>the 30 to 60 year range. They and their houses in</li> <li>the 30 to 60 year range. They all sis use affer</li> <li>consideration that they you please</li> <li>the wethand fill. They have the airport project,</li> <li>they have a parking game that gets more</li> <li>consideration that they on the stating</li> <li>projeci going in where the airport is taking</li> <li>projeci going in where the sure or sure air minime thomain</li> <li>MR JERKY CAIN:</li> <li>MR JERKY CAIN:</li> <li>MK HEREUPON THE HEARING WAS CONCLUDED)</li> </ul>	7	affect quality of life, we would like for the			
<ul> <li>into your office on this issue would quote your mission statement back to you. It's a good</li> <li>statement, if us the dest to be - it just needs</li> <li>to be included in every issue. You know and I</li> <li>know on cumulative impacts, past, present, and</li> <li>future, in this particular neighborhood and</li> <li>farea, it needs to be - it's a good</li> <li>fouture, in this particular neighborhood and</li> <li>farea, it needs to be - curvity. This is</li> <li>one of the oldest communities in this area.</li> <li>They deserve the chance to survive. They've</li> <li>been herded into an area where they can't get</li> <li>out because they can't afford it. They can't</li> <li>sell where theyr can't do death</li> <li>on it, it needs to be considered. They deserve</li> <li>the right to have a community to raise their</li> <li>family, and you heard comments, most of the</li> <li>people in this area have owned their houses in</li> <li>the 30 to 60 year range. They can't afford to</li> <li>go anywhere else. They look to our state and</li> <li>fearla agencies to represent them and take</li> <li>care of them and keep their communities safe</li> <li>consideri cumulative impact, They have a in mininent domain</li> <li>project going in where the airport project,</li> <li>the yhave a parking garage that gets more</li> <li>consideration than they do. It's a 13 acre</li> <li>wetland fill. They have an inminine to domain</li> <li>project going in where the airport project,</li> <li>they have a parking garage that gets more</li> <li>consideration than they do. It's a 13 acre</li> <li>wetland fill. They have an inminine to domain</li> <li>project going in where the airport project,</li> <li>they have a parking garage that gets more</li> <li>consider cumulative import, Seeing no one, I close this</li> <li>hearing. Thank you.</li> </ul>			-		
11       mission statement back to you. It's a good         12       statement, if just needs to be - if just needs         13       to be included in every issue. You know and I         14       know on cumulative impacts, past, present, and         15       future, in this particular neighborhood and         16       area, it needs to be emphasized. Cumulative         17       impacts are killing this community. This is         18       one of the oldest communities in this area.         19       the edust occurrent afford it. They can't         20       been herded into an area where they can't get         21       on it, it needs to be considered. They deserve         29       the ight to have a community to raise their         21       family, and you heard comments, most of the         Fage 150         Page 150 <t< td=""><td></td><td></td><td></td><td></td></t<>					
1       matchine in the streeds to be - it just needs       12       best of my ability and understanding;         13       to be included in every issue. You know and I       13       That I am not of Counsel, nor related         14       to counsel, nor related       14       to Counsel of the parties hereto, and in no way         16       area, it needs to be emphasized. Cumulative       17         17       interested in the outcome of this event.         18       one of the oldest community. This is         19       to deserve the chance to survive. They vent         20       been herded into an area where they can't get         21       out because they can't afford it. They cant         22       sell where they reat, they're taxed to death         23       on it, it needs to be considered. They deserve         24       the right to have a community to raise their         25       Page 150         26       more of the numentality end understate and         27       federal agencies to represent them and take         3       care of them alkeep their communities safe         3       project going in where the aiprot project,         4       federal agencies to represent them and take         5       cornsider cumulative impact, pass a whole.         7					
13       to be included in every issue. You know and I       13       That I am not of Counsel, nor related         14       know on cumulative impacts, past, present, and       14       to Counsel or the parties hereto, and in no way         16       area, it needs to be emphasized. Cumulative       16       to Counsel or the parties hereto, and in no way         15       one of the oldest communities in this area.       16       17         19       They deserve the chance to survive. They've       19       CERTIFIED MERIT REPORTER #1147         20       been herede into an area where they can't afford it. They can't       20       NOTARY PUBLIC         21       out because they can't afford it. They can't       21       NOTARY PUBLIC         23       family, and you heard comments, most of the       22         Page 150         Page 150 <tr< td=""><td></td><td>mission statement back to you. It's a good</td><td></td><td>-</td></tr<>		mission statement back to you. It's a good		-	
<ul> <li>b) to both more numilative impacts, past, present, and future, in this particular neighborhood and area, it needs to be emphasized. Cumulative impacts are killing this community. This is one of the oldest communities in this area.</li> <li>They deserve the chance to survive. They've been herded into an area where they can't get out because they can't afford it. They can't sell where they're at, they're taxed to death on it, it needs to be considered. They deserve the right to have a community to raise their a family, and you heard community to raise their the 30 to 60 year range. They can't afford to go anywhere else. They load the flow to ur state and federal agencies to represent them and take care of them and keep their communities safe environmentally request that you please consider cumulative impact. They had the Butch Ward project, they have the airport project, they have a parking grange that gets more consider cumulative the airport project, wetland fill. They have als it suit and project going in where the airport project, they have a parking grange that gets more consider cumulative always fighting in their community to keep their community as a whole.</li> <li>Thank you.</li> <li>M. JERRY CAIN: Okay, anyone else that would like to make a comment? Seeing no one, 1 close this hearing. Thank you.</li> <li>(WHEREUPON THE HEARING WAS CONCLUDED)</li> <li>(WHEREUPON THE HEARING WAS CONCLUDED)</li> </ul>		statement, it just needs to be it just needs			
15       future, in this particular neighborhood and       15       intrested in the outcome of this event.         16       area, it needs to be emphasized. Cumulative       16         17       markets are killing this community. This is       17         18       one of the oldest communities in this area.       18         19       They deserve the chance to survive. They've       19         20       been herded into an area where they can't get       19         21       out because they can't afford it. They can't       21         23       ont it, it needs to be considered. They deserve       21         24       the right to have a community to raise their       23         25       family, and you heard comments, most of the       25         Page 150         Page 150 <t< td=""><td></td><td>to be included in every issue. You know and I</td><td></td><td></td></t<>		to be included in every issue. You know and I			
15       Induity, in mag particular insignormality in each sto be emphasized. Cumulative impacts are killing this community. This is       16         17       impacts are killing this community. This is       17         18       one of the oldest communities in this area.       17         19       They deserve the chance to survive. They've       19       CERTIFIED BRAITMAND REPORTER #1147         20       been herded into an area where they can't get       20       REGISTERED MERIT REPORTER         21       out because they can't fafford it. They can't       21       CERTIFIED REALTIME REPORTER         23       on it, it needs to be considered. They deserve       23       My Commission Expires September 17, 2005.         24       the right to have a community to raise their       25         Page 150         Page 150 <td< td=""><td></td><td>know on cumulative impacts, past, present, and</td><td></td><td></td></td<>		know on cumulative impacts, past, present, and			
10       Integrates are killing this community. This is one of the oldest community. This is one of the oldest community. This is They deserve the chance to survive. They've been herded into an area where they can't get out because they can't afford it. They can't sell where they're at, they're taxed to death on it, it needs to be considered. They deserve the right to have a community to raise their family, and you heard comments, most of the       17         Page 150         Page 150 </td <td></td> <td>ruture, in this particular neighborhood and</td> <td>I</td> <td></td>		ruture, in this particular neighborhood and	I		
11       Imposed intermediation in this area.       18       HUEY L. BANG         19       They deserve the chance to survive. They've       19       CERTIFIED SHORTHAND REPORTER #1147         20       been herded into an area where they can't get       10       REGISTERED MERIT REPORTER         21       out because they can't afford it. They can't       21       CERTIFIED SHORTHAND REPORTER         23       on it, it needs to be considered. They deserve       24       NOTARY PUBLIC         24       My Commission Expires September 17, 2005.         25       Family, and you heard comments, most of the       25         Page 150         2       people in this area have owned their houses in       42         3       op anywhere else. They look to our state and       4         4       federal agencies to represent them and take       25         3       care of them and keep their communities safe       26         3       pople's property. They have ha airport project,       4         4       their       13 acre       4         4       issue. They never get time to rest and enjoy       1         15       living because they're always fighting in their       26         3       maile a comment? Seeing no one, I close this       26 </td <td></td> <td></td> <td></td> <td></td>					
10       Othe of location of the information of the survive. They've been herded into an area where they can't get       19       CERTIFIED SHORTHAND REPORTER #1147         20       been herded into an area where they can't get       20       REGISTERD MERIT REPORTER         21       out because they can't afford it. They can't       21       CERTIFIED EALTIME REPORTER         23       on it, it needs to be considered. They deserve       23       My Commission Expires September 17, 2005.         24       the right to have a community to raise their       24       24         25       family, and you heard comments, most of the       25         Page 150         Centratification than they do. Other state and fice-ral agencicis to represent them and take				HUEY L. BANG	
13       They derive the construction of the they can't get out because they can't afford it. They can't get sell where they're at, they're taxed to death sell it. They can't is the they're tax they're taxed to death the right to have a community to raise their family, and you heard comments, most of the sell it. They can't is family, and you heard comments, most of the sell it. They can't is the they're taxed to death the they're taxed to death sell it. They can't afford it. They can't afford to go anywhere else. They look to our state and federal agencies to represent them and take care of them and keep their communities safe environmentally request that you please for consider cumulative impact. They had the Butch Ward project, they have the airport project, they have a parking garage that gets more consideration than they do. It's a 13 acre they are they read they to rest and enjoy to keep their community as a whole. They kow:       REGISTERED MERIT REPORTER CENTRY PUBLIC         12       main they do. It's a 13 acre they can't afford to they have a parking garage that gets more to consideration than they do. It's a 13 acre they have a parking garage that gets more to consider they have an imminent domain they reject sproperty. They have the airport is taking they are a community as a whole. Thank you.       MR. JERRY CAIN:         13       MR. JERRY CAIN:       Okay, anyone else that would like to make a comment? Seeing no one, I close this thearing. Thank you.         24       MR. JERRY CAIN:       Okay, anyone one, I close this thearing. Thank you.       Amain they construction the they have a park to the they have a they construction than they construction than they construction the they construction than they construction than they construction than they con they construction than they con they construction than the					
21       out because they can't afford it. They can't       21       CERTIFIED REALTIME REPORTER         23       on it, it needs to be considered. They deserve       23       My Commission Expires September 17, 2005.         24       the right to have a community to raise their       24         25       family, and you heard comments, most of the       24         26       people in this area have owned their houses in       24         27       people in this area have owned their houses in       24         28       care of them and keep their communities safe       25         29       consideration than they do. If's a 13 acre       26         20       wetland fill. They have and intake       27         29       they have a parking garage that gets more       20         20       consideration than they do. If's a 13 acre       21         21       wetland fill. They have the airport project,       23         30       MR. JERRY CAIN:       MR. JERRY CAIN:         31       MR. JERRY CAIN:       MR. JERRY CAIN:         32       (WHEREUPON THE HEARING WAS CONCLUDED)       24					
21       bill where they're at, they're taxed to death       22       NOTARY PUBLIC         23       on it, it needs to be considered. They deserve       23         24       the right to have a community to raise their       24         25       family, and you heard comments, most of the       25         NOTARY PUBLIC         My Commission Expires September 17, 2005.         Page 150         Page 150 <td c<="" td=""><td></td><td></td><td></td><td></td></td>	<td></td> <td></td> <td></td> <td></td>				
<ul> <li>3 on it, it needs to be considered. They deserve the right to have a community to raise their</li> <li>24 family, and you heard comments, most of the</li> <li>24 Page 150</li> <li>1 people in this area have owned their houses in</li> <li>2 the 30 to 60 year range. They can't afford to go anywhere else. They look to our state and federal agencies to represent them and take</li> <li>2 care of them and keep their communities safe</li> <li>2 environmentally request that you please</li> <li>2 consideration than they do. It's a 13 acre</li> <li>1 wetland fill. They have an imminent domain</li> <li>2 project going in where the airport is taking</li> <li>3 people's property. They have just issue after</li> <li>3 issue. They nevre get time to rest and enjoy</li> <li>1 living because theyre always fighting in their</li> <li>3 community to keep their community as a whole.</li> <li>1 Thank you.</li> <li>1 MR. JERRY CAIN:</li> <li>1 Okay, anyone else that would like</li> <li>10 ot make a comment? Seeing no one, I close this</li> <li>2 hearing. Thank you.</li> </ul>					
24       the right to have a community to raise their       24         25       family, and you heard comments, most of the       25         Page 150         Page 150         1         people in this area have owned their houses in         1         the 30 to 60 year range. They can't afford to         g anywhere else. They look to our state and         4       federal agencies to represent them and take         5       care of them and keep their communities safe         6       environmentally request that you please         7       consider cumulative impact. They had the Butch         8       Ward project, they have the airport project,         9       they have a parking garage that gets more         10       consideration than they do. It's a 13 acre         11       wetland fill. They have an imminent domain         12       project going in where the airport is taking         13       people's property. They have just issue after         14       issue. They never get time to rest and enjoy         15       living because they're always fighting in their         16       community to keep their community as a whole.         17       Thank you.				My Commission Expires September 17, 2005.	
25       family, and you heard comments, most of the       25         Page 150         1       people in this area have owned their houses in         2       the 30 to 60 year range. They can't afford to         3       go anywhere else. They took to our state and         4       federal agencies to represent them and take         5       care of them and keep their communities safe         6       environmentally request that you please         7       consider cumulative impact. They had the Butch         8       Ward project, they have the airport project,         9       they have a parking garage that gets more         10       consider ation than they do. It's a 13 acre         11       wetland fill. They have an imminent domain         12       project going in where the airport is taking         13       people's property. They have just issue after         14       issue. They never get time to rest and enjoy         15       living because they're always fighting in their         16       community to keep their community as a whole.         17       Thank you.         18       MR. JERRY CAIN:         19       Okay, anyone else that would like         10       to make a comment? Seeing no one, I close this			24		
Page 150         1       people in this area have owned their houses in         2       the 30 to 60 year range. They can't afford to         3       go anywhere else. They look to our state and         4       federal agencies to represent them and take         5       care of them and keep their communities safe         6       environmentally request that you please         7       consider cumulative impact. They had the Butch         8       Ward project, they have the airport project,         9       they have a parking garage that gets more         10       consideration than they do. It's a 13 acre         11       wetland fill. They have an imminent domain         12       project going in where the airport is taking         13       people's property. They have just issue after         14       issue. They never get time to rest and enjoy         11       living because they're always fighting in their         16       community to keep their community as a whole.         17       Thank you.         18       MR. JERRY CAIN:         19       Okay, anyone else that would like         20       to make a comment? Seeing no one, I close this         1       hearing. Thank you.         23       (WHEREUPON THE HEARING WAS			25		
1       people in this area have owned their houses in         2       the 30 to 60 year range. They can't afford to         3       go anywhere else. They look to our state and         4       federal agencies to represent them and take         5       care of them and keep their communities safe         6       environmentally request that you please         7       consider cumulative impact. They had the Butch         8       Ward project, they have the airport project,         9       they have a parking garage that gets more         10       consideration than they do. It's a 13 acre         11       wetland fill. They have an imminent domain         12       project going in where the airport is taking         13       people's property. They have just issue after         14       issue. They never get time to rest and enjoy         15       living because they're always fighting in their         16       community to keep their community as a whole.         17       Thank you.         18       MR. JERRY CAIN:         19       Okay, anyone else that would like         20       to make a comment? Seeing no one, 1 close this         1       hearing. Thank you.         23       (WHEREUPON THE HEARING WAS CONCLUDED) <td></td> <td>······································</td> <td></td> <td></td>		······································			
	2 3 4 5 6 7 8 9 10 11 12 13 14 15 16 17 18 19 20 21 22 23	people in this area have owned their houses in the 30 to 60 year range. They can't afford to go anywhere else. They look to our state and federal agencies to represent them and take care of them and keep their communities safe environmentally request that you please consider cumulative impact. They had the Butch Ward project, they have the airport project, they have a parking garage that gets more consideration than they do. It's a 13 acre wetland fill. They have an imminent domain project going in where the airport is taking people's property. They have just issue after issue. They never get time to rest and enjoy living because they're always fighting in their community to keep their community as a whole. Thank you. MR. JERRY CAIN: Okay, anyone else that would like to make a comment? Seeing no one, I close this hearing. Thank you.			

Т



		•		-
A	adequate 15:7,15	allowance 67:18,19	application 4:14 5:20	78:11 86:24 98:23
ability 35:18 36:7	35:2 140:24	allowed 7:9 9:2 17:2	7:5 8:17,18,20 9:12	98:24 148:6
-	adhere 133:18	34:14 42:10 43:3	41:11,13 48:16	arena 108:7
151:12 able 19:19 20:15	adjacent 86:24	43:15 50:21 51:4	49:1 51:23 52:15	argue 47:5 48:6
	admission 14:13 38:7	55:14 65:15 83:18	52:22 72:24 91:7	argument 50:19
21:11 23:13,16	advance 141.9	109:5	146:13	Arlene 38:17,18
25:20 26:1,6 36:13	142:23	allowing 148:18	applied 41:18,21,25	Arthur 46:18,19
37:4 60:19 64:6,8	adverse 98:20,22	allows 35:3 141:21	apply 39:21	article 11:18,20
64:10 75:22 105:6	144:13	altered 9:9	appoint 128:17	16:24
105:6 135:18,19 abreast 130:23	adversely 91:2 98:17	alternatives 56:15	appointed 49:10	articles 127:13
	98:21	Amen 105:8,13,23	appreciate 23:19	artistic 105:3
absolutely 99:6	advertised 41:12	amended 9:11 48:15	24:1 27:10 33:20	Asian 73:25
123:23 126:16 148:9	47:14	amenities 12:3 17:4	51:16 88:4 146:25	asked 15:16 16:18,18
	aerate 13:23	20:5	appropriately 6:11	18:6 41:13 74:7
accept 26:1 acceptance 23:19	afar 93:18	America 147:16,22	appropriateness 85:1	91:20 92:3 93:25
access 23:13	affect 4:21 18:25	148:14	approval 22:1,4	97:11
accessing 87:2	40:11 54:14 106:22	American 52:12 55:6	79:17 80:7,13	asking 30:21 31:15
achieve 92:18 105:8	149:7	amount 27:2 64:3	91:14,24	78:9 96:20,21
achieved 105:13	affirm 143:5	95:4 99:23 100:4	approve 105:22	105:14,15,16,17
acre 13:20 34:22	afford 21:15 52:18	125:15	approved 7:22 21:18	130:8 131:8 146:14
150:10	73:5 135:21 149:21	amounts 37:19	110:15 135:25	147:1,2
acres 4:21 5:5,8,19	150:2	analysis 8:3 124:18	approximately 5:5,7	aspect 51:12
8:8 9:10 12:25	afforded 85:17	analytically 125:1	5:12,19 6:8 7:12	aspects 51:12
28:14 29:2 33:23	afraid 144:1	analyzed 7:25	53:14,17	asphalt 13:21 17:10
33:24 34:10,10,13	African 52:12 55:6	Anderson 71:12,13	aquatic 35:15,18 55:2	assist 25:14
34:22 35:6,11 57:1	Afro-American	74:24,25 75:11,24	archives 52:10,14	associated 2:21 5:2
64:11 66:25 112:13	112:10	anecdotally 47:13	area 5:7 7:15 8:7	6:23 7:4 47:9
122:20	age 107:23	50:11	12:14 13:1 14:16	assume 53:1 121:6
act 71:1 77:22 113:21	agencies 24:6,7 49:10	Anointed 71:17	14:24,25 16:16	assurance 122:10
action 145:10	85:25 100:8 150:4	answer 31:2 33:22	17:1,17,25 18:1,3,8	assure 103:11 109:25
actions 9:15	agency 94:22 95:8	47:20,20 85:14	18:23 23:8 25:6,7	133:12 135:14
activities 5:24 6:23	agenda 50:11	92:2 94:19 124:6	25:10 27:17,24,24	assured 109:3
activity 18:1 38:8,11	aggrieve 142:8	124:11 137:14	28:7,13,17,20,21,25	asthma 14:24 102:9
39:23 85:2 91:8	aggrieved 142:9	answering 90:14	29:6,8,16,18 30:6	102:12,13 103:1,16
96:15	143:15 145:8,18,21	answers 90:12 96:3	31:1,18 34:7 37:22	attend 16:23 28:23
actual 5:6	ago 66:19 80:17	anticipated 6:7	40:12 43:3 44:13	attendance 12:18
ad 48:9	114:23 136:25	anybody 30:14 72:19	44:21 46:9,12,13,21 47:2 49:4 60:16	16:20 19:21 attended 41:9
add 18:3,15 107:22	138:11	77:12 78:19 113:11 115:4 136:20 140:3	65:3,4,4,16 66:19	attractive 37:22
110:14 129:20	agree 115:9 agreed 17:9	146:5,21	68:7 75:1 76:3,3	102:17
140:3	agreement 117:24	anymore 26:2,21	81:1,3 83:5 85:2	audience 2:4 9:21
addendum 13:16	Agriculture 24:25	44:25 139:21	86:15 87:14 90:19	10:1 47:24 48:2
14:3	ahead 2:12 85:22	anyway 38:23 61:6	91:13,14,23 93:4,7	53:19,21 60:2
adding 113:1 128:8	106:3 120:12	77:17 122:6	93:19 95:25 98:17	74:17 94:14 115:19
addition 4:24 59:22 108:24	145:22	ap 41:15	98:21 99:2,10	115:23 123:10
additional 10:20	air 3:19 13:24 55:17	apartments 15:19	100:19 101:2	130:10 132:15,24
23:23 36:5 134:16	83:1 97:4,6,9,12,15	apologize 31:23	102:25 106:8	137:20 146:7,23
140:11	99:13 102:9 104:3	apparently 31:23	108:15,21 109:12	August 12:12 13:10
address 11:11 34:6	airport 150:8,12	appeal 58:12,15	113:2,3 114:17,23	13:11,13,16 14:2
41:7,19 43:3 70:7	akin 142:12	79:18,19 143:9,15	116:1,17 118:13,19	authority 6:6 96:4,5
81:14 85:11 96:16	Albert 46:7,8 105:10	144:11,14	119:8,20 122:16	96:13,16,21 99:20
102:5 118:23 121:8	105:11	appealable 143:8	123:6,25 127:5,15	100:7 121:4 125:19
126:10 135:5	<b>algae</b> 65:1	appealed 85:7 144:6	127:16,19 128:9	available 111:22
addressed 42:8 51:20	allergies 14:24	146:4	135:12 149:4,16,18	Avenue 1:12 4:18 5:6
52:3 68:3 83:15	alliance 82:14,15	appeals 136:12 144:7	149:20 150:1	15:22 25:10,11
84:17	104:23	144:9	areas 6:12,25 11:20	28:13 69:21 120:22
addresses 49:25	allow 21:4 34:17,18	applicant 5:18,21 6:9	14:10 15:4,18	120:24
59:23	43:6 118:18 148:16	8:24 51:21 142:13	28:22 34:6 37:17	average 69:22 avoiding 126:25
1	allowable 64:5	applicant's 5:3	43:20 65:8,23	avoluing 120.25

	awful 124:18 125:2
	B
	babies 73:6
	baby 108:2
	back 25:24 32:16
	40:9,12 58:3 61:13
	71:6 74:3 75:7 78:1
	78:16,17,18,24
	80:22 81:2,2 82:5
	88:7 105:18 113:6
	121:21 127:6,19
	133:1 146:9 149:11
	backing 33:3,4
	backs 125:25
	backyard 61:6
	bad 88:16,23 89:21
	90:18
	bales 7:21
	ball 12:4
	Bang 1:23 151:6,18 bank 66:7,9
	banks 6:11
	Baptist 18:22 66:20
	82:13 121:11,24
	138:2
-	barbecue 17:14,20
	barbed 17:23
	Barnes 70:10,11
	base 112:21,22
	124:16
	based 20:13,14 22:4
	26:2 100:24 101:1
	101:5 143:3,10
	basically 36:9 38:7
	93:4
	basis 3:2 129:12
	Bass 1:17 3:7 101:16
	107:21 124:10,23
	126:10,15 127:17
	bastards 80:19 105:1
	bathrooms 17:13

bayou 5:17 7:14 15:3

15:5 25:3,5,7,7,13

25:16 27:1,2 30:4

30:13 35:21 36:1,2

36:12,18 44:16,17

45:21,24 53:1

88:24

bear 111:5

beauty 18:3

beg 104:9

74:6

becoming 9:6

beginning 8:25 56:12

beaches 45:7

54:18,24 72:23

aware 20:7 47:12,23

95:16 129:24

	begins 4:5	8:22 9:5,20 10:24
	behalf 130:18	11:2,4,6 24:2,14,21
	beholding 118:2	28:2,2,3,4 35:8
	beings 74:1	41:14 48:20,21
-	believe 36:14 59:18	49:8,11 50:1,24
-	59:21 70:13 78:7	51:13 52:1 57:18
	101:11 102:1	57:20,22 58:3,10,21
	103:23 112:12	58:22,23 59:10,15
	113:10,16 114:1	59:18,20 63:19,21
	123:2 126:23	70:24 71:4,25
	129:24 148:13,14	77:15 80:3 83:13
		98:15 104:10,19
	believes 12:7 beloved 33:16	112:3 115:14
1	benches 17:11,17	121:21,22 130:4
		131:11,15,18 132:9
	benefit 12:8 19:1,10	132:11,14,18 133:7
	23:7 37:12,13 38:1 38:2,12 42:1 46:15	133:10,13 134:21
	104:14 129:9	135:22 137:1,5,10
		137:14,17 139:3
	benefits 128:8	140:25 141:2,3,14
	berms 7:21	140:23 141:2,3,14
	Bernard 36:2,18	141:13,20,24 142:3
	44:17	142:4,0,24 143:3,12
	best 7:22 87:8 111:9	145:19,20,20
	133:22 151:12	bodies 44:14 136:7
	better 41:2 69:13	body 32:4 39:4 54:19
	76:7,18 107:24 128:2 137:6 146:17	64:22 65:20 66:1
	Betty 70:9	122:15
	Bible 63:4	Bograd 1:18 3:8
	big 17:3 43:17 61:20	bond 6:15,16 13:7
	62:1 66:4,7 73:22	128:25 129:2
	113:25	Booker 57:12,13,14
	bigger 96:17	57:21 58:1,8
	Bill 123:3,4,15 124:1	147:13,15
	124:8,20 125:12,20	born 102:19 115:24
	Billy 1:16 3:7 4:10	bottom 67:12,14
	70:9,11	bought 25:8,14
	biological 8:1	114:17,22
	birds 55:1	Boulevard 60:24
	birth 108:2	brackish 53:3
	bit 29:23 45:25 56:17	Bradley 62:4
	56:17 61:23 94:3	BREAK 101:23
	131:12 139:24	breathing 103:1
	black 72:2,20 73:24	114:24
	76:2 82:22 84:4	breed 64:23
	88:17,18 89:2	breeding 65:11
	106:15 107:10	Brickyard 5:17 7:14
	112:4,5 117:9	15:2,5 25:3,5,13,16
	118:4 124:3	27:1 30:4,13 35:21
	Blakely 46:6,7,8	36:1,18 44:16
	blame 93:2	45:21,24 53:1
	blank 122:3	54:18
	blessing 117:21	brief 10:10 34:6 37:9
	blight 54:11	130:11 141:22
	blocks 78:14	briefly 4:7
	blood 116:24 122:6	bright 105:11
	blow 13:24	bring 72:2 79:7
	board 3:14,14,22,22	106:23 107:5,7,15
	3:23,25 4:3,23 8:22	111:4,5 133:9
		· -

139:16 143:19
bringing 32:25
broke 75:5 135:15,16
Brother 83:8 123:17
brothers 82:18,19
brought 129:21
budget 20:7 135:25
buffer 15:13
build 11:19 12:2
38:22,23 66:3,3,8
67:2,10 89:3
122:21
building 62:15 64:1
112:14
built 29:5 62:12
67:10
bunch 82:25
burdened 98:23
Bureau 24:15
han 76.01
<b>bus</b> 76:21
business 23:12 56:19
140:13
Butch 150:7
<b>buy</b> 18:24
•
buying 128:9
buyout 15:4 19:1,10
25:14 26:3,21
22,17 20.2,21
~
C
Cain 1:16 2:1,15 4:11
Cam 1,10 2.1,15 4.11
9:24 10:4 11:12
9:24 10:4 11:12
9:24 10:4 11:12 19:14 21:24 22:11
9:24 10:4 11:12 19:14 21:24 22:11 22:17 23:21 24:3
9:24 10:4 11:12 19:14 21:24 22:11 22:17 23:21 24:3
9:24 10:4 11:12 19:14 21:24 22:11 22:17 23:21 24:3 24:12 26:8,15,22
9:24 10:4 11:12 19:14 21:24 22:11 22:17 23:21 24:3 24:12 26:8,15,22 27:9,19 31:20
9:24 10:4 11:12 19:14 21:24 22:11 22:17 23:21 24:3 24:12 26:8,15,22 27:9,19 31:20 32:12,17 33:9,21
9:24 10:4 11:12 19:14 21:24 22:11 22:17 23:21 24:3 24:12 26:8,15,22 27:9,19 31:20 32:12,17 33:9,21
9:24 10:4 11:12 19:14 21:24 22:11 22:17 23:21 24:3 24:12 26:8,15,22 27:9,19 31:20 32:12,17 33:9,21 38:16 39:15 40:14
9:24 10:4 11:12 19:14 21:24 22:11 22:17 23:21 24:3 24:12 26:8,15,22 27:9,19 31:20 32:12,17 33:9,21 38:16 39:15 40:14 40:22 41:3 45:12
9:24 10:4 11:12 19:14 21:24 22:11 22:17 23:21 24:3 24:12 26:8,15,22 27:9,19 31:20 32:12,17 33:9,21 38:16 39:15 40:14
9:24 10:4 11:12 19:14 21:24 22:11 22:17 23:21 24:3 24:12 26:8,15,22 27:9,19 31:20 32:12,17 33:9,21 38:16 39:15 40:14 40:22 41:3 45:12 46:5,16,22,25 47:17
9:24 10:4 11:12 19:14 21:24 22:11 22:17 23:21 24:3 24:12 26:8,15,22 27:9,19 31:20 32:12,17 33:9,21 38:16 39:15 40:14 40:22 41:3 45:12 46:5,16,22,25 47:17 48:10,17 49:7,14,18
9:24 10:4 11:12 19:14 21:24 22:11 22:17 23:21 24:3 24:12 26:8,15,22 27:9,19 31:20 32:12,17 33:9,21 38:16 39:15 40:14 40:22 41:3 45:12 46:5,16,22,25 47:17 48:10,17 49:7,14,18 50:4 52:8 53:10,16
9:24 10:4 11:12 19:14 21:24 22:11 22:17 23:21 24:3 24:12 26:8,15,22 27:9,19 31:20 32:12,17 33:9,21 38:16 39:15 40:14 40:22 41:3 45:12 46:5,16,22,25 47:17 48:10,17 49:7,14,18 50:4 52:8 53:10,16
9:24 10:4 11:12 19:14 21:24 22:11 22:17 23:21 24:3 24:12 26:8,15,22 27:9,19 31:20 32:12,17 33:9,21 38:16 39:15 40:14 40:22 41:3 45:12 46:5,16,22,25 47:17 48:10,17 49:7,14,18 50:4 52:8 53:10,16 53:24 56:22 57:11
9:24 10:4 11:12 19:14 21:24 22:11 22:17 23:21 24:3 24:12 26:8,15,22 27:9,19 31:20 32:12,17 33:9,21 38:16 39:15 40:14 40:22 41:3 45:12 46:5,16,22,25 47:17 48:10,17 49:7,14,18 50:4 52:8 53:10,16 53:24 56:22 57:11 57:19,24 58:6,25
9:24 10:4 11:12 19:14 21:24 22:11 22:17 23:21 24:3 24:12 26:8,15,22 27:9,19 31:20 32:12,17 33:9,21 38:16 39:15 40:14 40:22 41:3 45:12 46:5,16,22,25 47:17 48:10,17 49:7,14,18 50:4 52:8 53:10,16 53:24 56:22 57:11 57:19,24 58:6,25 60:4,12,22 62:2
9:24 10:4 11:12 19:14 21:24 22:11 22:17 23:21 24:3 24:12 26:8,15,22 27:9,19 31:20 32:12,17 33:9,21 38:16 39:15 40:14 40:22 41:3 45:12 46:5,16,22,25 47:17 48:10,17 49:7,14,18 50:4 52:8 53:10,16 53:24 56:22 57:11 57:19,24 58:6,25 60:4,12,22 62:2
9:24 10:4 11:12 19:14 21:24 22:11 22:17 23:21 24:3 24:12 26:8,15,22 27:9,19 31:20 32:12,17 33:9,21 38:16 39:15 40:14 40:22 41:3 45:12 46:5,16,22,25 47:17 48:10,17 49:7,14,18 50:4 52:8 53:10,16 53:24 56:22 57:11 57:19,24 58:6,25 60:4,12,22 62:2 63:10 68:14,18
9:24 10:4 11:12 19:14 21:24 22:11 22:17 23:21 24:3 24:12 26:8,15,22 27:9,19 31:20 32:12,17 33:9,21 38:16 39:15 40:14 40:22 41:3 45:12 46:5,16,22,25 47:17 48:10,17 49:7,14,18 50:4 52:8 53:10,16 53:24 56:22 57:11 57:19,24 58:6,25 60:4,12,22 62:2 63:10 68:14,18 69:24 70:8 71:11
9:24 10:4 11:12 19:14 21:24 22:11 22:17 23:21 24:3 24:12 26:8,15,22 27:9,19 31:20 32:12,17 33:9,21 38:16 39:15 40:14 40:22 41:3 45:12 46:5,16,22,25 47:17 48:10,17 49:7,14,18 50:4 52:8 53:10,16 53:24 56:22 57:11 57:19,24 58:6,25 60:4,12,22 62:2 63:10 68:14,18 69:24 70:8 71:11
9:24 10:4 11:12 19:14 21:24 22:11 22:17 23:21 24:3 24:12 26:8,15,22 27:9,19 31:20 32:12,17 33:9,21 38:16 39:15 40:14 40:22 41:3 45:12 46:5,16,22,25 47:17 48:10,17 49:7,14,18 50:4 52:8 53:10,16 53:24 56:22 57:11 57:19,24 58:6,25 60:4,12,22 62:2 63:10 68:14,18 69:24 70:8 71:11 72:4,9 74:4,13,19
9:24 10:4 11:12 19:14 21:24 22:11 22:17 23:21 24:3 24:12 26:8,15,22 27:9,19 31:20 32:12,17 33:9,21 38:16 39:15 40:14 40:22 41:3 45:12 46:5,16,22,25 47:17 48:10,17 49:7,14,18 50:4 52:8 53:10,16 53:24 56:22 57:11 57:19,24 58:6,25 60:4,12,22 62:2 63:10 68:14,18 69:24 70:8 71:11 72:4,9 74:4,13,19 75:8,14 77:25 81:7
9:24 10:4 11:12 19:14 21:24 22:11 22:17 23:21 24:3 24:12 26:8,15,22 27:9,19 31:20 32:12,17 33:9,21 38:16 39:15 40:14 40:22 41:3 45:12 46:5,16,22,25 47:17 48:10,17 49:7,14,18 50:4 52:8 53:10,16 53:24 56:22 57:11 57:19,24 58:6,25 60:4,12,22 62:2 63:10 68:14,18 69:24 70:8 71:11 72:4,9 74:4,13,19
9:24 10:4 11:12 19:14 21:24 22:11 22:17 23:21 24:3 24:12 26:8,15,22 27:9,19 31:20 32:12,17 33:9,21 38:16 39:15 40:14 40:22 41:3 45:12 46:5,16,22,25 47:17 48:10,17 49:7,14,18 50:4 52:8 53:10,16 53:24 56:22 57:11 57:19,24 58:6,25 60:4,12,22 62:2 63:10 68:14,18 69:24 70:8 71:11 72:4,9 74:4,13,19 75:8,14 77:25 81:7 81:16,21 82:7 83:3
9:24 10:4 11:12 19:14 21:24 22:11 22:17 23:21 24:3 24:12 26:8,15,22 27:9,19 31:20 32:12,17 33:9,21 38:16 39:15 40:14 40:22 41:3 45:12 46:5,16,22,25 47:17 48:10,17 49:7,14,18 50:4 52:8 53:10,16 53:24 56:22 57:11 57:19,24 58:6,25 60:4,12,22 62:2 63:10 68:14,18 69:24 70:8 71:11 72:4,9 74:4,13,19 75:8,14 77:25 81:7 81:16,21 82:7 83:3 84:9,19 88:3 90:2,8
9:24 10:4 11:12 19:14 21:24 22:11 22:17 23:21 24:3 24:12 26:8,15,22 27:9,19 31:20 32:12,17 33:9,21 38:16 39:15 40:14 40:22 41:3 45:12 46:5,16,22,25 47:17 48:10,17 49:7,14,18 50:4 52:8 53:10,16 53:24 56:22 57:11 57:19,24 58:6,25 60:4,12,22 62:2 63:10 68:14,18 69:24 70:8 71:11 72:4,9 74:4,13,19 75:8,14 77:25 81:7 81:16,21 82:7 83:3 84:9,19 88:3 90:2,8 90:21 91:4,16 92:1
9:24 10:4 11:12 19:14 21:24 22:11 22:17 23:21 24:3 24:12 26:8,15,22 27:9,19 31:20 32:12,17 33:9,21 38:16 39:15 40:14 40:22 41:3 45:12 46:5,16,22,25 47:17 48:10,17 49:7,14,18 50:4 52:8 53:10,16 53:24 56:22 57:11 57:19,24 58:6,25 60:4,12,22 62:2 63:10 68:14,18 69:24 70:8 71:11 72:4,9 74:4,13,19 75:8,14 77:25 81:7 81:16,21 82:7 83:3 84:9,19 88:3 90:2,8 90:21 91:4,16 92:1
9:24 10:4 11:12 19:14 21:24 22:11 22:17 23:21 24:3 24:12 26:8,15,22 27:9,19 31:20 32:12,17 33:9,21 38:16 39:15 40:14 40:22 41:3 45:12 46:5,16,22,25 47:17 48:10,17 49:7,14,18 50:4 52:8 53:10,16 53:24 56:22 57:11 57:19,24 58:6,25 60:4,12,22 62:2 63:10 68:14,18 69:24 70:8 71:11 72:4,9 74:4,13,19 75:8,14 77:25 81:7 81:16,21 82:7 83:3 84:9,19 88:3 90:2,8 90:21 91:4,16 92:1 92:8,20 93:9 94:7
9:24 10:4 11:12 19:14 21:24 22:11 22:17 23:21 24:3 24:12 26:8,15,22 27:9,19 31:20 32:12,17 33:9,21 38:16 39:15 40:14 40:22 41:3 45:12 46:5,16,22,25 47:17 48:10,17 49:7,14,18 50:4 52:8 53:10,16 53:24 56:22 57:11 57:19,24 58:6,25 60:4,12,22 62:2 63:10 68:14,18 69:24 70:8 71:11 72:4,9 74:4,13,19 75:8,14 77:25 81:7 81:16,21 82:7 83:3 84:9,19 88:3 90:2,8 90:21 91:4,16 92:1 92:8,20 93:9 94:7 94:12,17 95:7 96:1
9:24 10:4 11:12 19:14 21:24 22:11 22:17 23:21 24:3 24:12 26:8,15,22 27:9,19 31:20 32:12,17 33:9,21 38:16 39:15 40:14 40:22 41:3 45:12 46:5,16,22,25 47:17 48:10,17 49:7,14,18 50:4 52:8 53:10,16 53:24 56:22 57:11 57:19,24 58:6,25 60:4,12,22 62:2 63:10 68:14,18 69:24 70:8 71:11 72:4,9 74:4,13,19 75:8,14 77:25 81:7 81:16,21 82:7 83:3 84:9,19 88:3 90:2,8 90:21 91:4,16 92:1 92:8,20 93:9 94:7 94:12,17 95:7 96:1
9:24 10:4 11:12 19:14 21:24 22:11 22:17 23:21 24:3 24:12 26:8,15,22 27:9,19 31:20 32:12,17 33:9,21 38:16 39:15 40:14 40:22 41:3 45:12 46:5,16,22,25 47:17 48:10,17 49:7,14,18 50:4 52:8 53:10,16 53:24 56:22 57:11 57:19,24 58:6,25 60:4,12,22 62:2 63:10 68:14,18 69:24 70:8 71:11 72:4,9 74:4,13,19 75:8,14 77:25 81:7 81:16,21 82:7 83:3 84:9,19 88:3 90:2,8 90:21 91:4,16 92:1 92:8,20 93:9 94:7 94:12,17 95:7 96:1 96:25 97:5,10,18
9:24 10:4 11:12 19:14 21:24 22:11 22:17 23:21 24:3 24:12 26:8,15,22 27:9,19 31:20 32:12,17 33:9,21 38:16 39:15 40:14 40:22 41:3 45:12 46:5,16,22,25 47:17 48:10,17 49:7,14,18 50:4 52:8 53:10,16 53:24 56:22 57:11 57:19,24 58:6,25 60:4,12,22 62:2 63:10 68:14,18 69:24 70:8 71:11 72:4,9 74:4,13,19 75:8,14 77:25 81:7 81:16,21 82:7 83:3 84:9,19 88:3 90:2,8 90:21 91:4,16 92:1 92:8,20 93:9 94:7 94:12,17 95:7 96:1 96:25 97:5,10,18 98:3,8,19 99:5,11
9:24 10:4 11:12 19:14 21:24 22:11 22:17 23:21 24:3 24:12 26:8,15,22 27:9,19 31:20 32:12,17 33:9,21 38:16 39:15 40:14 40:22 41:3 45:12 46:5,16,22,25 47:17 48:10,17 49:7,14,18 50:4 52:8 53:10,16 53:24 56:22 57:11 57:19,24 58:6,25 60:4,12,22 62:2 63:10 68:14,18 69:24 70:8 71:11 72:4,9 74:4,13,19 75:8,14 77:25 81:7 81:16,21 82:7 83:3 84:9,19 88:3 90:2,8 90:21 91:4,16 92:1 92:8,20 93:9 94:7 94:12,17 95:7 96:1 96:25 97:5,10,18 98:3,8,19 99:5,11 99:18,24 100:5
9:24 10:4 11:12 19:14 21:24 22:11 22:17 23:21 24:3 24:12 26:8,15,22 27:9,19 31:20 32:12,17 33:9,21 38:16 39:15 40:14 40:22 41:3 45:12 46:5,16,22,25 47:17 48:10,17 49:7,14,18 50:4 52:8 53:10,16 53:24 56:22 57:11 57:19,24 58:6,25 60:4,12,22 62:2 63:10 68:14,18 69:24 70:8 71:11 72:4,9 74:4,13,19 75:8,14 77:25 81:7 81:16,21 82:7 83:3 84:9,19 88:3 90:2,8 90:21 91:4,16 92:1 92:8,20 93:9 94:7 94:12,17 95:7 96:1 96:25 97:5,10,18 98:3,8,19 99:5,11 99:18,24 100:5
9:24 10:4 11:12 19:14 21:24 22:11 22:17 23:21 24:3 24:12 26:8,15,22 27:9,19 31:20 32:12,17 33:9,21 38:16 39:15 40:14 40:22 41:3 45:12 46:5,16,22,25 47:17 48:10,17 49:7,14,18 50:4 52:8 53:10,16 53:24 56:22 57:11 57:19,24 58:6,25 60:4,12,22 62:2 63:10 68:14,18 69:24 70:8 71:11 72:4,9 74:4,13,19 75:8,14 77:25 81:7 81:16,21 82:7 83:3 84:9,19 88:3 90:2,8 90:21 91:4,16 92:1 92:8,20 93:9 94:7 94:12,17 95:7 96:1 96:25 97:5,10,18 98:3,8,19 99:5,11 99:18,24 100:5 101:7,24 103:22
9:24 10:4 11:12 19:14 21:24 22:11 22:17 23:21 24:3 24:12 26:8,15,22 27:9,19 31:20 32:12,17 33:9,21 38:16 39:15 40:14 40:22 41:3 45:12 46:5,16,22,25 47:17 48:10,17 49:7,14,18 50:4 52:8 53:10,16 53:24 56:22 57:11 57:19,24 58:6,25 60:4,12,22 62:2 63:10 68:14,18 69:24 70:8 71:11 72:4,9 74:4,13,19 75:8,14 77:25 81:7 81:16,21 82:7 83:3 84:9,19 88:3 90:2,8 90:21 91:4,16 92:1 92:8,20 93:9 94:7 94:12,17 95:7 96:1 96:25 97:5,10,18 98:3,8,19 99:5,11 99:18,24 100:5 101:7,24 103:22 105:24 106:11,17
9:24 10:4 11:12 19:14 21:24 22:11 22:17 23:21 24:3 24:12 26:8,15,22 27:9,19 31:20 32:12,17 33:9,21 38:16 39:15 40:14 40:22 41:3 45:12 46:5,16,22,25 47:17 48:10,17 49:7,14,18 50:4 52:8 53:10,16 53:24 56:22 57:11 57:19,24 58:6,25 60:4,12,22 62:2 63:10 68:14,18 69:24 70:8 71:11 72:4,9 74:4,13,19 75:8,14 77:25 81:7 81:16,21 82:7 83:3 84:9,19 88:3 90:2,8 90:21 91:4,16 92:1 92:8,20 93:9 94:7 94:12,17 95:7 96:1 96:25 97:5,10,18 98:3,8,19 99:5,11 99:18,24 100:5 101:7,24 103:22
9:24 10:4 11:12 19:14 21:24 22:11 22:17 23:21 24:3 24:12 26:8,15,22 27:9,19 31:20 32:12,17 33:9,21 38:16 39:15 40:14 40:22 41:3 45:12 46:5,16,22,25 47:17 48:10,17 49:7,14,18 50:4 52:8 53:10,16 53:24 56:22 57:11 57:19,24 58:6,25 60:4,12,22 62:2 63:10 68:14,18 69:24 70:8 71:11 72:4,9 74:4,13,19 75:8,14 77:25 81:7 81:16,21 82:7 83:3 84:9,19 88:3 90:2,8 90:21 91:4,16 92:1 92:8,20 93:9 94:7 94:12,17 95:7 96:1 96:25 97:5,10,18 98:3,8,19 99:5,11 99:18,24 100:5 101:7,24 103:22 105:24 106:11,17

111:13 114:13,19 115:3,16,21 117:13 117:15 118:21 119:15 120:5 121:1 122:25 123:7,13,22 124:5 125:16 126:4 129:15 130:13,25 131:7,17,25 132:6 132:12,19 133:4,21 134:7,13,22 135:7 136:5,15,19 137:9 137:23 139:25 144:3,19,25 145:5 145:17,24 146:3,20 147:11 148:22 150:18 calendar 23:24 140:9 call 19:22 32:22,23 39:16 50:13,19 76:7,12,13 113:5 117:10 118:17 121:17,19 called 13:15 25:7 34:14 78:2 80:17 81:23 101:9 110:18 110:19 116:2 calling 114:9 calls 127:12 Calvin 45:13,14 cameras 76:23 **Canal 29:8** capacities 112:11 caravan 131:16 care 4:1 41:23 59:25 79:15 80:1 141:12 144:14 150:5 careful 146:1 Carela 62:5,7,8 **Carla** 62:4,5 carpet 43:23 carry 30:6 35:20 61:15 cars 64:13 129:11 case 54:6 70:3 77:16 cash 128:25 129:1 catch 83:10 category 26:24 caught 69:13 cause 14:21 55:2 71:10 120:14,20 causes 37:6 **CB** 124:16 **CDC** 112:19 certain 95:21 certainly 47:19 57:3 91:17 92:3 93:1 111:17 132:20 **CERTIFICATE** 151:5





Page	3
------	---

Certified 151:6,19,21	20:20,25 21:2,9,11	86:6,8 88:17,18,21	58:11,12,18 63:16	CONCLUDED
certify 151:8	21:19,22 23:4,12	98:13 104:9 105:5	64:11 68:13 70:25	150:23
chair 54:3	38:14 51:2 56:13	106:21 107:12	71:25 72:2,21	conclusion 13:9
challenge 29:16 30:1	71:16,21 74:2 75:4	116:10 117:3 138:9	73:24 76:2 77:21	concrete 13:20 17:16
30:14,25 31:2	78:21 79:25 80:8	147:6,9 148:11	78:23 80:18,25	18:2 65:24,24
chance 51:24,25 80:4	80:13,17 84:22	comes 6:24 34:20	81:10 82:21,21	condition 94:19
118:8 137:22	85:7 86:6,18,22	45:9 67:1,13 72:20	91:2 103:5,9	conditioned 8:24
149:19	87:4 100:8 111:3,5	73:1 75:15 80:12	106:23 108:5	conditions 3:16 94:21
Chancery 143:8,12	121:6,7 122:18,22	149:9	112:25 113:8,10	conducive 101:6
144:23 145:4	129:5 130:21 131:3	comfortable 23:22	114:1 120:13	conducted 5:23 9:5
change 34:9 42:12,12	135:15,16,21,23	coming 18:20 42:18	122:12 124:17	Conference 66:20
143:6	136:13 137:2	63:2 76:2 77:7 80:3	126:13 128:18	confidence 21:22
changed 19:24 42:4	Civic 91:22 92:15	131:16 146:25	132:22 133:16	configured 8:8
changes 42:6 53:3	civil 67:6	comment 9:22 10:9	138:4,10,23 139:9	confirms 48:21
65:2,5	clarification 42:21	10:16,18 11:4 22:9	140:21 141:7 149:4	connection 47:7
Chapel 112:6	clarify 39:17 56:24	25:2 44:4 51:17	149:17,24 150:16	connector 18:20,21
charge 86:4 95:12	57:7	87:18 134:17 135:4	150:16	<b>conscience</b> 139:14,15
charged 95:9	class 89:1	135:13 136:25	company 7:19 71:19	consent 44:23 127:6
Chief 24:14	classification 42:11	146:6 150:20	72:22	conserving 69:5
child 18:14 55:22	44:10	commented 10:19	compassion 111:20	consider 40:21 55:14
69:11,16 77:8,18	<b>clean</b> 34:20 35:2,19	comments 2:24 4:9	142:1	59:16 80:24 91:18
116:1	73:3 128:14	4:12 9:14,16 10:3,9	compassionS 132:22	95:11,16 96:15
children 14:8 15:8,20	cleaned 17:22 44:24	10:10,13,15,17,21	complaining 79:10	99:3 100:8 130:6
17:19 18:12 28:17	cleanup 25:13	10:22 11:8 19:19	complaint 110:1	140:25 149:2,8
28:19,23 29:11	clear 10:21 17:24	22:7,14,24,25 23:14	complaints 79:11	150:7
31:16 33:19 39:2,6	96:4 133:19	23:17 27:7 45:16	complete 6:18 8:20	considerate 43:19
39:7,12 40:12	clearance 17:20	50:8 88:4,5,9 106:4	completed 5:25 6:7	<b>consideration</b> 20:16
55:24,25 62:14,21	136:13	127:12 134:16	26:20 38:6 109:1	43:9 65:14 91:24
65:23 66:13 103:10	clearer 67:17	140:8,12,17 149:25	140:15 141:1	100:16 150:10 considerations 52:9
103:12,14,21 104:5	clearly 118:6 140:19	Commerce 24:25	completely 48:14 109:21	95:23
112:20 114:24	cliff 81:23	commercial 46:12 commission 22:5 46:3	completion 6:9	considered 9:18 11:3
116:7 117:7 118:11	clock 52:6 close 15:18,20 17:19	63:20 138:17	complex 90:12	26:10 36:3 39:25
129:4 139:7	35:11 37:7 50:21	151:23	compliance 109:20	64:21 74:1 92:12
children's 18:10 chose 39:3	51:4 65:16 140:13	commissioner 24:25	complying 91:8	93:13 111:23
chosen 24:2	146:22 147:14	135:5	compose 4:2	137:19 149:23
Chris 2:7	150:20	committed 95:21	composed 24:14	considering 35:25
Christ 63:6,8 113:18	closed 14:20 45:7	committee 47:4,5	composition 3:23	73:12
church 18:22,23 19:2	68:9 134:17 135:4	119:2	computer 76:13	consists 5:4
28:16 30:10 33:5	closely 135:24	commodes 44:3	concepts 21:8	constantly 18:11 36:5
39:1,9 64:15 71:18	closer 40:23 46:21	communicate 50:3	concern 14:25 24:9	79:10
82:13 87:13,16	Cloud 14:18	132:18	34:10,25 66:18	constituency 86:3
119:9,9 120:9	club 54:3,9 91:22	communication	67:9 73:23 126:10	constraints 20:7
121:12,24 122:21	92:15 127:7	85:25	128:11	constructed 7:7
138:2,3	CMDLs 44:15	communities 52:13	concerned 15:17 16:6	construction 29:12
churches 14:10 30:11	CNN 76:8	55:15 59:5 77:6	22:8 25:4,18 33:16	68:5,5,8
51:4 55:24 62:16	coach 40:4	112:11,12 138:15	34:7 35:23 37:3	constructive 58:17
62:23 64:6 81:5	coast 36:19 51:3	149:18 150:5	45:16 52:16 54:12	contact 6:24 47:21
cited 38:9	70:18 129:22	community 12:8,15	55:7 71:20 102:15	58:20 108:14
citizen 135:12	Cochran's 12:17	12:19 13:11,12,13	122:16,16 125:15	contacting 114:8
citizens 21:2 23:2,10	COLLIN 103:24	13:14,17 14:2,3,5	125:18	contains 7:5
79:15 80:15 84:16	Collins 103:25	14:15 15:10,23	concerns 10:22 16:3	contaminant 7:3
87:15 91:12 97:17	105:25	18:9,19 19:1,2,20	16:5 26:5 34:23	contaminants 3:19
111:4 128:17 130:8	come 16:17,19 17:7	20:23 32:4,5 37:14	38:24 39:12 47:6	54:25
133:20 136:3	20:23 21:19 23:10	37:16 38:2 39:13	54:9,10 58:23 59:5	contamination
city 12:3 13:2,7 14:12	29:6 36:21 40:9,12	47:21 48:3,8 50:2	67:7 68:11 93:22	126:20
14:12,22 15:3 16:2	49:13 61:9,18	50:20,22 51:2,10,15	95:13,14,17 96:12	context 97:19
16:22 17:21,23	62:11 72:1 73:17	52:4,11,11 53:7,7	133:10 140:21	<b>continue</b> 32:10 43:20 44:25 58:21 83:22
19:5,8,25 20:5,8,11	73:21 79:22 81:3	54:12 55:9,11	concessions 27:6	44.23 30.21 03.22
	l			the subscription and a subscription of the second

			··· ··· ··· ··· ··· ···	
140:8 143:15	crabs 55:1	36:4 42:22 43:7,19	114:4 142:14	digged 122:4
continuously 72:1	crawfish 69:14	53:2,15,18 54:18	departments 114:6	digging 29:1 36:25
contractor 11:19	create 13:24 54:11	75:13 93:7 109:23	department's 8:19	56:3 75:19 103:13
contribute 26:11	created 3:1,14	128:16 138:6	depends 145:7	dioxin 112:22,24
control 2:16 3:18 4:6	creates 36:21 65:2	143:21	deprivation 139:17	113:24 124:11,13
7:23 31:24 55:11	creating 59:6 65:22	days 22:13 23:18,24	<b>DEQ</b> 12:15 21:20	124:14 125:3,10,11
118:3	creative 58:18	59:9 120:19 128:12	40:20 41:7,19	126:11,14
convenient 34:21	Creek 5:14 7:17	140:9 141:10 145:9	42:16 43:3,19	dioxins 124:4
35:5	45:18,23,24 108:15	145:14	44:14,20,23 55:13	dire 127:11
conversation 12:22	108:21,22 109:12	dead 118:5	55:14 56:12 72:13	direct 47:21 88:5
82:23	112:21,23,24	deaf 116:24	72:14 79:11 86:8	96:13
conversations 64:8	113:24 119:24	deal 38:13 51:25 85:8	86:17 87:5 91:8	directed 7:16
convinced 121:13	127:4,15,19 130:2	126:20	95:23 100:15	direction 92:24
coordinator 107:25	crime 14:16,19	dealing 108:20 149:6	106:10,16 108:5,14	128:11
copies 28:5,6 42:16	crossing 72:15 74:10	death 32:22,24 33:2	109:6 110:18	directly 6:4 28:15
59:22	crowds 76:14	116:10 149:22	112:21 113:4,11	39:1 100:12
copy 60:3,6 134:8,15	CRR 1:23	<b>Deborah</b> 2:7 11:8,10	114:3,7 127:7	director 23:9,13
corner 7:7 73:6	cry 104:9	11:14,15 16:12	149:8	24:16,18,22,23
125:23	crying 116:22 119:11	19:19 46:23,24	<b>DEQ's</b> 16:4	directors 49:9,12,22
Corps 8:12 12:15	cubic 43:11	47:1 48:1,12,23	describe 4:7	directs 7:6
33:25 34:2 46:1	cumulative 55:15	49:16,20 50:6	described 9:16 81:23	dirt 12:6 42:18 54:7
57:4	101:9 130:1 149:14	117:4	85:6	54:11 55:5,22 56:7
correct 21:23 26:14	149:16 150:7	deceitful 107:14	describing 5:22 101:9	56:16,21 64:10
58:5 84:8 87:3	currently 14:14,14	decent 18:5 105:7	deserve 149:19,23	67:13 78:10,14,15
112:14 125:15	14:24 15:3 124:4	decibel 64:5	deserves 55:10	78:20 79:8,9 80:23
144:5 151:11	customary 47:11	decibels 64:5	design 5:21 7:5	dirty 35:3 67:14
correctly 84:6 85:3	customers 68:8	decide 63:19 120:11	designated 97:20	138:14
87:9		141:17	designee 49:15	disadvantage 104:8
corrupt 79:14	D	decided 21:7 23:6	designees 50:1,23	disaster 77:11 118:18
cost 38:13 56:18	dab 81:4	84:22 136:7	destroy 63:2	discharge 2:19 4:24
75:13 126:11 129:8	dad 120:8	decision 3:12 9:6	destroyed 56:25 57:3	6:20 7:15,24 8:5
134:3	Dale 68:15,16,20 70:1	59:16 70:23,24	destruction 15:1	25:21 34:8 44:25
costs 6:16 126:14	dams 66:4,5	71:3,8 80:5 83:11	destructions 54:13	94:20 125:22
134:2	danger 29:10 31:16	92:9,10,10 111:2,16	details 5:22	discharged 7:10,13
council 16:23 20:6,20	62:15 65:22	111:24 131:10	deter 18:1	54:24 75:23
21:19 23:15 79:25	dangers 39:12 139:8	141:18 142:7,7	deterioration 93:3	disclosure 22:23
80:8 85:7 130:21	<b>Daniels</b> 27:14,15 90:9	143:4,4,5,7,8,13,21	determine 84:25 85:1	discourage 145:25
137:2	90:10,23 91:11,19	144:12 145:12	91:1	discover 122:9
Councilman 10:6	92:4,13,23 94:2,9	decisions 84:21 93:23	determined 8:13,20	discuss 16:15 107:13
councilwoman 2:6	95:3,18 96:19 97:3	126:18 145:7	85:3 99:2	121:25 122:1,1
19:16 85:5 139:11	97:7,14,22 98:5,10	decoration 33:6	detriment 139:9,16	128:8
Counsel 151:13,14	98:25 99:7,15,21	decorum 27:10	detrimental 18:9	discussing 107:7
country 114:7 148:11	100:2,13 101:8	decree 44:23 127:7	develop 73:2	discussion 3:2 19:25
<b>county</b> 78:16,17	123:17	deep 29:2,22 50:17	developed 140:7	20:20 21:9,16 78:8
100:10 138:16,17	data 127:24	deferred 78:2	developing 148:15	85:19,21,24 86:25
couple 57:15 111:14	date 141:2 145:9,11	define 138:13	development 3:10	87:2 132:10 136:2
118:14 129:10	Dateline 76:8	definitely 64:6	40:2 44:22 100:18	diseases 102:19
<b>course</b> 22:22 38:3,13	daughter 60:16 73:9	demand 8:1	101:3 138:15	disingenuous 107:9
141:16	Davis 82:8,10 83:6	democracy 148:5	139:19	disrupt 56:3,6 disseminate 59:25
court 11:6 12:4 40:24	84:12 85:12 87:7	denied 21:18 28:3,4	devil 63:1	distance 27:25 33:2
59:7 80:9,12	87:12,24 90:6	deny 31:18 32:8,11	de-list 44:20 difference 107:4	district 47:3 102:11
106:12 140:7 143:9	104:22 116:13	33:14,19 71:8	different 5:11 53:22	103:3 106:7 112:18
143:13,14 144:23	Dawkins 2:7 46:23,24	denying 3:16	61:14 64:19 65:1,7	122:23
145:4	47:2 48:1,12,23	department 1:1,15	65:13 67:25 70:15	disturbed 6:12,25
cover 13:22 17:12	49:16,20 50:6 60:3	2:17 8:17 21:1 24:16,17,20,22,24	76:12 100:19 116:4	7:15
112:17 129:2	60:5 85:21,23 134:6	38:25 39:18 47:14	116:12	ditch 30:3,4,6 39:8
<b>covered</b> 64:13,14,15	day 25:5,21 26:11	48:7 52:23 63:18	difficulty 40:25	70:16 87:17 88:24
64:16,16 covers 18:2	29:20 30:8,8 35:24	69:2 84:20 93:15	dig 112:18 118:16	120:13
LUVEIS 10:2	27.20 30.0,0 33.24	0,20,20,00,00		

<b></b>				
ditches 30:5 35:20	64:17 103:14	emphasize 2:25	Eugene 62:3	extend 23:17
36:3,6,12,14,17	129:13	emphasized 149:16	evaluate 52:14 93:12	extension 51:16
37:8 69:13,15		emphatically 67:20	93:14 94:5,10,15,19	extent 96:23
94:10,16 95:5	E	114:12	95:4 97:4,6,8,12,15	extra 18:15 33:1
99:23 100:1	eagerly 21:2	employees 17:21	99:22 100:25	extraordinary 105:8
division 2:16 149:1	ear 116:24	endanger 103:20	evaluated 10:23	extremely 128:1
document 50:24	earlier 59:2 68:21	endangering 42:24	52:24,25 93:8	eyes 89:11 118:1
documentation	78:9	endowment 129:5,7	99:10	eyesight 62:25
134:18	east 5:6	endured 132:10	evaluating 93:6 97:25	e-mails 76:14
documented 86:14	easy 140:10	enforce 109:6	98:11	C-mails 70,14
dog 128:17	eating 129:13	enforced 110:13	evaluation 3:3 94:4	F
doing 12:20 30:7	economic 37:12,13	enforcement 108:17	98:15	face 28:15 56:11
51:13 56:18 63:22	38:1,2 44:22 69:7	108:17 109:5	evening 4:1 32:3,20	115:10
65:25 80:14 91:1	economics 37:10 38:6	enforcing 110:17	34:5 38:19 45:15	faces 132:5
96:14 108:7 125:1	economy 55:4	engineer 34:13 67:6	60:15 61:1 70:12	facilities 109:18
127:20,25 128:1	Eddie 60:23 137:25	69:12	71:15 72:12 90:11	facility 8:4 14:11
146:1	138:1	engineering 37:1	106:6 111:19	26:5
dollar 12:6 15:4 26:2	edges 66:12	engineers 3:4 8:12	117:18 119:19	fact 31:2 37:15 39:3
26:20 119:13	Edgewater 112:14,15	12:16 33:25 34:2	121:10	47:24 79:3 80:16
dollars 20:1 25:9,17	Edie 60:23	34:12 46:1 57:4	event 36:19 151:15	84:3 99:1 100:17
79:16 80:1	edition 14:22	107:9	events 37:5,6	109:4
domain 150:11	editor 43:1	enjoy 150:14	eventually 16:25 85:7	facts 41:7
donate 13:1	educate 103:9 135:22	enjoy 150.14 entered 115:11	eventually 10.25 85.7 everybody 27:11	failed 79:16
Doris 119:18,19	effect 13:25		39:13 40:19 59:12	
	effective 136:1	enticing 28:19	1	Fairley 60:10,11,13
Dorothy 62:4	effects 101:9	environment 29:21	61:2 77:23,24 106:9	60:14 121:9,11,23
doubt 47:15 82:6 133:15		69:6 70:14,20	evidence 126:24	fairly 36:13 138:8,21 faith 82:13 112:5
	efficiency 35:17 efforts 47:23	92:19 98:6 101:5	142:17	
downhill 70:5,5 downstream 94:22		environmental 1:1,15		116:15,15 118:5
	eggs 13:25	2:15,18 3:13,17	evidentiary 9:3	fall 61:20 93:15
downtown 83:24	eight 15:16 49:23 79:20	4:23 8:21,25 9:20	142:10,11,11	familiar 35:6 85:9
Dr 74:24		10:12 11:2 24:8,15	143:11 144:1 145:3	109:14
draft 3:1,11 4:7 7:18	<b>Einstein</b> 105:10,11	24:20,24 37:12	evil 118:2	families 25:19
7:23	EIS 129:22 130:5,9	39:18 47:4 51:12	exactly 80:3 81:15 138:12	family 77:20 149:25
drain 67:17	either 61:7	63:18,24 65:3 67:7		far 15:21 72:16 74:11
drainage 5:10 118:15	EJ 112:7 114:3	67:21 69:2,18	example 14:18	88:25
128:24	elected 2:3 51:7	70:15,22 90:19,25	excavate 6:2	farther 56:18
drained 65:6	79:14 110:22 137:7	91:6,10 93:16	excavated 8:10 12:7	fathers 148:12,17
drains 5:15 65:8	election 147:19	100:24 101:1	57:2	favored 28:3,4
drastically 18:25	electrical 13:23	107:25 108:6 112:6	excavation 7:2 12:14	fear 56:2
dreams 89:12,17,17	elementary 1:11	112:8 113:7,22	34:1	federal 25:22 150:4
dredging 45:20	14:10 33:15 55:24	114:6 138:13	excavator 6:3	feel 21:10 31:25 61:8
drink 96:10	102:7	140:19 149:1,2	exception 85:20	89:7,8,11 104:11,19
drinking 45:2 96:9	elevation 69:21,22,23	environmentally	excess 26:7	111:19 116:5,6,9,11
Drive 46:18 104:1	74:18,21	63:17 90:17 91:23	Excuse 2:4	120:13 122:9,11
drop 78:25	elimination 4:25 6:21	101:3,4 150:6	exercising 146:16	133:17 137:18
dropped 35:13	Elizabeth 60:24,25	EPA 44:23 113:9	expand 22:16 52:19	145:18,21
drown 55:23 117:1	Ella 2:6 19:16,17	114:8	expect 129:24	feeling 89:10,11
drowned 77:19 79:5	22:2,15,19 23:25	equipment 17:18	expecting 136:3	142:2 Sould 122 8
drowns 77:8	24:10 25:1 26:13	37:21 55:20	expects 144:7	feels 122:8
dry 43:13	26:18 27:4 85:16	eradicated 102:18	expensive 125:2	feet 7:12 15:19,22
due 44:22 85:13	87:10 131:2,3,13,23	erodes 67:3	experience 109:11	29:2,22 50:17
dug 30:13,15,15,16	132:2,8,15 133:14	eroding 30:17,18	experiencing 90:17	74:15,16,23 75:18
30:16 76:4	133:25 134:10,20	erosion 66:10	110:12	75:19,21 FEMA 25:22 128:7
dumb 80:18 105:1	134:24 135:10	establish 44:15 125:7	expert 53:5	FEMA 25:23 128:7
dump 129:13	136:9,17 Floice 31:22 32:2	established 3:24 11:1	Expires 151:23	fence 12:1 13:4 15:6
dumping 89:18	Eloise 31:22 32:2	24:6 37:18 42:13	explain 95:22 104:10	15:15 17:18,24 <b>fenced</b> 66:2
108:22 119:8 dust 14:22 20:2 64:0	embankment 67:2,3 emergency 103:17	44:12 Estatos 112:14 16	explained 16:4 67:22 explanation 129:1	fences 7:21 66:4
dust 14:23 29:3 64:9	emotion 142:2	Estates 112:14,16 estimation 88:14	exposed 139:7	field 12:4
64:12,13,14,15,16	CHIUUUH 142.2	C31111411UII 00:14	сарозец 139:7	11CIU 12.4

fight 80:10	flowing 36:1,4,6,17	four 4:21 17:10 33:17	141:23	118:4,18 130:12,17
fighting 150:15	36:23	37:23,24 38:11	generated 143:10	130:21 147:17
figure 42:18	flows 5:11,13	64:2 79:4,21	generations 69:4	God's 62:25 117:11
file 74:21	flush 140:23	129:12	gentleman 95:20	goes 16:1 26:25 27:2
fill 57:6 120:15,17	focus 10:11	four-year 42:19	103:23 115:9	35:19 45:5 51:25
130:2 150:11	focused 69:7	Frances 2:5 27:20,22	gentlemen 2:13	65:19 84:24 93:19
filled 64:12 120:14	folder 11:16	130:19 134:5	genuine 141:13	140:23 143:12
121:3,4	folk 84:3	143:23 144:16,21	geologists 3:4 107:10	going 12:23,24 16:6,8
filling 8:11 34:1	folks 27:17 37:15	145:2,15,20	geology 8:19 9:13	17:3 18:15,16,25
filtering 54:16	51:19 53:6 72:2	Frederick 31:21,22	24:23 48:19 49:2	19:8,9 23:7,7 28:12
final 9:6 10:23 38:5	76:11,16,21,25	32:2	George 120:1,7,8	28:19 29:2,5,8,9
87:17 111:2	83:24 101:18	Fredericks 2:5 27:21	getting 41:23 59:5	30:19,20,23,24 31:4
finally 10:19 110:21	112:17 113:15	27:22 43:21 49:4	62:24 101:18	31:5,6,7,8,11,13
110:23,25	follow 30:2 53:8	50:15 59:23 85:21	119:24 137:1	32:24 34:6,17,18
financially 20:11	86:22 102:20 125:4	86:1,5,9 104:1	146:16,18	35:2,15,20,25 37:2
find 58:16 111:11,18	125:8	134:6 143:23	Gibbs 46:18,19 90:3	37:3,19,20,22 38:3
119:10,21	followed 124:13	144:16,21 145:2,15	give 18:4 20:16 22:7	38:21,22 40:7,9,11
fine 97:2 115:17	follows 3:3	145:20	22:25 23:14,16	42:7 44:7 45:20,21
finished 63:24	foot 15:16	free 31:25	24:11 30:23,24	49:22 50:24 52:25
first 10:14 24:6 29:20	force 104:3 105:12	freshwater 53:2	31:11 34:11 39:10	53:5 54:23 58:3,9
32:15 34:7 41:19	forced 36:24	Friday 10:6	41:22 67:15 75:6	60:8 61:8,12,17
47:18 52:12 63:15	Fore 2:21 4:14 6:1	friend 117:11	81:13 85:11 89:9	62:13,13,25 64:1,2
70:16 77:8 78:3	8:15 9:15 11:23,25	friendly 101:3 friends 76:20	89:24 100:15	64:3,4,10,11,12,13
82:11 84:7 93:11 102:6 104:7 106:9	12:13 13:15 15:6 15:10,11,19,25	front 28:16 42:13	104:19 129:6 140:25	64:14,15,16,22 65:6 65:7 66:8,9,19
107:3 110:18	16:22 17:22 19:7,9	full 15:23 20:20	given 31:10 43:8 48:5	67:23,24,25 68:6
116:25 117:21	19:11,24 28:3,4	fully 6:16 52:23	65:24 71:7 73:23	70:4,5 73:10 75:4,9
121:20 124:12	31:12 46:10 53:11	fun 17:15	91:24 97:23,25	75:13,20,22 76:18
126:10 131:18	53:13,17 54:4	fund 103:8 110:5	133:6 134:3	76:19,23 77:7,7,13
fish 45:22,23 55:1	56:10,13,16,20	funding 127:9	gives 80:19 95:23	77:14,15,15,17,17
67:24 68:2 96:6	58:12,15 72:17,17	funds 139:11,12	giving 11:22 23:19,23	77:18,19 79:19,21
fisheries 24:17,18	77:9 80:6 81:13,15	Furrh 1:18 3:8	98:15 108:2 146:4	79:22 80:4,5,6,8,9
63:21 67:22	81:18 83:17 84:7	further 56:6 61:24	Gloria 107:24 108:1	80:10,12,24 83:16
fishery 63:23	87:18,20 102:21,24	139:16,16,23	108:3,4,7,9 112:9	84:4 85:6 86:19,20
fishing 17:16 45:4	103:6,15,18 104:11	future 14:15 38:12	113:5	91:1 92:25 100:25
five 52:6 73:9 74:15	112:13 113:11,13	48:24 69:4 149:15	go 2:12 4:4 16:25	102:16 103:7,14
74:16,23 75:18,21	115:1 116:19 117:4		17:15 24:4 27:13	106:22 108:4 109:3
79:21 122:20	117:5 119:4,12	G	29:22 30:2,3,12,16	109:4,6,20 110:14
141:23	122:12 138:15	gallons 25:5,21 26:4	30:17 37:25 42:5	110:16,17 111:2,4,6
fix 73:18 135:17	foremost 41:19	26:11,16 30:1,8	47:10 54:15 59:18	111:8,9 113:5,20
float 112:25	forever 38:12 39:8	35:21,24 36:5,7,11	59:19 60:19 62:16	117:2 119:22
flood 19:11 30:10,10	Fore's 13:3,13 18:24	36:17 37:2 43:18	62:22,23 64:4	120:15,16,18,19
30:11 37:6 44:2	19:12 69:20 79:8	43:25 54:18 75:12	66:11,24 76:12	125:22,24 126:10
45:1 55:11 69:17	125:24 129:13	game 105:20	78:1,19 79:2,7	126:22 127:21
73:5 77:11 118:13	forget 63:24	garage 150:9	80:22 82:2,3 84:15	129:6 130:11,24
flooded 43:22 66:24	forgiveness 62:21,22	garbage 89:25	88:20 89:2 105:18	133:6,17 135:18
67:5 126:2	forgotten 122:22	Garner 117:17,19	106:1,3 111:11	137:4,5,12 141:4
flooding 14:21 15:6 16:9 25:9 26:11	form 10:17 65:1 formal 142:15 143:11	130:15,16 Gas 24:21	113:13,17 116:20 119:13 120:11	142:8 144:2 145:21 150:12
35:24 36:8,15,22	formalize 143:17	Gates 88:9,10	121:21 122:5	golden 139:2
37:5,8 43:21 55:8	forms 64:25	gather 96:22 111:21	123:24 125:5,6	good 32:3,20 34:5
55:17 66:18 73:4	forth 88:7 145:8	127:23	131:21 133:8 140:4	38:19 45:15 60:15
118:12	forward 85:6 100:25	gathered 121:18	140:20 141:4	61:1 64:24 70:12
floods 62:10,10 66:19	113:17 148:8,18	132:16	143:14 144:22	71:15 72:12 76:5
126:1	fostering 69:6	gathering 59:4	148:8,18 150:3	88:16 90:11 106:6
floor 10:20 13:8	found 50:11	gauge 100:23	God 38:23 62:17,20	107:2 108:7 117:18
101:14,25	founded 148:17	Gene 12:16	62:20,22 63:4	118:2 119:19
flow 8:5 27:2	founding 148:12,17	general 42:3	71:18 113:15	121:10,16 122:19
flowed 112:23	fountain 17:13 18:4	generally 79:24	116:14,21 117:3,21	124:14 126:17

r				
128:19 135:12	127:5,14 129:5	31:4 42:5 99:22	118:17 120:13,16	identifying 140:18
138:18 139:14,15	131:4 135:15,16,21	104:21,22 116:23	121:2 122:4	ignore 147:24
149:11	137:7	136:7 139:18	holes 31:5,6 65:11,11	illegal 18:1
Gospel 87:14	guy 146:13	heard 21:3 41:16	76:4 78:18,20,24	illnesses 103:11
gotten 72:24 86:12	guys 93:2	70:15 92:6 93:22	112:18	imagine 58:2 111:18
government 25:23		102:8,21 111:15	Holmes 130:22	137:12
80:21 84:22 100:9	<u> </u>	117:22 133:19	135:10	imbalance 65:3
governments 100:11	half 5:12 13:21 17:9	136:10,11 138:11	Holmes-Hines 2:6	imminent 150:11
graded 6:13	75:5 101:20 108:23	149:25	19:16,17 21:14	immoral 71:9
grand 73:6 89:12	122:8	hearing 1:5 2:14,17	22:2,15,19 23:5,25	impact 36:3 37:13
108:2	hall 19:25 21:2	2:23 3:3 4:5,12 9:3	24:10 25:1 26:13	51:11 53:1 54:8
grandchild 114:25	hampered 19:11	9:4,13,22,25 10:13	26:18 27:4 85:16	90:25 91:2,6,10
grandchildren 117:6	hand 11:16,21 82:17	10:25 22:6 26:3	87:10 131:2,3,13,23	93:6 98:1,17,20,21
118:11 119:7	89:9,14,15 122:7	40:25 41:24 48:14	132:2,8,15 133:14	98:23,23 101:1
granddaughter 60:18	handle 30:9 36:13	48:15,22 93:1,5,12	133:25 134:10,20	150.7
grandmother 104:21	124:14 144:9	127:9 131:6,9	134:24 136:9,17	impacted 8:9,10
granted 8:22 16:13	hands 116:25	141:8,14,16 142:3	Holsley 102:3,4	98:18,22,24
100:21	happen 70:4 73:13,14	142:10,11,12,15,19	home 30:9 33:4 64:7	impacting 23:11
granting 65:14	73:14 77:11 79:20	142:25 143:11	76:12 88:21 104:4	impacts 47:8 54:7
grants 121:22	80:9,10 83:16	144:1 145:4,10,14	105:4 114:17,22	55:15 126:22 130:1
grass 6:14	110:24 113:17	146:22 150:21,23	116:17,20 118:15	149:14,17
Gray 72:10,11,13	114:2,12 144:2	hearings 44:19	homes 25:14 29:3	impaired 44:14 54:19
74:5,9	happened 76:15	144:17	37:17 46:14 56:5	implement 7:19 43:5
grease 8:2	84:18	heart 119:10	73:20 77:11,12	implementations
great 38:13 54:9	happening 21:7	hearts 139:18	88:19	127:8
86:19 104:8	52:25 114:11	heat 83:10	homework 25:25	importance 127:11
Greater 28:16 38:20	happens 61:25,25	heaven 62:17,22	honest 99:14 109:21	important 10:25 55:3
greatly 24:1	79:8,23,24 125:25	heavy 37:19,20,21	hope 22:5 23:17 32:6	71:3,5 86:21
greed 70:20,22	126:3 131:10	55:9,20	63:11 76:11 100:15	importantly 55:21
grew 69:10 119:1,7	happy 2:11 27:6	held 1:10 9:23 35:9	105:18 137:5 149:9	improperly 41:25
grieve 89:9	76:10	131:6 136:14	horrendous 68:12	improve 100:18
ground 12:9,10 54:16	hard 20:9,10 21:4	help 30:20 41:22	horror 68:4	improved 128:23
74:20 79:1 112:18	30:22 42:6 60:8	129:8	hostility 23:16	improvements 55:13
grounds 17:22	78:7 82:5 127:23	helpful 22:20 23:1,18	hot 31:25 83:1	improving 69:5
groundwater 7:1	harm 54:25 96:6,7	85:24 86:1 134:11	hours 51:22 52:2	inadequate 127:9,9
74:23 75:17,21	Harreld 1:3 2:22	helping 108:8	53:12,14,18 101:20	127:10
group 43:25 90:7	4:19	Herald 11:18 20:4	118:14 122:9 128:1	INAUDIBLE 112:6
95:1 122:8 138:8	Harris 33:10,11,12	43:2	128:12 132:10	113:19 114:8 116:3
Grove 78:13,16 80:24	Harrison 46:18	herded 149:20	house 43:21 44:2	121:17 132:25
81:1,10	138:16,17	hereto 151:14	60:15,16 67:4	141:19 142:23
grow 19:5,8,9,9	Hartwell 137:25	Hewes 25:11	73:19 78:14 82:2,6	inception 19:24
growth 69:7	138:1	Hi 54:2 114:16	82:16 117:19 126:1	inch 44:1
guarantee 122:21	hatch 13:25	high 36:21 81:24	houses 43:22 64:14	incidents 79:3
guess 50:12 92:21	hate 92:25 114:5	higher 139:3	83:17 128:9 129:12	include 11:22
121:7	haul 56:17	highest 103:2	150:1	included 11:16
guide 63:8	haven 14:16,19	highlight 12:23	Howard 34:3,4	149:13
guidelines 55:13	Hawthorne 62:3	highlighted 11:20	129:18,19	includes 7:20 55:17
gulf 36:23 45:5 70:18	hay 7:21	highway 29:7 65:17	Huey 1:23 151:6,18	including 9:9
Gulfport 1:12 4:17	hazard 31:17 70:15	65:18,18,19	human 74:1 127:4	Incorporated 4:15
6:6 11:19 14:12,23	70:22 71:2 128:15	Hines 85:15 135:10	hurt 55:22 61:21	6:1 8:16 9:15
20:8,12 21:22 23:4	hazards 14:23 31:16	historic 52:11	117:1 147:21	increase 35:16
23:12 37:16 38:14	139:8	Historically 112:10	hypocrites 148:1	110:16
40:5 50:20,25,25	head 2:15	history 52:10,14		increased 20:14
51:1 62:9 71:17	heads 24:5,7	hit 75:21	<u> </u>	55:18 127:21
72:20 75:3 78:12	health 14:23 24:15,16	hold 64:7	ideal 147:22	increasing 20:14 55:7
79:13 86:7,18 87:4	31:17 47:5,8 51:11	hole 11:24 12:9,10	ideas 12:14 148:12,17	indicated 10:15 20:4
91:22 92:15 100:10	69:3 102:6 126:21	19:22 31:3,12	identified 24:8 141:8	43:11 95:20 101:12
104:3 115:25 119:4	127:4 128:15	32:21 66:7 78:22	identify 2:3 4:2 133:8	indication 48:3 80:20
121:7,24 122:19,22	hear 20:20 30:13	90:20 91:1 114:1	140:22	individually 135:6
				L

			·····	
individuals 10:15	127:11 131:21	119:15 120:5 121:1	138:22	13:6,23 17:17
industrial 17:2	135:3 137:19	122:25 123:7,13,22	kindergarten 60:20	66:10
industry 45:7 55:3	139:15 141:18,22	124:5 125:16 126:4	know 16:18 20:8,11	large 36:20 37:19
inference 35:13	142:17 149:3,10,13	129:15 130:13,25	21:15 27:18 29:21	38:25 55:18 56:4
influence 96:14	150:13,14	131:7,17,25 132:6	30:18 31:2,6 36:15	56:20 64:3,22
information 11:16	issued 9:8 22:1 26:5	132:12,19 133:4,21	44:1,10,16,17 47:11	65:20 66:1,4,6
39:24 41:16 49:24	issues 2:25 10:12	134:7,13,22 135:7	48:20 49:11 50:20	78:25 130:1 141:24
59:4,14 71:6 86:2	33:18 41:6,24 43:4	136:5,15,19 137:9	50:25,25 51:1 52:4	larger 80:25
95:17 96:22 111:21	55:16 96:10,17	137:23 139:25	52:5,21 54:23 66:3	Lastly 100:14
111:22 130:6,7	106:22 110:13	144:3,19,25 145:5	67:4 70:19 72:14	laugh 103:16
136:8 143:19	126:9,21 127:1,4	145:17,24 146:2,20	74:6,20,22,22 75:3	law 3:15,24 9:2 24:13
informed 42:3 130:20	128:11 133:9 136:6	147:11 148:22	77:1,12,22 78:11	91:9,9
infrastructure 14:25	137:11 138:7	150:18	79:14 80:2,2,5 81:8	Lawrence 103:24,25
55:16 139:10	140:18,19,20	Jesse 105:2	84:2 85:14 88:12	Lawty 60:9
initial 9:6	142:23 149:6	Jesus 113:18	88:14,15 91:20	lawyer 53:23
initially 35:11	issuing 3:15 123:12	job 108:8 137:6	95:2 100:9 104:17	lead 63:5,8 112:20
injustice 113:8 149:3	I-1 85:20	jobs 139:21	104:17 107:17	113:23
input 39:24	I-10 29:9	John 18:22 121:11,24	110:14,25 111:8,17	leaders 47:21
inside 67:12 89:11		122:20	113:1 116:13,16	leadership 80:14
insinuate 43:24	J	Johnny 46:17,17 90:4	117:2,4,9 118:1	leading 125:8,13
install 12:1 18:2	jacket 32:1	90:9	119:2,2,5 120:3,18	leads 125:5
insurance 73:5 77:16	Jackson 45:13,14	Johns 66:21	121:12,15,19 122:3	learn 18:12
insure 77:10 131:22	52:1 74:3 83:5 85:4	Johnson 53:25 54:1,3	122:7 124:2,3,7,9	learned 17:1 108:20
141:7	85:8 105:3	56:23 57:8	124:12,16 125:5,25	leave 55:3 73:18
insured 109:19	James 33:10,11,12	joke 76:9	126:2,23 127:12	101:19 120:16
intend 128:2	112:4,5 138:2	Joshua 71:12,12	128:25 131:5,9,20	leaves 88:22
intended 51:21	Jenkins 10:6	Juanita 114:15,16,20	137:3 138:5,11,12	leaving 25:15
intent 52:7	Jerry 1:16 2:1,14	114:21	138:16,18 140:2	Lee 46:17,17 71:13
interchange 88:6	9:24 10:4 11:12	<b>Julian</b> 119:18,20	141:2,4 143:21	71:14,16 90:4,9
interest 4:3 24:8	16:4 19:14 21:24	<b>June</b> 8:22 48:14,15	147:3 149:3,13,14	left 16:9 17:3 18:14
111:10	22:11,17 23:21	48:19	knowledge 34:3	18:16 31:7,8 67:8
interested 50:9	24:3,12 26:8,15,22	justice 71:10 107:25	known 43:21 58:23	68:3 125:6 137:22
151:15	27:9,19 31:20	108:7 112:6,8	95:15 105:3 130:19	legal 47:16 48:5 86:8
interesting 78:23	32:12,17 33:9,21	113:7,22 114:6	knows 30:15 67:6	86:17
interrupting 33:17	38:16 39:15 40:14	149:1	69:12 139:20	legals 48:5,9
intersection 4:17	40:22 41:3 45:12			leisure 20:22 21:1,10
interview 20:3	46:5,16,22 47:17	<u> </u>	L	23:8,9
introducing 36:16	48:10,17 49:14,18	keep 10:10 17:22	L 1:23 151:6,18	letter 43:1 84:18
invade 56:5	50:4 53:10,16,24	20:9 37:9 42:3	Laborde 63:12,13,14	135:8 143:24 149:9
invaded 116:6	56:22 57:11,19,24	43:23 52:18 67:25	Ladies 2:13	letters 20:24 84:15
invest 46:13	58:6,25 60:4,12,22	68:1 88:8 128:2,14	Ladner 81:14	85:10,19 87:9
investigate 110:1	62:2 63:10 68:14	145:23 150:5,16	lady 107:23	110:20 127:12
invitation 119:24	68:18 69:24 70:8	keeping 42:6 85:24	LaGarde 2:7	135:5 Lotto 2:12 50:10 147:3
involve 128:7	71:11 72:4,9 74:4	kept 14:11 43:14 93:3	lake 6:10,11 11:25	let's 2:12 50:19 147:3 level 18:13,14 49:5
involved 21:21 70:23	74:13,19 75:8,14	105:12 130:20,23	13:20 14:5,6,8 15:8	
86:12 108:14 113:9	77:25 81:7,16,19,21	key 130:17,22	15:17 16:7,12,14,15	72:16 83:20 89:20 library 22:22
114:10 142:20	82:7 83:3 84:9,19	kid 79:4,5 116:5,25	16:16,25 17:4,25 18:7,8 19:13,22	lies 68:24
Iraq 148:3	88:3 90:2,8,21 91:4	kids 32:24,25 61:20	32:22 56:8 61:20	life 43:4 45:22 46:10
irregular 23:11	91:16 92:1,8,20	73:9 79:2 81:5	63:23 66:12,15,25	55:2,16 56:7 90:16
isolated 14:17	93:9 94:7,12,17	89:12,12 102:16 103:1 116:18 119:7	67:10 70:16,18	98:2,12 103:16
issuance 2:19 9:4	95:7 96:1,25 97:5	kill 63:3	73:14 79:6 118:16	116:15 140:21
48:21	97:10,18 98:3,8,19 99:5,11,18,24 100:5	killed 79:4	lakes 45:1 66:3	149:7
<b>issue</b> 20:18 27:3 35:9	101:7,24 103:22	killing 149:17	land 5:23 24:19 28:14	Lighted 17:17
36:15 37:8 41:20	101:7,24 103:22	Kimball 118:24,25	38:10 58:14,17	limit 27:12
44:6 45:10 47:6	106:25 109:7,13	kind 34:21 79:13	93:20 97:12,16	limitations 3:16
84:21,25 109:17 112:7,8 113:7,22	111:13 114:13,19	80:19 81:1 93:22	99:13 122:20	93:13
121:8 124:12	115:3,16,21 117:13	93:23 96:10 107:14	148:18	limited 5:7 87:1
125:10 126:24	117:15 118:21	123:18 125:11	landscaping 12:2	109:16,21
123.10 120.24	117.15 110.21		F8	

		r	r	
limits 43:10,14 54:21	looked 36:11 107:3	Martha 40:3	141:3,12,13,14	6:13,14,23 7:2,4
line 31:10	128:6	Martin 106:5,7,14,19	meetings 16:23 18:19	8:7,17,23 9:7 14:5
lines 97:2	looking 25:23 28:22	107:19,22 108:11	18:19 19:20 41:9	28:12 29:17,19
lis 84:7	69:20 89:23 104:20	109:9 110:9	47:12 49:13 50:10	33:24 38:3 42:15
list 11:11 16:17 44:14	118:13 135:1	Mary 32:18,19	107:12	50:8,14,14 94:20
listed 17:9 50:12	looks 107:24 138:13	material 6:4	meets 131:18	96:18 144:6,11
59:19,21 65:18	Lord 113:18 118:1	matter 37:14 61:4	MEMA 128:7,7	145:12
listen 77:16 132:4	121:17	79:3 80:16 141:1	member 9:21 10:1	minister 82:15
listened 104:6	lose 62:10,11,13,13	matters 3:12	38:19 53:19,21	ministers 104:23
listening 12:20 20:17	68:8	maximum 75:19	59:11 60:2 71:17	minnows 69:14
61:2 88:12 116:7	losing 32:25	mayer 23:14	74:17 94:14 115:19	minorities 106:24
147:1	lost 68:10	mayor 79:25 80:17	115:23 123:10	minority 106:21,22
literally 109:22	lot 26:17,24 27:11	105:1	130:10 132:24	148:2,19
little 12:5 21:8 29:22	29:3,9,10,10 47:21	Mays 114:15,16,20	137:17,20 146:7,23	minute 28:10
	51:10 52:9 64:19	114:21	members 3:9,25 47:1	minutes 11:17 13:10
40:23,25 45:25	67:14 76:19 78:18	ma'am 23:22 47:18	49:25 59:18,21,23	13:13 23:5 32:6
56:17,17 61:23	79:3 107:24 121:12	48:11 50:5 115:5,6	79:25 108:10	76:7,13 88:12
66:22 94:3 131:11		115:17,22 117:16	122:17 138:3	101:20 137:3
139:23	124:18 130:7	-		141:23
live 27:23 33:1 37:15	133:10 137:6	126:6 131:1 132:7	memories 116:17,18 116:19	misleading 49:9
37:23 43:22 45:5	Lott 12:17	133:22 143:22	men 17:12 127:24	misled 16:22 28:8
53.6 61:19,22,23	loud 37:20 55:20 64:4	144:4,20 145:1,6		
62:21 63:9 72:18	loudly 133:19	146:21 147:12	Menge 120:22,24	missing 84:14
73:5 77:21 82:20	love 121:16 139:4,5	148:23	mention 47:25	mission 68:24 69:1,1
83:2,9 88:25	Luther 121:9,11	McGee 11:9,10,14,15	127:14 130:9	95:19 123:17 149:8
103:25 105:4	lying 107:14	19:15 68:16	mentioned 4:11 63:22	149:11
112:15 114:17	N	<b>McGhee</b> 68:17,19,20	112:8 120:4 126:11	Missionary 82:13
122:11 138:3	<u>M</u>	70:1	129:22	Mississippi 1:1,12,15
148:11	Magee 40:3 59:24	McShawn 68:15	merit 90:14 110:2	3:15 4:20,22 29:17
lived 46:9 104:4	70:9 123:3,4,15	MDEQ 59:20	151:20	50:14 52:13,18
116:3,4 118:10	124:1,8,20 125:12	<b>MDOT</b> 18:18,22 19:1	method 5:22 34:15	69:2 77:1 110:4
lives 42:24 60:16	125:20 130:22	19:6,9,10 29:5 31:9	Mexico 45:5	121:25 122:23
62:19 83:4 103:20	magnitude 130:3	31:10 119:22	Michael 1:18 3:8	125:23 127:22
living 27:24 31:18	mail 10:2	Meadowlark 104:1	Michelle 1:17 3:7	148:7 151:8
68:10,10 150:15	main 59:20 62:15	Meadowpark 14:22	microphone 11:5	Mississippians 69:5
load 6:3	65:9,16,17,18	69:10,22 70:6	40:24	mistaken 52:20
local 22:1,4 41:8	maintain 38:14	123:6 124:22	microphones 11:7	modification 2:20
84:21 85:1,4 93:19	135:23 139:13	125:21	middle 18:4 89:1	145:12
93:20 100:8,10	maintained 6:15	mean 19:23 49:6	mile 13:21 17:9 45:19	modify 143:7
128:18 136:6,7	maintaining 56:14	58:21 73:5 107:13	million 12:6 15:4	moment 136:25
locally 84:24	95:21 129:8	110:18 120:15	20:1 25:5,9,17,21	money 25:24 73:17
located 4:16 5:4,5,8	major 66:22	133:5 134:5	26:2,4,10,16,20	75:5,7,13 77:10
55:23 71:18 78:10	majority 88:25 148:2	meaning 82:25	29:25 30:8 35:21	83:9 84:2 86:5
80:23	148:20	means 42:2	35:24 36:5,7,11,17	103:7 104:12
location 28:11 55:6	making 10:23 47:7	measure 116:16	37:1 43:18,25 53:2	116:13,14 119:5
loft 102:8	70:23 84:3 115:13	measures 103:10	54:17 75:12 100:4	126:18 134:12
logically 35:12	man 77:12 87:16	135:20	mind 84:6	136:1 139:21 148:3
long 16:1 31:9 35:4	119:5 147:19	meet 21:1 67:21	mine 5:4 6:10 12:25	148:19
37:18 53:20 78:21	management 5:1 7:22	97:20,20 125:22	16:8 28:14 50:13	monitor 127:8 135:18
128:1 141:4	mandated 147:18	131:15	50:17,18,19,21 51:3	monitored 43:14 44:9
100k 16:6,8 25:15	manned 14:11 17:21	meeting 12:13,19	75:23 89:14 100:20	127:5
26:23 28:21,25	manner 45:11	13:9,10,11,12,14,14	114:25	monitoring 44:8
29:25 30:16,17,21	manufacturing	13:17,18 14:1,2	mined 11:24	94:23 95:1 127:21
30:22 31:15,16,17	112:11	15:10,11 16:21	mines 4:20	month 8:3 30:7
37:10,11 45:9	map 15:11 65:18	20:21 21:3,8,9 41:9	minimally 86:14	131:19
52:10 62:20 78:19	Marcel 60:9,10,11,14	41:10 42:5 47:13	minimize 8:8	monthly 8:4
79:11 89:22 93:16	Marie 62:4	47:24 53:23 58:4	minimum 42:22	months 3:5 80:17
96:11 123:19,21,24	marine 24:22 52:24	59:14 76:22,24	86:17,18	108:13
133:2 135:19 140:9	Marjorie 102:3,4	87:6 104:7 110:21	mining 2:20 4:15,22	mornings 73:7
150:3	Mark 71:13,14,15	131:16,20 132:4,17	5:2,7,20,23,24 6:4,7	mosquito 13:25
	. ,			I

				• • • • • • • • • • • • • • • • • • •
mosquitos 65:11,12	44:12 55:10 62:23	NPDES 6:21 7:18	6:20 7:16 9:1 38:4	59:20 129:18,19
mother 104:21	116:23 149:12,12	number 3:9 8:8 9:9	51:22 52:3 53:12	paid 86:5
motion 21:12	149:16,23	15:15 28:23 63:16	94:20 128:12	pane 107:4
Mount 28:16 38:20	negative 37:15 38:1	64:24 109:16	operational 5:21	panel 83:1 132:9
mouth 88:23 103:7	negatively 51:11	110:16 112:19	operations 5:2 7:2,4	papers 61:13,16
move 119:25 131:14	negligible 37:14	124:17 125:3	opinion 50:16	parallel 28:13 84:23
moved 25:11 124:15	neighbor 139:5	numerical 44:10	opponent 39:19 40:2	parameter 100:22,23
145:19	neighborhood 36:8	nurse 102:7	68:22	parameters 97:25
moving 145:23	42:23 43:7 44:5		opportunities 107:12	paramount 56:1
muddy 45:25	72:18 73:2,13,16	0	opportunity 20:19	parent 40:8
Murphy 38:17,18	83:14,17 84:16	obedient 17:6	21:5 22:7,25 85:18	parents 40:10 103:9
<b>Will pily</b> 56.17,16	87:19,23 88:1,2	objection 84:17	107:2 108:9 141:11	park 11:19,25 12:8
N	89:4 106:21 115:2	obtain 4:21	146:5	12:11 13:1,3,19
name 11:11,13 33:12	117:10 118:10	obtaining 8:24	oppose 118:7,9	14:9,13,17,18 15:24
40:18 46:8 57:14	119:1 122:5 128:20	obvious 90:15 118:9	opposed 35:25 36:22	16:7,24 17:2,14,17
62:8 71:15 72:12	129:4,11 146:15	137:15	38:24 39:11 76:10	17:20,23 18:1,7
78:6 102:2,4 106:6	149:15	obviously 36:10 93:2	88:16,23 98:24	20:1,2 21:11 28:1,7
113:18 114:16	neighborhoods 77:3	93:17 99:3 100:21	102:10	28:8 30:24,25 31:1
115:8 117:9,11,18	88:17,19	107:4 140:5	opposers 117:24	32:5,7 39:4 41:13
119:19 120:6	neighbors 76:21 79:9	occur 8:3	opposes 117:23	42:10 70:19 129:7
130:14 137:24	neither 39:19 40:1	occurs 38:8	opposing 32:7	133:16,19 135:15
138:1 147:15	87:5	October 20:21	opposition 23:3	135:23 147:6,6,9
names 19:23 49:25	networking 128:20	129:25 136:10,14	138:19,20	parking 150:9
57:17 58:20 59:23	never 20:25 43:12	140:10,14	Orange 78:13,16	parks 14:14 20:9
60:7 70:16 78:2	49:12,21 51:7 76:9	offered 21:12 51:19	80:23 81:1,10	24:18
121:20	77:20,20 122:22	office 2:8,16 8:19	order 10:14 25:15	part 39:23 52:14
narrow 123:18	137:8 138:22	9:12 12:17,18	88:8 105:7 144:23	61:23 84:23,24
nation 147:16,17	150:14	24:18,23 51:7	145:4	90:7 92:11,11
national 4:24 6:20	new 41:24	88:20 113:6 140:13	ordinance 86:25	93:24 94:23 96:11
nationally 105:3	newspaper 16:23	149:10	ordinarily 54:4	108:16,17,17 109:5
Natson 57:12,13,15	127:13,14	official 110:22 115:12	organization 138:24	128:5,13 141:25
57:21 58:1,8	nice 37:16 87:22	officials 2:3 79:14	<b>Oriel</b> 63:14	participate 3:10
147:13,15	114:23 146:10,12	111:5,7 137:7	original 143:5,6	particular 43:24 44:5
Natural 5:10	night 45:17 103:16	Oh 97:8	Otis 118:24,25	44:13 71:20 87:2
naturally 102:17	117:2,25	oil 8:2 24:21	ought 77:13 105:5,5	95:1 102:25 107:6
Navy 112:21,22	nightmare 68:6 76:9	okay 2:11 14:7 16:11	122:10	125:11 149:15
near 4:17 25:16	Nile 102:18	17:6 19:5 40:4	outcome 151:15	particularly 26:24
40:19 55:23 81:10	nine 53:14,17 102:11	46:18 50:18 54:5	outcry 138:22	93:19 100:16
necessarily 144:10	nobody's 116:7	68:2 79:9,23 80:2	outraged 77:24	parties 143:15 151:14
necessary 11:4 29:15	noise 18:15 55:20	94:18 97:8 124:21	Outreach 117:20	parts 12:23 119:3
113:12	64:5	144:22 149:5	outside 23:16 48:8	party 128:13 142:9
need 16:14 25:16	noises 64:4	150:19	99:19	142:20
30:25 31:1,13 34:2	non 44:3	old 60:17 116:2	overcharged 73:4	pass 28:18,24 77:15
42:8,16,20 43:13	normal 98:13	older 19:2,3	overflowing 113:25	130:3 138:18
44:24 45:9 46:4	north 5:5,13 45:9	oldest 149:18	overflows 44:3	passing 18:11 73:8
52:4 56:7 61:16	72:20 91:22 92:15	once 12:6 16:8 22:5	112:24	pastor 72:8 75:1,2,2
62:15 77:1 78:21	127:4,14	36:25 38:6,8 48:6	overloading 139:9	82:13,21 86:12
83:24,25 84:3	north/south 18:20,21	80:7 125:6 130:6	overlooked 2:10	117:19 118:4
86:20 87:15 89:9	Notary 151:7,22	140:15,25 142:6,18	override 80:7 148:19	121:11,23 122:16
89:23 105:2 108:6	noted 50:15	ones 44:18 71:3	overseeing 129:9	138:2
111:3 113:9 115:10	notice 22:12 34:8	ongoing 94:24	owned 150:1	pastors 90:7
116:20 123:24	47:25 48:4,5 85:11	on-site 55:8	owner 38:3	Patricia 115:7,8
127:5,6 128:20	86:8,17	open 10:19 13:22	owner's 38:7	Paul 88:9,10
129:10 133:2	noticed 54:20	17:4,12 101:13,25	owns 5:18 54:4	Paula 40:16,17,18
139:20,23 140:12	notification 86:6,7	134:23	112:13 138:15	41:1,5 126:8 127:2
141:12 143:24	notified 48:25 131:24	open-air 13:4	oxygen 8:1	128:4 135:2 148:24
144:2,13 145:16	141:9	operate 52:5 97:2	P	pavilion 12:2 13:4,22
146:10	notify 86:10 142:19	operated 55:20		17:12
needs 19:5 42:13	notifying 86:24 87:5	operation 2:21 6:7,13	page 34:3,4 59:19,20	pay 12:3 56:16 73:19
L	L	1	1	



· · · · · · · · · · · · · · · · · · ·	T	·		
75:4,5,10 77:8,13	59:17,20 63:19	pits 17:14,20 78:10	34:20 35:1,10,16,17	primary 7:3 95:11
77:14 104:13 129:8	65:14 71:8 91:14	78:15 79:9 80:23	35:19 39:5,8 55:8	PrimeTime 76:7
pays 104:13	91:25 92:16,16	81:1	62:12 100:18 122:1	prior 8:25 9:5 10:23
peace 105:11 148:5	93:12 98:16 105:22	place 21:6,11 22:6	135:19	91:14 123:11
people 10:9 15:23	108:19,22 109:1,2	29:8 30:12 56:4	ponds 7:7	priorities 110:7
22:14 31:17 33:5,6	123:12 128:13	58:4 66:11,23	poor 118:16	priority 108:3
43:25 46:13 47:7	129:6 130:4 131:11	71:21 82:23 88:24	popular 147:20	probably 20:19 51:23
47:23 48:3,8 49:24	131:15,18 132:11	104:4 117:25 118:2	population 86:19	51:24 76:17 138:5
51:1 56:19 57:18	132:14 133:6,10,13	118:19 123:11	port 6:6 29:5	problem 29:23 31:14
58:10 64:18,20	137:10,14,16	placed 17:11 20:2	portion 5:8,15 69:19	43:2,5,8 44:18 47:7
71:1 73:18 74:1	139:15 140:24	26:4	position 20:12 144:13	66:17 79:13 113:2
78:1,9 80:1 81:5	141:2,3,14,15,20,24	places 116:4 126:25	positions 4:2	113:23 114:25
82:4,21 83:9,10,20	142:2,4,6,24 143:3	127:23	possibility 54:13	problems 42:7 64:19
83:21 85:1,4,4	143:12,19,20,20	plain 33:8 147:8,8	possible 10:11 57:17	64:20 72:3 79:6
86:10,20 88:13,25	144:6,11,12,15,15	plan 7:20 12:24 34:9	possibly 138:25 139:1	103:2 108:24
89:2 90:15 93:23	145:9,11,13,13	planning 16:21 17:1	potential 33:18	113:24
95:15,25 96:14	permits 2:15,24 3:1	21:17 22:4 28:2,4	110:15	proceeding 115:13
98:7 102:1 105:4	3:11,18 4:7 8:25	41:10,25 46:3 52:5	potentially 142:8	proceedings 151:9
105:19 106:3,15	16:13 109:17,19	57:18 58:3,10,20,21	Potts 60:23,24,25	process 21:6 25:13
107:5,7,15 110:16	144:8	61:5,15 79:18 80:7	power 111:5 125:23	37:1 39:23 56:3
112:25 113:10,14	permitted 47:10	80:11 84:25 86:16	practically 46:9	59:3,3 84:23,24
113:14,20 115:14	108:23	87:3 93:20	practices 7:22	85:5,10,17 92:17
116:22 117:20	permitting 2:25 21:6	plans 11:23 13:3	Praise 38:23	94:24 106:1 128:6
119:11 122:3,10	24:2 41:8 108:16	planted 6:13	pray 63:4 113:20	128:14 131:12
126:12 130:17,23	108:18 111:1 112:2	plate 89:24	116:20 118:18	132:4 134:21 141:5
132:5 133:18 138:8	115:14 128:6	play 39:2 79:2 102:16	139:17 147:3,3	142:18,22 143:16
139:19 146:15,18	134:21	played 116:5	148:10	145:8 146:4 148:15
147:2,17,25 148:16	person 20:6 23:9	playground 17:18	<b>Prayer</b> 117:20	produce 75:22
150:1	39:16 69:12 128:21	playing 103:15	praying 113:14,14	produced 37:2 75:17
people's 42:24 54:8	128:23 129:3,10	plead 104:9	147:1	profit 56:20
62:16,19 148:7	personal 151:10	please 11:7 30:21	preach 147:23	program 110:20
150:13	personally 74:22	31:18 32:7,11	precipitate 34:19	127:7
percent 102:9,11,12	117:10	33:14,19 39:25	predicament 105:15	progress 19:4
102:12,14	personnel 127:10	58:15 88:5 100:23	prepare 143:18	project 4:16,16 8:14
performance 6:15	person's 117:9	102:2 115:1 119:10	prepared 40:19	9:8 14:21 18:25
13:7	perspective 102:6	119:12 120:6	113:10	19:7 20:16 29:14
perimeters 97:23	pertinent 44:4 50:9	130:14 135:22	prescribe 3:17	30:22,23 37:25
period 22:9,10,13	PH 8:2 44:9 68:1	146:14,19 150:6	presence 122:15	38:21 39:2 41:8,20
23:18 51:17 65:6	phase 29:12	pleased 62:17,24	present 28:1 35:8	41:22 42:4,5,19,20
134:17 135:4	Phil 1:17 3:7 101:16	pleasing 63:7	69:4 83:12 132:3	47:9 54:17 55:21
permission 87:15	107:21 124:10,23	podium 88:6	137:14 141:11	56:12,15 68:23
89:5,7 121:22	126:15 127:17	point 14:18 16:15	149:14	71:21,24 74:12
permit 2:19,20 3:14	phone 127:12	38:5 89:14 98:12	presentation 4:8	75:20 91:15 93:6
3:14,21,22,23,25	picnic 13:21 39:3,4	122:3 129:21	12:21 141:23	94:4 100:16,23,25
4:3,13,22,23,25	picture 21:14	145:14	presented 8:21 11:1,6	101:5 102:5 103:6
5:20 6:14,19,21,21	pipe 75:16	pointed 85:3	12:13,24 13:12,15	103:8 107:6,8,16
7:5,18,23 8:13,17	piped 7:11	points 133:9	15:11 41:16 59:8,9	109:5,15,23 113:12
8:22,22,23 9:4,5,7	pipes 119:23	poisoning 112:20	59:10 112:2 142:17	113:17 114:10
9:14,20 10:24 11:2	pit 1:3 2:22 4:19	polite 44:4	president 104:23	128:21,23,24 129:6
22:1 24:14 31:19	19:23 28:11,15,18	politician 122:15	137:22 147:20	130:1,2 133:3
33:15,19,24 34:2	36:25 39:9,20,21	pollutant 4:24 6:20	presidential 147:19 pretrial 142:21 143:2	135:18 136:13 138:22 148:20
35:8 41:13,15	41:17 42:18 54:7	pollutants 34:17,19		
42:14,15 43:6,20	54:11 55:5,22,23	45:1 54:25	prevail 148:4	150:8,8,12 projects 43:20 76:1
44:24 45:8 48:19	56:8,21 57:2 58:11	polluted 45:10	prevent 3:18	
48:19,21,22 49:8,10		pollution 2:16 4:6	preventative 103:10 prevention 7:20	138:14,18
50:1,23 51:13,21,23		7:20 64:6,9		project's 98:1
52:1,15,21 54:21,22	81:19 115:2 118:16	pond 7:11,25 17:16	previously 98:24	promise 52:2 97:24 123:25
56:13 57:5,20,22	120:10,21 122:1	18:4 19:22 32:5,7	price 125:2 primarily 6:5 95:9	promises 56:8
58:22,23 59:10,15	146:13,17 147:10	32:23 34:14,16,18	primarity 0.5 95.9	Promuses 20.0

		• ·····			I 460 /
	proper 56:12 91:12	64:22 66:4,9,12	R	receiving 4:9 5:11	remarks 49:6,7
1	91:17,21 92:15	67:24 70:18 73:22	racism 138:13	134:16	remember 10:25
11	properly 41:21 47:14	78:15 87:13,16,17	racist 149:2	recess 103:12	69:15 125:1 139:2
	properties 88:22	87:21 88:15 89:4	radio 127:13	reclaim 6:10 42:9	remembered 122:18
	property 5:3,9,11,13	89:14,15 92:25	railroad 30:3	reclaimed 5:24	144:5
	5:15 6:6 7:8 12:1,6	103:7 113:25 115:1	rain 44:2 62:1 66:22	reclamation 6:16,18	remove 17:23 18:2
	20:15 33:13 38:7	115:10 116:2	67:1 70:3	9:11	reopen 27:3
	38:14 42:9 54:4,6,8	119:23 120:10	rained 69:16	recognize 2:4,11 10:7	repair 128:22
	58:14,16 69:20,22	132:5 146:13	rainfall 6:24 55:9	recognizes 108:5	repaired 121:6
	72:15 73:16 74:10	putting 29:6 66:25	rains 45:25	recommendation	repeat 35:5 113:21
	82:4 83:16 84:6	78:22 81:4 89:19	raise 35:8 82:17	9:19 10:24 132:11	replace 120:19
	88:19 103:19	146:17	149:24	132:13	reply 133:23
	138:16 150:13	<b>p.m</b> 1:10	raised 67:8 115:25	recommending 146:3	report 8:5 58:3
F	proponent 39:19 40:1		116:7 118:11	reconsider 58:13	105:19
	68:22	Q	raises 34:10	reconsideration	reported 1:23 8:4
	propose 87:21	qualified 88:1	ran 117:1	21:13 23:6	151:9
F	proposed 2:18,24	qualifies 50:17	range 150:2	record 10:25 23:3	reporter 11:6 40:24
	4:15,16 5:4 7:11,18	quality 1:1,15 2:18	rate 8:5 102:10,12,13	39:25 48:24 54:15	59:7 106:12 140:7
	8:7,11 9:8,10 15:12	3:13 4:23 8:21 9:20	rates 20:13	59:6 83:12 86:13	151:7,19,20,21
	27:25 28:11 38:21	15:1 24:20,24 34:8	rational 34:15	88:8 92:11,12	REPORTER'S 151:5
	39:13 46:21 49:1 54:7,11 55:5	39:19 43:4 44:7	rats 56:4	93:17,24 115:12	represent 49:4 53:7
	proposes 6:2,10	49:2 53:4 54:10	reach 118:15	133:6,7 140:6,15 141:17 143:10	82:14 83:21 84:4
	proposing 15:7 18:24	55:16,17,18 56:6 67:21 68:1 69:3	read 11:21 16:24	146:2	111:9 150:4
	protect 36:8 94:21	90:16 92:18 93:16	50:24 51:24 60:8	recorded 11:5	representative 2:5,8 12:16 25:6 27:20
	129:4	94:15 95:9,10,12,22	63:4 95:20 137:3,8	recreation 45:4 96:8	27:22 49:3 50:15
n	protected 33:14	96:5,7 98:1,11	137:15	redirected 15:2	130:18 134:5
	protection 3:17 55:10	99:13,13,25 100:24	reading 20:18	reduced 36:10	141:21 143:23
"	63:18 65:21 66:5	102:8 110:13 122:2	reads 69:1 137:17	reduction 9:9	144:16,21 145:2,15
l n	oroud 127:20	122:10 123:5,19	readvertized 41:23 ready 2:14 10:8	referred 4:18	145:20
	oroven 70:21	140:21 149:7	73:10	reflect 32:6	representatives 12:14
	orovide 12:2 13:6	quantity 95:14	real 73:17 76:14	refused 41:15	76:12 134:4 141:7
1	49:23 95:17 129:3	quasi-courtroom	79:13 89:16,24	regarding 4:13,15	represented 138:8
	134:8,14	142:16	101:17 111:14	9:3,14 95:13 96:17	representing 1:15 2:8
p	rovided 93:25	question 26:9,12	126:21,25	121:2,5 142:17	83:25,25 84:5
	115:18	33:22 35:1,22	reality 16:13	regardless 56:8	138:25
	rovides 51:9	36:16 69:18 70:2,6	really 41:20 44:4	120:12	represents 27:1 106:8
p	roviding 49:24	70:14,17 71:25	45:15 46:11 59:13	regards 2:18 50:7	reptiles 56:5
	140:24	72:13 75:9,25 78:9	82:3,25 86:11	59:17	reputation 19:4
P	ublic 1:5 4:13 22:23	83:13,15 84:5	87:18 89:10,21	registered 10:14	request 91:13,22
	39:24 42:3 47:5	87:18 90:18,24	114:4,7 130:23	151:20	92:16 100:14 143:9
	56:11,11 93:24	91:18,20 92:5,22	133:2 137:11	registration 10:16	144:14 145:10,14
	109:24 131:5,9	93:10 96:11 98:14	146:25	regular 129:12	145:16 150:6
_	151:7,22	103:6 106:9 107:16	<b>REALTIME 151:21</b>	131:20	requested 9:3,15
	ublic's 59:5	109:10 120:3,11	reapplication 109:1	regulates 6:22	39:23 142:19
	ull 77:5	121:5 123:23 125:14	reared 104:5	regulation 69:8	143:25
	ulling 120:22,24 ump 54:17	questions 13:7 15:14	reason 21:12 26:19	regulations 39:22 55:14 57:6	requests 57:15 142:9 142:14
	umped 7:1 127:16	15:16 47:11,19	30:17 35:12 70:2	regulatory 96:13,16	require 6:14 42:11
	umps 37:21	88:5 90:13,13	71:24 85:22 99:9	96:20,24 100:6	57:5 91:9 92:6 96:4
	urpose 3:2,15 4:12	123:21 137:15	141:25	125:19	121:3 128:25
1	9:13 59:4,13 93:11	quick 101:17 111:14	reasons 14:7 133:2	reiterate 59:2	required 5:1 6:19
	121:17 134:16	quickly 109:18	rebuttal 142:25	reject 14:4	8:14 104:8
b	ursued 76:5	129:20	receive 2:23 9:14 10:8,17 85:18	related 2:24 103:2	requirement 91:5
	urview 93:15	quite 78:11 86:23	110:1 140:8	151:13	requirements 100:11
	ut 13:19,20 15:7	137:12	received 9:16,17	release 3:18	requires 5:20 7:19,24
1	18:7 28:15 30:19	quote 12:10 105:10	20:25 140:12,13	released 6:17	research 69:7
	31:13 37:7 45:1	149:10	receives 108:19	rely 109:24	resident 71:16 119:20
	46:13 53:2 61:19			remain 13:5	residential 14:9

15:18         25:29         sodi 95:219         sofie 45:23,4 96:9         sofie 45:24         so					
37:17 42:23 43:15         73:5,72:23 74:18         safe 45:2,3,3,4 96:9         55:8         ssfer 14:8         ssfer 14:8 17:21           46:13 50:22 52:4         79:19 80:22,24         ssfer 14:8 17:21         ssfer 14:8 17:22         ssfer 14:8 17:21         ssfer 14:8 17:22         ssfer 14:8 17:22         ssfer 14:8 17:21         ssfer 14:8 17:22         ssfer 14:8 17:22         ssfer 14:8 17:22         ssfer 14:8 17:22         ssfer 14:8 17:21         ssfer 14:22         ssfer 14:21         ssfer 14:21 <td>15:18 28:22 29:18</td> <td>65:19 71:18 72:25</td> <td>sadly 52:19</td> <td>sediment 7:4.8.11</td> <td>short 22:10 101:23</td>	15:18 28:22 29:18	65:19 71:18 72:25	sadly 52:19	sediment 7:4.8.11	short 22:10 101:23
46:13 50:22 52:4         79:19 80:2,24         150:5         safegurat 60:3         safegurat 60:3<					
65:16 78:11 81:3       81:4 82:16 83:20       safety 148 17:21       safety 148 17:21 <td< td=""><td></td><td></td><td></td><td></td><td></td></td<>					
residents 14:19 25:16         84:13 103:18,20         safety 14:8 17:21         sediments 67:9:12         showing 37:11 42:17           71:22 79:7 85:18         112:20 114:1         18:10 23:18 38:24         sediments 67:9:12         showing 37:11 42:17           128:15,18         116:11 119:8 120:9         50:21 60:39:522         46:15 51:20 61:21         showing 37:11 42:17           resoundig 19:21         138:10 145:11         135:20         113:4 115:4,114         side 71:68:16           7espont 10:23         92:24 10:23 91:11,19         sis24 10:02:4 11:7         side 42:15 12:20         side 42:15 12:20         side 42:15 12:20         side 42:15 12:20         side 42:15 11:22         side 42:15 12:20         significant 54:16					
32.15 58.7 56.2         104.20 109.11,12         18:10 33:18 38.24         112.24         showing 27.11 42:17           123.15 18         116:11 119.8 120.9         306,12 55.25         60:21 60:3.95:22         46:15 51:20 61:22         showing 27.11 42:17           resounding 19:21         138:10 129:23         96:17 97:16 98:1         113:41 115:4,14         sike 51:12         sike 10:4:20 109.2           122:24 109:17,22         149:24         138:10 145:11         135:20         sake 50:18         salinty 35:3         seeing 2:10 150:20         sike 14:12         sike 51:12         sike 51:12         sike 51:12         sike 55:12         sike 14:12         sidewalke 55:12         sidewalke		r			
$\begin{array}{c c c c c c c c c c c c c c c c c c c $		-			
128:15,18       116:11 119:8 120:9       60:21 69:3 95:22       46:15 51:20 61:22       shown 33:25         resounded 14:4       128:10 129:23       96:17 97:16 98:1       10:44:10 20:23       10:42:10 129:23         resources 24:19,22       149:24       138:10 145:11       135:20       10:44:10 46:10       67:31 35:13 142:12         respert 85:13 148:1       90:23 91:11,19       salary 104:13       seek 46:11       seek 47:3       sides 55:12         response 70:25       99:15,21 100:2,13       sampled 7:25       sampled 7:25       sampled 7:25       simple 37:20 12:19       significant 54:16         responsibility 68:23       risk 2.9 18:10       save 67:16       save 67:16       save 67:16       sing 2:5       simple 37:8 90:12,13         responsibility 68:23       risk 2.9 18:10       save 67:16       save 67:16       sing 2:5       sing 63:8 90:12,13         responsibility 68:23       risk 2.9 18:10       save 67:16       save 67:16       sing 63:4 90:17,42       sing 63:4 90:12,13         responsibility 68:23       risk 2.9 18:10       save 67:16       sing 63:4 90:12,13       sing 63:4 90:12,13         responsibility 68:23       risk 2.9 18:10       save 67:16       save 67:16       sing 63:4 90:12,13         responsibility 68:23       risk 2.9 18:10       save 67:16		-			
resound 144         120:9:125:6,22.24         95:23.24,24 96:10         62:14:104:23:105:2         hering 55:1           resounding 19:21         138:10:145:11         138:10:145:11         138:10:145:11         138:10:145:11         138:10:145:11         138:10:145:11         138:10:145:11         138:10:145:11         138:10:145:11         138:10:145:11         138:10:15:14:14:146:10         67:3:135:13:14:2:9           127:16         Rip 27:14;19:09:0;10         salary 10:41:3         salary 10:41:3         salary 10:41:3         seeing 2:10:10:2:0         side 46:11         138:10:12:2         side 46:11         138:10:12:2         side 46:11         side 62:16:2:4         seeing 2:10:10:2:0         side 31:16:2:2         side 31:16:2:2         side 31:16:2:2         side 31:16:2:1         side 31:16:2:1         side 46:11         <					
resounded 14:4         128:10 129:23         96:17 97:16 98:1         108:4 109:24 111.7         itcker 146:18           resounces 24:19,22         149:24         133:10 145:11         135:20         113:4 115:14:14:6:10         67:3 135:13 142:9           sz2222 41 09:17,22         149:24         139:10 145:11         135:20         113:4 115:14:14:6:10         67:3 135:13 142:9           respont 110:23         197:14,12 99:09:10         salari 19:33         seek 46:11         sides 55:12           respont 110:23         90:13 97:13,7         74:9         seek 46:12         significant 54:16           respons 20:25         99:15,21 10:02,13         sampled 7:25         sampled 7:25         sampled 7:25           sampled 7:25         sat 63:02:24 10:44         sample 32:6         sample 32:6         sample 32:6           77:18 128:13,01,23         rod 18:20,21 28:24         save 67:16         senator 2:6 46:23,24         single 33:8 90:12,13           rest 28:16 38:20         29:5,8 30:2,11         61:3,3,4 90:15         senator 2:6 46:23,24         single 30:6 50:1         st7:25 S8:7,24           rest 28:16 38:20         29:16,20 20:24         10:11 11:6 118:14         14:5:13 37:14         senit 39:12 2:12:13:13 37:14         senit 39:12 2:12:13 37:14           rest 28:16 38:10:11:24         rod 18:20,21 28:24         rod 18		1			
resounding 19:21         138:10 145:11         135:20         1134:115.4,14         136:20           resources 24:19.22         146:11 148:3         sake 50:18         sale 50:18         sale 50:18           respect 85:13 148:1         respiratory 64:19,20         92:41;3,23 94:29         salunty 53:3         seen 49:21 51:22         146:11           respons 10:23         97:14,22 98:5,10,25         sampled 7:25         seen 49:21 51:22         146:11           respons 10:23         97:14,22 98:5,10,25         sampled 7:25         seeling 82:5         seeling 82:5           10:022 140:24         risk 59:12         sawe 67:16         seeling 82:5         significantly 54:8           responsible 69:8         risk 29:18:10         sawe 67:16         seen 49:21 31:42         sing 16:30:45:110:2           7:18 128:13,21,23         risk 29:18:10         sawe 67:16         seen 49:15 29:20         sing 16:30:45:10:2           responsible 69:8         risk 29:18:14         92:53:30:21         sawe 67:16         seen 49:15 29:22         sing 17:30:35:57:14;22           12:0:20         reads 43:16 52:17         road 8:20,21 28:24         saying 25:20:32:9         49:16,20:20:60:65         57:25 58:7,24           result 42:9 93:2         road 8:20,21 28:14         126:12:16:12:17         14:8:2         sein 11:16:61:18:4	·				-
resources 24:19.22         146:11         148:3         sake 50:18         118:14 146:10         67:3135:13 142:9           size 24 109:17,22         149:24         salar 190:13         salar 191:14         seeing 2:10 150:20         side x11:22					
respect 85:13 148:1         90:23 91:11,19         rabvation 65:5         sen 49:21 51:22         146:11           responsible 70:23         92:4,13,23 94:29         sampled 7:25         sampled 7:25         see 49:21 51:22         Sierra 54:39 127:7           136:24         97:14,22 98:5,10,25         sampled 7:25         sampled 7:25         see 49:21 147:18         significant 54:16           responsible 69:8         risk 29 18:10         save 87:16         sametor 2:6 46:23,24         simple 33:8 90:12,13           77:18 128:13,21,23         rask 71:6         save 67:16         save 67:16         sametor 2:6 46:23,24         simple 33:8 90:12,13           77:18 128:13,21,23         rask 71:6         save 67:16         save 67:16         save 67:16         simple 33:8 90:12,13           7est 28:16 38:20         road 18:20,21 28:24         save 67:16         save 67:16         save 67:16         simple 33:8 90:12,13           resting 56:4 117:4         120:20         110:11 116:6 118:4         76:12 85:10 87:9         98:13,14 105:10         send 49:15 59:22         88:11 47:3 80:15 57:14,22           resuing 12:24 130:5         122:15 121:5 128:14         144:24 147:25         senior 104:21         significant 14:12         significant 14:12         significant 14:12         significant 14:12         significant 14:12         significant 14:12         <				-	
respiratory 64:19.20         92:4,13,23 94:2.9         Sammie 72:10,11,12         52:22,24 128:19         Siters 54:3,9 127:7           7i:9         sampling 82:6         sampling 82:6         sampling 82:6         sampling 82:6         sampling 82:6         sampling 82:6         simple 33:8 90:12,13           68:24 93:18 94:25         risk 55:11         save 67:3         save 62:16,24         save 62:16,24         sampling 82:6         simple 33:8 90:12,13           77:18 128:13,21,23         RMR 1:23         save 62:16,24         save 62:16,24         sentary 66:20         simple 33:8 90:12,13           77:18 128:13,21,23         RMR 1:23         save 62:16,24         sentary 66:20         simple 33:8 90:12,13           76:20 118:8 150:14         52:18 79:9 81:14         98:13,14 105:10         sentary 66:20         simple 33:8 90:12,13           76:20 118:8 150:14         52:18 79:9 81:14         98:13,14 105:10         sentary 66:20         sentary 66:20           result 42:9 93:2         roads 43:16 52:17         126:12,16 127:1         134:51 43:24         139:13 87:19 98:9           results 129:24 130:5         51:21 21:15 128:14         98:13,14 105:10         sentary 66:5					1
respond 110:23         95:18 96:19 97:3,7         74:9         sampling 8:2,6         sampling 8:2,			2008-02		
16:2:4         97:14:22 98:5;10:25         sampled 7:25         sell 19:6 73:20 122:19         significantly 54:8           response 20:25         99:15;21 100:2;13         sampling 8:2,6         sat 63:20 82:24 104:6         sell 19:6 73:20 122:19         simple 33:8 90:12,13           responsibility 68:27         responsibility 68:27         responsibility 68:27         responsibility 68:27         sat 63:20 82:24 104:6         seminary 66:20         simple 33:8 90:12,13           responsibility 68:27         responsibility 68:27         responsibility 68:27         sat 63:20 82:24 104:6         seminary 66:20         simple 33:8 90:12,13           responsibility 68:28         responsibility 68:24         responsibility 68:25         saw 67:16         seminary 66:20         simple 30:45,110:2           129:3         road 18:20,21 28:24         saw 69:12 147:18         sense 71:6         sense 71:6         simple 30:45,110:2           resuits 129:24 10:5:1         25:18 79:9 81:14         98:13,14 105:10         sense 81:6 96:5         sense 91:6 90:1         sense 91:10 1					-
response 20:25         99:15.21 100:2,13         sampling 8:2,6         149:22         silt 7:21           responsibility 68:23         risse 57:3         sad 6:2,3 120:22,23         selling 82:5         selling 82:6         selling 82:6         selling 82:6         selling 82:6         selling 82:5         selling 82:5         selling 82:5         selling 82:6         selling 82:1         selling 82:			sampled 7:25		
110:22 140:24         ripple 13:24         sand 6:2,3 120:22,23         selling 82:5         simple 33:8 90:12,13           68:24 93:18 94:25         risk 2:9 18:10         risk 2:9 18:10         save 67:16         Seminary 66:20         simple 33:8 90:12,13           77:18 128:13,21,23         RMR 1:23         save 67:16         Seminary 66:20         simple 30:90:12,13           77:18 128:13,21,23         RMR 1:23         save 67:16         Seminary 66:20         simple 30:90:12,13           77:18 128:150:14         29:5,8 30:2,11         saved 62:16,24         senato 2:6 46:23,24         simple 30:40:5         simple 30:40:45         simple 30:40:45         simple 30:4:51         simple 30:40:45         simple 30:40:45         simple 30:40:45         simple 30:40:45         simple 30:40:45         senato 2:6 46:23,24         simple 30:40:45         senato 2:6 46:23,24         simple 30:45:14,22         senato 2:6 46:23,24         simple 30:45:14,22         senato 2:6 46:23,24         simple 30:45:14,22         senato 2:6 46:12,23         sit 14:22         sit 2:4:24         senato 2:6 46:12         senato 2:6 40:15:10         senato 2:6 40:16:10:12         senato 2:6 40:16:10:12         senato 2:6 40:16:10:12         senato 2:6 40:12         senato 2:					- •
responsibility 68:23         riss 67:3 risk 2:9 18:10         sat 63:20 82:24 104:6 save 87:16         Seminary 66:20 save 87:16         January 76:20         January 76:20         January 78:30:5           77:18 128:13,21,23 rest 28:16 38:20         RMR 1:23 read 18:20,21 28:24         save 402:16,624         senator 2:6 46:23,24         simply 100:14           76:20 118:8 150:14         29:5,8 30:2,11         save 40:16,20 50:6 60:5         s5:21,23 134:6         68:19 74:3 81:14           76:20 118:8 150:14         52:18 79:9 81:14         98:13,14 105:10         send 49:15 59:22         84:11 85:13 87:6           result 42:9 93:2         roads 43:16 52:17         126:12,16 127:1         134:5 143:24         109:8,14 112:3           result 12:24 130:5         128:16,22 135:17         128:16,22 41 40:4:5 57:4         says 11:22 16:24         sentiment 77:24         134:25 136:4,18           7everend 46:18 63:12         Roman 12:14         30:14 40:4; 557:4         serious 39:10 04:38         147:11 148:21           85:12 87.7,12,24         139:22 147:2         scenario 70:4         serious 39:10 04:38         144:24 139:4           81:13 90:3,6         148:13         school 11:11 24:10         serious 39:10 04:38         129:3,9           104:21 105:2,25         54:3 57:8 17:7         136:2,24 256:0:19         set 31:24 54:24         139:23           1	· · ·				
68:24 93:18 94:25 responsible 69:8         risk 25:9 18:10 risk 95:21         save 87:16 save 62:16,24 save 62:16,24 save 49:21 47:18 save 49:12 147:18 save 49:12 147:18 sscend 49:15 59:22 seriot 111:11:16:6 118:4 result 12:9:24 130:5 128:16,22 135:17 results 129:24 130:5 128:16,22 135:17 results 129:24 130:5 128:16,22 135:17 seriot 128:16,22 135:17 results 129:24 130:5 128:16,22 135:17 seriot 128:16,22 135:17 seriot 128:16,22 135:17 results 129:24 130:5 128:16,22 135:17 results 129:24 130:5 128:16,22 135:17 seriot 128:16,22 135:17 seriot 138:16 48:12 reverend 46:18 63:12 63:13,14 70:9,11 s35:18 37:4 s5:12 87:7,12,24 s5:12 87:7,12,24 s5:2,12 13:27,12 serve 138:17 serve 138:17 serve 138:17 serve 23:8,9 51:9,14 sitting 63:19 65:21 serve 138:17 serve 23:8,9 51:9,14 sitting 63:19 65:21 sitting 63:19 65:21 sitting 63:19 65:21 sitting 63:19 65:21 sitting 63:19 65:21 sitting 63:11 92:3 serve 138:17 serve 138:13 sitting 63:19 65:21 sitting 63:11 40:12 sitting 63:19 65:13 sitting 63:13 sitting 63:14 sitting 63:14 sitting 63:14 sitting 63:14 sitting 63:14 sitting 63:14 sitting 63:14 sitting 63:13 sitting 53:14:9 sitting 53:14:9 sitting 53:14:9 s					
$\begin{array}{ c c c c c c c c c c c c c c c c c c c$					
77:18       128:13,21,23       RMR       1:23       saw 49:12       147:18       47:2       48:1,12,23       siz 7:8       30:5       57:14,22         129:3       rest 28:16       38:20       76:20       118:8       150:14       52:18       79:9       81:14       98:13,14       105:10       85:21,22       134:6       68:19       76:38       86:19       76:38       81:14       86:19       76:38       81:14       86:19       76:38       81:14       86:19       76:38       81:14       86:19       76:38       86:19       76:38       81:14       86:19       76:38       86:19       76:38       81:14       81:14       81:14       106:10       rest 42:9       93:2       roads       83:16       76:18       86:19       76:38       86:19       76:38       86:19       76:38       86:19       76:38       86:19       76:38       86:11       123:21		1			
129:3       road 18:20,21 28:24       saying 25:20 32:9       49:16,20 50:6 60:5       57:25 58:7,24         rest 28:16 38:20       29:5,8 30:2,11       39:13,3,4 90:15       81:31,4 105:10       81:14,1105:10         resting 56:4 117:4       120:20       road 43:16 52:17       126:12,16 127:11       134:12 147:25       send 49:15 59:22       94:8,13 87:6         result 42:9 93:2       road 43:16 52:17       126:12,16 127:11       134:12 147:25       senior 104:21       118:20,23 121:8         result 329:24 130:5       128:16,22 135:17       rol 6:4       76:13 85:10 87:9       94:8,13 97:19 98:9         141:15       room 58:19 69:12       room 58:19 69:12       sort 40:4,5 57:4       September 1:10 15:9       134:22 136:4,18         85:12 87,7,12,24       139:22 147:2       scared 116:10,12       serious 9:10 43:8       sit 65:7:10 15:12         88:13 90:3,6       148:13       scheduled 131:20       service 23:8,9 51:9,14       sit 65:21         121:21 133:7,12       117:23       school 1:11 14:10       service 23:8,9 51:9,14       sit 38:20 39:1 139:3         14:12       ros 29:20 53:25 54:1       school 1:11 14:10       service 23:8,9 51:9,14       sit 38:20 39:1 139:3         122:21 133:7,12       117:23       Si:24:25 60:19       settil 24:24:25       sit 41:24:16,57					
rest 28:16 38:20       29:5,8 30:2,11       51:3,3,4 90:15       85:21,23 134:6       68:19 74:3 81:14         76:20 118:8 150:14       52:18 79:9 81:14       120:20       76:13 85:10 87:9       94:8,13 97:19 98:9         result 22:9 3:2       roads 43:16 52:17       110:11 116:6 118:4       76:13 85:10 87:9       94:8,13 97:19 98:9         result 12:9:24 130:5       128:16,22 135:17       roads 43:16 52:17       126:12,16 127:1       senior 104:21       118:20,23 121:8         result 12:9:24 130:5       role 16:4       says 11:22 16:24       senior 104:21       118:20,23 121:8         reverend 46:18 63:12       Roman 121:14       30:14 40:4,5 57:4       senior 104:21       sti 104:11 107:2         82:8,10 83:6 84:12       room 58:19 69:12       59:20 121:14       151:23       sti 104:11 107:2         82:8,10 80:36 84:12       root 61:19       scheduled 131:20       service 23:8,9 51:9,14       sit 66:7 7:10 15:12         16:13 118:24,25       rose 117:17,18       55:24,25 60:19       setting 142:16 64:3       sit 39:0.3,91:1 139:3         124:21 133:7,12       117:23       school 13:10 2:116:8       setting 142:16 57:10 5:15       siz 64:17         reviewed 8:18       130:15,16       65:22 73:7 102:79       setting 142:16 57:16       siz 56:6         reviewed 18:12       roates 127:19		road 18:20,21 28:24			
$\begin{array}{ c c c c c c c c c c c c c c c c c c c$					· · ·
$\begin{array}{ c c c c c c c c c c c c c c c c c c c$					
$\begin{array}{ c c c c c c c c c c c c c c c c c c c$					
$\begin{array}{ c c c c c c c c c c c c c c c c c c c$		roads 43:16 52:17			
$\begin{array}{ c c c c c c c c c c c c c c c c c c c$	resulting 11:24			senior 104:21	
$\begin{array}{ c c c c c c c c c c c c c c c c c c c$		128:16,22 135:17	148:8	sense 81:6 96:5	
63:13,14 70:9,11         room 58:19 69:12         59:20 121:14         151:23         sit 104:11 107:2           82:8,10 83:6 84:12         135:13 137:4         126:24 139:4         serious 39:10 43:8         124:24 139:4           85:12 87:7,12,24         139:22 147:2         scared 116:10,12         79:13 105:20         sit 6:5 7:10 15:12           88:13 90:3,6         148:13         scared 116:10,12         79:13 105:20         sit 6:5 7:10 15:12           104:22 105:2,25         root 61:19         scheduled 131:20         service 23:8,9 51:9,14         sitting 63:19 65:21           124:2         rose 29:20 53:25 54:1         school 1:11 14:10         service 20:22 21:1         sitting 63:19 65:21           121:21 133:7,12         117:23         33:15 51:4,6,6,8         setting 142:16         six 5: 14:9 28:22           142:24         Rosie 117:17,18         65:22 73:7 102:7,9         settle 67:12         six-foot 15:15           reviewig 91:7         rotate 127:23         102:13 103:2 116:8         settle 67:12         siz 44:17 35:13,313           reviewig 91:7         rotate 127:19         schools 33:16 37:17         settle 67:11,13,15         siz 44:17 35:13,313           reviewig 91:7         rotate 127:23         scope 123:18         scip 17:2         siz 60 32:13 38:20 39:7           140:16         ro	141:15	-	says 11:22 16:24	sentiment 77:24	
82:8,10 83:6 84:12       135:13 137:4       126:24 139:4       serious 39:10 43:8       124:24 139:4         85:12 87:7,12,24       139:22 147:2       scared 116:10,12       79:13 105:20       site 6:5 7:10 15:12         88:13 90:3,6       148:13       scenario 70:4       seriously 137:11       129:3,9         104:22 105:2,25       root 61:19       scheduled 131:20       service 23:8,9 51:9,14       sits 38:20 39:1 139:3         116:13 118:24,25       Rosalyn 30:9 116:2       rose 29:20 53:25 54:1       school 1:11 14:10       service 20:22 21:1       66:1,7 113:20         121:21 133:7,12       117:23       33:15 51:4,6,6,8       set 31:24 54:21       six 35: 14:9 28:22         142:24       Rosie 117:17,18       55:24,25 60:19       setting 142:16       52:6,6         reviewing 91:7       rotates 127:19       schools 33:16 37:17       settle 67:12       six-foot 15:15         140:16       rotates 127:19       schools 33:16 37:17       settles 67:11,13,15       size 34:17 35:1,3,13         reviewed 8:18       130:15,16       65:12       scope 123:18       scripture 121:14       settle 67:12       six-foot 15:15         140:16       rotates 127:19       schools 33:16 37:17       settling 35:1 64:23,23       55:6       55:6         rerequest 144:11       rule 139:3	reverend 46:18 63:12	Roman 121:14	30:14 40:4,5 57:4	September 1:10 15:9	147:14 148:21
85:12 87:7,12,24       139:22 147:2       scared 116:10,12       79:13 105:20       site 6:5 7:10 15:12         88:13 90:3,6       148:13       scenario 70:4       seriously 137:11       129:3,9         104:22 105:2,25       root 61:19       scheduled 131:20       service 23:8,9 51:9,14       siting 63:19 65:21         124:2       rose 29:20 53:25 54:1       school 1:11 14:10       service 20:22 21:1       66:1,7 113:20         121:21 133:7,12       117:23       33:15 51:4,6,6,8       set 31:24 54:21       six 3:5 14:9 28:22         142:24       Rosie 117:17,18       55:24,25 60:19       setting 142:16       52:6,6         reviewed 8:18       130:15,16       65:27 37:102:7,9       setting 142:16       six-feet 15:6         reviewed 8:18       130:15,16       rotes 127:19       school 3:16 37:17       settle 67:12       six-feet 15:6         reviewed 9:11       routes 42:16,17       81:5 102:10       settle 67:12       size 34:17 35:1,3,13         reviewed 9:11       routes 42:16,17       81:5 102:10       settle 67:11       size 34:17 35:1,3,13         reviewed 144:11       rule 39:22       scope 123:18       scipture 121:14       sever 03:23,2,24 49:22       slap 56:11         ridio 128:12       sile 77:3       120:18,23       second 55:3       sewage 44:2 1	63:13,14 70:9,11	room 58:19 69:12		-	sit 104:11 107:2
88:13 90:3,6       148:13       scenario 70:4       seriously 137:11       129:3,9         104:22 105:2,25       root 61:19       scheduled 131:20       service 23:8,9 51:9,14       sitting 63:19 65:21         124:2       rose 29:20 53:25 54:1       school 1:11 14:10       service 23:8,9 51:9,14       sitting 63:19 65:21         124:2       rose 117:17,18       132:1,3 28:18,23       21:10 51:10 64:7       situation 110:12         122:24       Rosie 117:17,18       55:24,25 60:19       setting 142:16       52:6,6         reviewed 8:18       130:15,16       65:22 73:7 102:7,9       settle 7:9 67:16       six-feet 15:6         revised 9:11       routes 127:19       schools 33:16 37:17       settle 67:12       siz-foot 15:15         140:16       routes 42:16,17       81:5 102:10       settling 35:1 64:23,23       55:6         revised 9:11       routes 42:16,17       81:5 102:10       settling 35:1 64:23,23       55:6         rezoned 28:9 46:12       Roy 1:18 3:8       scope 123:18       65:11       size 34:17 35:1,3,13         reideulous 72:18 77:3       rule 39:2       secund 55:3       sewage 44:2 126:1,3       sliep 17:2         riding 128:16       86:2       second 55:3       sewage 44:2 126:1,3       slipping 66:13         riding 128:16       <	82:8,10 83:6 84:12	135:13 137:4	126:24 139:4	serious 39:10 43:8	124:24 139:4
104:22 105:2,25       root 61:19       scheduled 131:20       serve 138:17       sits 38:20 39:1 139:3         116:13 118:24,25       Rosalyn 30:9 116:2       141:1       service 23:8,9 51:9,14       sitting 63:19 65:21         124:2       rose 29:20 53:25 54:1       school 1:11 14:10       services 20:22 21:1       66:1,7 113:20         121:21 133:7,12       117:23       33:15 51:4,6,6,8       set 31:24 54:21       six 3:5 14:9 28:22         142:24       Rosie 117:17,18       55:24,25 60:19       setting 142:16       52:6,6         reviewed 8:18       130:15,16       65:22 73:7 102:7,9       settle 7:9 67:16       six-feet 15:6         reviewing 91:7       rotate 127:23       102:13 103:2 116:8       settle 67:12       siz-foot 15:15         140:16       rotates 127:19       schools 33:16 37:17       settle 35:1 64:23,23       55:6         rezoned 28:9 46:12       Roy 1:18 3:8       scope 123:18       scipure 121:14       seven 33:23,24 49:22       slap 56:11         ridculous 72:18 77:3       120:18,23       scendod 55:3       sewage 44:2 126:1,3       slighted 104:24         r7:22       running 45:18 65:9       96:11 131:5,9,19       shake 63:4       slipp 66:14,15         riding 128:16       86:2       Secondly 83:10       shape 139:13       slipping 66:13	85:12 87:7,12,24	139:22 147:2	scared 116:10,12	79:13 105:20	site 6:5 7:10 15:12
116:13 118:24,25 124:2Rosalyn 30:9 116:2 rose 29:20 53:25 54:1141:1 service 20:22 21:1sitting 63:19 65:21 66:1,7 113:20review 3:3 22:2554:3 57:8 117:2018:12,13 28:18,2321:10 51:10 64:7 set 13:12 454:21situation 110:12 situation 110:12121:21 133:7,12117:2333:15 51:4,6,6,8 55:24,25 60:19set 31:24 54:21 set 13:12 454:21six 3:5 14:9 28:22 six 3:5 14:9 28:22142:24Rosie 117:17,1855:24,25 60:19 settle 79 67:16setting 142:16 six-feet 15:6reviewed 8:18130:15,1665:22 73:7 102:7,9 school 33:16 37:17settle 67:12 settle 67:12six-feet 15:6 siz-foot 15:15140:16rotates 127:19 rotates 127:19school 33:16 37:17 sl:5 102:10settling 35:1 64:23,23 settling 35:1 64:23,2355:6rezoned 28:9 46:12Roy 1:18 3:8 rules 39:22scope 123:18 scripture 121:14 seeron 3:23,24 49:22size 34:17 35:1,3,13 size 34:17 35:1,3,13ridiculous 72:18 77:3120:18,23 runnig 45:18 65:9second 6:19 20:21 96:11 131:5,9,19sewer 55:12 shake 63:4slighted 104:24 slighted 104:24 slighted 104:24right 18:12 27:16 32:13 38:20 39:9Russell 60:24second-term 20:6 section 47:16 72:21 sheer 81:23slope 66:13 slope 66:13 slope 66:13 slope 66:13 slope 66:13 slope 66:13 slope 66:14	88:13 90:3,6	148:13	scenario 70:4	seriously 137:11	129:3,9
124:2rose 29:20 53:25 54:1school 1:11 14:10services 20:22 21:166:1,7 113:20review 3:3 22:2554:3 57:8 117:2018:12,13 28:18,2321:10 51:10 64:7situation 110:12121:21 133:7,12117:2333:15 51:4,6,6,8set 31:24 54:21six 3:5 14:9 28:22142:24Rosie 117:17,1855:24,25 60:19setting 142:1652:6,6reviewed 8:18130:15,1665:22 73:7 102:79settle 7:9 67:16six-feet 15:6reviewed 9:17rotate 127:23102:13 103:2 116:8settle 67:12six-foet 15:15140:16rotates 127:19schools 31:6 37:17settles 67:11,13,15size 34:17 35:1,3,13reviewed 9:11routes 42:16,1781:5 102:10settling 35:1 64:23,2355:6rerequest 144:11rule 139:3scripture 121:14seven 33:23,24 49:22slap 56:11rich 149:3rules 39:22scrutiny 37:757:1 102:11 120:18sleep 117:2ridiculous 72:18 77:3120:18,23second 6:19 20:21sewer 55:12slighted 104:24riding 128:1686:2running 45:18 65:996:11 131:5,9,19shake 63:4slip 66:14,1532:13 38:20 39:9runoff 7:6,23 45:10Russell 60:24second-term 20:6share 13:23slope 66:932:13 38:20 39:9quistel 60:24section 47:16 72:21shelf 35:18sloped 6:1157:12 59:24 61:11Ssecure 15:8shelf 35:15slow 44:22			scheduled 131:20	serve 138:17	sits 38:20 39:1 139:3
review 3:3 22:2554:3 57:8 117:2018:12,13 28:18,2321:10 51:10 64:7situation 110:12121:21 133:7,12117:2333:15 51:4,6,6,8set 31:24 54:21six 3:5 14:9 28:22142:24Rosie 117:17,1855:24,25 60:19setting 142:1652:6,6reviewed 8:18130:15,1665:22 73:7 102:7,9settle 7:9 67:16six-feet 15:6reviewing 91:7rotate 127:23102:13 103:2 116:8settled 67:12six-foot 15:15140:16rotates 127:19schools 33:16 37:17settling 35:1 64:23,2355:6rezoned 28:9 46:12Roy 1:18 3:8scope 123:1865:11sizing 34:15re-request 144:11rule 139:3scripture 121:14seven 33:23,24 49:22slap 56:11rich 149:3rules 39:22scrutiny 37:757:1 102:11 120:18sleep 117:2ridiculous 72:18 77:3120:18,2396:11 131:5,9,19shake 63:4sliphed 104:2477:22running 45:18 65:996:11 131:5,9,19shake 63:4slipping 66:13riding 128:16runoff 7:6,23 45:10108:12shared 133:13 142:2slope 66:932:13 38:20 39:9runoff 7:6,23 45:10108:12shared 133:13 142:2slope 66:940:16 41:12 48:205secund-term 20:6sher 81:23sloped 6:1157:12 59:24 61:11Ssecure 15:8shelves 35:15slow 44:22	116:13 118:24,25	Rosalyn 30:9 116:2	141:1	service 23:8,9 51:9,14	sitting 63:19 65:21
121:21 133:7,12117:2333:15 51:4,6,6,8set 31:24 54:21six 3:5 14:9 28:22142:24Rosie 117:17,1855:24,25 60:19setting 142:1652:6,6reviewed 8:18130:15,1665:22 73:7 102:7,9settle 7:9 67:16six-feet 15:6reviewing 91:7rotate 127:23102:13 103:2 116:8settle 67:12six-foot 15:15140:16rotates 127:19schools 33:16 37:17settles 67:11,13,15size 34:17 35:1,3,13revised 9:11routes 42:16,1781:5 102:10settling 35:1 64:23,2355:6reconed 28:9 46:12Roy 1:18 3:8scope 123:1865:11sizing 34:15re-request 144:11rule 139:3scripture 121:14seven 33:23,24 49:22slap 56:11rich 149:3rules 39:22scrutiny 37:757:1 102:11 120:18sleep 117:2ridiculous 72:18 77:3120:18,23second 6:19 20:21sewer 55:12slighted 104:24riding 128:1686:2Secondly 83:10shape 139:13slipping 66:13right 18:12 27:16runoff 7:6,23 45:10108:12shared 133:13 142:2slope 66:932:13 38:20 39:9Aussell 60:24second-term 20:6share 81:23slope 66:940:16 41:12 48:20Ssecure 15:8shelves 35:15slow 44:22	124:2	rose 29:20 53:25 54:1	school 1:11 14:10	services 20:22 21:1	66:1,7 113:20
142:24Rosie 117:17,1855:24,25 60:19setting 142:1652:6,6reviewed 8:18130:15,1665:22 73:7 102:7,9settle 7:9 67:16six-feet 15:6reviewing 91:7rotate 127:23102:13 103:2 116:8settled 67:12six-foot 15:15140:16rotates 127:19schools 33:16 37:17settles 67:11,13,15size 34:17 35:1,3,13revised 9:11routes 42:16,1781:5 102:10settling 35:1 64:23,2355:6reconed 28:9 46:12Roy 1:18 3:8scope 123:1865:11sizing 34:15re-request 144:11rule 139:3scripture 121:14seven 33:23,24 49:22slap 56:11rich 149:3rules 39:22scrutiny 37:757:1 102:11 120:18sleep 117:2RID 95:3 99:7run 70:5 73:10 85:22second 55:3sewage 44:2 126:1,3slide 17:18ridiculous 72:18 77:3120:18,23second 6:19 20:21sewer 55:12slighted 104:24right 18:12 27:16runoff 7:6,23 45:10108:12shared 133:13 142:2slope 66:932:13 38:20 39:9Russell 60:24second-term 20:6shear 81:23sloped 6:1140:16 41:12 48:20	review 3:3 22:25	54:3 57:8 117:20	18:12,13 28:18,23	21:10 51:10 64:7	situation 110:12
reviewed 8:18130:15,1665:22 73:7 102:7,9settle 7:9 67:16six-feet 15:6reviewing 91:7rotate 127:23102:13 103:2 116:8settle 67:12six-foot 15:15140:16rotates 127:19rotates 127:19schools 33:16 37:17settle 67:12size 34:17 35:1,3,13reviewed 9:11routes 42:16,1781:5 102:10settling 35:1 64:23,2355:6re-request 144:11rule 139:3scope 123:1865:11sizing 34:15rich 149:3rules 39:22scrutiny 37:757:1 102:11 120:18sleep 117:2RID 95:3 99:7run 70:5 73:10 85:22seafood 55:3sewage 44:2 126:1,3sliet 17:18riding 128:1686:296:11 131:5,9,19shake 63:4slip 66:14,15right 18:12 27:16runoff 7:6,23 45:10108:12shared 133:13 142:2slope 66:932:13 38:20 39:9Au:sell 60:24section 47:16 72:21sher 81:23slope 66:940:16 41:12 48:20Ssecure 15:8shelf 35:18sloping 15:1357:12 59:24 61:11Ssecure 15:8shelves 35:15slow 44:22	121:21 133:7,12	117:23		set 31:24 54:21	six 3:5 14:9 28:22
reviewing 91:7rotate 127:23102:13 103:2 116:8settled 67:12six-foot 15:15140:16rotates 127:19schools 33:16 37:17settles 67:11,13,15size 34:17 35:1,3,13revised 9:11routes 42:16,1781:5 102:10settling 35:1 64:23,2355:6re-request 144:11rule 139:3scripture 121:14seven 33:23,24 49:22slap 56:11rich 149:3rules 39:22scrutiny 37:757:1 102:11 120:18sleep 117:2RID 95:3 99:7run 70:5 73:10 85:22seafood 55:3sewage 44:2 126:1,3slide 17:18ridiculous 72:18 77:3120:18,23second 6:19 20:21sewer 55:12slighted 104:24riding 128:1686:2Secondly 83:10shape 139:13slipping 66:13right 18:12 27:16runoff 7:6,23 45:10108:12shared 133:13 142:2slope 66:932:13 38:20 39:9Aussell 60:24section 47:16 72:21shelf 35:18sloping 15:1340:16 41:12 48:20Ssecure 15:8shelf 35:18sloping 15:1357:12 59:24 61:11Ssecure 15:8shelves 35:15slow 44:22		-			
140:16rotates 127:19schools 33:16 37:17settles 67:11,13,15size 34:17 35:1,3,13revised 9:11routes 42:16,1781:5 102:10settling 35:1 64:23,2355:6rezoned 28:9 46:12Roy 1:18 3:8scope 123:1865:11sizing 34:15re-request 144:11rule 139:3rules 39:22scripture 121:14seven 33:23,24 49:22slap 56:11rich 149:3rules 39:22run 70:5 73:10 85:22seafood 55:3sewage 44:2 126:1,3slide 17:18RID 95:3 99:7run 70:5 73:10 85:22seafood 55:3sewage 44:2 126:1,3slide 17:18ridiculous 72:18 77:3120:18,23g6:11 131:5,9,19shake 63:4slip 66:14,15riding 128:1686:296:11 131:5,9,19shake 63:4slip 66:14,15right 18:12 27:16runoff 7:6,23 45:10108:12shared 133:13 142:2slope 66:932:13 38:20 39:9A0:16 41:12 48:20section 47:16 72:21shelf 35:18sloping 15:1357:12 59:24 61:11Ssecure 15:8shelves 35:15slow 44:22		130:15,16			
revised 9:11 rezoned 28:9 46:12 re-request 144:11 rich 149:3routes 42:16,17 Roy 1:18 3:8 rule 39:3281:5 102:10 scope 123:18 scope 123:18 scope 123:18 scope 123:18 seven 33:23,24 49:22settling 35:1 64:23,23 sizing 34:1555:6 sizing 34:15RID 95:3 99:7 ridiculous 72:18 77:3 77:22 riding 128:16 scipt 18:12 27:16 32:13 38:20 39:9run 70:5 73:10 85:22 120:18,23 runoff 7:6,23 45:10second 6:19 20:21 96:11 131:5,9,19 Secondly 83:10sewer 55:12 shake 63:4 shared 133:13 142:2slighted 104:24 slipping 66:13 slipping 66:1332:13 38:20 39:9 40:16 41:12 48:20 57:12 59:24 61:11Russell 60:24second-term 20:6 secure 15:8shared 133:13 142:2 shale 35:15sloped 6:11 sloping 15:13 slow 44:22					
rezoned 28:9 46:12Roy 1:18 3:8scope 123:1865:11sizing 34:15re-request 144:11rule 139:3scripture 121:14seven 33:23,24 49:22slap 56:11rich 149:3rules 39:22scrutiny 37:757:1 102:11 120:18sleep 117:2RID 95:3 99:7run 70:5 73:10 85:22seafood 55:3sewage 44:2 126:1,3slide 17:18ridiculous 72:18 77:3120:18,23second 6:19 20:21sewer 55:12slighted 104:2477:22running 45:18 65:996:11 131:5,9,19shake 63:4slip 66:14,15riding 128:1686:2Secondly 83:10shape 139:13slipping 66:13right 18:12 27:16runoff 7:6,23 45:10108:12shared 133:13 142:2slope 66:932:13 38:20 39:9Russell 60:24section 47:16 72:21sheif 35:18sloping 15:1357:12 59:24 61:11Ssecure 15:8shelves 35:15slow 44:22	4				
re-request 144:11rule 139:3scripture 121:14seven 33:23,24 49:22slap 56:11rich 149:3rules 39:22scrutiny 37:757:1 102:11 120:18sleep 117:2RID 95:3 99:7run 70:5 73:10 85:22seafood 55:3sewage 44:2 126:1,3slide 17:18ridiculous 72:18 77:3120:18,23second 6:19 20:21sewer 55:12slighted 104:2477:22running 45:18 65:996:11 131:5,9,19shake 63:4slip 66:14,15riding 128:1686:2Secondly 83:10shape 139:13slipping 66:13right 18:12 27:16runoff 7:6,23 45:10108:12shared 133:13 142:2slope 66:932:13 38:20 39:9Russell 60:24section 47:16 72:21sheif 35:18sloping 15:1357:12 59:24 61:11Ssecure 15:8shelves 35:15slow 44:22				<b>u</b> ,	
rich 149:3rules 39:22scrutiny 37:757:1 102:11 120:18sleep 117:2RID 95:3 99:7run 70:5 73:10 85:22seafood 55:3sewage 44:2 126:1,3slide 17:18ridiculous 72:18 77:3120:18,23second 6:19 20:21sewer 55:12slighted 104:2477:22running 45:18 65:996:11 131:5,9,19shake 63:4slip 66:14,15riding 128:1686:2Secondly 83:10shape 139:13slipping 66:13right 18:12 27:16runoff 7:6,23 45:10108:12shared 133:13 142:2slope 66:932:13 38:20 39:9Russell 60:24section 47:16 72:21sheif 35:18sloping 15:1357:12 59:24 61:11Ssecure 15:8shelves 35:15slow 44:22					
RID 95:3 99:7 ridiculous 72:18 77:3run 70:5 73:10 85:22 120:18,23seafood 55:3 second 6:19 20:21 96:11 131:5,9,19sewage 44:2 126:1,3 sewer 55:12slide 17:18 slighted 104:2477:22 riding 128:16 right 18:12 27:16 32:13 38:20 39:9120:18,23 runoff 7:6,23 45:1096:11 131:5,9,19 108:12shake 63:4 shake 63:4slip 66:14,15 slipping 66:1332:13 38:20 39:9 40:16 41:12 48:20 57:12 59:24 61:11Russell 60:24section 47:16 72:21 secure 15:8shelf 35:18 shelves 35:15sloping 15:13 slow 44:22					
ridiculous 72:18 77:3120:18,23second 6:19 20:21sewer 55:12slighted 104:2477:22running 45:18 65:996:11 131:5,9,19shake 63:4slip 66:14,15riding 128:1686:2Secondly 83:10shape 139:13slipping 66:13right 18:12 27:16runoff 7:6,23 45:10108:12shared 133:13 142:2slope 66:932:13 38:20 39:9Russell 60:24second-term 20:6shear 81:23sloped 6:1140:16 41:12 48:20secure 15:8secure 15:8slow 44:22					
77:22       running 45:18 65:9       96:11 131:5,9,19       shake 63:4       slip 66:14,15         riding 128:16       86:2       Secondly 83:10       shape 139:13       slipping 66:13         right 18:12 27:16       runoff 7:6,23 45:10       108:12       shared 133:13 142:2       slope 66:9         32:13 38:20 39:9       Russell 60:24       second-term 20:6       shear 81:23       sloped 6:11         40:16 41:12 48:20        section 47:16 72:21       shelf 35:18       sloping 15:13         57:12 59:24 61:11       S       secure 15:8       shelves 35:15       slow 44:22					1.1
riding 128:16         86:2         Secondly 83:10         shape 139:13         slipping 66:13           right 18:12 27:16         runoff 7:6,23 45:10         108:12         shared 133:13 142:2         slope 66:9           32:13 38:20 39:9         Russell 60:24         second-term 20:6         share 81:23         slope 66:1           40:16 41:12 48:20          section 47:16 72:21         shelf 35:18         sloping 15:13           57:12 59:24 61:11          S         secure 15:8         shelves 35:15         slow 44:22					0
right 18:12 27:16         runoff 7:6,23 45:10         108:12         shared 133:13 142:2         slope 66:9           32:13 38:20 39:9         Russell 60:24         second-term 20:6         shared 133:13 142:2         slope 66:9           40:16 41:12 48:20					
32:13 38:20 39:9       Russell 60:24       second-term 20:6       shear 81:23       sloped 6:11         40:16 41:12 48:20				-	
40:16 41:12 48:20         section 47:16 72:21         shelf 35:18         sloping 15:13           57:12 59:24 61:11         S         secure 15:8         shelves 35:15         slow 44:22		-			
57:12 59:24 61:11S secure 15:8 shelves 35:15 slow 44:22	1 1	Kussell 60:24	95		
		e			
01.10 05.7,11,12,17 Sau 00.11 Security 00:5 127:5 Silops 06:7,7 Silack 61:4				1.820	
	01.10 03.9,11,12,17	Sau 00,11	security 00.5 129.5	anoha oo''''	SHILL UI.T

······				
small 27:2 43:15	117:14 118:22	113:12	summarize 133:8	141:4 146:12 150:4
65:19 68:6,7	119:17 123:2	stops 16:2	Sun 11:18 20:4 43:1	taken 3:4 34:22 41:14
smart 133:23	spot 92:25	storm 6:22,23 7:19	supervised 15:25,25	41:17,23 65:13
smile 103:16	St 18:22 66:21 121:11	7:23 36:19,20 37:5	supervision 16:2	117:24
snakes 56:4 65:12	121:24 122:20	44:25 45:10 54:20	151:10	takes 66:10 137:10
77:6	138:2	66:23	supervisor 24:21	talk 28:10 61:14 73:8
softest 133:18	staff 3:4,9,22 4:6 8:19	storms 62:11	106:7	73:17 80:22 102:8
sole 38:2	9:19 10:23 107:11	story 100:19	support 14:13 111:8	106:1 131:11
solids 8:2 54:22	108:10 110:7	straight 78:25 138:10	supposed 51:14 56:14	135:14 140:1
somebody 61:18 63:3	140:16 143:18	strategically 17:11	66:2 83:21 84:15	talked 15:12 18:22
104:25 105:14,17	144:7	stream 27:1	108:18,20 121:19	talking 28:25 29:4
111:11 116:23	stagnant 102:15	streams 5:12 44:7	147:16	30:7 31:8 42:21
120:19	stagnated 64:25	45:2 65:10,10 95:1	Supreme 143:14	45:17 67:7 81:9
someplace 31:24	stand 19:3 70:12 73:6	street 1:11 4:17 5:6	sure 20:11 22:18 35:6	100:20 102:25
somewhat 53:4	78:20 82:16,16	5:20 7:12 15:21	36:12 39:17 40:4	107:17 109:15
son 114:25	99:9 101:21 111:19	18:13 40:5 60:19	40:24 43:13 47:13	132:5 147:5,7
soon 131:5	137:18	61:24 71:19 73:11	49:3,6 58:9 59:12	tap 75:16
sorriest 114:5	standard 35:10	102:7 120:9	59:14 60:6 62:12	tape 115:12
sorry 57:23 60:13	standards 97:20	streets 55:19 56:6	76:22,24 77:20	taste 88:23
68:19 90:4 97:11	standing 80:18 82:17	116:1 121:6	78:11 81:8 83:24	Tate 120:1,7,8
124:24 144:4	start 21:8 36:25,25	stressed 99:3 101:2	84:3 86:22 88:8	Tatum 107:24 112:9
sort 48:8	83:25 84:3,4	113:2	108:18 117:8	113:5
sorted 47:23	101:21	stretch 101:21	129:23 140:18	tax 20:15 88:20
soul 87:17	started 2:12 25:10	strict 45:11	surely 133:11	taxed 149:22
souls 62:16,24 87:16	31:3 80:11 146:9	strictly 72:13	surface 4:20,22 6:12	taxes 73:4,19
Sound 36:23	starts 56:3	strikes 83:7	8:16,23 9:7 13:5	taxpayers 104:14
sounds 26:16	state 2:16,17 3:20 9:2	strip 50:12,13,18,21	29:19,23 50:7,14,17	<b>Taylor's</b> 2:8 12:16
source 96:9 124:12	11:2 24:15,21	51:3 100:20	50:19 74:15,16,24	tear 55:19 139:23
124:13	29:17 39:22 47:2	striving 147:22	75:18	technical 140:20
south 5:16,19 45:9	49:5 52:13,17 54:3	strong 132:22	surrounded 11:25	technically 50:16
69:20	58:10 72:15 74:7	strongly 126:23	14:9 15:5	television 110:20
southeast 7:7,13	76:25 102:2 110:5	structured 94:21	surrounding 12:7	tell 24:5,13 29:20,20
69:11,19 125:23	110:8,19 112:19	struggling 20:9,10	18:23	45:8 48:4 51:5
southern 5:8	120:6 127:22	134:2	survive 45:6 149:19	69:21 78:15 79:18
southernmost 5:15	130:14,18 134:4	stuck 17:5,8 103:5	suspended 8:1 54:22	80:21 81:15 86:20
so-called 56:8	137:24 143:14	students 51:9	Swan 73:14	87:8 92:24 104:10
speak 20:23 23:4,10	150:3 151:7	studied 91:3	sweat 104:15	104:19 105:19,21 105:22 107:5
27:17,18 32:15	stated 76:1 128:12	studies 33:18	swimming 45:3	109:24 111:24,25
53:11 72:8 78:4	statement 40:9 68:21	study 90:19,25 91:6	swings 17:18 sworn 142:16	123:4,8,9 124:25
82:9 88:13 100:11	68:25 69:1,9 95:19	91:10,13,22 92:18		125:13 127:18
101:13 107:1	102:22 104:18	123:5 124:22 125:7	sync 63:25 system 4:25 6:21	141:6,15 148:4
113:15,16 129:17	123:17 149:8,11,12	stuff 61:21 88:22 137:16 146:3	13:23 118:15	telling 29:13 86:12
135:24 136:21	statements 102:23		systematic 125:7	127:3
137:22	state's 126:18	stupid 133:24 subdivision 78:25	S-T-E-P-N-E-Y	tells 25:24
speakers 27:12	stating 23:2	81:11 112:15	40:13	temperature 31:23
speaking 29:13 67:6	statute 24:7 49:9 52:9	subject 10:12		Temple 71:18
71:4 115:15 118:12	statutorily 50:13	subject 10:12 submit 5:21 22:14	T	ten 52:6 53:14,18
special 85:19	stay 31:11 35:3 76:23 145:22	92:16 142:21	table 3:6 41:14 74:12	141:10,23
specific 94:4 109:15 125:10	step 89:23 105:21,22	submittal 9:10	74:14 149:5	tend 66:14
speech 137:1	128:10 143:17	submitted 4:14 8:16	tables 13:21 17:16	tendency 86:23
speech 137.1 spent 51:7 121:12	Stepney 40:6,13	9:12 91:8 100:17	tadpoles 69:14	tennis 12:4
Sphinx 115:7,8	steps 140:1,5,6	112:2 143:2	take 4:12 10:13,14	terms 26:25 99:12
spigot 17:19	stewards 126:17	sucks 129:13	21:6 26:6,21 29:7	140:23
spilled 112:22	sticking 70:25	sue 113:11	31:25 44:1 61:10	test 125:4 126:11,14
spoke 32:4,8 71:1	stinks 64:25	suffer 16:7 56:20	62:18 63:1,5 64:1	tested 44:9 127:6
90:6 122:13	stirred 76:16,17	114:24	71:5 87:17 101:20	testimony 41:16
spoken 70:25 71:22	stocked 13:20 17:16	suggesting 98:16	118:19 119:6	142:21,23 143:1,2
101:14 102:1 115:5	stop 39:21 111:6	suggestion 76:20	123:11 133:1 136:2	testing 44:7 112:22
	· · · · · · · · · · · · · · · · · · ·		l	

$ \begin{array}{ c c c c c c c c c c c c c c c c c c c$		·····			
$ \begin{array}{c c c c c c c c c c c c c c c c c c c $	127:8,10	108:25 111:3 117:8	20:21 25:15 31:3		T-O-L-L-S 74:8
$\begin{array}{c} 1 \\ 1 \\ 1 \\ 1 \\ 1 \\ 1 \\ 1 \\ 1 \\ 1 \\ 1 $	text 22:21	122:9 124:14,18	37:24 57:4 76:10	trucks 6:4 18:10	
	Thad 12:17	128:10 129:21,25	123:16 125:18	29:10 33:17 42:22	<u> </u>
$ \begin{array}{llllllllllllllllllllllllllllllllllll$	thank 9:20 19:13,15	130:7 131:8 133:22	tolls 72:15 74:7,10	43:6,12,17 55:18	ugly 138:5
$\begin{array}{c c c c c c c c c c c c c c c c c c c $			tomorrow 27:14	64:3 79:7 94:6	ultimately 143:14
$ \begin{array}{c c c c c c c c c c c c c c c c c c c $		thinks 52:17 104:25		120:18,20 129:13	unanimously 14:4
$ \begin{array}{cccccccccccccccccccccccccccccccccccc$	-		tone 133:18		unaware 48:14
$\begin{array}{c c c c c c c c c c c c c c c c c c c $	-				uncommon 51:17
$ \begin{array}{cccccccccccccccccccccccccccccccccccc$	-				undermaintained
$\begin{array}{cccccccccccccccccccccccccccccccccccc$				4252	139:11
$\begin{array}{c c c c c c c c c c c c c c c c c c c $		205			understand 34:13
$\begin{array}{c c c c c c c c c c c c c c c c c c c $					
$\begin{array}{c c c c c c c c c c c c c c c c c c c $					47:22 58:13 74:6
$\begin{array}{c c c c c c c c c c c c c c c c c c c $		-			
$\begin{array}{c c c c c c c c c c c c c c c c c c c $	-		-		-
$\begin{array}{c c c c c c c c c c c c c c c c c c c $	-			-	
$\begin{array}{c c c c c c c c c c c c c c c c c c c $					
$\begin{array}{c c c c c c c c c c c c c c c c c c c $					
$\begin{array}{c c c c c c c c c c c c c c c c c c c $			·	• •	-
$\begin{array}{c c c c c c c c c c c c c c c c c c c $					
$\begin{array}{ c c c c c c c c c c c c c c c c c c c$			-		-
$\begin{array}{ c c c c c c c c c c c c c c c c c c c$				-	
$\begin{array}{c c c c c c c c c c c c c c c c c c c $		-			
$\begin{array}{c c c c c c c c c c c c c c c c c c c $					
64:21 67:4,10,13       78:13 79:21 114:17       twm 65:20 76:25       tume 25:8       understands 59:12         68:12 69:15 80:8       114:22 126:2       116:17 139:20       turbidity 44:11,18       understands 59:12         82:1,3 104:25       132:10       track 13:5,21 17:10       track 6:3       Turkey 5:14 7:16       understands 59:12         123:19 128:5       thrown 138:11       track 6:3       track 6:3       turbidity 44:11,18       understands 59:12         13:6:23 138:6,12       thrown 72:21       142:5       108:21,22 109:12       understands 59:14         149:6       tidal 36:21 37:8       trafic 29:10 37:20       113:24 119:24       unamed 5:14,16         71:14       time 43: 7:9 8:5 20:12       trail 12:45,58,9       17:22 46:3 116:24       unsighty 82:1         64:11,4,20       35:43:71 84:23,46       13:14:13:23,91,51.8       twreel 10:3 41:10,11       upscale 100:18         65:1,13 67:19,20,25       22:16 29:4 31:9,10       transcript 115:11       136:3       uprooting 25:12       uprooting 25:12         77:17 12: 80:20       35:43:71 84:23,46       13:14:13:23,91,51.8       twele 10:13       use 7:21 11:7 12:5         96:3,15 105:7       88:15 105:5,9       trap 32:22,24 33:2       20:24 23:23 25:4       use 7:21 11:7 12:5         13:14:137:14:18       106:20				•	
$\begin{array}{c c c c c c c c c c c c c c c c c c c $					
$\begin{array}{c c c c c c c c c c c c c c c c c c c $					
$\begin{array}{c c c c c c c c c c c c c c c c c c c $					
$\begin{array}{cccccccccccccccccccccccccccccccccccc$	82:1,3 104:25		-		-
$\begin{array}{c c c c c c c c c c c c c c c c c c c $	107:3 113:21				
149:6titdal 36:21traffic 29:10 37:20113:24 119:247:14things 13:18 17:7,8titdal 36:21 $43:2,55:18$ $127:4,15,19$ 130:2unsightly 82:125:12 30:20 40:20titme 4:3 7:9 8:5 20:12traffic 29:10 37:20 $113:24$ 119:24 $7:14$ 44:8 61:14,20titme 4:3 7:9 8:5 20:12trail 125:4,5,8,9 $17:22$ 46:3 116:24unwanted 71:162:11,11,13 63:720:22 21:4,18 22:3transcribed 151:10turned 10:3 41:10,11upgrade 55:12 87:2265:1,13 67:19,20,2522:16 29:4 31:9,10transcript 115:11136:3upscale 100:1877:1 79:12 80:2035:4 37:18 42:3,46134:1,2,3,9,15,18twice 8:3 110:6use 7:21 11:7 12:593:6,8,18,19 93:367:16 69:16 72:1,1151:11twice 8:3 110:6use 7:21 11:7 12:593:14,17 95:11,1672:7 79:23 82:5transported 6:5two 5:11 6:17 17:1414:17 58:16 85:2096:3,15 105:788:15 105:5,9trap 32:22,24 33:220:24 23:23 25:493:20 96:8,23109:25 111:14,18106:20 111:10traseled 42:1727:5 29:25 30:8useable 44:3131:4 137:14 138:9136:12 138:6traveling 42:22 94:635:21,24 36:5,6,10useable 44:3131:4 137:14 138:9136:12 138:6traveling 74:279:22 83:7 100:410:415:21 26:9,19times 43:22 45:8Travis 74:24,2554:17 66:19 75:12useable 44:336:2,10 37:11 39:6138:9,21triat 142:13148:25value 12:11,11 38:1036:2,10 37:11 39:6138:9,21triat 142:13148:25value 12:11,11:1	123:19 128:5	throat 138:11	-	·	
$\begin{array}{c c c c c c c c c c c c c c c c c c c $	136:23 138:6,12			, ,	
$\begin{array}{ c c c c c c c c c c c c c c c c c c c$	149:6	tidal 36:21 37:8			
$\begin{array}{c c c c c c c c c c c c c c c c c c c $	things 13:18 17:7,8	tide 36:21			
$\begin{array}{c c c c c c c c c c c c c c c c c c c $	25:12 30:20 40:20				
65:1,13 67:19,20,25       22:16 29:4 31:9,10       transcript 115:11       136:3       uprooting 25:19         77:1 79:12 80:20       35:4 37:18 42:3,4,6       134:1,2,3,9,15,18       TV 127:13       upscale 100:18         85:25 88:18 89:1,4       49:12 51:8 62:20       137:1,13 143:18       twelve 102:12       upscale 100:18         89:6,8,18,19 93:3       67:16 69:16 72:1,1       151:11       twice 8:3 110:6       use 7:21 11:7 12:5         96:3,15 105:7       88:15 105:5,9       transported 6:5       two 5:11 6:17 17:14       93:20 96:8,23         109:25 111:14,18       106:20 111:10       trask 29:3 114:1       25:21 26:4,10,16       110:4         118:3 121:15 128:6       121:13 133:16       traveled 42:17       27:5 29:25 30:8       useable 44:3         131:4 137:14 138:9       136:12 138:6       traveling 42:22 94:6       35:21,24 36:5,6,10       useable 44:3         131:4 137:14 138:9       136:12 108:6       traveling 42:22 94:6       35:21,24 36:5,6,10       useable 44:3         139:8 148:25       144:18 148:10       94:11,16       36:16 37:1 41:9       useable 44:3         139:2 126:9,19       times 43:22 45:8       Travis 74:24,25       54:17 66:19 75:12       useable 44:3         139:7,9 40:4 42:8,12       tire 127:9       Trent 12:17       122:8 141:9 144:17 <td< td=""><td>44:8 61:14,20</td><td>time 4:3 7:9 8:5 20:12</td><td></td><td></td><td></td></td<>	44:8 61:14,20	time 4:3 7:9 8:5 20:12			
$\begin{array}{c c c c c c c c c c c c c c c c c c c $	62:11,11,13 63:7	20:22 21:4,18 22:3	transcribed 151:10		
$\begin{array}{c c c c c c c c c c c c c c c c c c c $		22:16 29:4 31:9,10	transcript 115:11	136:3	
85:25 88:18 89:1,4       49:12 51:8 62:20       137:1,13 143:18       twelve 102:12       upstream 94:23         89:6,8,18,19 93:3       67:16 69:16 72:1,1       151:11       twice 8:3 110:6       use 7:21 11:7 12:5         93:14,17 95:11,16       72:7 79:23 82:5       transported 6:5       two 5:11 6:17 17:14       14:17 58:16 85:20         96:3,15 105:7       88:15 105:5,9       trap 32:22,24 33:2       20:24 23:23 25:4       93:20 96:8,23         109:25 111:14,18       106:20 111:10       trash 29:3 114:1       25:21 26:4,10,16       110:4         118:3 121:15 128:6       121:13 133:16       traveled 42:17       27:5 29:25 30:8       useful 48:7 50:2         139:8 148:25       144:18 148:10       94:11,16       36:16 37:1 41:9       useful 48:7 50:2         15:21 26:9,19       times 43:22 45:8       Travis 74:24,25       54:17 66:19 75:12       utilizing 6:2         29:15,22 31:12       71:23 100:10 126:2       75:11,24       79:22 83:7 100:4       utilizing 6:2         39:7,9 40:4 42:8,12       titel 11:18       trail 142:13       144:825       utilizing 6:2         39:1,6 44:6,8 47:8       titel 11:18       trail 142:13       148:25       value 12:11,11 38:10         48:2,18 49:5 50:1,8       TMDL 127:7       tribical 36:20       two-part 94:18 96:3       54:16 83:16 126:		35:4 37:18 42:3,4,6	134:1,2,3,9,15,18	<b>TV</b> 127:13	
$\begin{array}{c c c c c c c c c c c c c c c c c c c $		49:12 51:8 62:20	137:1,13 143:18	twelve 102:12	
$\begin{array}{c c c c c c c c c c c c c c c c c c c $				twice 8:3 110:6	
96:3,15 105:788:15 105:5,9trap $32:22,24 33:2$ 20:24 $23:23 25:4$ 93:20 96:8,23109:25 111:14,18106:20 111:10trash 29:3 114:125:21 26:4,10,16110:4118:3 121:15 128:6121:13 133:16traveled 42:1727:5 29:25 30:8useable 44:3131:4 137:14 138:9136:12 138:6traveling 42:22 94:635:21,24 36:5,6,10useable 44:3139:8 148:25144:18 148:1094:11,1636:16 37:1 41:9useable 44:7 50:2139:8 148:25144:18 148:1094:11,1636:16 37:1 41:9useable 44:7 50:215:21 26:9,19times 43:22 45:8Travis 74:24,2554:17 66:19 75:12useable 68:729:15,22 31:1271:23 100:10 126:275:11,2479:22 83:7 100:4utilizing 6:239:7,9 40:4 42:8,12tire 127:9Trent 12:17122:8 141:9 144:17valid 133:243:3,16 44:6,8 47:8titled 11:18trial 142:13148:2554:16 83:16 126:1150:15 51:18 52:8today 22:21 23:2,207:14 65:9two-part 94:18 96:354:16 83:16 126:1159:1 61:9,11 72:2326:3 30:16 69:17tropical 36:20two-year 42:2018:18 19:2372:25 73:11 76:1586:10 108:25truck 37:19 42:16type 26:6 29:17 31:1440:23 41:1,5 126:777:23 78:18,21143:21 148:14117:1typically 141:9,20126:8 127:2 128:4		-	transported 6:5	two 5:11 6:17 17:14	14:17 58:16 85:20
$\begin{array}{c c c c c c c c c c c c c c c c c c c $	, , , , , , , , , , , , , , , , , , ,			20:24 23:23 25:4	-
118:3121:15128:6121:13133:16traveled 42:1727:529:2530:8useable 44:3131:4137:14138:9136:12138:6traveling 42:2294:635:21,2436:5,6,10useful 48:750:2139:8148:25144:18148:1094:11,1636:1637:141:9uses 97:21uses 97:2115:2126:9,19times 43:2245:8Travis 74:24,2554:1766:1975:12utilizing 6:229:15,2231:1271:23100:10126:275:11,2479:2283:7100:436:2,1037:1139:6138:9,21treating 74:2101:19,20110:20V39:7,940:442:8,12tire 127:9Trent 12:17122:8141:9144:1743:3,1644:6,847:8titled 11:18trial 142:13148:25value 12:11,1138:1648:2,1849:550:1,8TMDL 127:7Trent 12:17122:8141:9148:1654:1659:161:9,1172:2326:330:1669:17tropical 36:20two-thirds 5:12various 15:1416:372:2573:1176:1586:10108:25truck 37:1943:1035:1740:2341:15126:777:2378:18,21143:21148:14117:1typically 141:9,20126:8126:8126:777:2378:18,21143:21148:14117:1typically 141:9,20126:8126:7			· ·	25:21 26:4,10,16	
$\begin{array}{c c c c c c c c c c c c c c c c c c c $	-				useable 44:3
139:8 148:25144:18 148:1094:11,1636:16 37:1 41:9uses 97:21think 4:4 10:6 12:17150:14travels 95:543:18,25 53:2usually 68:715:21 26:9,19times 43:22 45:8Travis 74:24,2554:17 66:19 75:12utilizing 6:229:15,22 31:1271:23 100:10 126:275:11,2479:22 83:7 100:4utilizing 6:236:2,10 37:11 39:6138:9,21treating 74:2101:19,20 110:20valid 133:239:7,9 40:4 42:8,12tire 127:9trial 142:13148:25value 12:11,11 38:1043:3,16 44:6,8 47:8titled 11:18trial 142:13148:25value 12:11,11 38:1048:2,18 49:5 50:1,8TMDL 127:7tributary 5:14,16two-part 94:18 96:354:16 83:16 126:1150:15 51:18 52:8today 22:21 23:2,207:14 65:9two-thirds 5:12value 12:11,11 38:1059:1 61:9,11 72:2326:3 30:16 69:17tropical 36:20two-year 42:2018:18 19:2372:25 73:11 76:1586:10 108:25truck 37:19 42:16type 26:6 29:17 31:14Vassey 40:16,17,1876:16,18,19,25113:19 127:2543:10 73:8,1035:17126:8 127:2 128:477:23 78:18,21143:21 148:14117:1typically 141:9,20126:8 127:2 128:4			traveling 42:22 94:6	35:21,24 36:5,6,10	useful 48:7 50:2
think 4:4 10:6 12:17150:14travels 95:543:18,25 53:2usually 68:715:21 26:9,19times 43:22 45:8Travis 74:24,2554:17 66:19 75:12utilizing 6:229:15,22 31:1271:23 100:10 126:275:11,2479:22 83:7 100:4utilizing 6:236:2,10 37:11 39:6138:9,21treating 74:2101:19,20 110:20valid 133:243:3,16 44:6,8 47:8titled 11:18trial 142:13148:25value 12:11,11 38:1048:2,18 49:5 50:1,8TMDL 127:7tributary 5:14,16two-part 94:18 96:354:16 83:16 126:1150:15 51:18 52:8today 22:21 23:2,207:14 65:9two-thirds 5:12value 15:14 16:359:1 61:9,11 72:2326:3 30:16 69:17tropical 36:20two-year 42:2018:18 19:2372:25 73:11 76:1586:10 108:25truck 37:19 42:16type 26:6 29:17 31:14Vassey 40:16,17,1876:16,18,19,25113:19 127:2543:10 73:8,1035:17126:8 127:2 128:477:23 78:18,21143:21 148:14117:1typically 141:9,20126:8 127:2 128:4					uses 97:21
$\begin{array}{c c c c c c c c c c c c c c c c c c c $			-		usually 68:7
$\begin{array}{c c c c c c c c c c c c c c c c c c c $					
36:2,10 37:11 39:6       138:9,21       treating 74:2       101:19,20 110:20       valid 133:2         39:7,9 40:4 42:8,12       tire 127:9       Trent 12:17       122:8 141:9 144:17       value 12:11,11 38:10         43:3,16 44:6,8 47:8       titled 11:18       trial 142:13       148:25       value 12:11,11 38:10         48:2,18 49:5 50:1,8       TMDL 127:7       tributary 5:14,16       two-part 94:18 96:3       54:16 83:16 126:11         50:15 51:18 52:8       today 22:21 23:2,20       7:14 65:9       two-thirds 5:12       value 12:11,11 38:10         59:1 61:9,11 72:23       26:3 30:16 69:17       tropical 36:20       two-year 42:20       18:18 19:23         72:25 73:11 76:15       86:10 108:25       truck 37:19 42:16       type 26:6 29:17 31:14       40:23 41:1,5 126:7         76:16,18,19,25       113:19 127:25       43:10 73:8,10       35:17       126:8 127:2 128:4         77:23 78:18,21       143:21 148:14       117:1       typically 141:9,20       126:8 127:2 128:4					
39:7,9 40:4 42:8,12tire 127:9Trent 12:17122:8 141:9 144:17valid 133:243:3,16 44:6,8 47:8titled 11:18trial 142:13148:25value 12:11,11 38:1048:2,18 49:5 50:1,8TMDL 127:7tributary 5:14,16two-part 94:18 96:354:16 83:16 126:1150:15 51:18 52:8today 22:21 23:2,207:14 65:9two-thirds 5:12various 15:14 16:359:1 61:9,11 72:2326:3 30:16 69:17tropical 36:20two-year 42:2018:18 19:2372:25 73:11 76:1586:10 108:25truck 37:19 42:16type 26:6 29:17 31:14Vassey 40:16,17,1876:16,18,19,25113:19 127:2543:10 73:8,1035:1740:23 41:1,5 126:777:23 78:18,21143:21 148:14117:1typically 141:9,20126:8 127:2 128:4					V
35.7,5 40.4 42.0,12       Inc 127.7       Inclust 142:13       148:25       value 12:11,11 38:10         43:3,16 44:6,8 47:8       titled 11:18       trial 142:13       148:25       value 12:11,11 38:10         48:2,18 49:5 50:1,8       TMDL 127:7       tributary 5:14,16       two-part 94:18 96:3       54:16 83:16 126:19         50:15 51:18 52:8       today 22:21 23:2,20       7:14 65:9       two-thirds 5:12       value 12:11,11 38:10         59:1 61:9,11 72:23       26:3 30:16 69:17       tropical 36:20       two-year 42:20       18:18 19:23         72:25 73:11 76:15       86:10 108:25       truck 37:19 42:16       type 26:6 29:17 31:14       40:23 41:1,5 126:7         76:16,18,19,25       113:19 127:25       43:10 73:8,10       35:17       40:23 41:1,5 126:7         77:23 78:18,21       143:21 148:14       117:1       typically 141:9,20       126:8 127:2 128:4					valid 133:2
43:2,18 49:5 50:1,8       TMDL 127:7       tributary 5:14,16       two-part 94:18 96:3       54:16 83:16 126:14         50:15 51:18 52:8       today 22:21 23:2,20       7:14 65:9       two-thirds 5:12       various 15:14 16:3         59:1 61:9,11 72:23       26:3 30:16 69:17       tropical 36:20       two-year 42:20       18:18 19:23         72:25 73:11 76:15       86:10 108:25       truck 37:19 42:16       type 26:6 29:17 31:14       Vassey 40:16,17,18         76:16,18,19,25       113:19 127:25       43:10 73:8,10       35:17       40:23 41:1,5 126:7         77:23 78:18,21       143:21 148:14       117:1       typically 141:9,20       126:8 127:2 128:4				1	
48.2, 18 49.5 50:1, 810101 127.710101 127.710101 127.710101 127.710101 127.750:15 51:18 52:8today 22:21 23:2,207:14 65:9two-thirds 5:12various 15:14 16:359:1 61:9,11 72:2326:3 30:16 69:17tropical 36:20two-year 42:2018:18 19:2372:25 73:11 76:1586:10 108:25truck 37:19 42:16type 26:6 29:17 31:14Vassey 40:16,17,1876:16,18,19,25113:19 127:2543:10 73:8,1035:1740:23 41:1,5 126:777:23 78:18,21143:21 148:14117:1typically 141:9,20126:8 127:2 128:4					54:16 83:16 126:19
50:10 51:10 52:13100 a y 22:11 1 25:24100 a y 22:11 1 25:24100 a y 22:11 1 25:24100 a y 22:11 1 25:2459:1 61:9,11 72:2326:3 30:16 69:17tropical 36:20two-year 42:2018:18 19:2372:25 73:11 76:1586:10 108:25truck 37:19 42:16type 26:6 29:17 31:14Vassey 40:16,17,1876:16,18,19,25113:19 127:2543:10 73:8,1035:1740:23 41:1,5 126:777:23 78:18,21143:21 148:14117:1typically 141:9,20126:8 127:2 128:4					
59.1101.3,1172.2520.35010010.11710.1111type 26:6 29:17 31:14Vassey 40:16,17,1872:25 73:11 76:1586:10 108:25truck 37:19 42:16type 26:6 29:17 31:14Vassey 40:16,17,1876:16,18,19,25113:19 127:2543:10 73:8,1035:1740:23 41:1,5 126:777:23 78:18,21143:21 148:14117:1typically 141:9,20126:8 127:2 128:4					•
76:16,18,19,25         113:19 127:25         43:10 73:8,10         35:17         40:23 41:1,5 126:7           77:23 78:18,21         143:21 148:14         117:1         typically 141:9,20         126:8 127:2 128:4					
77:23         78:18,21         143:21         148:14         117:1         typically         141:9,20         126:8         127:2         128:4					
77.2576.10,21 145.21 16.11 11.11 17.11 17.11 17.11 17.11 17.11 17.11 17.11 17.11 17.11 17.11 17.11 17.11 17.11					
90:14 100:22 107:5   told 15:14 10:11   trucking 2:22 4:14   typography 95:4   155.2 146.24		•			
	90:14 100:22 107:5	τοια 15:14 10:11	1 TUCKING 2:22 4:14	Conor white a set of the set of t	1,2,5,6,170,67

Huey L. Bang, RMR, CRR (228)452-4403

## 99:2 110

Page 16

$ \begin{array}{ c c c c c c c c c c c c c c c c c c c$
venture 93:21 $87:13,19,25$ 88:6,7 $77:9,19$ 94:11,16 $138:21$ 146:11worth 121:14 126:verbatim 59:6,11,11 $88:15,21$ 89:19,20 $95:5,9,10,10,12,14$ $138:21$ 146:11worth 121:14 126:133:5 $101:25$ 104:18 $95:5,9,10,10,12,14$ $nascover 65:21$ worthless 38:8versus 37:12 128:9 $106:3$ 113:25 114:3 $97:12,12,15$ 99:13wheeler 79:4worthles 59:1vice-chair 47:3 $117:2$ 119:11 $102:16,19$ 110:12wheeler 79:4worthles 59:1View 57:78 72:23 $122:10,20$ 122:4,12 $118:14$ 122:2 123:6 $112:17$ 149:3worth 82:4views 11:3 $126:20$ 129:7 $125:15,22,24$ 128:8 $122:13,14,17,18$ $123:20$ 124:4wide 29:2 123:18writte 135:8violated 56:10 $136:23,24$ 139:7waters 3:19 44:13,20wildlife 24:16,17writte 132:6writte 132:8voice 77:23 128:21wanted 25:3 57:6 $42:17$ 51:11 53:8wildwood 78:24wrote 20:24 110:2volume 26:25 36:1.360:3 73:16 108:358:16 64:9 71:681:10,20wrote 20:24 110:2volumes 100:12wanting 16:15 $138:20$ 151:14 $109:9$ 110:9 $116:20$ volumes 103:12wanting 16:15wating 16:15webs 59:19,20willing 13:20 $92:6,6$ wind 38:14 42:10 $125:11$ 133:20willing 13:20 $92:3 66:5$ $92:3 66:5$ volumes 103:12wanting 16:15wast 13:0:18 $92:20$ willing 13:20 $92:15 52:20$ wat 13:0:5wast 11:19 19:7wes 11:3 0:7:10 $92:15 52:20$ wind 138:14 $92:20 152:20$ <
verbatim 59:6,11,11 133:588:15,21 89:19,20 10:25 104:18 95:24 96:5,7,9 95:24 96:5,7,9 97:12,12,15 99:13 97:12,12,15 99:13 97:12,12,15 99:13 97:12,12,15 99:13 97:12,12,15 99:13 vice-chair 47:3 Vice-chair 47:3 Vice-chair 47:3 117:2 119:11 View 25:7,8 72:23 122:13,14,17,18 126:20 129:7 Views 11:3 violade 56:10 Virus 102:18 violade 56:10 Virus 102:18 violated 56:10 Virus 102:18 violate 16:1,2,11 14:18 visible 17:25 146:1,12,11 14:18 visible 17:25 voice 77:23 128:21 volume 26:25 36:13 00:3 122:2 voluminous 137:13 voluminous 137:14 t133:16 ward 150:8 ward 150:16 ward 150:8 ward 150:16 ward 150:8 ward 150:12 ward 150:8 ward 150:12 ward 150:8 ward 150:12 ward 150:8 ward 150:12 ward 150:8 ward 150:12 ward 150:12 ward 150:12 ward 150:12 ward 150:12 ward 150:12 ward 150:12 ward 150:12 <br< td=""></br<>
133:5       101:25 104:18       95:24 96:5,7,9       73:25       worthwhile 59:1         Vertie 62:3       114:3,9 115:4,9,24       97:12,12,15 99:13       wheeler 79:4       worthy 82:4         Vice-chair 47:3       117:2 119:11       102:16,19 110:12       white 73:24 88:25       78:20 120:14         View 25:7,8 72:23       121:10,20 122:4,12       118:14 122:2 123:6       112:17 149:3       worthy 82:4         views 11:3       126:20 129:7       125:15,22,24 128:8       129:22       write 135:8       write 917 60:8         Vinus 102:18       140:1,2,11 141:18       44:24 94:22       52:22,23 63:21,23       wrofty 917 60:8       wrofty 917 61:8         visibe 17:25       146:1,12 147:6,8,10       waters 3:19 44:13,20       wildlife 24:16,17       116:20       wrog 71:9 114:11         voices 21:3       60:3 73:16 108:3       58:16 64:9 71:6       81:10,20       Wrote 20:24 110:2       Wrote 20:24 110:2         volume 20:25 36:13       117:25 130:9,12,16       112:11 13:8:2       100:3 12:2       107:19 108:11       116:20         voluminous 137:13       wanting 16:15       wast 13:19 19:7       was 51:13 42:29 3:17       William 72:5,6 90:3,5       81:18 87:20         voluminous 137:13       warting 16:15       wast 13:20       112:17:17 120:19       81:18 45:20       91:10:
versus 37:12 128:9 Vertie 62:3         106:3 113:25 114:3 114:3,9 115:4,9,24         97:12,12,15 99:13 99:23,25 100:4,12         wheeler 79:4 wheeler 29:7         worthy 82:4 wouldn't 61:7 66:t 78:20 120:14           vice-chair 47:3 View 25:7,8 72:23         117:2 119:11         102:16,19 110:12         white 73:24 88:25         78:20 120:14           88:24         122:13,14,17,18         123:20 124:4         wide 29:2 123:18         write 135:8           Vinson 1:17 3:8         133:20 135:9         144:8         wild 45:22         writing 9:17 60:8           Virus 102:18         140:1,2,11 141:18         44:24 94:22         52:22,23 63:21,23         write 27:14,21           voice 21:3         60:3 73:16 108:3         58:16 64:9 71:6         81:10,20         wrote 20:24 110:2           volume 26:25 36:13         117:25 130:9,12,16         74:1,3 82:2 93:17         William 72:5,6 90:3,5         81:5 9:15 53:13           voluminous 137:13         wanting 16:15         138:20 151:14         100:9:9 110:9         yrad 30:10 43:12           voluminous 137:13         wanting 16:15         138:20 151:14         109:9:110:9         yrad 30:10 43:12           voluminous 137:13         wanting 16:15         138:20 151:14         109:9:110:9         yrad 30:10 43:12           voluminous 137:13         wanting 16:15         138:20 151:14         106:5,6,7,8
Vertie 62:3         114:3,9 115:4,9,24         99:23,25 100:4,12         wheelers 29:7         wouldn't 61:7 66:           Vice-chair 47:3         117:2 119:11         102:16,19 110:12         white 73:24 88:25         78:20 120:14           View 25:7,8 72:23         121:10,20 122:4,12         118:14 122:2 123:6         112:17 149:3         130:19           views 11:3         126:20 129:7         125:15,22,24 128:8         129:22         write 135:8         write 135:8           Vinson 1:17 3:8         133:20 135:9         144:8         wild 45:22         write 129:14,21         140:8,12           Virus 102:18         146:1,21 147:6,8,10         warted 25:3 57:6         42:17 51:11 53:8         wild wild 45:22         wrong 71:9 114:11           voices 21:3         60:3 73:16 108:3         58:16 64:9 71:6         81:10,20         Wrote 20:24 110:2           volumes 100:12         wantel 25:3 57:6         42:17 51:11 53:8         Wildwood 78:24         Wrote 20:24 110:2           volumes 100:12         wantig 16:15         138:20 151:14         109:9 110:9         Wrote 20:24 110:2           volumes 100:12         wantig 16:15         138:26 151:14         109:9 110:9         Yard 30:10 43:12           volumes 100:12         want 18:1:19 19:7         ways 51:13         willing 13:20         Yard 30:10 43:12
vice-chair 47:3         117:2 119:11         102:16,19 110:12         white 73:24 88:25         78:20 120:14           View 25:7,8 72:23         121:10,20 122:4,12         118:14 122:2 123:6         112:17 149:3         130:19           88:24         122:13,14,17,18         123:20 124:4         130:19         wide 29:2 123:18         write 135:8           View 11:3         126:20 129:7         125:15,22,24 128:8         129:22         writing 9:17 60:8           Vinson 1:17 3:8         133:20 135:9         144:8         wild 45:22         writing 9:17 60:8           Virus 102:18         140:1,2,11 141:18         44:24 94:22         52:22,23 63:21,23         wrong 71:9 114:11           voices 21:3         60:3 73:16 108:3         58:16 64:9 71:6         81:10,20         Wrote 20:24 110:2           volume 26:25 36:13         117:25 130:9,12,16         74:1,3 82:2 93:17         William 72:5,6 90:3,5         8:15 53:13           100:3 122:2         148:12         125:21 133:22         107:19 108:11         19:55 3:13           volume 100:12         wantig 16:15         138:20 151:14         109:9 110:9         10:19 103:13 11           23:6 79:21 111:10         83:18 84:7 103:19         wets 68:25         62:5,6,7,8         yard 30:10 43:12           voluminous 137:13         want 148:3         79
vice-chair 47:3117:2 119:11102:16,19 110:12white 73:24 88:2578:20 120:14View 25:7,8 72:23121:10,20 122:4,12118:14 122:2 123:6112:17 149:3130:1988:24122:13,14,17,18123:20 124:4wide 29:2 123:18write 135:8views 11:3126:20 129:7125:15,22,24 128:8129:22writing 9:17 60:8Vinson 1:17 3:8133:20 135:9144:8wild 45:22write 32:9,14,21violated 56:10136:23,24 139:7waters 3:19 44:13,20wild 45:22wrong 71:9 114:11visible 17:25146:1,12 147:6,8,10way 19:3 36:24 37:467:22 96:6116:20voices 21:360:3 73:16 108:358:16 64:9 71:681:10,20Wrote 20:24 110:2volume 26:25 36:13117:25 130:9,12,1674:1,3 82:2 93:17William 72:5,6 90:3,58:15 9:15 53:1395:6,10 99:17,1913:14 132:21112:16 116:11,12106:5,6,14,1981:18 87:20100:3 122:2148:12125:21 133:22107:19 108:1119:9 110:9volumes 100:12wanting 16:15138:20 151:14109:9 110:913:10voluminous 137:13wants 11:19 19:7ways 51:13willing 13:20yard 30:10 43:12ving 39:20Warden 1:16 3:7 4:6weeks 23:23 141:9wine 17:24108:23 150:2Warden 1:16 3:7 4:6wash 129:1148:19 50:10 68:25wish 129:17:3,431:9 33:17 37:22wait 130:5wash 129:1148:19 50:10 68:25wish 129:17:3,431:9 33:17 37:22Warden's 4:8wash 129:1148:19 50:10 68:25wish 129:17:
$ \begin{array}{ c c c c c c c c c c c c c c c c c c c$
88:24         122:13,14,17,18         123:20 124:4         wide 29:2 123:18         write 135:8           views 11:3         126:20 129:7         125:15,22,24 128:8         129:22         writing 9:17 60:8           violated 56:10         136:23,24 139:7         waters 3:19 44:13,20         wild 45:22         write 125:4         urite 125:4           visible 17:25         146:1,12 147:6,8,10         waters 3:19 44:13,20         wild 45:22         wrong 71:9 114:11           visible 17:25         146:1,12 147:6,8,10         way 19:3 36:24 37:4         67:22 96:6         116:20           voices 21:3         60:3 73:16 108:3         58:16 64:9 71:6         81:10,20         Wrote 20:24 110:2           volume 26:25 36:13         117:25 130:9,12,16         74:1,3 82:2 93:17         William 72:5,6 90:3,5         8:15 9:15 53:13           95:6,10 99:17,19         131:4 132:21         112:16 116:11,12         106:5,6,14,19         81:18 87:20           volumes 100:12         wants 11:19 19:7         ways 51:13         William 72:5,6 90:3,5         8:15 9:15 53:13           ving 39:20         Ward 150:8         Ward 150:8         weeks 22:20         William 138:14         year 20:15 52:20           Wire 1130:5         wash 129:11         48:19 50:10 68:25         wind 138:14         99:23         99:24
Vinson 1:17 3:8       133:20 135:9       144:8       wild 45:22       written 22:9,14,21         violated 56:10       136:23,24 139:7       waters 3:19 44:13,20       wild 45:22       wrong 71:9 114:11         visible 17:25       146:1,12 147:68,10       way 19:3 36:24 37:4       52:22,23 63:21,23       wrong 71:9 114:11         voice 77:23 128:21       wanted 25:3 57:6       42:17 51:11 53:8       Wildwood 78:24       wrone 20:24 110:2         voices 21:3       60:3 73:16 108:3       58:16 64:9 71:6       81:10,20       W.C 2:21 4:14 6:1         volume 26:25 36:13       117:25 130:9,12,16       74:1,3 82:2 93:17       106:5,6,14,19       81:18 87:20         100:3 122:2       148:12       122:21 133:22       107:19 108:11       109:9 110:9       yard 30:10 43:12         volumes 100:12       wanting 16:15       ways 51:13       willig 13:20       yard 30:10 43:12         voluminous 137:13       wante 11:9 19:7       ways 51:13       willig 13:20       yard 30:10 43:12         vjing 39:20       Ward 150:8       weeks 23:23 141:9       wille 138:14       year 20:15 52:20         Warden 1:16 3:7 4:6       weeks 23:23 141:9       wire 17:24       108:23 150:2         wait 130:5       wash 129:11       48:19 50:10 68:25       62:5,6,7,8       year 66:8,17 29:1 <tr< td=""></tr<>
Vinson 1:17 3:8133:20 135:9144:8wild 45:22written 22:9,14,21violated 56:10136:23,24 139:7waters 3:19 44:13,20wildlife 24:16,17140:8,12Virus 102:18140:1,2,11 141:1844:24 94:2252:22,23 63:21,23wrong 71:9 114:11visible 17:25146:1,12 147:68,10way 19:3 36:24 37:467:22 96:6116:20voice 77:23 128.21wanted 25:3 57:642:17 51:11 53:8Wildwood 78:24wrote 20:24 110:2voices 21:360:3 73:16 108:358:16 64:9 71:681:10,20W.C 2:21 4:14 6:1volume 26:25 36:13117:25 130:9,12,1674:1,3 82:2 93:17William 72:5,6 90:3,58:15 9:15 53:1395:6,10 99:17,19131:4 132:21112:16 116:11,12106:5,6,14,1981:18 87:20100:3 122:2148:12125:21 133:22107:19 108:11volumes 100:12wants 11:19 19:7ways 51:13willing 13:20yard 30:10 43:12volumes 100:12wants 11:19 19:7west 59:19,20Wilson 32:18,19 62:461:19 103:13 1123:6 79:21 111:1083:18 84:7 103:19weeks 10:6 22:10wind 138:14year 20:15 52:20111:11 137:4133:16weeks 23:23 141:9wire 17:24108:23 150:2wing 48:379:17,17 120:19window 118:1360:17 66:21 77:24vying 39:20Ward 150:8week 23:23 141:9wire 17:24108:23 150:2Warden 1:16 3:7 4:6weif 4:30:10,14wise 69:6,6year 6:8,17 29:1wist 130:5wash 129:1148:19 50:10 68:25wishes 10:1849:23 64:2,2 66:
violated 56:10136:23,24 139:7waters 3:19 44:13,20wildlife 24:16,17140:8,12Virus 102:18140:1,2,11 141:1844:24 94:2252:22,23 63:21,23wrong 71:9 114:11visible 17:25146:1,12 147:6,8,10way 19:3 36:24 37:467:22 96:6116:20voices 77:23 128:21wanted 25:3 57:642:17 51:11 53:8Wildwood 78:24wrote 20:24 110:2voices 21:360:3 73:16 108:358:16 64:9 71:681:10,20Wc 2:21 4:14 6:1volume 26:25 36:13117:25 130:9,12,1674:1,3 82:2 93:17Willim 72:5,6 90:3,58:15 9:15 53:1395:6,10 99:17,19131:4 132:21112:16 116:11,12106:5,6,14,1981:18 87:20100:3 122:2148:12125:21 133:22107:19 108:11volumes 100:12wants 11:19 19:7ways 51:13willing 13:20voluminous 137:13wants 11:19 19:7ways 51:13willing 13:20vote 14:4 21:13,2146:11 54:5 72:19web 59:19,20Wilson 32:18,19 62:461:19 103:13 1123:6 79:21 111:1083:18 84:7 103:19week 10:6 22:10wind 138:14yard s6:5147:20ward 150:8weeks 23:23 141:9wire 17:24108:23 150:2vying 39:20Warden 1:16 3:7 4:6weight 43:10,14wise 69:6,6years 6:8,17 29:1W 1:16wash 129:1148:19 50:10 68:25wishe 10:1849:23 64:2,2 66:wait 130:5wash 129:1148:19 50:10 68:25wishes 10:1849:23 64:2,2 66:wait 46:3:1wash 129:11weet 25:7,8 102:18women 17:13 107:10124:17 125:3<
Virus 102:18140:1,2,11 141:1844:24 94:2252:22,23 63:21,23wrong 71:9 114:11visible 17:25146:1,12 147:6,8,10way 19:3 36:24 37:467:22 96:6116:20voices 21:360:3 73:16 108:358:16 64:9 71:681:10,20Wrote 20:24 110:2volume 26:25 36:13117:25 130:9,12,1674:1,3 82:2 93:17William 72:5,6 90:3,58:15 9:15 53:1395:6,10 99:17,19131:4 132:21112:16 116:11,12106:5,6,14,1981:18 87:20100:3 122:2148:12125:21 133:22107:19 108:11volumes 100:12wants 11:19 19:7ways 51:13willing 13:2081:18 87:20volt 14:4 21:13,2146:11 54:5 72:19web 59:19,20Willion 32:18,19 62:461:19 103:13 1123:6 79:21 111:1083:18 84:7 103:19week 10:6 22:10wind 138:14yards 56:5111:11 137:4133:16week 10:6 22:10wind 138:14year 20:15 52:20147:20Ward 150:8week 23:23 141:9wire 17:24108:23 150:2wish 11:29 117:3,413:16 37 4:6weight 43:10,14wise 69:6,6years 6:8,17 29:1W 1:16Warden 's 4:8went 28:1 30:18139:237:24 38:11 44:2wash 129:1148:19 50:10 68:25wishes 10:1849:23 64:2,2 64:2,2 64:2,2 64:2,2 66:wati 130:5wash 129:11were 11:07:843:1118:10 119:21wake 63:3wash' 41:11were 11:07:8143:1118:10 119:21wate 63:3wash' 41:11were 25:7,8 102:18women 17:13 107:10124:17 125:355:25 66:11,14,15 </td
visible 17:25146:1,12 147:6,8,10way 19:3 36:24 37:467:22 96:6116:20voice 77:23 128:21wanted 25:3 57:642:17 51:11 53:8Wildwood 78:24wrote 20:24 110:2voices 21:360:3 73:16 108:358:16 64:9 71:681:10,20W.C 2:21 4:14 6:1volume 26:25 36:13117:25 130:9,12,1674:1,3 82:2 93:17William 72:5,6 90:3,58:15 9:15 53:1395:6,10 99:17,19131:4 132:21112:16 116:11,12106:5,6,14,1981:18 87:20100:3 122:2148:12125:21 133:22107:19 108:11volumes 100:12wanting 16:15138:20 151:14109:9 110:9Yvoluminous 137:13wants 11:19 19:7ways 51:13willing 13:20yard 30:10 43:12vote 14:4 21:13,2146:11 54:5 72:19web 59:19,20Willson 32:18,19 62:461:19 103:13 1123:6 79:21 111:1083:18 84:7 103:19week 10:6 22:10wind 138:14year 20:15 52:20111:11 137:4133:16week 10:6 22:10wind 138:14year 20:15 52:2012:10Ward 150:8weeks 23:23 141:9wire 17:24108:23 150:2wight 43:10,14welfare 69:4wish 112:9 117:3,431:9 33:17 37:22wait 130:5wash 129:1148:19 50:10 68:25wishes 10:1849:23 64:2,2 66:2,2 64:2,2 66:wait 130:5wash 129:11west 28:1 30:168witnesses 142:1679:20 114:18,23wait 130:5wash 129:11west 28:13143:1118:10 119:21wait 130:5wash 129:11west 28:13143:1118:10 119:21wait 20:2
voice 77:23 128:21 voices 21:3wanted 25:3 57:6 60:3 73:16 108:342:17 51:11 53:8 58:16 64:9 71:6Wildwood 78:24 81:10,20wrote 20:24 110:2 W.C 2:21 4:14 6:1volume 26:25 36:13 95:6,10 99:17,19131:4 132:21 131:4 132:21112:16 116:11,12 125:21 133:22Nilliam 72:5,6 90:3,5 112:16 116:11,1281:10,20 W.C 2:21 4:14 6:1volumes 100:12 voluminous 137:13 vote 14:4 21:13,21 23:6 79:21 111:10wants 11:19 19:7 46:11 54:5 72:19 46:11 54:5 72:19ways 51:13 web 59:19,20107:19 108:11 109:9 110:9yard 30:10 43:12 yard 30:10 43:12111:11 137:4 147:20 vying 39:20133:16 Warden 1:16 3:7 4:6 
voices 21:360:3 73:16 108:358:16 64:9 71:681:10,20W.C 2:21 4:14 6:1volume 26:25 36:13117:25 130:9,12,1674:1,3 82:2 93:17William 72:5,6 90:3,58:15 9:15 53:1395:6,10 99:17,19131:4 132:21112:16 116:11,12106:5,6,14,1981:18 87:20100:3 122:2148:12125:21 133:22107:19 108:11volumes 100:12wanting 16:15138:20 151:14109:9 110:9yard 30:10 43:12voluminous 137:13wants 11:19 19:7ways 51:13willing 13:20yard 30:10 43:1223:6 79:21 111:1083:18 84:7 103:19website 68:2562:5,6,7,8yard s6:5111:11 137:4133:16week 10:6 22:10wind 138:14year 20:15 52:20147:20Ward 150:8week 23:23 14:9wire 17:24108:23 150:2ying 39:20Ward 150:8weet 28:1 30:18139:237:24 38:11 44:2wait 130:5wash 129:1148:19 50:10 68:25wishes 10:1849:23 64:2,2 66:waiting 46:2 61:16washed 67:5 77:1272:23 116:8witnesses 142:1679:20 114:18,23walk 28:17 30:2sastewater 2:19 5:16:22,25 144:8,12,15wet 43:13127:24124:17 125:355:25 66:11,14,156:22,25 144:8,12,15wet 43:13127:24129:12
95:6,10 99:17,19 100:3 122:2       131:4 132:21 148:12       112:16 116:11,12 125:21 133:22       106:5,6,14,19 107:19 108:11       81:18 87:20         volumes 100:12 voluminous 137:13 vote 14:4 21:13,21 23:6 79:21 111:10       wants 11:19 19:7 83:18 84:7 103:19       ways 51:13 web 59:19,20       willing 13:20       yard 30:10 43:12         111:11 137:4 147:20       133:16       week 10:6 22:10       wind 138:14       yards 56:5         vying 39:20       Ward 150:8       weeks 23:23 141:9       wire 17:24       108:23 150:2         W       11:16       Warden 1:16 3:7 4:6       weight 43:10,14       wise 69:6,6       years 6:8,17 29:1         W 1:16       wash 129:11       48:19 50:10 68:25       wish 112:9 117:3,4       31:9 33:17 37:22         waiting 46:2 61:16       washed 67:5 77:12       72:23 116:8       witnesses 142:16       79:20 114:18,23         waik 28:17 30:2       wastewater 2:19 5:1       West 25:7,8 102:18       143:1       118:10 119:21         walk 28:17 30:2       wastewater 2:19 5:1       West 25:7,8 102:18       127:24       124:17 125:3         55:25 66:11,14,15       6:22,25 144:8,12,15       West 43:13       127:24       129:12
95:6,10       99:17,19       131:4       132:21       112:16       116:11,12       106:5,6,14,19       81:18       87:20         volumes       100:12       wanting       16:15       138:20       107:19       108:11       109:9       100:10       100:10 <th10:10< th=""> <th10:10< th="">       1</th10:10<></th10:10<>
$\begin{array}{c c c c c c c c c c c c c c c c c c c $
volumes 100:12 voluminous 137:13 vote 14:4 21:13,21 23:6 79:21 11:10 111:11 137:4 147:20 wwar 148:3wants 11:19 19:7 46:11 54:5 72:19 83:18 84:7 103:19 website 68:25 week 10:6 22:10 war 148:3138:20 151:14 ways 51:13 willing 13:20 willing 13:20 willing 13:20 Wilson 32:18,19 62:4 62:5,6,7,8 wind 138:14 wind wind 138:14 wire 17:24 wire 17:24 wise 69:6,6 wears 6:8,17 29:1Y yard 30:10 43:12 61:19 103:13 11 yards 56:5 year 20:15 52:20 wind 138:14WWarden 1:16 3:7 4:6 4:10weight 43:10,14 weifare 69:4 
voluminous 137:13 vote 14:4 21:13,21 23:6 79:21 111:10 111:11 137:4 117:20 vying 39:20wants 11:19 19:7 46:11 54:5 72:19 83:18 84:7 103:19 133:16 war 148:3 Ward 150:8 Warden 1:16 3:7 4:6 4:10ways 51:13 website 68:25 week 10:6 22:10 79:17,17 120:19 weeks 23:23 141:9 wind ust 130:16 wait 130:5 waiting 46:2 61:16 wash 129:11 washed 67:5 77:12 washed 67:5 77:12 washed 67:5 77:12 washe 28:17 30:2wants 11:19 19:7 46:11 54:5 72:19 website 68:25 week 10:6 22:10 weeks 23:23 141:9 weight 43:10,14 weifare 69:4 weigh 43:10,14 weifare 69:4 washe 129:11 washed 67:5 77:12 72:23 116:8 washed 67:5 77:12 veer 1107:8 veer 1107:8 talk 28:17 30:2wants 11:19 19:7 43:10ward 30:10 43:12 61:19 103:13 11 yard 56:5 wind 138:14 wire 17:24 wise 69:6,6 wishes 10:18 witnesses 142:16 143:1ward 30:10 43:12 61:19 103:13 11 yards 56:5 weeks 23:23 141:9 wise 69:6,6 wishes 10:18 witnesses 142:16 143:1ward 30:10 43:12 61:19 103:13 11 yards 56:5 year 20:15 52:20 60:17 66:21 77:4 108:23 150:2 wishes 10:18 witnesses 142:16 143:1walk 28:17 30:2 55:25 66:11,14,15wastwater 2:19 5:1 6:22,25 144:8,12,15West 25:7,8 102:18 wet 43:13women 17:13 107:10 127:24124:17 125:3 127:24
vote 14:4 21:13,21 23:6 79:21 111:10 111:11 137:4 147:20 vying 39:2046:11 54:5 72:19 83:18 84:7 103:19 133:16 war 148:3 Ward 150:8 Warden 1:16 3:7 4:6 4:10website 68:25 week 10:6 22:10 weeks 23:23 141:9 weight 43:10,14 weight 43:10,14 wise 69:6,6 wind 138:14 wise 69:6,6 wash 129:11 washed 67:5 77:12 wash 129:11 washed 67:5 77:12 55:25 66:11,14,15web 59:19,20 doi:10 103:13 11 website 68:25 week 10:6 22:10 weeks 23:23 141:9 weight 43:10,14 weight 43:10,14 weight 43:10,14 weight 43:10,14 weight 43:10,14 weight 43:10,14 weight 43:10,14 weight 43:10,14 weight 43:10,14 wise 69:6,6 wishes 10:18 witnesses 142:16 doi:10 19:21 doi:10 19:21 wishes 10:18 doi:10 19:21 doi:10 19:21 weren't 107:8 doi:10 112:11 doi:10 119:21 women 17:13 107:10 doi:10 124:17 125:3 doi:10 124:17 125:3 doi:10 124:17 125:3 doi:10 124:17 125:3
23:6 79:21 111:1083:18 84:7 103:19website 68:2562:5,6,7,8yards 56:5111:11 137:4133:16week 10:6 22:10wind 138:14year 20:15 52:20147:20war 148:379:17,17 120:19window 118:1360:17 66:21 77:4vying 39:20Ward 150:8weeks 23:23 141:9wire 17:24108:23 150:2WWarden 1:16 3:7 4:6weight 43:10,14wise 69:6,6years 6:8,17 29:1W4:10welfare 69:4wish 112:9 117:3,431:9 33:17 37:22W 1:16Warden's 4:8went 28:1 30:18139:237:24 38:11 44:2wait 130:5wash 129:1148:19 50:10 68:25wishes 10:1849:23 64:2,2 66:waiting 46:2 61:16washed 67:5 77:1272:23 116:8witnesses 142:1679:20 114:18,23walk 28:17 30:2sastewater 2:19 5:1West 25:7,8 102:18women 17:13 107:10124:17 125:355:25 66:11,14,156:22,25 144:8,12,15wet 43:13127:24129:12
111:11 137:4 147:20133:16 war 148:3week 10:6 22:10 79:17,17 120:19 window 118:13wind 138:14 window 118:13year 20:15 52:20 60:17 66:21 77:4vying 39:20Ward 150:8 Warden 1:16 3:7 4:6 4:10weeks 23:23 141:9 weight 43:10,14 weight 43:10,14wire 17:24 wise 69:6,6 wish 112:9 117:3,4J08:23 150:2 31:9 33:17 37:22W 1:16 wait 130:5 waiting 46:2 61:16 wake 63:3 wake 63:3 solution 25:25 66:11,14,15Warden's 4:8 6:22,25 144:8,12,15week 10:6 22:10 rest 10:21wind wind wind 138:14 weeks 23:23 141:9year 20:15 52:20 60:17 66:21 77:4W 1:16 wait 130:5 waiting 46:2 61:16 wake 63:3 to any t 41:11 to asservater 2:19 5:1week 10:6 22:10 weeks 23:23 141:9wind 138:14 wire 17:24year 20:15 52:20 60:17 66:21 77:4Warden's 4:8 wait 130:5 waiting 46:2 61:16 wake 63:3 to any t 41:11 to asservater 2:19 5:1week 10:18 to asservater 2:19 5:1 to asservater 2:19 5:1 to asservater 2:19 5:1week 25:7,8 102:18 wet 43:13wind 138:14 wind wind 138:14 to asservater 2:12 4Use 100:100 water 2:12West 25:7,8 102:18 to asservater 2:12week 10:12 to asservater 2:12
147:20 vying 39:20war 148:379:17,17 120:19 weeks 23:23 141:9window 118:1360:17 66:21 77:4WWard 150:8 Warden 1:16 3:7 4:6 4:10weeks 23:23 141:9 weight 43:10,14 welfare 69:4wire 17:24 wise 69:6,6108:23 150:2 years 6:8,17 29:1W 1:16 wait 130:5 waiting 46:2 61:16 wake 63:3 walk 28:17 30:2Warden's 4:8 wastewater 2:19 5:1ween't 107:8 West 25:7,8 102:18 weet 43:13139:2 127:2437:24 38:11 44:2 37:24 38:11 44:2
vying 39:20Ward 150:8weeks 23:23 141:9wire 17:24108:23 150:2WWarden 1:16 3:7 4:6weight 43:10,14wise 69:6,6years 6:8,17 29:1W4:10welfare 69:4wish 112:9 117:3,431:9 33:17 37:22Warden's 4:8went 28:1 30:18139:237:24 38:11 44:2waiti 130:5wash 129:1148:19 50:10 68:25wishes 10:1849:23 64:2,2 66:waiting 46:2 61:16washed 67:5 77:1272:23 116:8witnesses 142:1679:20 114:18,23wake 63:3wasn't 41:11weren't 107:8143:1118:10 119:21walk 28:17 30:255:25 66:11,14,156:22,25 144:8,12,15West 25:7,8 102:18women 17:13 107:10124:17 125:355:25 66:11,14,156:22,25 144:8,12,15wet 43:13127:24129:12
WWarden 1:16 3:7 4:6 4:10weight 43:10,14 welfare 69:4wise 69:6,6 wish 112:9 117:3,4years 6:8,17 29:1 31:9 33:17 37:22W 1:16 wait 130:5 waiting 46:2 61:16 wake 63:3 walk 28:17 30:2Warden's 4:8 wash 129:11weight 43:10,14 welfare 69:4wise 69:6,6 wish 112:9 117:3,4years 6:8,17 29:1 31:9 33:17 37:22W1:16 wait 130:5 waiting 46:2 61:16 wake 63:3 walk 28:17 30:2Washed 67:5 77:12 wastewater 2:19 5:172:23 116:8 weren't 107:8143:1 118:10 119:21Walk 28:17 30:2 55:25 66:11,14,15wastewater 2:19 5:1 6:22,25 144:8,12,15West 25:7,8 102:18 wet 43:13women 17:13 107:10 127:24124:17 125:3 129:12
W 1:16 wait 130:5 waiting 46:2 61:16Warden's 4:8 wash 129:11went 28:1 30:18 48:19 50:10 68:25139:2 wishes 10:18 49:23 64:2,2 66: 143:137:24 38:11 44:2 49:23 64:2,2 66: 79:20 114:18,23 118:10 119:21wake 63:3 wake 63:3 wake 28:17 30:2 55:25 66:11,14,15washed 67:5 77:12 6:22,25 144:8,12,15went 28:1 30:18 48:19 50:10 68:25usinesses 142:16 143:179:20 114:18,23 143:1walk 28:17 30:2 55:25 66:11,14,15wastewater 2:19 5:1 6:22,25 144:8,12,15West 25:7,8 102:18 wet 43:13women 17:13 107:10 127:24124:17 125:3 129:12
wait 130:5wash 129:1148:19 50:10 68:25wishes 10:1849:23 64:2,2 66:waiting 46:2 61:16washed 67:5 77:1272:23 116:8witnesses 142:1679:20 114:18,23wake 63:3wash't 41:11weren't 107:8143:1118:10 119:21walk 28:17 30:255:25 66:11,14,156:22,25 144:8,12,15West 25:7,8 102:18women 17:13 107:10124:17 125:355:25 66:11,14,156:22,25 144:8,12,15wet 43:13127:24129:12
waiting 46:2 61:16washed 67:5 77:1272:23 116:8witnesses 142:1679:20 114:18,23wake 63:3wasn't 41:11weren't 107:8143:1118:10 119:21walk 28:17 30:2satewater 2:19 5:1West 25:7,8 102:18women 17:13 107:10124:17 125:355:25 66:11,14,156:22,25 144:8,12,15wet 43:13127:24129:12
wake 63:3wasn't 41:11weren't 107:8143:1118:10 119:21walk 28:17 30:2wastewater 2:19 5:1West 25:7,8 102:18women 17:13 107:10124:17 125:355:25 66:11,14,156:22,25 144:8,12,15wet 43:13127:24129:12
walk 28:17 30:2 55:25 66:11,14,15wastewater 2:19 5:1 6:22,25 144:8,12,15West 25:7,8 102:18 wet 43:13women 17:13 107:10 124:17 125:3 127:24124:17 125:3 129:12
55:25 66:11,14,15 6:22,25 144:8,12,15 wet 43:13 127:24 129:12
73.7 127.4   145.13   wetland 33.73 130.7   wondered 87.74   vesterday 43:1
walked 10:7 115:25 watch 128:17 150:11 wonderful 51:6,8 yield 27:7,16 40:7,
walking 13:5,21 watchdog 135:12 wetlands 8:9,9,11,13 wondering 35:14 46:20 53:5 72:7,
17:10 27:25 33:2 watched 103:15 15:1 33:13 54:13 wooded 14:17 young 72:5,5,6 90:
146:9 118:12 54:14,15 56:25 woods 17:25 90:5 107:23 127
walkway 66:11 watching 57:10 79:20 57:1,3 word 104:12 113:15 youth 38:25
wall 81:24 water 4:25 6:22,24 We'll 38:11 137:17,21 y'all 35:6,7 37:11
Walter 32:13,14 78:3         7:3,6,9,10,20,23         we're 10:8 17:4 18:15         words 36:22 92:7         41:22 42:2 45:8
78:5,6 81:12,25 13:24 15:1,2 16:9 30:7 31:8 42:15,21 98:12 99:1 115:10 61:9 128:25 129
115:12         136:22,24         17:13,19         18:2         46:2         61:4,15         62:13         115:15         129:23         138:11
want 2:25 10:7,9,20 20:13 24:19 25:5 73:3,4,25 77:2,4,5 work 65:15,25 80:20
10:21 11:16 14:6,7 26:2,6,17,21,24 77:16,17,18,19,24 87:4 107:11 108:9 Z
16:12,16 17:15 30:1,6,8,12,19 33:3 78:7 82:22 83:19 113:19 118:5 zero 38:12
16:12,16         17:15         30:1,6,8,12,19         33:3         78:7         82:22         83:19         113:19         118:5         zero         38:12           18:8,17         19:3,4         21:5         33:4         34:7,20         35:2,3         84:22         100:20         104:8         121:15         140:16         zone         15:13
16:12,16 17:1530:1,6,8,12,19 33:378:7 82:22 83:19113:19 118:5zero 38:1218:8,17 19:3,4 21:533:4 34:7,20 35:2,384:22 100:20 104:8121:15 140:16zone 15:1327:18 29:14 31:235:19,25 36:2,23,24104:24 105:1,14,15worked 37:21 124:16zoned 17:1 28:7 84
16:12,16 17:1530:1,6,8,12,19 33:378:7 82:22 83:19113:19 118:5zero 38:1218:8,17 19:3,4 21:533:4 34:7,20 35:2,384:22 100:20 104:8121:15 140:16zone 15:1327:18 29:14 31:235:19,25 36:2,23,24104:24 105:1,14,15worked 37:21 124:16zoned 17:1 28:7 8432:5,8,9,10,11,2139:5 43:18,24 44:6105:16,16 109:17124:1687:14
16:12,1617:1530:1,6,8,12,1933:378:782:2283:19113:19118:5zero38:1218:8,1719:3,421:533:434:7,2035:2,384:22100:20104:8121:15140:16zone15:1327:1829:1431:235:19,2536:2,23,24104:24105:1,14,15worked37:21124:16zoned17:128:784:2232:5,8,9,10,11,2139:543:18,2444:6105:16,16109:17124:1687:1487:1432:22,2333:3,3,4,744:11,14,2545:5,10110:11,1,4,15113:11working44:1565:620.221:11
16:12,1617:1530:1,6,8,12,1933:378:782:2283:19113:19118:5zero38:1218:8,1719:3,421:533:434:7,2035:2,384:22100:20104:8121:15140:16zone15:1327:1829:1431:235:19,2536:2,23,24104:24105:1,14,15worked37:21124:16zoned17:128:784:2232:5,8,9,10,11,2139:543:18,2444:6105:16,16109:17124:1687:1487:1432:22,2333:3,3,4,744:11,14,2545:5,10110:11,14,15113:1working44:1565:628:2,341:9,2433:1235:439:845:10,18,2249:2113:19,20116:6,12107:6,8,15108:5,628:2,341:9,24
16:12,16 17:1530:1,6,8,12,19 33:378:7 82:22 83:19113:19 118:5zero 38:1218:8,17 19:3,4 21:533:4 34:7,20 35:2,384:22 100:20 104:8121:15 140:16zone 15:1327:18 29:14 31:235:19,25 36:2,23,24104:24 105:1,14,15worked 37:21 124:16zoned 17:1 28:7 8432:5,8,9,10,11,2139:5 43:18,24 44:6105:16,16 109:17124:1687:1432:22,23 33:3,3,4,744:11,14,25 45:5,10110:11,14,15 113:1working 44:15 65:687:1433:12 35:4 39:845:10,18,22 49:2113:19,20 116:6,12107:6,8,15 108:5,628:2,3 41:9,2440:8,10 54:15,2253:3,4 54:9,17,18118:5 126:22 127:6127:22,25 130:1842:10,11,12 63:2
16:12,16 17:1530:1,6,8,12,19 33:378:7 82:22 83:19113:19 118:5zero 38:1218:8,17 19:3,4 21:533:4 34:7,20 35:2,384:22 100:20 104:8121:15 140:16zone 15:1327:18 29:14 31:235:19,25 36:2,23,24104:24 105:1,14,15124:16zoned 17:1 28:7 8432:5,8,9,10,11,2139:5 43:18,24 44:6105:16,16 109:17124:16soned 17:1 28:7 8432:22,23 33:3,3,4,744:11,14,25 45:5,10110:11,14,15 113:1working 44:15 65:6soning 16:20 21:1133:12 35:4 39:845:10,18,22 49:2113:19,20 116:6,12107:6,8,15 108:5,628:2,3 41:9,2440:8,10 54:15,2253:3,4 54:9,17,18118:5 126:22 127:6127:22,25 130:1842:10,11,12 63:256:7 58:11 59:1154:19,21,23 55:11128:1 139:19 147:5141:1084:21,25 87:2,9
16:12,16 17:1530:1,6,8,12,19 33:378:7 82:22 83:19113:19 118:5zero 38:1218:8,17 19:3,4 21:533:4 34:7,20 35:2,384:22 100:20 104:8121:15 140:16zone 15:1327:18 29:14 31:235:19,25 36:2,23,24104:24 105:1,14,15121:15 140:16zoned 17:1 28:7 8432:5,8,9,10,11,2139:5 43:18,24 44:6105:16,16 109:17124:1687:1432:22,23 33:3,3,4,744:11,14,25 45:5,10110:11,14,15 113:1working 44:15 65:687:1433:12 35:4 39:845:10,18,22 49:2113:19,20 116:6,12107:6,8,15 108:5,628:2,3 41:9,2440:8,10 54:15,2253:3,4 54:9,17,18118:5 126:22 127:6127:22,25 130:1842:10,11,12 63:256:7 58:11 59:1154:19,21,23 55:11128:1 139:19 147:5141:1084:21,25 87:2,960:17,20 61:1,5,7,855:17 64:22,23,24147:25 148:3,5,8works 77:2093:20 138:17
16:12,16 17:1530:1,6,8,12,19 33:378:7 82:22 83:19113:19 118:5zero 38:1218:8,17 19:3,4 21:533:4 34:7,20 35:2,384:22 100:20 104:8121:15 140:16zone 15:1327:18 29:14 31:235:19,25 36:2,23,24104:24 105:1,14,15121:15 140:16sone 15:1332:2,2,23 33:3,3,4,739:5 43:18,24 44:6105:16,16 109:17124:1687:1432:22,23 33:3,3,4,744:11,14,25 45:5,10110:11,14,15 113:1working 44:15 65:687:1433:12 35:4 39:845:10,18,22 49:2113:19,20 116:6,12107:6,8,15 108:5,687:1440:8,10 54:15,2253:3,4 54:9,17,18118:5 126:22 127:6127:22,25 130:1842:10,11,12 63:256:7 58:11 59:1154:19,21,23 55:11128:1 139:19 147:5141:1084:21,25 87:2,960:17,20 61:1,5,7,865:2,4,6,8,21 66:1,2we've 34:21 39:7world 112:16 147:2393:20 138:17
16:12,16 17:1530:1,6,8,12,19 33:378:7 82:22 83:19113:19 118:5zero 38:1218:8,17 19:3,4 21:533:4 34:7,20 35:2,384:22 100:20 104:8121:15 140:16zone 15:1327:18 29:14 31:235:19,25 36:2,23,24104:24 105:1,14,15121:15 140:16zoned 17:1 28:7 8432:5,8,9,10,11,2139:5 43:18,24 44:6105:16,16 109:17124:16soned 17:1 28:7 8432:22,23 33:3,3,4,744:11,14,25 45:5,10110:11,14,15 113:1working 44:15 65:687:1433:12 35:4 39:845:10,18,22 49:2113:19,20 116:6,12107:6,8,15 108:5,628:2,3 41:9,2440:8,10 54:15,2253:3,4 54:9,17,18118:5 126:22 127:6127:22,25 130:1842:10,11,12 63:256:7 58:11 59:1154:19,21,23 55:11128:1 139:19 147:5141:1084:21,25 87:2,960:17,20 61:1,5,7,855:17 64:22,23,24147:25 148:3,5,8works 77:2093:20 138:17

Huey L. Bang, RMR, CRR (228)452-4403

	· · · · · · · · · · · · · · · · · · ·		 · · · · · · · · · · · · · · · · · · ·
\$30,000 73:19	4		
<b>\$65,000</b> 73:19	4 106:7 112:18		
405,000 75.17			
#	40 5:19 12:25 13:20		
#1147 151:19	13:22 17:11		
#1147 151:19	<b>40-acre</b> 11:25		
	400 43:6 64:10		
1	48 29:2 47:3		
1 15:15	<b>49</b> 5:7 9:10 29:7		
100 15:18,22 112:13	34:10,22 35:6		
1080 15:19	65:17,17 66:25		
112 5:5 28:13	05.17,17 00.25		
13 150:10	5		
13th 13:16			
14 15:3 23:18,24 59:9	<b>50</b> 34:13		
	<b>50-acre</b> 35:10		
140:9	<b>55</b> 9:10 25:17 34:9		
14th 140:10,14	35:11		
1500 7:12			
17 151:23	6		
<b>18</b> 25:9 26:2,20 29:7	60 76:7,13 150:2		
18th 13:11	625 40:5		
<b>1958</b> 62:9			
<b>1966</b> 27:25 104:2	7		
	<b>7:00</b> 1:10		
2	7:00 1:10		
<b>2</b> 18:14 63:16 112:19	8		
		2	
<b>2:30</b> 136:11,14	8 121:15		
20 43:11	8th 12:12 13:10,14		
<b>20,000</b> 73:20	14:2 25:10		
200 25:19	80 13:22 17:12	1	
<b>2003</b> 1:10 8:15 12:12			
77:4	9		
<b>2005</b> 151:23	9/11 116:9,10 117:12		
21st 136:11,14			
23 102:9,13			
24th 40:5			
<b>25</b> 29:1,22 50:16			
-			
75:19			
<b>25th</b> 11:17			
<b>28</b> 121:15			
<b>28th</b> 1:11 18:13 33:15			
60:19 102:7			
<b>2810</b> 1:11			
3			
<b>3rd</b> 15:9			
<b>30</b> 1:10 <b>22</b> :13 118:10			
119:21 145:9,14			
150:2			
<b>30th 69:20</b>			
<b>30-day</b> 22:13			
300 42:22			
3114 46:17			
<b>33rd</b> 4:17 5:5,19 7:12			
<b>34th</b> 1:11 4:18 5:6			
15:21,22 28:13			
146:11			
3503 103:25			
	1	1	1
39501 1:12			

## URIGINAL

EIVI. W.

	OCT 0 7 2003
1	MISSISSIPPI DEPARTMENT OF ENVIRONMENTAL QUALITY
2	
3	HARRELD PIT
4	
5	PUBLIC HEARING
6	
7	
8	
9	
10	Held at 7:00 p.m. on September 30, 2003, at
11	28th Street Elementary School, 2810 34th
12	Avenue, Gulfport, Mississippi 39501.
13	
14	
15	Representing the Mississippi Department of Environmental Quality:
16	Jerry W. Cain Billy Warden
17	Michelle Vinson Phil Bass
18	Michael Bograd Roy Furrh
19	
20	
21	
22	
23	Reported By: Huey L. Bang, RMR, CRR
24	
25	

Simpson Burdine Migues & Bang (228)452-4403 Post Office Box 406, Pass Christian, MS 39571

A

MR. JERRY CAIN:

1

2	Before we begin, I would like to
3	identify some elected officials that I
4	recognize in the audience. Excuse me,
5	Representative Frances Fredericks is here.
6	Councilwoman Ella Holmes-Hines. Senator
7	Deborah Dawkins. And Chris LaGarde is here
8	representing Representative Taylor's office.
9	Whenever you do this, you always risk not
10	seeing someone, so if I have overlooked someone
11	I will be happy to recognize you now. Okay.
12	Thanks. Let's go ahead and get started.
13	Ladies and gentlemen, as I said,
14	I am ready to begin this hearing. I am Jerry
15	Cain, the head of the environmental permits
16	division of the state pollution control office.
17	This hearing by the State Department of
18	Environmental Quality regards the proposed
19	issuance of a wastewater discharge permit and
20	the modification of the mining permit
21	associated with the operation of the W.C. Fore
22	Trucking, Inc. Harreld Pit.
23	This hearing is to receive your
24	comments on any proposed permits and related
25	permitting issues. I want to emphasize that

these are draft permits and were created as a 1 basis for the purpose of discussion and 2 3 evaluation. This hearing follows a review by staff engineers and geologists that has taken 4 5 over six months. 6 At the table with me tonight are 7 Mr. Billy Warden, Mr. Phil Bass, Ms. Michelle Vinson, Mr. Michael Bograd, and Mr. Roy Furrh. 8 All of these staff members and a number of 9 others that participate in the development of 10 11 these draft permits. 12 The decision in these matters will be made by the environmental quality 13 permit board. The permit board is created by 14 Mississippi law for the purpose of issuing or 15 denying under such conditions and limitations 16 17 as it may prescribe environmental protection permits to control or prevent the release of 18 19 contaminants into the air and waters of the 20 state. 21 None of us here are on the permit We are the staff to the permit board. 22 board. 23 The composition of the permit board is established by law. As I said, none of the 24 25 permit board members are here tonight, and I

1	can later this evening, if you care to,
2	identify those positions that compose the
3	permit board, but in an interest of time I
4	think we will go on.
5	As the hearing begins tonight,
6	Mr. Warden of the pollution control staff will
7	briefly describe the draft permits. After Mr.
8	Warden's presentation we will then begin
9	receiving comments.
10	MR. BILLY WARDEN:
11	As Mr. Cain just mentioned, the
12	purpose of this hearing is to take comments
13	from the public regarding the permit
14	application submitted by W.C. Fore Trucking,
15	Incorporated regarding a proposed mining
16	project. The proposed project is located in
17	Gulfport near the intersection of 33rd Street
18	and 34th Avenue and it's referred to as the
19	Harreld Pit.
20	All surface mines in Mississippi
21	that affect four acres or more must obtain a
22	surface mining permit from the Mississippi
23	Environmental Quality Permit Board. In
24	addition, a national pollutant discharge
25	elimination system water permit is also

required for the management of all wastewater 1 associated with mining operations. 2 3 The applicant's property on which 4 the proposed mine is located consists of approximately 112 acres located north of 33rd 5 Street and east of 34th Avenue. 6 The actual mining area is limited to approximately 49 7 acres located on the southern portion of this 8 9 property. 10 Natural drainage from this property flows to two different receiving 11 12 Approximately one half to two-thirds streams. of the property flows to the north into an 13 unnamed tributary of Turkey Creek. 14 The southernmost portion of the property drains to 15 16 the south into an unnamed tributary of 17 Brickyard Bayou. 18 The applicant also owns approximately 40 acres just south of 33rd 19 20 The mining permit application requires Street. 21 the applicant to submit operational and design details describing the method by which the 22 mining will be conducted and how the land will 23 be reclaimed after mining activities have been 24 25 completed.

W.C. Fore Trucking, Incorporated 1 proposes to excavate sand by utilizing a 2 tracked excavator which will load the sand 3 4 directly into trucks. The mining material will then be transported off site primarily to the 5 6 Port Authority property in Gulfport. The 7 mining operation is anticipated to be completed in approximately three years. 8 9 Upon completion the applicant 10 proposes to reclaim the mine as a lake. The banks of the lake will be appropriately sloped 11 12 and all other areas disturbed by the surface mining operation will be graded and planted 13 14 with grass. The mining permit does require 15 that a performance bond be maintained for 16 reclamation costs. The bond will not be fully 17 released until at least two years after reclamation is complete. 18 19 Second permit required of this

operation is a national pollutant discharge elimination system permit, or NPDES permit which regulates both storm water and wastewater associated with mining activities. The storm water is the rainfall which comes into contact with the disturbed areas. And the wastewater

> Simpson Burdine Migues & Bang (228)452-4403 Post Office Box 406, Pass Christian, MS 39571

6

is the groundwater that will be pumped out of 1 2 the excavation during mining operations. The primary water contaminant 3 associated with mining operations is sediment. 4 5 The permit application contains a design which directs all water runoff into sedimentation 6 7 ponds be constructed at the southeast corner of the property so that the sediment will be 8 allowed time to settle before the water is 9 10 discharged off site. The water from the sediment pond is proposed to be piped under 11 33rd Street and then approximately 1500 feet to 12 the southeast where it will be discharged into 13 14 an unnamed tributary of Brickyard Bayou. No discharge from this disturbed area of the 15 operation will be directed towards Turkey 16 Creek. 17

The proposed draft NPDES permit 18 requires that the company implement a storm 19 water pollution prevention plan which includes 20 21 the use of berms, silt fences, hay bales, and 22 other approved best management practices to control storm water runoff. The draft permit 23 also requires that the discharge from the 24 sedimentation pond be sampled and analyzed for 25

biological oxygen demand, total suspended solids, oil and grease, and PH. Sampling and analysis will occur twice per month and reported monthly. The facility must also report the discharge flow rate at the time of sampling.

1

2

3

4

5

6

7 The proposed mining area has been 8 configured to minimize the number of acres of 9 wetlands that will be impacted. The wetlands which are impacted will be excavated only. 10 No filling of wetlands has been proposed, 11 12 therefore, the Corps of Engineers has determined that a wetlands permit will not be 13 required for this project. 14

15 In May of 2003, W.C. Fore 16 Trucking, Incorporated submitted its surface 17 mining permit application to the department. The application was reviewed by the 18 19 department's office of geology staff. The application was determined to be complete and 20 was presented to the environmental quality 21 permit board in June. The permit board granted 22 the surface mining permit, however, it's 23 24 conditioned on the applicant obtaining other 25 environmental permits prior to beginning

operation.

1

2

3

4

5

6

As allowed by state law, an evidentiary hearing was requested regarding the issuance of this permit. The hearing will be conducted by the permit board prior to the initial decision becoming final.

7 Since the surface mining permit was issued, the proposed project has been 8 9 altered including a reduction in the number of 10 acres proposed from 55 to 49, and the submittal of a revised reclamation. An amended 11 application has been submitted to the office of 12 geology. Again, the purpose of this hearing is 13 to receive comments regarding the permit 14 15 actions requested by W.C. Fore, Incorporated, which I just described. All comments received 16 17 here tonight and those received in writing will be thoroughly considered before any 18 recommendation by the staff is made to the 19 environmental quality permit board. 20 Thank you. MEMBER OF THE AUDIENCE: 21 When will the comment hearing be 22 held? 23 MR. JERRY CAIN: 24 25 At the end of this hearing.

_	
1	MEMBER OF THE AUDIENCE:
2	You can't mail them in, the
3	comments have to be turned in tonight?
4	MR. JERRY CAIN:
5	If you get them in by the end of
6	the week, Friday. Councilman Jenkins, I think
7	you walked in, I want to recognize him.
8	We're now ready to receive your
9	comments. Because many people want to comment,
10	we ask that you keep your comments as brief as
11	possible and that you focus on the
12	environmental issues, since that's the subject
13	of this hearing. We will take comments in the
14	order that you registered. We will take first
15	comments of those individuals who indicated
16	they would like to comment on the registration
17	form. After that we will receive comments from
18	anyone who wishes to comment that has not
19	already commented. Finally, we will open the
20	floor to anyone who may want to have additional
21	comments. I want to make it clear that all
22	comments and concerns will be thoroughly
23	evaluated prior to the staff making their final
24	recommendation to the permit board. It is very
25	important to remember that a hearing record is

1	being established tonight to be presented to
2	the state environmental permit board.
3	For your views to be considered
4	by the board it is necessary that you comment
5	at a microphone so it can be recorded by the
6	court reporter to be presented to the board.
7	Again, please use the microphones as you make
8	your comments. We will begin with Ms. Deborah
9	McGee.
10	DEBORAH MCGEE:
11	List name and address or just
12	MR. JERRY CAIN:
13	Just your name.
14	DEBORAH MCGEE:
15	Deborah McGee. And I have in my
16	hand a folder of information I want included in
17	the minutes. And they are one, a May 25th
18	article that was in The Sun Herald titled
19	Gulfport contractor wants to build park. And
20	in that article, I highlighted some areas, I
21	will not read everything in my hand, that's why
22	I'm giving them to you to include. It says
23	that he plans, which is Mr. Fore, to turn the
24	resulting hole after he has mined it into a
25	lake surrounded by a 40-acre park. Fore said

he would install a fence around the property, provide landscaping, and build a pavilion. The city would have to pay for other amenities, such as a tennis court, a ball field, he said. Also, he said he would have little use for the one million dollar property once the dirt is excavated, and he believes the surrounding community would benefit from a park.

1

2

3

4

5

6

7

8

9 A hole in the ground, and this is his quote, a hole in the ground doesn't have 10 any value, he said. 11 A park has value. That's 12 in there. On August the 8th, 2003, there was a meeting between Mr. Fore that he presented his 13 ideas of the excavation area to representatives 14 15 of the community, also DEQ was there, the Corps 16 of Engineers, Representative Gene Taylor's 17 office, Trent Lott, and I think Thad Cochran's office was in attendance there. And in that 18 19 meeting the community didn't have anything to 20 say, the only thing we were doing was listening 21 to his presentation because we had not had a conversation with him. 22 And in that, I'm just 23 going to highlight some parts of it. And that 24 was when he presented the plan that he is going to mine 40 acres, and also he said he will turn 25

it into a park, some of the area, and donate it 1 2 to the city. Mr. Fore's plans for the park, he 3 said, was an open-air pavilion, fence will 4 remain around it, surface walking track, and 5 landscaping. Also he said he would provide a 6 7 performance bond to the city. We had questions 8 from the floor that was there. As I say, at the conclusion of that meeting, what we did was 9 took those minutes from the August 8th meeting 10 and had a community meeting on August the 18th. 11 12 In the community meeting we presented to the community Mr. Fore's minutes from the August 13 8th meeting. And from the community meeting 14 15 that was presented, and also Mr. Fore called me 16 on August the 13th to do an addendum to the 17 meeting that he had before our community meeting to say some more things that he would 18 That was he said he is put in the park. 19 willing to put a 40 acre stocked lake, concrete 20 picnic tables, half mile asphalt walking track, 21 a 40 by 80 open pavilion with cover, 22 23 landscaping, and an electrical aerate system to blow air into the water to create a ripple 24 effect so that mosquito eggs won't hatch. 25

> Simpson Burdine Migues & Bang (228)452-4403 Post Office Box 406, Pass Christian, MS 39571

13

Well, in that meeting from the 1 2 community, from this August 8th meeting, his 3 addendum and everything, the community resounded -- unanimously vote to reject the 4 5 mining of the lake in the community. And we did not just say we don't want a lake, we said 6 7 okay, we have to have reasons why we don't want the lake. We said the safety of our children. 8 9 The park will be surrounded by six residential areas, an elementary school, and churches. 10 This facility will not be kept or manned by the 11 city. The City of Gulfport has, through its 12 own admission, can't support the park it 13 currently has -- the parks it currently has. 14 The future of the community, the 15 area will become a haven for crime because the 16 park is wooded and isolated, and to use for an 17 example the Cloud Point Park. It has become a 18 19 crime haven and the residents are trying to get it closed. 20 This project will cause flooding 21 22 in the Meadowpark edition to the City of Health hazards from the dust in the 23 Gulfport. area, allergies, asthma. There is currently no 24 25 infrastructure in the area. Concern about the

water quality after destruction of the wetlands and the water will be redirected to Brickyard Bayou, and the city is currently having a 14 million dollar buyout for some of the areas surrounded by Brickyard Bayou because of flooding. And the six-feet fence that Mr. Fore is proposing to put up is not adequate to secure the lake from children.

1

2

3

4

5

6

7

8

25

9 On September the 3rd we had a 10 community meeting with Mr. Fore, and in that 11 meeting Mr. Fore presented the map that -- of 12 his proposed site. And he talked about the 13 buffer zone, the sloping and everything, so we had various questions to him. 14 We told him, Number 1, this six-foot fence is not adequate, 15 16 make it eight foot. Also, we asked questions 17 and was concerned about the lake being too 18 close to residential areas. It's 100, by Mr. Fore said, it's 1080 feet from the apartments. 19 20 That's too close when you have children. How 21 far is it from 34th Street? I think that's 22 34th Avenue. It's 100 feet. That's a community that's full of people. 23 24 So, also, the park will not be

> Simpson Burdine Migues & Bang (228)452-4403 Post Office Box 406, Pass Christian, MS 39571

supervised, will only be supervised by Mr. Fore

as long as he has it. When it goes to the 1 2 city, that's where supervision stops at. So in that we had various concerns to him and also, 3 Jerry, you were there, you explained DEQ's role 4 in this because there were concerns of -- we 5 are concerned about who is going to look after 6 us if we suffer this park and the lake, who is 7 8 going to look after us once the mine is done, 9 the water is left there and the flooding is 10 there?

11 But also I was told that, okay, Deborah, you all don't want the lake. 12 13 The reality is, permits may be granted and you 14 may get a lake. So you need to get above the 15 point of not wanting the lake and discuss what 16 do you want in the area if there is a lake. 17 Well, we come up with a list for that, too, since you asked us, you know, we were asked to 18 19 come up with that.

But in attendance in our zoning and planning meeting, I must say, we have been misled by the city and by Mr. Fore because we attend the council meetings, and the newspaper article that I read, everything says a park could go there eventually after the lake.

Well, in planning we learned the area is zoned industrial and a park is not allowed there. So what are we going to be left with, just a big open lake and no amenities for us if we're stuck with it.

1

2

3

4

5

But being obedient, I said, okay, 6 we will come up with some things if we are 7 8 stuck with it. And some of these things were 9 listed he had agreed to, that is a half mile 10 asphalt walking track with three to four 11 benches strategically placed around it. A 40 12 by 80 open pavilion with cover and with men and women bathrooms and a water fountain. At least 13 two barbecue pits, because it's a park, you 14 want to have fun if you got to go there. 15 Α stocked pond to have fishing. Concrete tables 16 and benches. Lighted park area, landscaping, 17 18 playground equipment, fence and swings, a slide 19 for the children. A water spigot close by the barbecue pits for clearance. The park to be 20 21 manned by city employees for safety, and to 22 keep the grounds cleaned. Before Mr. Fore turn 23 the park over to the city to remove the barbed 24 wire from the top of the fence and clear the 25 woods around the lake area so it can be visible

from the park area to deter illegal activity. Install concrete covers to remove water from the area, and for the beauty of it add a fountain in the middle of the pond and give us something decent.

1

2

3

4

5

But that's what we were asked to 6 do is if we have a lake to put a park, but we 7 don't want a lake in this area. It is 8 9 detrimental to the community. We have our children's safety at risk. You have trucks 10 that will be passing there constantly. How can 11 the children learn? This school right here, 12 28th Street School is on that -- below level 13 for the no child left behind. They're Level 2. 14 So and we're going to add that extra noise 15 there, they're still going to be left behind 16 some more. So we don't want it. 17

Also, MDOT have had various 18 meetings, many meetings with this community for 19 the north/south connector road coming through 20 Now, with the north/south connector road here. 21 MDOT has talked to my church, St. John Baptist 22 Church, and that surrounding area there they 23 Well, Mr. Fore's 24 are proposing to buy out. project is going to drastically affect that. 25

1	The community can benefit from an MDOT buyout,
2	because the church is older, the community is
3	older, and we don't want to stand in the way of
4	progress, we don't want that reputation.
5	That's why we say okay, the city needs to grow,
6	we will sell out for MDOT.
7	Mr. Fore wants his project for
8	the city to grow again, but who is going to
9	grow? Mr. Fore is going to grow. With MDOT,
10	MDOT, we will benefit from a buyout, from Mr.
11	Fore we will be hampered by a flood out. So
12	say no. We ask you to say no to Mr. Fore's
13	lake. Thank you.
14	MR. JERRY CAIN:
15	Thank you, Ms. McGee.
16	Councilwoman Ella Holmes-Hines.
17	ELLA HOLMES-HINES:
18	Thank you. I also would like to
19	thank Deborah for those comments. I was able
20	to have one of those community meetings where I
21	was in attendance and there was a resounding no
22	to the, I call it a lake, a pond, a hole, a
23	pit. I mean, it has various names that has
24	changed since its inception. When Mr. Fore
25	came before city hall in this discussion of a

park, this is was over a million dollars that 1 2 would be placed in this park, to my 3 understanding. When there was an interview 4 done by the Sun Herald, it indicated that the 5 city would have to do all of these amenities. 6 Well, being a second-term council person, I'm 7 well aware of the budget constraints with the City of Gulfport. And I know very well that we 8 9 are struggling hard to keep the parks that we do have. We are also struggling hard 10 11 financially. So I know for sure that the City of Gulfport is not in a position at this time, 12 nor do we see based on the water rates that are 13 increasing and based on that we increased 14 15 property tax last year that we will be able to 16 only give consideration to this project. From there, listening, and 17 reading, and understanding what this issue is,

reading, and understanding what this issue is, which we will probably have an opportunity to hear this in a full city council discussion in our second meeting of October, we were told at that time that we would have leisure services to come out and to speak with the community. Well, in two or three letters that I wrote, I never received a response nor did the city

leisure services department meet with the citizens that eagerly came to city hall trying to get their voices heard. And in that meeting they had a very hard time trying to allow them an opportunity to say they did not want this permitting process to take place.

1

2

3

4

5

6

24

25

7 With that happening, we decided that we would start meeting in little concepts 8 of meeting, but there was no city discussion 9 from leisure services. I do not feel that the 10 city will be able to place a park there. 11 And that's the reason I offered a motion of 12 13 reconsideration to get the vote for 14 Holmes-Hines out of this picture, because I 15 know we can't afford this. From that discussion has gone on 16 17 from planning, my understanding is that they 18 denied it at this time. Zoning, which approved it, and it will then come before city council. 19

20 My understanding is before you, DEQ, get 21 involved in this, you have to have a vote of 22 confidence from the City of Gulfport; is that 23 correct?

MR. JERRY CAIN:

Well, what we have to have is any

permit issued of local approval. 1 ELLA HOLMES-HINES: 2 At this time you do not have 3 local approval based on our planning 4 commission. And I would hope that once that 5 this hearing is taking place, that we could 6 have an opportunity to give you more comments. 7 I was concerned very much when you said that 8 9 your written comment period will be at the end Why is that such a short period? of this week. 10 MR. JERRY CAIN: 11 Actually there's been a notice of 12 30 days, a 30-day period is when traditionally 13 people submit written comments. 14 ELLA HOLMES-HINES: 15 Can you expand that time? 16 MR. JERRY CAIN: 17 Sure I can. 18 ELLA HOLMES-HINES: 19 It would be most helpful to do 20 Because today you gave a written text, that. 21 of course, that was not in the library for 22 public disclosure and so, therefore, those 23 comments that you gave we would like an 24 opportunity to review those and give comments 25

That would be very helpful. on that. 1 But many 2 citizens are here today stating their 3 opposition. I have already gone on the record 4 and the City of Gulfport we speak through our minutes. And Holmes-Hines in the 5 6 reconsideration vote decided that this is not 7 going to be something that is going to benefit 8 the area since I cannot get a leisure service 9 director or a leisure service person to even 10 come in and speak to the citizens that this is 11 impacting. And that's very irregular in the 12 business of the City of Gulfport. They should be able to have access to that director or to 13 14 the mayer to give those comments, as well as myself and the council which they have not been 15 able, outside of hostility, to give those 16 17 comments. So I would hope that you extend that period at least 14 days would be helpful. 18 And 19 we appreciate -- you are giving that acceptance 20 today? MR. JERRY CAIN: 21 22 Yes, ma'am. I'm comfortable with 23 giving you two additional weeks, so that will be 14 days from now, I don't have a calendar. 24

25

ELLA HOLMES-HINES:

I greatly appreciate that. 1 On your permitting board, how are they chosen? 2 MR. JERRY CAIN: 3 They are, and I can go through 4 5 and tell you who they are, they are heads of agencies -- first of all, they're established 6 7 by statute. And they are heads of agencies identified as having interest in environmental 8 concern. 9 ELLA HOLMES-HINES: 10 Can you give us those. 11 MR. JERRY CAIN: 12 I can tell you. By law the 13 permit board is composed of the Chief of the 14 Bureau of Environmental Health with the State 15 Department of Health, the Director of Wildlife, 16 Fisheries -- the Department of Wildlife, 17 Fisheries and Parks, the Director of the Office 18 of Land and Water Resources within the 19 Department of Environmental Quality, the 20 21 Supervisor of the State Oil and Gas Board, the Director of the Department of Marine Resources, 22 the Director of the Office of Geology in the 23 Department of Environmental Quality, and the 24 Commissioner of Agriculture and Commerce. 25

## ELLA HOLMES-HINES:

1

Thank you. The other comment I 2 wanted to make is Brickyard Bayou. I'm 3 concerned about the selection of the two 4 million gallons water per day. Brickyard Bayou 5 is in an area where I, as a representative, 6 7 have an area called Bayou View West. Bayou View West had to be bought out in the tune of 8 18 million dollars because of the flooding in 9 We started at 8th Avenue and then that area. 10 we moved across Hewes Avenue. But one of the 11 things that was most tragic is that that 12 cleanup process of Brickyard Bayou did not 13 14 assist in those homes bought, buyout. We were told that in order to look at leaving those 15residents near Brickyard Bayou, we would need 16 at least 55 million dollars. 17 So I'm concerned now that we have 18 gone through uprooting over 200 families and 19 now we are saying we are still able to 20 discharge two million gallons per day. 21 Now, if I was the federal 22 government and FEMA, I would be looking for 23 some of the money back, because that tells me 24 that maybe we didn't do our homework well 25

enough because it should not be able to accept 1 2 anymore water based on an 18 million dollar 3 buyout, and now here today we are hearing that 4 two million gallons will be placed into this facility. Have you issued any of the concerns 5 about the water being able to take on this type 6 of excess? 7 8 MR. JERRY CAIN: 9 I think what your question is have we considered whether or not two million 10 gallons a day will contribute to flooding, is 11 12 that your question? ELLA HOLMES-HINES: 13 That's correct. 14 15 MR. JERRY CAIN: Two million gallons sounds like a 16 lot of water. 17 ELLA HOLMES-HINES: 18 The reason that we think it is is 19 20 because we just completed an 18 million dollar buyout, that it cannot take anymore water. 21 MR. JERRY CAIN: 22 But when you look at -- and it is 23 24 a lot of water, particularly in your category. 25 But in terms of total volume that goes into a

stream like Brickyard Bayou, it represents a 1 2 small amount of flow that goes in that bayou. What we will do is reopen this issue. 3 ELLA HOLMES-HINES: 4 Thank you. Well, you've made two 5 concessions and I'm very happy, and I will 6 7 yield but I will have more comments, thank you, sir. 8 MR. JERRY CAIN: 9 I appreciate the decorum 10 everybody is showing, but we have a lot of 11 speakers so if we could limit our thoughts so 12 that we could go on and get out of here before 13 tomorrow. Mr. Rip Daniels. 14 15 **RIP DANIELS:** I would like to yield right now 16 to the folks in the area. I will speak later. 17 I know they want to speak. 18 MR. JERRY CAIN: 19 Representative Frances 20 Fredericks. 21 **REPRESENTATIVE FRANCES FREDERICKS:** 22 Thank you, so very much. I live 23 in the area, I've been living in the area since 24 I'm in walking distance of the proposed 1966. 25

1 park. I was present when we went before the 2 zoning board and the planning board. The zoning board denied us and favored Mr. Fore. 3 4 The planning board denied Mr. Fore and favored 5 us, and I do have copies of that for you. 6 I also have copies to let you see 7 that this area is not zoned for a park. We have been misled. We cannot have a park there, 8 9 it would have to be rezoned. I would like to 10 talk to you for just a minute about the location of the proposed pit. 11 You are going to be mining an 12 13 area parallel to 34th Avenue. If there is 112 14 acres of land, you do not have to mine that in 15 our face. That will put that pit directly in front of Greater Mount Rest Church and all of 16 17 the children who walk up and down that area to school would have to pass that pit which would 18 be very enticing to the children going up and 19 down that area. 20 21 When you look at this area, you are looking at six residential areas. 22 All have a number of children who attend this school and 23 24 who has to pass up and down this road. When we look at this area, also, and you're talking 25

about digging out there for three years, 25 1 2 feet deep, 48 acres wide, that's going to be a 3 lot of dust and trash in our homes. 4 At the same time, we are talking 5 about a port road being built. MDOT is going to come through this same area putting a 6 highway to take the 18 wheelers off of 49 and 7 place them through our area going to Canal Road 8 9 and up to I-10. That's still going to be a lot 10 of traffic, a lot of trucks, a lot of danger for our children that we can't do nothing about 11 in the construction phase. 12 So I'm telling you, I'm speaking 13 against this project. I do not want it. 14 Ι don't think it's necessary, and I will 15 challenge any of you to show me an area in the 16 State of Mississippi where this type mining has 17 18 gone on in a residential area. You say to me that this is surface mining and I will be the 19 first to tell you, I tell Rose every day, I 20 know nothing about the environment, but when 21 you go 25 feet deep, I think you are a little 22 bit below the surface, and I have a problem 23 with that. 24 25 When we look at two million

gallons of water, I challenge any of you to 1 2 walk out of here and go and follow that road 3 around, that ditch around the railroad to go to Brickyard Bayou, there's not a single ditch, 4 5 and they are ditches, sir, there's not a single ditch in this area can carry that much water 6 7 per month, and we're talking about doing it per day, two million gallons of water per day. 8 We 9 cannot handle it. Every home in the Rosalyn 10 yard will flood, my church will flood, all the churches down this road will flood. We don't 11 have any place for that much water to go. 12 When you hear that Brickyard Bayou has been dug 13 out, I challenge you and anybody that says they 14 dug it out or knows where it was dug, when it 15 was dug or how it was dug, to go look today, 16 it's eroding. Go look at it. The reason I 17 know, I went, it's eroding. And if we are 18 going to put that much water in it, it's not 19 going to help things at all. 20 And I'm asking you to please look 21 To look at this 22 very hard at this project. project when you say we are going to give you 23 something, we are going to give you a park. Ι 24

> Simpson Burdine Migues & Bang (228)452-4403 Post Office Box 406, Pass Christian, MS 39571

challenge that because we don't need a park in

25

We don't need a park. 1 this area. I also 2 challenge the fact and want to know the answer 3 to when we started out you told me one hole was going to be out there, and now I hear there's 4 going to be three holes out there. 5 So I would 6 like to know how many holes are going to be out 7 there, how are they going to be left, and when they're going to be left, and if we're talking 8 9 about three years, that's a long time. MDOT has not given us a time line. 10 But MDOT is going to give us something for their stay. 11 From Mr. Fore we get a hole, and I think we 12 need more than that if you are going to put 13 14 that type of problem on us. So I'm asking you to look at the 15 hazards, to look at the danger to our children, 16 to look at the health hazard to the people 17 18 living in this area, and please deny this 19 permit. MR. JERRY CAIN: 20 Thank you, Ms. Frederick. 21 Eloise Frederick. 22 Let me apologize for the temperature, apparently this 23 24 is set someplace else and we can't control it. 25 So if it gets hot, feel free to take off your

jacket.

1

2

## ELOISE FREDERICK:

3	Good evening. We as the
4	community have spoke as a body and said we do
5	not want a pond nor a park in our community.
6	We hope that the minutes will reflect that we
7	are opposing the pond and the park. Please
8	deny it, we don't want it, we have spoke and
9	said we don't want it, and we are saying we
10	don't want it, and we will continue to say we
11	don't want it. Please deny.
12	MR. JERRY CAIN:
13	Mr. Walter Thomas; am I right?
14	WALTER THOMAS:
15	Let the residents speak first and
16	I will get back.
17	MR. JERRY CAIN:
18	Ms. Mary Wilson.
19	MARY WILSON:
20	Good evening. I would like to
21	say that we do not want this hole, we do not
22	want this death trap, you can call it a lake, a
23	pond, or whatever you want to call it, it's a
24	death trap for our kids. There is enough going
25	on with losing our kids without bringing

something extra in here for them. I live in walking distance of this death trap. I do not want it, I do not want the water backing up in my home, I do not want the water backing up in my church. All these people here, they're not just here for decoration. These people are here and to say we do not want it. Just that plain and simple.

MR. JERRY CAIN:

1

2

3

4

5

6

7

8

9

10

11

21

James Harris.

JAMES HARRIS:

My name Is James Harris. I want 12 to ask are there wetlands on this property and 13 how will they be protected? Please deny this 14 15 permit. 28th Elementary School is one of our most beloved schools. We are concerned about 16 the four years that trucks will be interrupting 17 their studies and potential safety issues of 18 our children. Please deny this permit. 19 Appreciate that. 20

MR. JERRY CAIN:

To answer your question, there are seven acres of wetland that are within the mining permit, and those seven acres have been shown to the Corps of Engineers. Since there

1	will be no filling, only excavation, do not
2	need a Corps of Engineers permit, to my
3	knowledge. Mr. Howard Page.
4	HOWARD PAGE:
5	Good evening. I will try to be
6	brief. I'm going to address three areas here.
7	My first area I'm concerned with is the water
8	quality of the discharge here. And I notice
9	that there's been a change of the plan from 55
10	acres to 49 acres, and that raises a concern
11	with me that I would like to give to any
12	engineers that might be among you. I'm not an
13	engineer, but I understand that at 50 acres a
14	pond is not allowed to be used what's called
15	the rational method for sizing the
16	sedimentation pond, and it seems to me which
17	is going to allow the pollutants, it's the size
18	of the pond that's going to allow the
19	pollutants to precipitate out and theoretically
20	clean water comes out of that pond. It seems
21	to me kind of convenient that we've gone down
22	to 49 acres which has taken us one acre below
23	the threshold, and so I do have some concerns
24	about that.
25	My concern being I don't I

	question the size of that settling pond. Is it
1	-
2	going to clean the water? Is it of an adequate
3	size that allows the dirty water to stay in it
4	for a long enough time? And again, I just want
5	to repeat, it seems very convenient to me that
6	49 acres, I'm sure y'all are more familiar than
7	me about that. But I would like y'all, when
8	you present this to the permit board, to raise
9	that issue. To me they should be held to the
10	standard of a 50-acre pond because they are so
11	close and initially did ask for 55 acres. That
12	can logically only be the reason that they
13	dropped it down to that size is my inference.
14	So on that, I'm also wondering
15	are there going to be aquatic shelves in that
16	sedimentation pond which increase the
17	efficiency of that type of pond, if you have an
18	aquatic shelf. So that's on the ability of
19	that pond to clean the water as it goes into
20	the ditches that are going to carry all of this
21	two million gallons to Brickyard Bayou.
22	My next question is what I'm
23	actually much more concerned about, and that is
24	flooding. And with two million gallons a day,
25	as opposed to considering that much water going

1	into Brickyard Bayou and then flowing into
2	Bernard Bayou, I think that that water should
3	be considered on its impact to the ditches
4	which it will be flowing through every day, an
5	additional two million gallons constantly
6	flowing. If these ditches already have two
7	million gallons in them, then their ability to
8	protect this neighborhood from flooding, which
9	is basically what they're there for, is
10	obviously reduced. So I think that that two
11	million gallons should be looked at in the
12	ditches, not in the bayou, because I'm sure
13	it's fairly able to handle that volume. I
14	don't believe the ditches are.
15	On the flooding issue I know the
16	question I have is as you are introducing two
17	million gallons flowing down the ditches to
18	Brickyard Bayou and out to Bernard, on the
19	Coast here we have the worst storm event we
20	can have is when we have a large tropical storm
21	come in and high tide. This creates tidal
22	flooding. In other words, as opposed to the
23	water flowing to the gulf of to the Sound,
24	the water actually is forced the other way.
25	But once you start digging this pit and start

this engineering and process, these two million gallons are going to be produced. And so I'm very concerned that they're not going to be able to get out, there is just no way during those flooding events, during those storm events, which is what causes flood. So, again, I would like close scrutiny to be put on that to the tidal flooding issue in those ditches.

1

2

3

4

5

6

7

8

9 And to keep it brief, the last 10 thing I would like to look at is the economics of this, because I think that y'all do look at 11 the economic benefit versus the environmental 12 impact of this. And to me, economic benefit is 13 negligible for the community, and as a matter 14 15 of fact it's negative. You have folks who live here in Gulfport, we have a nice community, we 16 have schools and homes, residential areas have 17 18 been established for a long time. And now you 19 are going to have large amounts of heavy truck 20 traffic, you are going to have some loud heavy equipment, heavy pumps being worked. 21 This is going to makes this area less attractive to 22 live in for those four years, or maybe three, 23 but the four years is what I was told the 24 project will go on. So to me I see a very 25

negative economic benefit to everyone in the community, and a sole economic benefit, of course, going to the owner with the mining operation.

1

2

3

4

And my final point is again on 5 economics. It's once this is completed by the 6 owner's admission, the property is basically 7 8 worthless. So once this activity occurs, then 9 whatever else could have been cited there, whatever else value that land could be used for 10 will be gone. We'll get four years of activity 11 and then zero benefit forever into the future. 12 As well, of course, a great deal of cost to the 13 City of Gulfport to maintain this property. 14 So thank you. 15 MR. JERRY CAIN: 16 17 Ms. Arlene Murphy. **ARLENE MURPHY:** 18

19 Good evening. I'm a member of 20 Greater Mount Rest which sits right across from 21 the proposed project you are going to try to 22 build and we are going to try to not get you to 23 build it. Praise God. But anyway, I am 24 opposed to it because of the safety concerns. 25 We do have a large youth department in our

1	church which sits directly across from this
2	project, and our children play out there. In
3	fact, we just had a picnic and we chose, as a
4	body, to have a picnic at a park that did not
5	have a pond, a water, or anything for the
6	safety of the children. Now do you think if
7	we've done that for the children, do you think
8	we want them to have a forever pond or ditch or
9	pit right across from the church? Just think
10	about that. Give it some serious thought.
11	So I'm opposed to this because of
12	safety concerns, the dangers to the children,
13	the proposed community, and everybody that's
14	here tonight.
15	MR. JERRY CAIN:
16	Before I call the next person,
17	let me maybe clarify something to make sure we
18	understand. Department of Environmental
19	Quality is neither a proponent or opponent. We
20	are not vying for the pit. We are not trying
21	to stop the pit. We are trying to apply the
22	rules and regulations of the state to the
23	requested activity. And part of that process
24	is to get public information and input into the
25	record so it can be considered. So please

understand we are neither a proponent or 1 2 opponent of this development. 3 Ms. Martha Magee. Thank you. Okay. I think this says coach -- I'm not sure 4 what it says. 625 24th street, Gulfport. 5 MR. STEPNEY: 6 That's me. 7 I'm going to yield to some of the parent, but I want to make one 8 9 statement and I'm going to come back later. 10 But I want to yield to some of the parents here that's going to affect them because they have 11 children in this area, but I will come back 12 13 later. But that's Stepney, S-T-E-P-N-E-Y. MR. JERRY CAIN: 14 15 Thank you. Ms. Paula Vassey; is that right? 16 PAULA VASSEY: 17 18 My name is Paula Vassey and I'm 19 not near as well prepared as everybody else is. I have some things I would like the DEQ to 20 consider. 21 MR. JERRY CAIN: 22 Ms. Vassey, get a little closer 23 24 to the microphone, I'm sure the court reporter is having a little difficulty hearing you. 25

1	PAULA VASSEY:
2	Is that better?
3	MR. JERRY CAIN:
4	Yes.
5	PAULA VASSEY:
6	I have just a few issues I would
7	like the DEQ to address. One of the facts is
8	the project doesn't have local permitting yet.
9	I attended two meetings, a zoning meeting and a
10	planning meeting, it was turned down. But not
11	only was it turned down, the application wasn't
12	even right. What was advertised was for a
13	park. We asked that that permit application be
14	taken off the board, off the table, and they
15	refused to do that. The permit ap they
16	heard testimony and information was presented
17	on the pit. We ask that that be taken off
18	since it hadn't been applied for. So we would
19	like first and foremost the DEQ to address the
20	issue that this really isn't even a project
21	because it's not a properly applied for
22	project. So any help y'all could give us in
23	getting that taken care of, to be readvertized,
24	a new hearing on both issues of zoning and
25	planning since it was improperly applied for

Г

1 would be a benefit to us.

2	If through any means y'all could
3	keep the general public informed on every time
4	this project is changed, because every time I
5	go to a meeting or hear it, the project
6	changes. We have a hard time keeping up with
7	what's going on. Some of the problems that we
8	think need to be addressed on this would be
9	that the end result to reclaim the property as
10	a park is not allowed in the zoning
11	classification. So it would require a zoning
12	change before. And I think that zoning change
13	needs to be established up front.
14	The other permit would be what
14 15	The other permit would be what we're here for tonight, a mining permit from
15	we're here for tonight, a mining permit from
15 16	we're here for tonight, a mining permit from DEQ. We need copies of the truck routes
15 16 17	we're here for tonight, a mining permit from DEQ. We need copies of the truck routes showing the routes that are traveled. The way
15 16 17 18	we're here for tonight, a mining permit from DEQ. We need copies of the truck routes showing the routes that are traveled. The way we figure the dirt coming out of that pit over
15 16 17 18 19	we're here for tonight, a mining permit from DEQ. We need copies of the truck routes showing the routes that are traveled. The way we figure the dirt coming out of that pit over a three to four-year project, which they said
15 16 17 18 19 20	we're here for tonight, a mining permit from DEQ. We need copies of the truck routes showing the routes that are traveled. The way we figure the dirt coming out of that pit over a three to four-year project, which they said would only be a two-year project, so we need
15 16 17 18 19 20 21	we're here for tonight, a mining permit from DEQ. We need copies of the truck routes showing the routes that are traveled. The way we figure the dirt coming out of that pit over a three to four-year project, which they said would only be a two-year project, so we need some clarification on that. We're talking
15 16 17 18 19 20 21 22	we're here for tonight, a mining permit from DEQ. We need copies of the truck routes showing the routes that are traveled. The way we figure the dirt coming out of that pit over a three to four-year project, which they said would only be a two-year project, so we need some clarification on that. We're talking about minimum of 300 trucks per day traveling

letter to the editor yesterday in The Sun Herald, there's already a traffic problem in this area. I think DEQ is allowed to address quality of life issues here. And when there is already a traffic problem, to implement or allow a permit, another three to 400 trucks per day into a neighborhood that already has a problem should be given some serious consideration.

1

2

3

4

5

6

7

8

9

The weight limits on the truck, 10 they indicated they would be using 20 cubic 11 They never said whether that was yard trucks. 12 wet or dry. We need to make sure that that's 13 monitored and kept within the weight limits 14 These are small residential that are allowed. 15 roads out here. I don't think any of them 16 should have big trucks on them. 17

Two million gallons of water per 18 day, it's not very considerate of DEQ to 19 continue to permit projects in areas that are 20 known for flooding. Ms. Fredericks' house has 21 flooded several times. They live in houses 22 with no carpet because they can't keep the 23 So to insinuate to this particular water. 24 group of people that two million gallons is not 25

> Simpson Burdine Migues & Bang (228)452-4403 Post Office Box 406, Pass Christian, MS 39571

## 43

much, when they know it doesn't take one inch of rain to flood their house out, their sewage overflows, their commodes would be non useable is not really a pertinent or polite comment in this particular neighborhood.

1

2

3

4

5

We think the issue of water 6 quality going into the streams with the testing 7 and monitoring, we think other things should be 8 tested and monitored for just besides PH. We 9 know there is no numerical classification on 10 turbidity of water. If you don't have one 11 established, it needs to be. We understand 12 that most of the waters in this particular area 13 are on the impaired water bodies list. DEO is 14 working to try to establish some CMDLs. Ι 15 don't know if there is one on Brickyard Bayou. 16 I know on Bernard Bayou and some of the other 17 ones turbidity has been a problem. 18

19 Through the recent hearings on 20 DEQ they are trying to de-list the waters in 21 this area. They've been after that for years 22 due to the slow down in economic development. 23 But we have consent decree with EPA and DEQ, we 24 need these waters cleaned up before we permit 25 anymore storm water discharge to continue to

1	flood and put pollutants into our lakes and
2	streams. They are not safe for drinking, they
3	are not safe for swimming, they are not safe
4	for recreation, they're not safe for fishing.
5	This water goes to the Gulf of Mexico. We live
6	down here. We survive off of our tourism
7	industry. Our beaches have been closed I can't
8	tell you how many times. Whatever y'all permit
9	north comes south. We need to look at the
10	issue of polluted water, storm water runoff in
11	a very strict manner. Thank you.
12	MR. JERRY CAIN:
13	Mr. Calvin Jackson.
14	CALVIN JACKSON:
15	Good evening. I am really
16	concerned because I had some comments the other
17	night on this. When you are talking about
18	running that water to Turkey Creek, that's what
19	they said, and that's almost a mile from where
20	the dredging is going to be. And then you are
21	going to Brickyard Bayou. We won't have no
22	wild life within the water. The fish will be
23	gone in Turkey Creek. The fish will be gone in
24	Brickyard Bayou. And Turkey Creek now when it
25	rains just a little bit becomes muddy. And the
1	

1	Corps of Engineers, they haven't done anything
2	yet but we're waiting. But I ask that you all
3	will turn it down like the planning commission
4	because we have no need for it. Thank you.
5	MR. JERRY CAIN:
6	Mr. Blakely.
7	ALBERT BLAKELY:
8	My name is Albert Blakely, and
9	I've lived in this area practically all of my
10	life. And I would just like to say if Mr. Fore
11	really wants to do something that he would seek
12	to get this area rezoned from commercial to a
13	residential area and invest in people to put
14	some homes out there would be the most thing
15	that I see the benefit of out there.
16	MR. JERRY CAIN:
17	Johnny Lee. Johnny Lee. 3114
18	Harrison Drive? Okay. Reverend Arthur Gibbs?
19	ARTHUR GIBBS:
20	Yes, I would like to yield to
21	those who are closer to the proposed area.
22	MR. JERRY CAIN:
23	Senator Deborah Dawkins.
24	SENATOR DEBORAH DAWKINS:
25	Thank you, Mr. Cain, and the

other members who are here. I'm Deborah 1 I'm a state senator for this area, Dawkins. 2 District 48. I'm vice-chair of the Senate 3 Environmental Committee, and I'm also on the 4 public health committee, and I would argue this 5 is an issue that concerns both of us. Some 6 people have a problem making that connection. 7 And there are health impacts I think that would 8 be associated with this project if it were 9 permitted. However, before I go into that, I 10 know it's not customary to ask questions at 11 these meetings, but this -- I only became aware 12 of this meeting anecdotally. I'm sure that the 13 department advertised it properly, I have no 14 doubt of that, but it must have been in the 15 legal section. 16 MR. JERRY CAIN: 17 First off, you can Yes, ma'am. 18 certainly ask questions and we will try to 19 answer them if we have an answer. We were in 20 direct contact with a lot of community leaders, 21 and I also understand that they made some 22 sorted efforts to get people to be aware of 23 this meeting. And, in fact, to this audience 24 we should mention that there was notice. 25

1	
1	SENATOR DEBORAH DAWKINS:
2	I think that this audience is an
3	indication that the people in the community got
4	notice, but and that you tell me that there
5	was legal notice that was given in the legals,
6	but I would argue once again as I often have to
7	the department, that it would be very useful to
8	people outside the community to have some sort
9	of ad that's not in the legals.
10	MR. JERRY CAIN:
11	Yes, ma'am.
12	SENATOR DEBORAH DAWKINS:
13	And you said something about a
14	June hearing which I'm completely unaware of, a
15	June hearing where there was an amended
16	application?
17	MR. JERRY CAIN:
18	I think what we said was that the
19	geology permit went before the June permit
20	board; is that right? And which we know the
21	permit board confirms the issuance of that
22	permit. That was not a hearing.
23	SENATOR DEBORAH DAWKINS:
24	So just for future record, I
25	would like to be notified whenever there is

1	anything to do with this proposed application,
2	whether it be geology, water quality, or
3	anything else. And I'm sure Representative
4	Fredericks would as we both represent this area
5	at the state level. And I think maybe some of
6	your remarks, and I'm sure you didn't mean to
7	do this, Mr. Cain, but some of your remarks
8	about the permit board might have been
9	misleading. Yes, by statute the directors of
10	those agencies are appointed to the permit
11	board, but you all know here when was the last
12	time you saw those directors there? They never
13	come to those meetings.
14	MR. JERRY CAIN:
15	They send their designee.
16	SENATOR DEBORAH DAWKINS:
17	As they always do.
18	MR. JERRY CAIN:
19	That is
20	SENATOR DEBORAH DAWKINS:
21	Well, I've never seen any of the
22	directors there and I've been going seven or
23	eight years. So if you could provide to the
24	people that you have been providing information
25	the names and addresses of all the members who

1	are the designees at the permit board I think
2	that would be very useful to the community so
3	they can communicate with them.
4	MR. JERRY CAIN:
5	Yes, ma'am, we can.
6	SENATOR DEBORAH DAWKINS:
7	With regards to the surface
8	mining, and I think the comments about that
9	were very pertinent. But I was interested when
10	I went to one of the meetings, which I also
11	found out about anecdotally, that on the agenda
12	this was listed as what I guess it is, a strip
13	mine. And although we statutorily call strip
14	mining in Mississippi surface mining, as
15	Representative Fredericks noted, I don't think
16	technically in my opinion something that's 25
17	feet deep qualifies as a surface mine, it's a
18	strip mine. But, okay, just for the sake of
19	argument let's call it a surface mine. I don't
20	know of any other community in Gulfport where a
21	strip mine would be allowed this close to a
22	residential community.
23	Now, the designees on the permit
24	board are going to read this document and they
25	don't know Gulfport like I know Gulfport and

1 like the people here know Gulfport. But there 2 is no other community in the city, maybe up and down the Coast, where a strip mine would be 3 allowed as close to a school, to churches, and 4 5 let me just tell you something about this school, this is a wonderful school. 6 Until I was elected to office I had never spent any 7 time here. But this is a wonderful school, and 8 it provides not only service to the students, 9 10 but a lot of services to the community. And to impact it negatively in any way from a health 11 aspect, environmental aspects, or any other 12 13 ways, the permit board will not be doing a service that it is supposed to do to the 14 15 community.

I appreciate your extension of 16 the comment period, that's not an uncommon 17 thing, and I think that's the least that could 18 19 be offered to the folks here tonight. One thing that I would like to see addressed by 20 that permit applicant is what are the intended 21 I do not -- I haven't seen hours of operation? 22 the permit application, I probably won't have a 23 I probably won't have a chance to read it. 24 25 chance to deal with this again until it goes

before the permit board in Jackson, which I 1 2 promise you I will be there. But the hours of 3 operation should and must be addressed. This is a residential community and we need to know, 4 5 you know, are they planning to operate around 6 the clock six to six, ten to five, what is 7 their intent. 8 Also, Mr. Cain, I think by statute there are a lot of considerations, 9 10 archives and history should look at this community. This is a very historic community. 11 12 It's one of the first African American 13 communities in the State of Mississippi, and 14 archives and history should evaluate it as part of this permit application. 15 I'm also concerned about the 16 17 roads. If anyone thinks the State of 18 Mississippi can afford to keep up this road or 19 expand it or anything else they are sadly 20 mistaken in this year. 21 I don't know from the permit application, as I haven't seen it, if wildlife 22 23 -- if the Department of Wildlife has fully evaluated it. I've seen marine resources who 24 25 has evaluated what's going to be happening with

the impact to Brickyard Bayou. 1 I assume when 2 you put two million of freshwater a day into brackish water that it changes the salinity 3 4 somewhat, although I'm not a water quality 5 expert. I'm going to yield to some of the folks who are here tonight who live in the 6 7 community, but I do represent the community and I will follow this all the way through. 8 Thank 9 you. MR. JERRY CAIN: 10 Mr. Fore, would you like to speak 11 to the hours of operation? 12 W.C. FORE: 13 Approximately nine to ten hours a 14 15 day. MR. JERRY CAIN: 16 17 Mr. Fore said approximately nine 18 to ten hours a day. MEMBER OF THE AUDIENCE: 19 Too long. 20 MEMBER OF THE AUDIENCE: 21 He said something different or 22 23 his lawyer did at the last meeting. MR. JERRY CAIN: 24 Ms. Rose Johnson. 25

ROSE JOHNSON:

1

2	Hi, thank you very much. I'm
3	Rose Johnson. I am state chair of Sierra Club.
4	Mr. Fore owns the property, and ordinarily it
5	would be okay for him to do what he wants on
6	his property, but unfortunately, in this case,
7	the impacts of the proposed dirt pit would
8	significantly impact other people's property.
9	Sierra club has great concerns about water
10	quality, and there are also concerns about the
11	proposed dirt pit would create a blight to the
12	community. We are also concerned about the
13	possibility of wetlands destructions, although
14	you say that it won't affect the wetlands, but
15	we want this to go on the record. Wetlands
16	have a significant value in filtering ground
17	water. This project would pump two million
18	gallons of water a day into Brickyard Bayou,
19	which is an impaired water body.
20	We have noticed in the storm
21	water permit that there are only limits set for
22	total suspended solids in the permit. We want
23	to know what's in the water that's going to be
24	discharged into the bayou? There could be
25	pollutants and contaminants that could harm the

birds, the fish, the shrimp, the crabs, and other aquatic life, or even cause them to leave. The seafood industry is very important to our economy.

1

2

3

4

Because of this proposed dirt pit 5 location and the size, the African American 6 residents are concerned about the increasing 7 flooding from the on-site sediment pond after a 8 heavy rainfall. We have a community that 9 deserves protection. We have many needs in our 10 community such as flood control, water and 11 sewer upgrade, sidewalks, and roads 12 Under DEQ guidelines and improvements. 13 regulations, DEQ is allowed to consider 14 cumulative impacts to communities and 15 infrastructure such as quality of life issues. 16 That includes flooding, air quality, water 17 quality, increased traffic from large trucks 18 that would tear up our streets even worse. 19 Loud noise from heavy equipment operated, and 20 more importantly, this project is too risky. Α 21 child could get hurt in the dirt pit or even 22 This pit is located near several 23 drown. churches, an elementary school where children 24 walk to school. The safety of our children 25

must be paramount.

1

2

3

4

5

6

7

8

9

The residents also fear when the digging process starts it will disrupt the resting place of large rats, snakes, and other reptiles that would invade their yards, homes, and streets and further disrupt the quality of life. We do not want, we do not need a dirt pit or so-called lake regardless of promises made.

Mr. Fore has already violated the 10 public trust and a public slap in the face to 11 DEQ by beginning this project without proper 12 How can we trust Mr. Fore or the city permit. 13 to do as they are supposed to do in maintaining 14 There are alternatives where Mr. this project? 15 Fore can get his dirt. He just has to pay a 16 little bit more to haul it a little bit 17 farther, but that's just the cost of doing 18 Why should thousands of people business. 19 suffer for Mr. Fore to make a large profit from 20 his dirt pit? 21 MR. JERRY CAIN: 22 Thank you, Ms. Johnson. Let me 23

24 clarify something. I did not say there would25 be no wetlands destroyed. What I did say was

there are seven acres of wetlands that will be 1 within the pit. If that's excavated, those 2 3 wetlands will be destroyed, certainly. What I told you was the Corps of Engineers says it 4 doesn't require a permit because under the 5 regulations there is no fill. I just wanted to 6 clarify that. 7 ROSE JOHNSON: 8 Thank you very much, we will be 9 watching. 10 MR. JERRY CAIN: 11 Mr. Booker Natson; is that right? 12 BOOKER NATSON: 13 Yes, sir. My name is Booker 14 Natson, and I have a couple of requests that I 15 would like to make if I could. One is that if 16 it were possible for us to get the names of the 17 people that are on the planning board --18 MR. JERRY CAIN: 19 Permit board? 20 BOOKER NATSON: 21 Yes, sir, the permit board, I'm 22 23 sorry. MR. JERRY CAIN: 24 Yes, sir. 25

1	BOOKER NATSON:
2	I would imagine that someone here
3	is going to report back to the planning board
4	as to what to what took place at this meeting;
5	am I correct?
6	MR. JERRY CAIN:
7	Yes, sir.
8	BOOKER NATSON:
9	Well, I'm sure you are going to
10	state to the planning board that people of this
11	community does not want this pit in their
12	community. And I will appeal to Mr. Fore that
13	if he would reconsider, I understand it's his
14	land, his property, he can do with it like he
15	please, but I would appeal to Mr. Fore that if
16	he could find another way to use this property
17	and this land that's more constructive and more
18	creative to this community, that he would do
19	that, and that everyone in this room have the
20	names where they can contact these planning
21	I continue to say planning board, but I mean
22	the permit board so they can make their
23	their concerns known to the permit board.
24	Thank you, sir.
25	MR. JERRY CAIN:

1 I think it might be worthwhile to reiterate what I said earlier about the 2 3 process. And this process, as I said, is for 4 the purpose of gathering information and 5 getting communities, the public's concerns 6 about this. We are creating a verbatim record 7 by the court reporter. Everything that's said here, everything that's presented, everything 8 that's presented between now and 14 days will 9 10 be presented to each and every permit board 11 member, verbatim. Verbatim. So I just want to 12 make sure that everybody understands that. 13 Because that's really the whole purpose of this meeting is to make sure that this information 14 15 gets to the permit board so that they can have it all to consider as they make a decision. 16 17 Now, in regards to who the permit board members are. I believe if you go to our

18 19 web page it's listed under, when you go to the 20 MDEQ web page, main page, it says permit board, 21 and I believe the members are listed there. But in addition, we will send copies of the 22 members' names and addresses to Ms. Fredericks, 23 is that all right, and Ms. Magee, and then let 24 you disseminate however you care to. 25 Thank

1 you. MEMBER OF THE AUDIENCE: 2 And Ms. Dawkins wanted a copy. 3 MR. JERRY CAIN: 4 Yes, Senator Dawkins, we will 5 6 make sure you get a copy, also. Another one of these names that's 7 hard for me to read the writing. I am going to 8 9 say that this is Marcel Lawty? MARCEL FAIRLEY: 10 Marcel Fairley. 11 MR. JERRY CAIN: 12 Fairley, I'm sorry. 13 MARCEL FAIRLEY: 14 15 Good evening. I own a house in 16 the area, and my daughter lives in that house, and she have a three year old. 17 I do not want that pit. I would like for my granddaughter to 18 be able to go to 28th Street School when she 19 becomes kindergarten, but I do not want that 20 pit for her safety. 21 MR. JERRY CAIN: 22 Is it Edie or Eddie Potts? 23 Russell Boulevard. Elizabeth Potts? 24 ELIZABETH POTTS: 25

1 I just want to say good evening And I was listening to what you 2 everybody. were saying, it's like what you are saying and 3 what we're saying, it doesn't matter because 4 5 you are planning to do what you want to do Now, if it was in your backyard, you 6 anyway. wouldn't want it there either. So now I'm just 7 going to say what I feel because I want to 8 think it's just because y'all come in here and 9 want to take over, do what you want to do, I 10 don't think it's right. 11 Now, I'm going to say it, and 12 like you say, we will get papers back from 13 different things and all of that, but you talk 14 like you are planning to carry on while we're 15 waiting for the papers. So we don't need that. 16 So I didn't say it, I'm just going to say it, 17 because it's not right. Let somebody come in 18 19 your yard and root up where you live and put a big lake there for the kids and things to fall 20 in and get hurt and all of this stuff. 21 Because, see, I don't live down here, but I'm 22 still a part of this. I live a little bit 23 further up the street, but the same thing 24 25 happens to them happens to me whenever there's

a big rain.
MR. JERRY CAIN:
Eugene Hawthorne. Ms. Vertie
Marie Bradley? Ms. Dorothy Wilson? Ms. Carla
Wilson? I said Carla, but it may be Carela
Wilson.
CARELA WILSON:
My name is Carela Wilson, and
I've been here in Gulfport ever since 1958 and
we have had floods. In our floods we lose
things and when storms come we lose things.
And now if this pond be built we sure enough
going to lose things. We're going to lose our
children, and maybe some of us. See, it's
danger. Main thing need building is some
churches to get people's souls saved to go to
heaven. Do that. We will be pleased and God
at our side, not something here to take
people's lives. And if someone be took, won't
even be have time to look up to God ask God
forgiveness. The children won't live to ask
God for forgiveness to go to heaven. That's
what needs to be, is churches. Go around
getting souls saved. He will be pleased in
God's eyesight. And the thing that going on

now, the devil be trying to take over. 1 2 Because he say coming through to destroy and to So that's -- somebody got to wake up, 3 kill. shake up, read the Bible and pray and let God 4 5 lead them what to do, not take on to us, 6 because we are nothing without Christ. We are 7 nothing. Things we do, it's not pleasing 8 Christ. Let him lead, let him guide you. And 9 you will be live right. 10 MR. JERRY CAIN: I hope I have this right, 11 Reverend Laborde; is that right? 12 **REVEREND** LaBORDE: 13 I'm Reverend Oriel LaBorde. The 14 15 first thing I would like to say, we don't want this in the community. Number 2, it's not 16 17 environmentally right. You said that Department of Environmental Protection are 18 sitting on the board to decide this permit. 19 You said that the zoning commission sat on the 20 Wildlife and Fisheries, nothing is 21 board. mentioned of those doing anything about the 22 23 fishery and the wildlife in the lake when it's finished. The environmental, forget it, they 24 25 are totally out of sync. Now when you are

building this thing, which is going to take 1 three years or four years, you are going to be 2 3 having large amount of trucks. There is going 4 to be loud noises that is going to go above the decibel, the allowable decibels for noise 5 pollution definitely. Churches won't be able 6 to hold services, in your home you won't be 7 able to have conversations, then you end up 8 9 with dust pollution. There is no way you are going to be able to -- in a dirt without on 400 10 11 acres without the whole community is going to be filled with dust. Everything is going to be 12 covered with dust. Our cars are going to be 13 covered with dust. Our houses are going to be 14 covered with dust. Our church is going to be 15 covered with dust, we are going to be covered 16 with dust. 17

18 What about the people who has different respiratory problems. 19 There are lot of people with respiratory problems has to be 20 considered. Then the next thing is you are 21 22 going to put -- you have water. A large body 23 of water settling, settling, it breed on --24 Number one, it's no good. That water becomes 25 stagnated, it becomes stinks, and it forms

algae, all these different things form into the 1 2 water. It creates a -- it changes the 3 environmental imbalance in the area, not only water area, but around the area. All of that 4 5 changes. Now during our salvation, during the working period, water is going to be drained 6 7 off to where that's going to the different Now when this water drains, yes, there 8 areas. is one main tributary that's running, but there 9 10 are side streams. These side streams, they are settling holes, breeding holes for mosquitos, 11 not only mosquitos, but snakes, all these 12 different things have to be taken into 13 consideration in granting a permit to do such a 14 You have allowed -- this is a work. 15 residential area close to one of our main 16 highway, our main thoroughfare, which is 49. 49 17 18 on the highway map is listed as a main highway. 19 It's not a small highway. It goes right through town. And you have a large body of 20 water sitting with no protection whatsoever. 21 22 You are just creating danger. You have school areas, we have the children around, and you 23 24 have not given us anything concrete, concrete as to when you are through doing your work with 25

this large body of water sitting here. 1 Now, you supposed to have fenced this water as when 2 3 they build lakes, you know, they build the dams, they put the big large fences around 4 these dams, they have security protection, we 5 wouldn't have any of that. It would be a large 6 -- a big hole sitting there. The bank of this 7 you say you are going to build it and you are 8 going to slope the bank, you may put some 9 landscaping. After a while erosion takes 10 If you go to walk on that walkway that 11 place. they put around the edges of that lake, not 12 13 only the children slipping, but maybe I may slip into there. I may tend to walk on there 14 or walk there and I may slip into that lake. 15 That's one too many. 16 The other problem that I have,

17 the other concern I have is the flooding. This 18 19 area floods. Two years ago we were going to have the Baptist Seminary Conference here at 20 St. Johns. We couldn't have it that same year. 21 It was no major rain, it was just a little 22 We couldn't have it, the place was 23 storm. 24 flooded. We have to go somewhere else. Now 25 you are putting a lake, 49 acres, with all this

water when the rain comes or something, even 1 2 though you build an embankment, that water 3 rises, erodes all the side of the embankment. 4 The next thing you know our house won't be 5 flooded, they will be washed away. I'm speaking as a civil engineer who knows what I'm 6 7 talking about, and environmental concerns. And we got to -- he has left, he has raised a 8 9 concern of sediments in the water. When you 10 build the lake after you have built this thing 11 and you have it, all the water settles on the There are sediments settled inside, bottom. 12 all the dirt and thing that comes and settles 13 on the bottom of that. There is a lot of dirty 14 water that settles there, but you have to give 15 that water enough time to settle itself so that 16 the clearer water can drain off. 17 Now, is there any allowance made 18 There are no allowance made 19 for these things? So I would say emphatically, 20 for these things.

it does not meet the environmental quality, wildlife and fisheries haven't explained themselves as to what they're going to do. Are they going to put some fish in there? Are they going to do different things to keep the

1	water to keep the PH of the water quality
2	okay? That even if we want to fish there we
3	can? It's not addressed. So all we are left
4	with at the end of beside the horror during
5	construction, because during construction is
6	going to be a nightmare, then we have small
7	shops. The small shops in the area usually
8	during construction, they lose customers and
9	have to be closed. These are our these are
10	us trying to make a living. We lost a living.
11	So these are some of the concerns we have. We
12	do not want that horrendous thing in our
13	community.
14	MR. JERRY CAIN:
15	Dale McShawn?
16	DALE McGEE:
17	McGhee.
18	MR. JERRY CAIN:
19	I'm sorry. Yes, sir, Mr. McGhee.
20	DALE McGHEE:
21	You made the statement earlier
22	that you were not an opponent or proponent of
23	this project, but you do have a responsibility.
24	And that responsibility lies in your mission
25	statement. I went on your website, and your

mission statement reads like this. The mission of the Mississippi Department of Environmental Quality is to safeguard the health, safety, and welfare of present and future generations of Mississippians by conserving and improving our environment and in fostering wise, wise economic growth through focused research and responsible regulation. That is your statement.

1

2

3

4

5

6

7

8

9

24

25

10 I grew up in Meadowpark just southeast of here as a child. There is not a 11 12 person or an engineer in this room that knows these ditches better than I do. 13 I caught crawfish, minnows, and tadpoles out of these 14 15 ditches. But one thing that I can remember as 16 a child, that any time that it rained, it would 17 always flood, even today.

Now, my environmental question to you is this, on the southeast portion of Mr. Fore's property, looking south towards 30th Avenue, can you tell me the elevation from his property to the average elevation of Meadowpark elevation?

MR. JERRY CAIN:

I can't.

Simpson Burdine Migues & Bang (228)452-4403 Post Office Box 406, Pass Christian, MS 39571

69

1	DALE MCGHEE:
2	The reason I ask that question is
3	if there is a torrential rain, the worst case
4	scenario, what is going to happen to that
5	water? It is going to run downhill, downhill
6	to where, Meadowpark. That is a question I
7	would like you to address. Thank you.
8	MR. JERRY CAIN:
9	Ms. Betty Magee. Reverend Billy
10	Barnes?
11	REVEREND BILLY BARNES:
12	Good evening. I stand and I
13	believe nothing has been said about the
14	environment. There is no question that it is
15	an environmental hazard. I heard different
16	names, a pit, a ditch, and a lake. First
17	question I want to ask you is why do you want
18	to put a lake on the Gulf Coast? That lets me
19	know that this is not about a park, this is
20	about greed. This is not about the environment
21	because it has been proven that it's an
22	environmental hazard. It's only about greed
23	and someone making a involved decision. If
24	this board make a decision other than what this
25	community has spoken, you all are sticking an

ł

1	unwanted act against people who have spoke
2	against this hazard that you all are about to
3	make a decision. It's very important, the ones
4	we speaking to here, even though the board is
5	not here. It's very important you take this
6	information back to them in the same way that
7	it have been given to you, because if they make
8	any other decision besides deny this permit,
9	they are immoral, they are wrong, and there is
10	no justice and no cause.
11	MR. JERRY CAIN:
12	Mr. Joshua Anderson. Joshua
13	Anderson. Mr. Mark Lee.
14	MARK LEE:
15	Good evening. My name is Mark
16	Lee and I'm a resident here in the City of
17	Gulfport, and I'm also a member of the Anointed
18	Temple Church of God located right down the
19	street here on behind the trucking company.
20	We are very concerned about this particular
21	project that is being taking place in our city.
22	And our residents have already been spoken and
23	they've been said many, many times here
24	tonight, the reason we don't want this project
25	in our community. My question to the board is,

1	why from time to time you continuously come
2	into the black folks' community and bring
3	problems?
4	MR. JERRY CAIN:
5	Mr. William Young. Mr. Young.
6	WILLIAM YOUNG:
7	I yield. I yield my time, that's
8	my pastor over there to speak.
9	MR. JERRY CAIN:
10	Mrs. Sammie Gray.
11	SAMMIE GRAY:
12	Good evening. My name is Sammie
13	Gray, and my question is strictly to DEQ and I
14	would like to know what has the DEQ said about
15	the state tolls crossing this property, and how
16	far above the water level is this. And to Mr.
17	Fore I would also like to say, Mr. Fore, we
18	live in this neighborhood and it's ridiculous,
19	not just you, but anybody who wants to do
20	anything comes to north Gulfport or any black
21	section of our community and just throw
22	something at us. Now, had this been my company
23	and I went behind Bayou View, I don't think I
24	would have even gotten an application. So I
25	don't think it's right for you all to just do

1 whatever that you want to do when it comes to 2 our neighborhood. And you won't develop it, 3 you won't clean it up, we can't get -- we're overcharged taxes, we're flooding now, we can't 4 afford flood insurance, I mean, I live right 5 around the corner here. My grand babies stand 6 7 out here mornings right here to walk to school. Now you talk about a truck passing by. 8 My daughter got to get up at five to get kids 9 ready, but now you got a truck going to run 10 down the street, so I don't think we even 11 should be considering this because this does 12 not happen in your neighborhood, you won't let 13 it happen at Swan Lake, you won't let it happen 14 15 at wherever, but you want to do it in our neighborhood. If you wanted this property, 16 come out here with some real money, talk to 17 these people, and fix it up so we can leave our 18 house where we pay \$65,000 taxes on \$30,000 19 homes, which we can only sell for 20,000. 20 Now you want to come in here and 21 22 put a big pit. This is not right. This is not And there is no concern given to this 23 right. community at all, whether you be black, white, 24 Asian, or whatsoever, we're not even being 25

considered as human beings the way these people 1 are treating us. That's for the city all the 2 way back to Jackson. I thank you, sir. 3 MR. JERRY CAIN: 4 Ms. Gray, if I may, at the 5 beginning, and I did know understand what you 6 said, you asked what about the state tolls, 7 T-O-L-L-S? 8 SAMMIE GRAY: 9 Tolls crossing this property. 10 The other one was how far above 11 the water table is this project? 12 MR. JERRY CAIN: 13 The water table, as I understand 14 it, is three to five feet below the surface. 15 Three to five feet below the surface. 16 MEMBER OF THE AUDIENCE: 17 What is the elevation right now? 18 MR. JERRY CAIN: 19 I don't know what the ground 20 elevation is. We have that in a file. I don't 21 I do know that the personally know it. 22 groundwater is three to five feet below the 23 surface I understand. Dr. Travis Anderson? 24 TRAVIS ANDERSON: 25

I'm a pastor in this area, and 1 did pastor over here, but I'm a pastor in 2 Gulfport, and what I would like to know is, who 3 is going to pay for all this water? The city 4 is half broke now, if they've got money to pay 5 for this, I would like for them to give me some 6 of my money back. 7 MR. JERRY CAIN: 8 Is your question who is going to 9 10 pay --TRAVIS ANDERSON: 11 This two million gallons of water 12 a day going to cost money? 13 MR. JERRY CAIN: 14 This is not water that comes from 15 the tap or from a pipe, this is water that is 16 produced from the groundwater. As I said, 17 that's three to five feet below the surface, so 18 when you are digging a maximum of 25 feet, 19 which this project is for, so you are going to 20 hit groundwater three to five feet below. So 21 it's going to produce water. And to be able to 22 mine that water will have to be discharged. 23 TRAVIS ANDERSON: 24 Next question I have, why are 25

these projects, as someone else has stated, 1 always coming to the black community? Is there 2 another area other than our area that some 3 holes could be dug, and if there are, why 4 Thirdly, it's good aren't they being pursued? 5 for all of us to be here, but it would be 6 better for us to call 60 Minutes or PrimeTime, 7 This is worse than the worst Dateline, CNN. 8 This is a joke that should never nightmare. 9 I'm happy that have been told. I'm opposed. 10 all of these folks showed up. I hope that they 11 go home, call their different representatives, 12 call 60 Minutes, get on the computer and send 13 some e-mails, maybe we can get some real crowds 14 down here. I think what has happened here is I 15 think you all have stirred up some folks that 16 probably you shouldn't have stirred up. Ι 17 don't think it's going to get no better. Ι 18 think it's going to get a lot worse. And my 19 suggestion would be to the rest of our friends 20 and neighbors is we all bus folks into the next 21 meeting and we all make sure that we get some 22 cameras that's going to stay throughout the 23 meeting and make sure there's some from out of 24 I think folks out of the State of town. 25

Mississippi need to know some of the things 1 we're trying to do to some of our 2 neighborhoods. It's ridiculous. 3 But we're still in the year 2003, 4 what we're still trying to do and pull off in 5 our communities. Snakes and everything else is 6 going to be coming out of there. Who is going 7 to pay for the first child that drowns in that 8 If Mr. Fore would want to make some water? 9 money, why don't he insure that if anything 10 happen, any disaster, any homes flood, any 11 homes washed away, I know this man, anybody, we 12 ought to ask him who is going to pay for this? 13 Is he going to pay for it, or you all, the 14 board that's going to pass this, are they going 15 to have some insurance in case, listen, we're 16 going to do it anyway, but what we're going to 17 do, we're going to be responsible if any child 18 gets drowned in that water, we're going to make 19 sure that family never works again, never have 20 to live in this community. This is a 21 ridiculous act. And I don't know about the 22 other, I think everybody -- I voice the 23 sentiment of everybody, we're outraged. 24 MR. JERRY CAIN: 25

> Simpson Burdine Migues & Bang (228)452-4403 Post Office Box 406, Pass Christian, MS 39571

77

_	
1	I want to go back to the people
2	that deferred when their names were called
3	first. Mr. Walter Thomas, would you like to
4	speak now?
5	WALTER THOMAS:
6	My name is Walter Thomas. And
7	it's hard for me to believe that we're having
8	this discussion tonight. There were some
9	people asking a question earlier about were
10	there any other dirt pits located within
11	residential areas, and I'm quite sure you know
12	where they are, here in Gulfport.
13	Now, in Orange Grove about three
14	blocks from my house is a dirt pit. And I want
15	to tell you that these dirt pits were put there
16	back when the county, when Orange Grove was in
17	the county. However, they back there, and
18	there's a lot of holes back there. And I think
19	if anybody here would go up there and look at
20	these dirt holes, you wouldn't have to stand
21	around and think long about what the city need
22	to be made about putting a hole in this
23	community. Now what's interesting about these
24	holes, they back up to one of these Wildwood
25	Subdivision, and it's one straight large drop

1	
	and the fast hothing but ground. The
2	kids go over there and play and they've had a
3	lot of incidents. As a matter of fact they had
4	a kid get killed over there on a four wheeler.
5	They had a kid get drowned over there in the
6	lake. And they always having problems, and the
7	residents where these trucks go in and bring
8	out dirt, which happens to be one of Mr. Fore's
9	
10	
11	
12	
13	real serious problem in Gulfport, it's kind of
14	corrupt, you know. Our elected officials down
15	here only don't care about the citizens, only
16	about the dollars. So when they failed last
17	
	week, or week before last to get approval from
18	planning, there was an appeal. Now, I can tell
19	you right now how that appeal is going to
20	happen. I've been watching for eight years.
21	The vote is going to be four to three or five
22	to two. That's how it's going to come out. It
23	happens like that all the time. Okay.
24	Now, generally what happens down
25	there, the mayor and our city council members

Simpson Burdine Migues & Bang (228)452-4403 Post Office Box 406, Pass Christian, MS 39571

79

only care about people with dollars. 1 So we know -- well, except one, okay. We know 2 3 exactly how it's coming. Your board is the only one going to get a chance to make a just 4 decision because I know you are going to have 5 to make it. Mr. Fore is going to get his 6 approval from planning once he have an override 7 from the city council. The only thing going to 8 9 happen is he is going to get tied up in court. So that's what going to happen before the fight 10 even gets started. He can get the planning, 11 but it's going on to court before it comes to 12 you for your approval. We do not have a city 13 of leadership here that is doing very much for 14 the citizens. 15

As a matter of fact, just a few 16 months ago the mayor of this city called this 17 community we are standing in here tonight dumb 18 That gives you some kind of bastards. 19 indication of how things work. There is no 20 trust here for the government, I can tell you 21 that right now. But to go back and talk about 22 23 the dirt pits that are located over in Orange Grove, consider what you are going to do right 24 here in this community which is a much larger 25

area. Orange Grove where the pits are all kind 1 2 of back in the back, but they all still have to come through the residential area. Here you 3 are putting it right smack dab of all these 4 people, kids, schools, and churches. 5 Doesn't make sense. 6 MR. JERRY CAIN: 7 8 I want to make sure I know where 9 this pit is you are talking about. In the Orange Grove community is near Wildwood 10 Subdivision. 11 12 WALTER THOMAS: Ask Mr. Fore to give you the 13 address, sir. It's on Ladner Road where it is, 14 15 but Mr. Fore can tell you exactly where it. MR. JERRY CAIN: 16 You said it was --17 W.C. FORE: 18 Jerry, I don't own the pit over 19 there against Wildwood. 20 MR. JERRY CAIN: 21 What you said was, what you 22 described, shear cliff, it's what's called a 23 24 high wall. WALTER THOMAS: 25

1 It's an unsightly thing next to a 2 house. And the way that you go up in there and 3 go around in that thing is really not very worthy of -- the people that own the property 4 back there would have a hard time selling the 5 house, no doubt about it. 6 7 MR. JERRY CAIN: 8 Reverend Davis, would you like to 9 speak? **REVEREND DAVIS:** 10 First before I say 11 Thank you. 12 anything, I would like to ask, because I'm a pastor of the Faith Missionary Baptist Church, 13 but also represent the alliance. 14 I would like 15 for the alliance and every minister in the 16 house who would stand, to stand right now, and 17 some who are standing to raise your hand. 18 Thank you, brothers. Now, these brothers are here, as 19 well as myself, because some live in the 20 community, we pastor people in the community, 21 and we are here because we're black. All this 22 23 conversation has been taking place I, like others, have sat here and wondered, is this 24 25 really meaning anything, or is it just a bunch

1	of hot air? Let me ask you, this panel here,
2	you all live here or somewhere else?
3	MR. JERRY CAIN:
4	Everyone here lives in the
5	Jackson area.
6	REVEREND DAVIS:
7	So we already have two strikes
8	against us besides what Brother Thomas said,
9	money. We have people who don't live here.
10	Secondly, we have people here to catch the heat
11	who don't make the decision. I would like for
12	the record to show that when you present this
13	to this board, ask them this question, how many
14	of them would want this in their neighborhood?
15	We would like to question the addressed, also,
16	what's going to happen to the property value of
17	these houses in this neighborhood if Mr. Fore
18	is allowed to do what he wants to do?
19	We understand also that we're at
20	this level right now tonight because the people
21	who are supposed to represent our people
22	continue to do what they always do. I want to
23	say tonight since there are so many of us here,
24	we need to make sure that the folks downtown
25	representing us need to start representing us.

Mr. Thomas had said it's all 1 2 about money and we know that to be true. In fact, we need to start making sure that folk 3 who are black going to represent start 4 There is a question in my representing us. 5 mind, if I understand correctly, this property 6 was not first zoned for what Mr. Fore wants lis 7 that correct? 8 MR. JERRY CAIN: 9 That's my understanding, yes, 10 sir. 11 **REVEREND DAVIS:** 12 All right. If that be true, 13 unless I am missing something, there are 14 15 supposed to be some letters that go out to the citizens of that neighborhood so that if you 16 have an objection to it it can be addressed. 17 What happened to the letter? 18 MR. JERRY CAIN: 19 The department does not make 20 21 those decisions. Zoning is a local issue that's decided by city government. So we're 22 That's a parallel not part of that process. 23 process that goes on locally, and part of the 24 zoning issue and planning is to determine --25

local people to determine the appropriateness 1 2 of an activity in an area. And as you very correctly pointed out, it should be determined 3 by local people, not by people in Jackson. So 4 that's a process that the councilwoman 5 described as going forward, and it will be 6 appealed eventually to the city council. We 7 don't deal with that in Jackson. 8 So I'm not familiar with their 9 process if they send letters out or how they 10 give their notice. I can't address that. 11 **REVEREND DAVIS:** 12 With all due respect to you, sir, 13 I understand you don't know the answer to that, 14 but perhaps Ms. Hines. 15 ELLA HOLMES-HINES: 16 The process should have afforded 17 those residents an opportunity to receive 18 letters that this was a discussion for special 19 exception use for an I-1. It has been upon the 20 discussion of Mrs. Fredericks, Senator Dawkins, 21 and myself to try and run ahead, the reason I 22 say Senator Dawkins is that she has been so 23 helpful with keeping a discussion with the 24 agencies of communication for things that is 25

very helpful as well as Mrs. Fredericks has 1 been untirely running this information to get 2 to get to all of the constituency. That was 3 not her charge, but she did that, Mrs. 4 Fredericks, and paid her money to do that. The 5 notification should have come from the City of 6 Gulfport, and some notification other than 7 legal notice should have come from DEQ. But 8 Mrs. Fredericks and others took upon themselves 9 to notify people that are here today, and 10 that's really very sad. What if we had not 11 gotten involved as what the pastor is telling 12 you, is that you would have had a record that 13 would have been documented by minimally those 14 15 who are in the area. If you don't do the planning as

16 the minimum was done, legal notice for DEQ, the 17 minimum was done for the City of Gulfport, you 18 are not going to get a great population of 19 people who are going to tell you what they need 20 and what they do not want. So it is important. 21 The city did not follow it, I'm very sure of 22 that, and we have a tendency to do that quite 23 often of not notifying adjacent areas, but we 24 also have in our ordinance a discussion that 25

makes it very limited to those who are 1 accessing the particular discussion of zoning 2 and planning, which is not correct. But we 3 didn't do our work in the City of Gulfport, 4 neither did DEQ in notifying about this 5 meeting, sir. 6 **REVEREND DAVIS:** 7 Best I can tell, if I understand 8 correctly, zoning did not send out any letters? 9 ELLA HOLMES-HINES: 10 No. 11 **REVEREND DAVIS:** 12 But if we want to put a church in 13 an area that was not zoned for it, the Gospel, 14 we would need the permission for the citizens 15 to put a church there to save souls but a man 16 My final can put a ditch there to take a soul? 17 comment is really a question, Mr. Fore, would 18 you want this in your neighborhood? 19 W.C. FORE: 20 What I propose to put in would be 21 very, very nice and it would upgrade the 22 neighborhood. 23 **REVEREND DAVIS:** 24 If you don't want it in your 25

neighborhood, it's not qualified to be in our 1 neighborhood. 2 MR. JERRY CAIN: 3 I appreciate your comments, but 4 please direct the questions and comments to the 5 We do not want to have interchange podium. 6 back and forth. We want to try to do this in 7 order and make sure we keep a record of all the 8 comments that are made. Mr. Paul Gates. 9 PAUL GATES: 10 I've only been here for a few 11 minutes, you know, and listening at the 12 reverend and all the other people speak on 13 this, you know, it's been my estimation of 14 every time someone, you know, want to put 15 anything bad as opposed to something good, 16 whatever, they come to the black neighborhoods 17 They come to the black and things. 18 neighborhoods when we got property, homes or 19 whatever, they go down to the tax office, they 20 come there, they want to get our home, get our 21 properties and stuff like that. It leaves a 22 As opposed to like bad taste in your mouth. 23 the ditch being in Bayou View or some place 24 where a majority of white people live, so far 25

as middle class and things like that, then you 1 go down to the black people, what they got, 2 what they try to build on and everything and 3 you put things in their neighborhood. You 4 don't ask their permission to do anything, you 5 You don't ask no one just do things. 6 permission, how they feel about this, how they 7 feel about that, you just do things. But then 8 when we need and grieve, you give that hand 9 there, but are you feeling us? Are you really 10 feeling what we feel inside? We got eyes, we 11 got dreams, we got kids and grand kids, we have 12 all that. We would like to get along to the 13 point wherever you put your hand in mine and I 14 put my hand in yours, it's about something, 15 it's about each other, it's about real, it's 16 about our dreams and your dreams together, not 17 taking, not dumping things over on us that we 18 don't want. Putting things on us that we don't 19 There is a trust level there that's want. 20 21 really bad. When you look at someone, someone 22 is looking at you, also. And you need to step 23 up to the plate for what's real and don't give 24 us this garbage, because that's what it is, 25

1	that's all.
2	MR. JERRY CAIN:
3	Reverend Gibbs. Mr. William
4	Young? Johnny Lee I'm sorry, Mr. Young?
5	WILLIAM YOUNG:
6	No, no, Reverend Davis spoke for
7	all the pastors. I was part of that group.
8	MR. JERRY CAIN:
9	Johnny Lee? Mr. Rip Daniels?
10	RIP DANIELS:
11	Good evening. And I've always
12	said that there are simple answers to complex
13	questions. I've got some simple questions that
14	I think merit some answering. It's more than
15	obvious that what the people here are saying,
16	that the quality of life that they're
17	experiencing here environmentally is already
18	bad. My question is, is whether there has been
19	an environmental study on this area before the
20	hole?
21	MR. JERRY CAIN:
22	No.
23	RIP DANIELS:
24	Well, then my next question is,
25	the environmental impact study that you're

doing is going to determine whether the hole 1 will adversely impact a community that hasn't 2 been studied; is that not true? 3 MR. JERRY CAIN: 4 There is no requirement for an 5 environmental impact study. What we are 6 reviewing is whether or not the application 7 submitted to DEQ for the activity is complying 8 with the law. The law does not require an 9 environmental impact study. 10 RIP DANIELS: 11 Is it proper for the citizens of 12 this area to request that a study be done on 13 this area prior to any approval of a permit for 14 this project? 15 MR. JERRY CAIN: 16 It's certainly proper to ask the 17 question and we would consider that. 18 RTP DANTELS: 19 I asked the question, I know, but 20 that's not what I said. Is it proper for the 21 North Gulfport Civic Club to request a study on 22 this area, environmentally, before any 23 consideration is given to the approval of a 24 25 permit?

MR. JERRY CAIN: 1 And my answer was, yes, it 2 certainly can be asked. 3 RIP DANIELS: 4 Ask the question is what I 5 thought I heard you say, but not to require a 6 -- in other words --7 MR. JERRY CAIN: 8 I don't make that decision. Ι 9 don't make that decision. That decision is 10 part of the record, and it is now part of the 11 record, and will be considered. 12 RTP DANIELS: 13 So let me ask you this, is it 14 proper for the North Gulfport Civic Club to 15 submit a permit or request a permit, would that 16 be the process whereby they can actually 17 achieve a study on the quality of the 18 environment that they have here now? 19 MR. JERRY CAIN: 20 I guess I don't understand the 21 question. 22 RIP DANIELS: 23 Let me tell you the direction I'm 24 going and I hate to put you on the spot, but 25

what I'm hearing is, and I don't certainly 1 blame you guys, it's obviously as a result of deterioration and how things have been kept 3 here, and basically the typography of the area. 4 What I'm hearing here is that you are 5 evaluating whether or not a project will impact 6 an area that hasn't, to this day, been 7 evaluated? 8 MR. JERRY CAIN: 9 I understand the question, and 10

2

let me -- first off, the purpose of this 11 hearing is to evaluate the permit. Everyone 12 will be considered. We have limitations to 13 There are things what we can evaluate or not. 14 that fall within the purview of the Department 15 of Environmental Quality, and we look at those 16 The record, obviously, has gone way 17 things. afar of what's within our responsibility. 1.8 Particularly it goes to the area of local 19 planning and zoning and local land use. 20 I would venture to say, though, 21 that these kind of concerns will be heard by 22 those people who make these kind of decisions, 23 and it is a part of a public record that can be 24 asked for by anyone, and be provided to 25

> (228)452-4403Simpson Burdine Migues & Bang Post Office Box 406, Pass Christian, MS 39571

whomever. 1 RIP DANIELS: 2 Let me be a little bit more 3 In your evaluation of this project, specific. 4 do you evaluate the thoroughfare that the 5 trucks will be traveling? 6 MR. JERRY CAIN: 7 No, sir. 8 RIP DANIELS: 9 Do you evaluate the ditches that 10 the water will be traveling? 11 MR. JERRY CAIN: 12 Yes, sir. 13 MEMBER OF THE AUDIENCE: 14 Do you evaluate the quality of 15 that water that is traveling down the ditches? 16 MR. JERRY CAIN: 17 And it's a two-part Okay. 18 We will evaluate that condition for answer. 19 discharge from the mining operation and those 20 conditions will be structured to protect the 21 downstream waters. We as an agency have to do 22 monitoring upstream, and that is part of an 23 ongoing process, and we do have that 24 responsibility. Now, as to whether or not this 25

i	
1	particular group of streams have monitoring
2	when, I don't know.
3	RID DANIELS:
4	Do you evaluate the amount of
5	water that travels down the ditches, the
6	volume?
7	MR. JERRY CAIN:
8	And we are our agency is
9	primarily charged with the quality of water.
10	Quality of water, not volume of water. Now, we
11	consider those things, but again, our primary
12	charge is quality of water. And what we do do
13	when we get concerns like this regarding the
14	quantity of water, is to make those concerns
15	known to those or to those people who do
16	consider those things and are aware of those
17	concerns, provide that information to them.
18	RIP DANIELS:
19	So within your mission statement
20	that the gentleman read whereby it indicated
21	you were committed to maintaining a certain
22	quality and safety, could you explain the
23	considerations that the DEQ gives to safety, is
24	that to safety of the water, the safety of the
25	people in the area?

MR. JERRY CAIN:

1

It's another one of those 2 There are those things that two-part answers. 3 we have clear authority to require, and in the 4 sense of our authority, is the water quality 5 such that it will harm fish and wildlife, is 6 the water of a quality such that it will harm 7 the use of it for recreation. If it were to be 8 a drinking water source, would it be safe to 9 drink, those are the kind of safety issues that 10 we look at. Second part of this question is, 11 when there are other concerns, even though we 12 may not have direct regulatory authority, we 13 try to influence the people that are doing the 14 activity to consider those things and to try to 15 address them. Do we have regulatory authority 16 on some of these bigger issues regarding safety 17 after the mining is done, no, we don't. 18 RIP DANIELS: 19 Well, I'm asking about regulatory 20 authority, now. I'm asking as to your -- what 21 you are -- the information you gather and the 22 extent to which you use it, because it's not so 23 much regulatory. 24 MR. JERRY CAIN: 25

I understand, but there are very 1 fine lines we have to operate by. 2 **RIP DANIELS:** 3 So you don't evaluate the air? 4 MR. JERRY CAIN: 5 We do evaluate the air. 6 RIP DANIELS: 7 Oh, okay. So you do evaluate the 8 air. 9 MR. JERRY CAIN: 10 I'm sorry, but you asked me about 11 We evaluate air, water, and land. So water. 12 13 yes. RTP DANIELS: 14 So you evaluate the air, water, 15 and land as per the safety then of the 16 citizens? 17 MR. JERRY CAIN: 18 Yes, sir, in the context of does 19 it meet standards, can it meet the designated 20 uses. 21 **RIP DANIELS:** 22 So given those perimeters, and I 23 promise you, I'm about at the end of this. 24 Given those parameters, you are evaluating this 25

project's impact on the safety and the quality 1 of life? 2 MR. JERRY CAIN: 3 Yes. 4 RIP DANIELS: 5 As per the environment for these 6 7 people? MR. JERRY CAIN: 8 Yes, sir. 9 **RIP DANIELS:** 10 Without evaluating the quality of 11 In other words, at what point do you life now? 12 come up with a normal. Are you saying did --13 here is my question, are you saying with your 14 evaluation, what you are giving the board to 15 permit, are you suggesting that it would not 16 adversely impact an area that is already 17 impacted? 18 MR. JERRY CAIN: 19 If it has an adverse impact it 20 would adversely impact an area whether it was 21 If it has an adverse impacted before or not. 22 impact, it would impact burdened areas as 23 opposed to previously impacted areas. 24 **RIP DANIELS:** 25

In other words, if, in fact, it 1 makes worse an area that is determined 2 stressed, then you would obviously consider 3 that? 4 MR. JERRY CAIN: 5 Absolutely. 6 RTD DANIELS: 7 So with that said then it would 8 stand to reason you would have already 9 evaluated the area. 10 MR. JERRY CAIN: 11 I understand now. In terms of 12 water quality, air quality, and land, I'm being 13 honest. 14 RIP DANIELS: 15 I can understand, but you didn't 16 say volume. 17 MR. JERRY CAIN: 18 Volume is outside of our 19 authority. 20 RIP DANIELS: 21 Did I not hear you, you evaluate 22 the amount of water in the ditches? 23 MR. JERRY CAIN: 24 Quality of the water in the 25

1	ditches.
2	RIP DANIELS:
3	So the volume is not something,
4	the amount of water, the two million
5	MR. JERRY CAIN:
6	We do not have the regulatory
7	authority, but it is something there are
8	agencies who consider that. Local city
9	government has, and I don't know who in
10	Gulfport, but many times local and county
11	governments have requirements that speak
12	directly to volumes of water.
13	RIP DANIELS:
14	Lastly, I would simply request
15	this, I would hope that the DEQ would give some
16	consideration, particularly in this project, to
17	the fact that had it been submitted as a
18	development of an upscale pond to improve the
19	area, it may have been a different story, but
20	what we're talking about here is a strip mine.
21	Now, granted, obviously that's not within your
22	parameter, but I think what is within your
23	parameter is this, please gauge this project
24	now based not upon the environmental quality of
25	the project going forward, but evaluate it

based upon the environmental impact of an 1 It is not whether it is already stressed area. 2 an environmentally friendly development, it is 3 whether it is an environmentally unfriendly 4 project based upon an environment that is not 5 Thank you. conducive. 6 MR. JERRY CAIN: 7 Mr. Daniels, what you are 8 describing is called cumulative effects, and 9 that's something that we will. 10 We have gone through, I believe, 11 everyone that had indicated that they would 12 like to speak. I would now like to open the 13 floor up to anyone that has not yet spoken 14 here. 15 MR. PHIL BASS: 16 Let me say something real quick, 17 because we have some folks who are getting up 18 to leave. We've been here for about two and a 19 half hours, why don't we take about two minutes 20 to stand up and stretch and then we will start 21 this again. 22 (SHORT BREAK) 23 MR. JERRY CAIN: 24 I want to open the floor now to 25

people that have not spoken, and I believe --1 would you please state your name. 2 MARJORIE HOLSLEY: 3 My name is Marjorie Holsley, and 4 I would like to address this project from a 5 First of all, I am a health perspective. 6 school nurse here at 28th Street Elementary, 7 and I've heard a loft of talk about the quality 8 of air. This school has a 23 percent asthma 9 rate already. As opposed to other schools in 10 the district that have a seven percent, nine 11 percent, twelve percent asthma rate, this 12 school already has an asthma rate of 23 13 percent. 14 I'm concerned about the stagnant 15 water because the kids are going to play in it, 16 that's naturally attractive to them. We have 17 not eradicated the West Nile Virus yet and all 18 along with other water born diseases that 19 follow that. 20 I heard Mr. Fore said that --21 make a statement that we don't understand, 22 about some of our statements are not true, we 23 don't understand. Mr. Fore, I do understand 24 that the particular area you are talking about 25

already has asthma kids and other breathing related problems at the highest in the school district.

1

2

3

22

Also, as well, someone else said, 4 if this community has to be stuck with this 5 project, my question to Mr. Fore is this, are 6 you going to put some money where your mouth is 7 and where your project is and fund us to 8 educate the parents, the community, and the 9 children on preventative measures for the 10 illnesses that may arise because I assure you 11 These children are in recess out they will. 12 here in the yard, so when this digging and the 13 dust is going on, these children are out here 14 So I've watched Mr. Fore throughout playing. 15 this night smile, and laugh, asthma is a life 16 threatening emergency. 17 Mr. Fore has every right to do 18 what he wants to do with his property, but he 19 has no right to endanger the lives of our 20 children. 21 MR. JERRY CAIN:

I believe this gentleman. 23 LAWRENCE COLLIN: 24 Lawrence Collins, I live at 3503 25

Meadowlark Drive across from Mrs. Fredericks, and I've been there since 1966. I came here with the Air Force, and Gulfport is not the only place I've lived but it is my home now and where we reared our children.

1

2

3

4

5

Now, I have sat and listened and 6 this is not the first meeting I have been in. 7 We are at a great disadvantage. We're required 8 to come, and plead, and cry, and beg, and 9 explain to you that you might tell the board 10 how we feel. And Mr. Fore can sit over there 11 and not have to say a word because his money 12 pays for you and your salary and we pay as 13 taxpayers, but he get the benefit and we've got 14 to sweat. 15

And nothing against you all 16 because I don't know you and you don't know me, 17 but this statement I want to make, you can't 18 give that board, you can't tell them how I feel 19 They're not looking at me, they 20 right now. didn't hear that senior mother or grandmother 21 They didn't hear Reverend Davis, over there. 22 president of our ministers alliance, you see. 23 And so we're being already slighted. The next 24 25 thing is, we -- maybe somebody else thinks like

the mayor did, that we're all dumb bastards. 1 Now we don't need Reverend Jesse 2 Jackson and the other nationally known artistic 3 people, we live here. This is our home. And 4 so there ought to come a time when we ought to 5 be able to get together and be able to do 6 things decent and in order. Together we 7 achieve the extraordinary. We can do Amen. 8 And I would like to at this time just that. 9 quote a saying from Albert Einstein, since I'm 10 not so bright. Albert Einstein said, "Peace 11 cannot be kept by force, it can only be 12 achieved by understanding." Amen. That's all 13 we're asking, that somebody would understand 14 That's all we're asking. our predicament. 15 That's all we're asking. That's all we're 16 asking tonight, is that somebody would 17 understand. And I hope when you go back to 18 make your report, tell them, those people are 19 This is not a game to us. And if 20 serious. not, tell us what the next step is after you 21 approve the permit. Tell us what the next step 22 is. Amen. 23 MR. JERRY CAIN: 24 Reverend Collins, again, I will 25

talk to you about the process, where we go from 1 Before I do that, though, let me see if here. 2 some of these other people want to go ahead and 3 make their comments. 4 WILLIAM MARTIN: 5 Good evening, my name is William 6 I'm the supervisor of District 4 which Martin. 7 represents this area. Now, let me ask a 8 question first of all, is everybody up here 9 from the DEO? 10 MR. JERRY CAIN: 11 Except for the court reporter, 12 13 yes. WILLIAM MARTIN: 14 Are there any black people at 15 16 DEQ? MR. JERRY CAIN: 17 Yes, there are. 18 WILLIAM MARTIN: 19 I would like the next time you 20 come to a minority neighborhood where the 21 issues are what's going to affect the minority 22 community that maybe you would bring some 23 minorities with you. 24 MR. JERRY CAIN: 25

Let me speak to I understand. 1 That's a good opportunity. I sit here, that. 2 and the first thing I did when I looked at this 3 pane, it was obviously a difference, but let me 4 tell you, I think what we bring is people that 5 are working on the particular project we are 6 discussing. Now, I could bring people here 7 that weren't working on this project, but that 8 would be disingenuous of us. We have engineers 9 and geologists that are black and are women 10 that work on my staff, and they get the same 11 opportunities to come to these meetings and to 12 discuss this. But we don't make -- I mean, 13 that's kind of like lying and deceitful to you 14 if we bring people here that aren't working on 15 this project. Then you ask them a question and 16 they don't know what you are talking about. So 17 what does that do for us? 18 WILLIAM MARTIN: 19 T understand that. 20 MR. PHIL BASS: 21 Let me add to that, Mr. Martin. 22 We have a young lady, she is my age and she 23 looks a lot better than I do, Gloria Tatum, 24 who is our environmental justice coordinator, 25

and Gloria would be here tonight except she is 1 giving birth to a grand baby. So she had another priority. But Gloria wanted to be 3 You are going to see Gloria down here here. 4 working with your community. DEQ recognizes 5 that we need to be working in the environmental 6 justice arena and Gloria is doing a very good 7 job in helping us do that. So you will have 8 the opportunity to work with Gloria and other 9 members of our staff. 10

WILLIAM MARTIN:

2

11

Secondly, in the last Thank you. 12 several months, I've had unfortunately too much 13 And it has involved the contact with DEQ. 14 Turkey Creek area, so I understand that you 15 have a permitting part and you have an 16 enforcement part. Now, the enforcement part is 17 supposed to make sure that the permitting --18 whoever receives the permit does what they're 19 supposed to do. But we've learned dealing with 20 the Turkey Creek that an area that's been 21 dumping into the Turkey Creek with a permit 22 hasn't been permitted for a year and a half. 23 In addition to that, they had several problems, 24 and even today I don't think that they 25

> (228)452-4403Simpson Burdine Migues & Bang Post Office Box 406, Pass Christian, MS 39571

completed that permit, reapplication for that 1 permit. 2 So are we going to be assured 3 that we are going to have, if in fact this 4 project is allowed, that the enforcement part 5 of DEQ is going to enforce? 6 MR. JERRY CAIN: 7 Yes, sir. 8 WILLIAM MARTIN: 9 That's my question, because it's 10 been my experience right now that it hasn't 11 been done right now in the Turkey Creek area. 12 MR. JERRY CAIN: 13 Yes, sir. And I'm familiar with 14 the specific project you are talking about. 15 All I can say is that we have a limited number 16 of resources, we're trying to issue permits as 17 quickly as we can for those facilities that 18 already have permits and have insured that 19 they're within compliance, and I'm going to be 20 completely honest with you, with the limited 21 resources we have we literally cannot be on 22 every day, on every project. So we have to 23 rely on the public to tell us when they see 24 things, and then we, I can assure you, that we 25

investigate every complaint we receive. Every single one. And sometimes there's merit, sometimes there's not, but one of the tools we use -- because Mississippi is like every other state, we can't just fund everything we would like to have. We would like to have twice the staff we have, but there are other priorities in the state.

## WILLIAM MARTIN:

1

2

3

4

5

6

7

8

9

I understand. I understand that, 10 but all I'm saying is, if we're already 11 experiencing a situation with other water 12 quality issues that aren't being enforced, you 13 know, and now we're going to add to that 14 potential, if this is approved, then we're 15 going to have to increase the number of people 16 that are enforcing, or something is going to 17 have to be done. I mean, I called DEQ -- first 18 I called, and then I said it on a state 19 television program, then I wrote two letters. 20 Then I had to finally have a meeting before I 21 got a response, and I'm an elected official. 22 But I will say, they finally did respond, but 23 it took all of that for something to happen. 24 Finally, let me say this, we know 25


that you're on the permitting end of this, we 1 understand that the final decision is going to 2 be made by the city, but I think we need to 3 bring as citizens, we are going to have to 4 bring the power to bear on the city officials. 5 That's where we are going to have to stop this. 6 And we have to let our officials I see that. 7 know that if they're not going to support us, 8 they're not going to represent us in our best 9 interest, then when it's time to vote, we've 10 got to go and vote. Find somebody that will. 11 Thank you. 12 MR. JERRY CAIN: 13

Just a couple things real quick. 14 I've heard over and over again this is a 15 decision that's been made. That is not true. 16 You know, we could certainly all, and you might 17 imagine, find other things to do on a Tuesday 18 evening than stand up here and have to feel 19 compassion that we have. But we have to do 20 that so that we can gather all the information, 21 and that information is being made available so 22 that everything can be considered before the 23 decision is made. I can't tell you whether it 24 will or will not be made. And I can tell you 25

that everything that has been said here and is 1 submitted will be presented to the permitting 2 board. Yes, sir. 3 JAMES BLACK: 4 I'm James Black, I'm with Faith 5 Chapel (INAUDIBLE) environmental justice. This 6 is, as much as anything, an EJ issue, 7 environmental justice issue. You mentioned 8 Gloria Tatum, I wish she was here tonight, too. 9 Historically in Afro-American 10 communities manufacturing and other capacities 11 always end up in our communities. I believe 12 Mr. Fore owns some 100 acres over there in 13 Edgewater Estates, if I'm correct, building a 14 subdivision there. I live in Edgewater 15 There is no way in the world those Estates. 16 white folks would let him cover over there and 17 dig some holes in that ground. In District 4, 18 according to CDC has it's Number 2 in the state 19 Right over here in lead poisoning of children. 20 in Turkey Creek, the Navy base, and DEQ did the 21 testing, dioxin spilled from the Navy base that 22 flowed through Turkey Creek. Whenever Turkey 23 Creek overflows they have dioxin sediments 24 float into the community. Most people don't 25

know that over here. Now we're adding another 1 problem to this area, and someone said stressed 2 3 area. I would like to see DEQ, and I'm 4 going to call Ms. Tatum, Gloria, when I get 5 back to the office, because this is as much as 6 anything an environmental justice issue, and it 7 is an injustice to the community. 8 Now, EPA need to be involved, and 9 I believe people in this community are prepared 10 to sue Fore and DEQ and anybody else if 11 necessary because it has to stop. This project 12 will not go through, Mr. Fore. Now we are 13 praying people -- we are praying people, we've 14 got folks in here to speak the word of God, and 15 when you speak it and believe it it shall 16 This project will not go forward. Ι happen. 17 say that in the name of our Lord Jesus Christ, 18 and I say (INAUDIBLE) our work today, we're not 19 just sitting down and pray people, we're going 20 to act, too. This thing, again, I will repeat 21 myself, this is an environmental justice issue, 22 we already have a lead problem here, we have 23 dioxin problems over here with Turkey Creek 24 overflowing, and now they want to put a big 25

trash hole right in this community. Believe me 1 I say tonight it will not happen. 2 3 And we want DEQ, we want the EJ department which has really not done anything, 4 I hate to say it, but it is one of the sorriest 5 environmental justice departments in the 6 7 country, in our DEQ, it really is. So we will be contacting Ms. (INAUDIBLE) for the EPA, I 8 will be calling her tomorrow. 9 I want them to 10 get involved in this project because what is 11 happening here is wrong, and again I say 12 emphatically, it will not happen. MR. JERRY CAIN: 13 Yes. 14 JUANITA MAYS: 15 16 Hi, my name is Juanita Mays and I 17 live in the area. I bought a home here three 18 years --MR. JERRY CAIN: 19 20 Juanita Mays? JUANITA MAYS: 21 22 Yes. I bought a home here three years ago, and it's a nice area for me and my 23 children, but I also suffer from a breathing 24 problem, as do a son of mine, and a grandchild. 25



And I would ask Mr. Fore, please do not put 1 your pit in our neighborhood. 2 MR. JERRY CAIN: 3 I want to see if there is anybody 4 else who has not spoken yet? Yes, ma'am, and 5 then you will be next, ma'am. 6 PATRICIA SPHINX: 7 My name is Patricia Sphinx. Ι 8 just want to agree with the gentleman who said 9 that we need to put a face to these words and 10 this transcript. I would like to be entered 11 into the official record. The tape that Walter 12 Thomas is now making of the proceeding, so that 13 the permitting board can see the people who are 14 speaking these words. 15 MR. JERRY CAIN: 16 If Yes, ma'am, that's fine. 17 that's provided to us. 18 MEMBER OF THE AUDIENCE: 19 We will do that. 20 MR. JERRY CAIN: 21 Ma'am. 22 MEMBER OF THE AUDIENCE: 23 I just want to say I was born and 24 raised here in Gulfport. I walked these 25

streets when I was a child. The area he is 1 trying to put it in is called the old Rosalyn 2 yard, I lived there, (INAUDIBLE) there's 3 several different places here that we lived 4 played when we were a kid. And we feel 5 invaded. We feel like what we're saying is --6 nobody's listening. And my children was raised 7 up here, went to this same school, and it's 8 just, to me, I feel like it's worse than 9/11. 9 When 9/11 come, you all were scared to death, 10 but that's the way we feel right about now, but 11 we're scared in a different way, because we 12 know like Reverend Davis said, the money. We 13 may not have the money, but we have God in our 14 life, and we have faith. We have faith that 15 you can't even measure. And, you know, this 16 town, this area is our home. We have memories 17 here, my kids have memories here, I have 18 memories here. And what Mr. Fore is trying to 19 do is wrong. And he need to go home and pray 20 and ask God is this what you will have me to 21 do, because there's too many people here crying 22 Somebody needs to hear. out don't do this. 23 And if he turn a deaf ear to this, that's blood 24 on his hands, because the first kid that get 25

1	drown or get hurt or ran over by a truck, I
2	want to know how he is going to sleep at night.
3	I wish God could just come down and say
4	Deborah, Mr. Fore is resting, you know. I wish
5	he could. So, Mr. Fore, I ask you, don't do
6	this. You don't have any grandchildren out
7	here, you don't even have any children up out
8	here, I'm sure you don't. I don't even think
9	you know a black person's name out here in this
10	neighborhood personally you could call your
11	friend. So I ask you in God's name. This is
12	worse than 9/11.
13	MR. JERRY CAIN:
14	Anyone who has not spoken.
15	MR. JERRY CAIN:
16	Yes, ma'am.
17	ROSIE GARNER:
18	Good evening, my name is Rosie
19	Garner, and I'm the pastor of the House of
20	Prayer For All People Outreach, and I rose to
21	say first of all I thank God for blessing all
22	of us to be here tonight. And I heard so many
23	opposes tonight, and I rose to say that I am in
24	agreement with all the opposers that have taken
25	place this night. And I also wanted to say

that we do know that the eyes of the Lord is in 1 every place beholding the evil and the good, 2 and he is in control of all things. And I also 3 thank God for Pastor Black for saying that 4 faith without work is dead. And we're here 5 tonight and it's clearly understood that we do 6 Whether anyone said anything or 7 oppose. whether the rest of them have a chance to say 8 anything, it is obvious that we oppose. I have 9 10 lived in this neighborhood for over 30 years. Have raised my children and now grandchildren. 11 And also speaking on flooding, I have watched 12 the area flood. Looking out of the window to 13 see the water after a couple of hours almost 14 reach into my home. And the drainage system 15 have been very poor. And to dig a pit, a lake, 16 a hole, or whatever you call it would be a 17 And I pray that God will not allow disaster. 18 this to take place in this area. Thank you, 19 sir. 20 MR. JERRY CAIN: 21 Anyone that has not yet spoken 22 that would like to address? Yes, sir. 23 **REVEREND KIMBALL OTIS:** 24 I'm Reverend Kimball Otis. Ι 25

grew up in this neighborhood, and seems like 1 you should know and the committee should know 2 that everyone is against this from all parts of 3 And I would ask that Mr. Fore, he Gulfport. 4 seem like a man that know how to make money, 5 would he take it somewhere else, because we 6 have kids and grandchildren here, and I grew up 7 And it's dumping right into this area. 8 here. We have a church here, a church over there. Ι 9 ask him to please find it in his heart where 10 these people are crying out that we don't want 11 And I ask you to please, Mr. Fore, you this. 12 can go somewhere else and make your dollar. 13 Don't make it here. 14 MR. JERRY CAIN: 15 Anyone else who has not yet 16 spoken? 17 DORIS JULIAN: 18 Good evening, my name is Doris 19 Julian and I'm also a resident in this area for 20 over 30 years and I'm just trying to find out 21 with all that's been going on, we got MDOT, we 22 got the pipes that just been put through, and 23 with Turkey Creek, are we getting an invitation 24 to move? 25

GEORGE TATE: 1 I would just like to ask a 2 question. I know someone has already 3 mentioned --4 MR. JERRY CAIN: 5 Please state your name. 6 GEORGE TATE: 7 George Tate. And my dad has the 8 church right here, right across the street from 9 I would like where he's trying to put the pit. 10 to ask the question, if you all decide to go 11 ahead on and do this regardless of how the 12 community feel, would the ditch or the hole, 13 can it be filled in where it wouldn't cause 14 anyone to -- I mean, is he going to fill it in 15 or is he just going to leave it a hole there? 16 If you fill it in, maybe it won't be -- you 17 And are these trucks going to run seven know. 18 days a week? Somebody going to replace the 19 road that the trucks cause? From my 20 understanding, they've already got a pit there 21 on Menge Avenue that they're pulling sand out 22 Have they run out of sand there, because 23 of. he's already pulling out of Menge Avenue over 24 there somewhere. So. 25

MR. JERRY CAIN: 1 Regarding whether the hole can be 2 filled up or not, we can't require that it be 3 filled up. That's out of our authority. The 4 question regarding whether the roads will be 5 repaired, I assume that they're city streets, I 6 guess the City of Gulfport would have to 7 address that issue. Anyone, yes, sir? 8 LUTHER FAIRLEY: 9 I want to say good evening. I'm 10 Luther Fairley, pastor of St. John Baptist 11 I know we have spent a whole lot of Church. 12 time here tonight, and I'm convinced that it 13 The scripture says in Roman was well worth it. 14 8 and 28, in this we know all things, work 15 together for the good of them. That love the 16 Lord and a (INAUDIBLE) call him to his purpose. 17 We all are gathered here and a whole has been 18 said, and I know we are not supposed to call 19 names, but I do want to say first of all when 20 you all go back to your review board and the 21 board, the one who grants permission, I would 22 like for you to say to them that Pastor Fairley 23 of the St. John Baptist Church at Gulfport, 24 Mississippi, said that don't discuss about a 25

pit, don't discuss about a pond, don't discuss 1 2 about the quality of the water, the volume, just let them know point blank, those people do 3 not want a hole to be digged in their 4 neighborhood. Because if you go and do it 5 anyway, and someone has already said the blood 6 will be on your hand, you already know how this 7 group feels already. 8 It took two and a half hours to discover how they feel. Now, I think 9 quality and assurance ought to be about people 10 and how they feel and how they live in their 11 community. I do want to say this to Mr. Fore, 12 and we've already spoke before, but I want to 13 say this to him and I want to say it in the 14 presence of this body, I'm not a politician, 15 I'm just an area concerned pastor who concerned 16 I want to say to him if about their members. 17 you want to be remembered throughout the City 18 of Gulfport for something good, you can sell 19 St. John about five acres of that land and I 20 quarantee when we build our church you will 21 never be forgotten in the City of Gulfport 22 throughout the district of Mississippi. Thank 23 24 you.

MR. JERRY CAIN:

25

Anyone else who has not yet 1 Sir, I believe -spoken? 2 BILL MAGEE: 3 Bill Magee, again, can you tell 4 me, has there been a study done on the quality 5 of the water in the Meadowpark area? 6 MR. JERRY CAIN: 7 I can't tell you if there has, I 8 can't tell you if there haven't. 9 MEMBER OF THE AUDIENCE: 10 But that would take place prior 11 to you issuing the permit? 12 MR. JERRY CAIN: 13 No, sir. 14 BILL MAGEE: 15 I thought that's what you told 16 Brother Daniels, that your mission statement is 17 kind of wide, but your scope is very narrow, 18 and the only thing you look at is the quality 19 of the water, so that would seem to be one of 20 the questions that you could look at. 21 MR. JERRY CAIN: 22 It's absolutely a question we can 23 But whether or not we need to go in look at. 24 that area, I can't promise you. 25

BILL MAGEE: 1 How would we know like Reverend 2 Black said that we don't know that there's 3 dioxins in the water currently? 4 MR. JERRY CAIN: 5 The only answer I have to that is 6 that I don't know. 7 BILL MAGEE: 8 When will we know? 9 MR. PHIL BASS: 10 Let me try to answer the dioxin 11 First off, we know the source of the issue. 12 dioxin and we have followed the source. We 13 think we have a good handle on where the dioxin 14 has moved and where it hasn't. So that's, you 15 know, we worked with the CB Base, we worked 16 with the community for a number of years, done 17 an awful lot of analysis, so we think we 18 understand where it is and where it isn't. 19 BILL MAGEE: 20 Okay, but have there ever been a 21 study done in Meadowpark. 22 MR. PHIL BASS: 23 I'm sorry, but I can't sit here 24 and tell you yes it has, and no it hasn't, but 25

doing it analytically, you've got to remember, 1 it's awful expensive. I don't have a price of 2 dioxin now, it's been a number of years, up to 3 \$2,000 a test. So you follow the trail, you 4 don't go out, you know, if the trail leads to 5 the left, you don't go off to the right. 6 Once 7 you establish by a systematic study that this is where the trail is leading, you follow the 8 trail and that's what we've done with the 9 dioxin issue because it's very specific with 10 this particular kind of dioxin. 11 BILL MAGEE: 12 Let me tell you where I'm leading 13 with my question. You say you are not 14 concerned about the amount of water, correct? 15 MR. JERRY CAIN: 16 I didn't say that we were not 17 What I told you is we don't have concerned. 18 regulatory authority. 19 BILL MAGEE: 20 Because the way the Meadowpark 21 water discharge, it's going to meet right there 22 at the southeast corner of Mississippi Power 23 and right where Mr. Fore's water is going. 24 When it backs up, you know what happens to 25

sewage when it floods? I've been in a house 1 that has flooded three times, you know what 2 happens to the sewage? 3 MR. JERRY CAIN: 4 Yes, sir. 5 Yes, ma'am, Ms. Anyone else? 6 7 Vassey. **PAULA VASSEY:** 8 There are a few more issues of 9 First, I'm going to address Mr. Bass. concern. 10 You mentioned the cost of a test for dioxin, 11 are you saying that the people in this 12 community are not worth the \$2,000 that it 13 costs to do the dioxin test? 14 MR. PHIL BASS: 15 What I'm saying Absolutely not. 16 to you is, that we have to be good stewards of 17 the state's money. We have to make decisions 18 as to where we get the most value and where the 19 contamination is because we want to deal with 20 where the real issues are, where the health 21 If we're out going somewhere 22 impacts are. where we know or believe very strongly that the 23 evidence says there is not an issue, then we 24 may be avoiding the places where there are real 25

1	issues, so that's what I'm saying.
2	PAULA VASSEY:
3	We are telling you there are
4	human health issues in the Turkey Creek north
5	Gulfport area. They need to be monitored.
6	They need to be tested. We're back to consent
7	decree between Sierra Club, DEQ, TMDL Program,
8	implementations, monitor and testing. We are
9	tire of hearing inadequate funding, inadequate
10	testing, and inadequate personnel. This is an
11	issue that's of dire importance. You yourself
12	know how many phone calls, letters, comments,
13	newspaper articles, on the TV, the radio,
14	newspaper, that mention the north Gulfport
15	Turkey Creek area. We would like more
16	resources pumped into this area.
17	MR. PHIL BASS:
18	And I can tell you that as it
19	rotates back into the Turkey Creek area, we
20	will be doing that. I'm very proud of the
21	increased monitoring we've got going on in the
22	State of Mississippi and we are working very
23	hard to rotate those places and gather as much
24	data as we can. And these young men and women
25	who are out there doing that today are working

L

extremely long hours, and we're doing much better than we ever have, and we intend to keep that up?

PAULA VASSEY:

1

2

3

4

The other thing is, as part of 5 the permitting process, things to be looked at. 6 Has MEMA or can we involve MEMA or FEMA to 7 discuss the benefits of adding more water into 8 Τ this area versus buying out more houses? 9 would think that would be a step in the right 10 Some more issues of concern would direction. 11 be the stated hours and days of operation. Α 12 responsible party should be part of the permit 13 process to keep the roads clean so these 14 residents do not have to have a health hazard 15 riding up and down their roads every day. They 16 should also appoint a citizens watch dog 17 community of some of the local residents here. 18 As you've seen, they can be very good at 19 networking in their neighborhood. They need a 20 voice in this project. A responsible person to 21 repair the roads before, during, and after this 22 A responsible person for improved project. 23 drainage during and after this project. 24 We know that y'all require a cash bond. We 25

1	would like an explanation of what that cash
2	bond would cover. Another one would be a
3	responsible person to provide security on site
4	to protect the neighborhood children. An
5	endowment to the City of Gulfport if y'all are
6	going to permit this project and try to give
7	them a park they don't want, then an endowment
8	that would help to pay the cost of maintaining
9	and overseeing this site would be a benefit.
10	There is a couple more. They need a person in
11	their neighborhood that can wash cars and
12	houses on a regular basis. Four years of
13	eating dust from Fore's dump trucks, sucks.
14	Thank you.
15	MR. JERRY CAIN:
16	Anyone else that would like to
17	speak?
18	HOWARD PAGE:
19	Howard Page, I would like to say
20	thank you. I would like to quickly add one
21	more point that I think has been brought up and
22	I had mentioned it. There is a coast wide EIS
23	being done right now, as I'm sure y'all are
24	aware. I believe we expect the results in
25	October or so. And I think that because of the

cumulative impacts of the large project at 1 Turkey Creek wetland fill and a project of this 2 magnitude that I would like you to pass onto 3 the permit board that I would like for them to 4 wait for the results of that EIS and to 5 consider all of that information at once. Ι 6 think a lot of the information that the 7 citizens were asking for here tonight will be 8 in that EIS, so I just wanted to mention that. 9 MEMBER OF THE AUDIENCE: 10 I'm going to be very brief. Ι 11 just wanted to thank God --12 MR. JERRY CAIN: 13 Please state your name. 14 **ROSIE GARNER:** 15 I just wanted to Rosie Garner. 16 say that I thank God for the key people that 17 are working on our behalf, State Representative 18 Ms. Frances, I wouldn't have known about so 19 much if she had not kept me informed. And I 20 thank God for also our city council, Ms. 21 Holmes, and also Ms. Magee, and all the key 22 people that have really kept us abreast of 23 what's going on. 24 MR. JERRY CAIN: 25

1	Yes, ma'am.
2	ELLA HOLMES-HINES:
3	Ella Holmes-Hines, City of
4	Gulfport. One of the things I wanted to ask,
5	do you know how soon that the second public
6	hearing can be held?
7	MR. JERRY CAIN:
8	I think what you're asking is do
9	we know there is not a second public hearing
10	that happens before there is a decision made by
11	the permit board. Can I talk to you a little
12	bit about the process?
13	ELLA HOLMES-HINES:
14	But before you move from there,
15	when does the permit board meet? We would like
16	to have a caravan coming into that meeting.
17	MR. JERRY CAIN:
18	First off, the permit board meets
19	on the second Tuesday of every month. That's
20	their regular scheduled meeting. I don't know
21	when this issue will go before them, but I will
22	insure you that
23	ELLA HOLMES-HINES:
24	We will be notified?
25	MR. JERRY CAIN:

Г

1	Yes.
2	ELLA HOLMES-HINES:
3	We would like to be present in
4	that meeting to listen to the process so they
5	can put faces with the people who are talking.
6	MR. JERRY CAIN:
7	Yes, ma'am.
8	ELLA HOLMES-HINES:
9	This board, this panel that has
10	endured three hours of discussion, will you
11	make a recommendation to the permit board?
12	MR. JERRY CAIN:
13	I will make a recommendation to
14	the permit board.
15	ELLA HOLMES-HINES AUDIENCE:
16	In that, what have you gathered
17	from this meeting that you can say you will
18	communicate to that board.
19	MR. JERRY CAIN:
20	Well, I can certainly say that it
21	is not something that is wanted by the
22	community. There are very strong compassionS
23	to this.
24	MEMBER OF THE AUDIENCE:
25	What (INAUDIBLE) we have here

tonight that you can take back and say these are valid reasons that we really need to look a this project?

MR. JERRY CAIN:

1

2

3

4

21

25

Trust me, I mean, this verbatim 5 record is going to be given to the permit 6 We will review this record and we will board. 7 go through and summarize it and identify the 8 points and the issues and bring all of those 9 concerns to the permit board. There's a lot 10 that's been said here. But surely, let me 11 assure you that we will review it and it will 12 be shared with the permit board. 13 ELLA HOLMES-HINES: 14 Do you have any doubt at this 15

16 time whether this community wants a park? I 17 feel sometimes that that's going to be the 18 softest tone that people can adhere to. Have 19 you heard loudly and clear that the park is not 20 what the citizens want?

MR. JERRY CAIN:

Yes, ma'am. I think the best way to reply to that is, I may not be smart, but I am not stupid.

ELLA HOLMES-HINES:

Thank you. The transcript, we 1 are struggling with transcript costs. How much 2 would this transcript cost, or can it be given 3 to one of the representatives of the state, 4 5 send it to -- I mean, representative Frances Fredericks or Senator Dawkins, one of the --6 MR. JERRY CAIN: 7 We will provide a copy of the 8 transcript. 9 ELLA HOLMES-HINES: 10 That will be most helpful because 11 we don't have the money to do that. 12 MR. JERRY CAIN: 13 Let me say this, we will provide 14 That will not be for a copy of the transcript. 15 the purpose of receiving additional comments. 16 When that comment period is closed. That is 17 the transcript, and that is the documentation 18 that will be used. 19 ELLA HOLMES-HINES: 20 In that permitting board process? 21 MR. JERRY CAIN: 22 It won't be open --23 ELLA HOLMES-HINES: 24 No, sir, that's not what I'm 25

looking for. 1 PAULA VASSEY: 2 On that issue, you said the 3 4 comment period is closed, but you can still address letters to the commissioner 5 6 individually. MR. JERRY CAIN: 7 You can write a letter if you 8 9 want to. ELLA HOLMES HINES: 10 We will do that also. Also with 11 the citizen watchdog area that was a very good 12 comment that came from this side of the room. 13 But let me assure you if we talk about the 14 The City of Gulfport is broke. I will 15 park. say that again, the City of Gulfport is broke. 16 It cannot fix roads that are torn up from this 17 project. It's not going to be able to monitor 18 the pond. It will not be able to look at 19 That is just not something 20 safety measures. now that the City of Gulfport can afford. So 21 please educate your board that this is not 22 about a park that the city can maintain. Ιt 23 will speak very closely to that. And our 24 budget which we just approved, which will be 25

effective tomorrow, that there is not money to 1 take on such a vast discussion that the 2 citizens are expecting that when this is turned 3 over that we can do this. Thank you, sir. 4 MR. JERRY CAIN: 5 If I may these local issues are 6 decided by the local bodies who hear this 7 information. 8 ELLA HOLMES-HINES: 9 And that will be heard October 10 21st at 2:30 is when it will be heard on both 11 You at this time do not have a appeals. 12 clearance from the city on this project. Ιt 13 will be held October 21st at 2:30. 14 MR. JERRY CAIN: 15 I understand. 16 ELLA HOLMES-HINES: 17 Thank you, sir. 18 MR. JERRY CAIN: 19 Is there anybody else that would 20 like to speak? 21 WALTER THOMAS: 22 I have one more thing I want to 23 I just want to respond to Walter Thomas. say. 24 a comment you made a moment ago about your 25

board and getting a transcript and the speech. 1 We have a city council down here that don't 2 even read their minutes, they know how they're 3 going to vote when they walk into the room. So 4 we hope that your board down there is going to 5 do a lot better job than ours. This is how 6 elected officials in Gulfport do, because they 7 never read it what they get. 8 MR. JERRY CAIN: 9 Our permit board takes this 10 seriously, these issues. And really and truly, 11 as you might imagine, this is going to be quite 12 a voluminous transcript. And as I have to 13 present things to the permit board and answer 14 questions from them, it's obvious if you read 15 this stuff. I can't say that every permit 16 board member reads every word, but I can say 17 that I feel when I stand before them they have 18 considered the issue. 19 MEMBER OF THE AUDIENCE: 20 I might just have one word, my 21 president left before I got a chance to speak. 22 MR. JERRY CAIN: 23 Can you state your name? 24 EDDIE HARTWELL: 25

My name is Eddie Hartwell, I'm a 1 pastor of the St. James Baptist Church, and I 2 3 have members of our church that live in this community. 4 I know it's probably an ugly 5 thing to even have to say in this day and time, 6 but on sometimes on issues like this, this 7 group of people are not fairly represented. 8 There are times when things come into our 9 community and it's shoved right straight down 10 our throat, I know y'all heard it a while ago. 11 There is a thing, I don't know exactly how to 12 define it, as environmental racism. It looks 13 like the dirty projects wind up in our 14 communities. This development, Mr. Fore owns 15 property all over Harrison County, I know, I 16 serve on the Harrison County Zoning Commission. 17 We pass good projects, you know, for him, and 18 sometimes with opposition, sometimes without 19 opposition, but we always way it and do it 20 fairly. But each one of those times we've 21 never had the kind of outcry against a project 22 from the community like we have with this one. 23 Your organization that you all 24 are representing here tonight is possibly our 25

1	last resort. Possibly our last resort. And we
2	would wish you all would remember the golden
3	rule, the one that sits on the higher board
4	than any of us will ever sit on says, love your
5	neighbor like you love yourself. Do unto
6	others as you would have them do unto you.
7	None of you would want your children exposed to
8	the things, the dangers and the hazards and the
9	detriment to your community overloading the
10	infrastructure that's already vastly
11	undermaintained, the funds, the councilwoman
12	has just said we don't have the funds to
13	maintain it in the shape that it's in.
14	So how in good conscience, how in
15	good conscience could we issue a permit to
16	bring about further detriment, further
17	deprivation than is already here. I pray that
18	you all will indeed hear the hearts of these
19	people. We're not against development. There
20	is nobody in this town that knows that we need
21	money and jobs anymore than those of us that
22	have been in this room tonight. But we just
23	don't need it to further tear down the little
24	bit that's already here. Thank you.
25	MR. JERRY CAIN:

I want to talk about next steps, 1 but before I do that I want to know if there is 2 anybody that would like to add anything else 3 before we go on? 4 The next steps. Well, obviously 5 the next steps are that this record will be 6 developed by the court reporter, we will 7 continue to receive written comments. I didn't 8 look at the calendar, but whatever 14 days is 9 October 14th, that's an easy one. 10 from now. And so if you want additional 11 written comments to be received they need to be 12 received in our office by close of business on 13 October 14th. 14 Once that record is completed, 15 the staff will begin the work of reviewing all 16 the comments that you've made. And we will be 17 for sure identifying those issues that are 18 clearly environmental, and those issues that 19 are technical, and those issues that go to 20 quality of life and community concerns. 21 As we identify those, we will 22 flush out wherever it goes in terms of 23 providing an adequate response to the permit 24 board to consider. We will give -- once 25

completed, this matter will be scheduled before the permit board. I do not know at this date which permit board meeting it will be. I do not know how long it is going to take to go through this process.

1

2

3

4

5

I will tell you that we will 6 insure that the community representatives that 7 have been identified through this hearing will 8 be notified in advance, typically two weeks is 9 what we try to do, ten working days, so that 10 you will have an opportunity to be present if 11 you care to at that meeting. Again, but I need 12 to be genuine with you, the next meeting of the 13 permit board is not a hearing. It is a meeting 14 where we will tell the permit board the results 15 of this hearing and, of course, they will have 16 the record and then they will decide whether 17 they want to make a decision on the issue or 18 (INAUDIBLE) whatever it is. 19

What the permit board typically allows for is for a representative of both sides of the issue to make a brief presentation, generally five to ten minutes, before the permit board. And I think in large part it's done just for the very reason that

you said, so that some of the compassion, the feeling, emotion can be shared with the permit board. But again, it is not a hearing. And this is something that the permit board traditionally does.

1

2

3

4

5

Once the permit board makes a 6 decision, and whatever the decision is, it's 7 going to potentially aggrieve someone on one 8 If the aggrieved party requests an side. 9 evidentiary hearing, then there will be an 10 evidentiary hearing. What an evidentiary 11 hearing is, is something very much akin to a 12 There will be the applicant, there will trial. 13 be the department, and then whoever requests 14 the hearing. And then they will be in a formal 15 quasi-courtroom setting, sworn witnesses and 16 evidence presented regarding the issue. 17

The process is that once that 18 hearing has been requested, then we notify the 19 party that they are involved with that they are 20 to submit pretrial testimony, and there is a 21 process where we try to get most of the 22 testimony (INAUDIBLE) in advance. Those issues 23 can then be review by the permit board and then 24 the hearing is actually where there is rebuttal 25

of whatever testimony of those witnesses who 1 submitted the pretrial testimony. 2 Then the permit board based on 3 all of that makes a decision. The decision can 4 be to affirm whatever their original decision 5 was, it could be to change their original 6 decision, or it could be to modify it. That 7 decision then is appealable to the Chancery 8 Court, and you have to request for the appeal, 9 and then based on the record that is generated 10 during the formal evidentiary hearing before 11 the permit board, it then goes to Chancery 12 And then there is a decision there and 13 Court. ultimately it can go to the State Supreme Court 14 that if aggrieved parties continue to appeal 15 it. That's the process. 16 Next step is to formalize a 17 transcript, then to -- the staff to prepare the 18 information for the permit board and bring it 19 to the permit board, the permit board to make a 20 I do not know today what day that decision. 21 will be. Yes, ma'am. 22 **REPRESENTATIVE FRANCES FREDERICKS:** 23 Do I need to send another letter 24 to you to ask, because I've already requested 25

1 an evidentiary hearing because I was afraid of 2 what was going to happen, do I need to --3 MR. JERRY CAIN: 4 Yes, ma'am. I'm sorry, I should 5 have remembered. That's correct. You have 6 already appealed the mining permit, and what 7 the staff expects, there may be appeals of the 8 wastewater, the water permits, and so if there are appeals we will handle all of those 9 10 together. So you will not necessarily have to re-request an appeal of the mining permit. 11 If 12 the decision on the wastewater permit is adverse to your position, then you would need 13 to request an appeal, if you care to, of that 14 15 permit, the wastewater permit. **REPRESENTATIVE FRANCES FREDERICKS:** 16 17 Would those two hearings be at the same time? 18 MR. JERRY CAIN: 19 Yes, ma'am. 20 **REPRESENTATIVE FRANCES FREDERICKS:** 21 Do I have to go through 22 Okay. 23 that in order to get to Chancery Court, is that 24 what you are saying? MR. JERRY CAIN: 25

1	Yes, ma'am.
2	REPRESENTATIVE FRANCES FREDERICKS:
3	Have to do the evidentiary
4	hearing in order to get into Chancery Court?
5	MR. JERRY CAIN:
6	Yes, ma'am. Again, that all
7	depends on whatever the decisions are and who
8	is aggrieved and so forth. So it's a process.
9	And it's 30 days from the date of the permit
10	board action to request a hearing; is that
11	right? So the date the permit board makes a
12	decision on the modification of the mining
13	permit and to the wastewater permit, there is
14	30 days from that point to request the hearing.
15	REPRESENTATIVE FRANCES FREDERICKS:
16	So I need to do another request?
17	MR. JERRY CAIN:
18	If you feel aggrieved and are so
19	moved to do so.
20	REPRESENTATIVE FRANCES FREDERICKS:
21	I feel I'm going to be aggrieved,
22	that's why I'm trying to stay ahead. I'm
23	trying to keep it moving.
24	MR. JERRY CAIN:
25	I am not trying to discourage you

Г

I just want to be careful from doing that. 1 that this record isn't showing that Mr. Jerry 2 Cain is recommending that all this stuff be 3 appealed. That's the process. I'm giving a 4 last opportunity for anybody that would like to 5 make a comment? 6 MEMBER OF THE AUDIENCE: 7 I would like to say, I just 8 recently started walking a while back here, as 9 you can see I need to, and it's rather nice 10 right there on 34th. We've got the sidewalks 11 there and it's nice and now you want to take 12 the application to let the guy put the pit 13 I'm asking, please don't do there or whatever. 14 it because our people in our neighborhood are 15 getting out more and exercising more, and 16 that's better than putting a pit there and 17 people getting sicker than what they already 18 Please do not do it. are. 19 MR. JERRY CAIN: 20 Yes, ma'am. Anybody else before 21 I close this hearing? 22 MEMBER OF THE AUDIENCE: 23 I would like to say something. Ι 24 really appreciate you all coming down here and 25

1	listening to us, and I'm praying and I'm asking
2	you all, I'm asking the people in this room
3	that know how to pray, let's pray. We do not,
4	if you don't get anything else out of this
5	tonight, we do not, do not. We're not talking
6	about no park, I don't even want a park to come
7	up when you all are talking about this, we just
8	plain simple do not want this. Just that plain
9	and simple. No park to come up. We just don't
10	want that pit. Thank you.
11	MR. JERRY CAIN:
12	Yes, ma'am.
13	BOOKER NATSON:
14	Sir, before you close out. My
15	name is Booker Natson, again. And here in
16	America we are supposed to be a nation, one
17	nation under God where the will of the people
18	is the mandated, but we saw in the last
19	presidential election where the man that got
20	the popular vote didn't become the president.
21	That hurt me because I thought that this was
22	America was striving to be that ideal that we
23	preach to all the world about.
24	If this board ignore the will of
25	the people, then what we're saying to the world

ł

that we are hypocrites. We don't respect the will of the majority, but the minority with the money. We are at war right now in Iraq. We're trying to prevail and to tell the world that democracy and peace is what we're all about. But when we still have areas like here in Mississippi where if the people's will do not go forward, then all we're saying is nothing. It's absolutely nothing.

1

2

3

4

5

6

7

8

9


And I would pray that the time 10 would come when this country will live up to 11 the ideas that all the founding fathers wanted 12 it to be, and I believe that here in this room 13 tonight and the world today, I believe America 14 is still in the developing process, and we 15 tonight can still allow the will of the people 16 and the ideas that our founding fathers founded 17 this land on to go forward by not allowing the 18 minority with the money to override the will of 19 the majority on this project. And that's all I 20 have to say. Thank you, sir. 21 MR. JERRY CAIN: 22 Yes, ma'am. 23 PAULA VASSEY: 24 I just have two more things for 25

the environmental justice division of yours. 1 We do consider this an environmental racist or 2 injustice issue. We know that in no rich white 3 community in this area would this be even on 4 the table, okay. And then there is another 5 thing which is when dealing with issues that 6 affect quality of life, we would like for the 7 DEQ to always consider their mission statement, 8 and I would hope that every letter that comes 9 into your office on this issue would quote your 10 mission statement back to you. It's a good 11 statement, it just needs to be -- it just needs 12 to be included in every issue. You know and I 13 know on cumulative impacts, past, present, and 14 future, in this particular neighborhood and 15 area, it needs to be emphasized. Cumulative 16 impacts are killing this community. This is 17 one of the oldest communities in this area. 18 They've 19 They deserve the chance to survive. been herded into an area where they can't get 20 out because they can't afford it. They can't 21 sell where they're at, they're taxed to death 22 on it, it needs to be considered. They deserve 23 the right to have a community to raise their 24 25 family, and you heard comments, most of the

people in this area have owned their houses in 1 2 the 30 to 60 year range. They can't afford to 3 go anywhere else. They look to our state and federal agencies to represent them and take 4 care of them and keep their communities safe 5 environmentally request that you please 6 consider cumulative impact. They had the Butch 7 Ward project, they have the airport project, 8 they have a parking garage that gets more 9 consideration than they do. It's a 13 acre 10 They have an imminent domain wetland fill. 11 project going in where the airport is taking 12 people's property. They have just issue after 13 They never get time to rest and enjoy 14 issue. living because they're always fighting in their 15 community to keep their community as a whole. 16 Thank you. 17 MR. JERRY CAIN: 18 Okay, anyone else that would like 19 to make a comment? Seeing no one, I close this 20 Thank you. 21 hearing. 22 (WHEREUPON THE HEARING WAS CONCLUDED) 23 24 25

1	
2	
3	
4	
5	REPORTER'S CERTIFICATE
6	I, HUEY L. BANG, Certified Shorthand
7	Reporter and Notary Public in and for the State
8	of Mississippi do hereby certify that the
9	proceedings were reported by me in shorthand
10	and transcribed under my personal supervision,
11	and is a true and correct transcript to the
12	best of my ability and understanding;
13	That I am not of Counsel, nor related
14	to Counsel or the parties hereto, and in no way
15	interested in the outcome of this event.
16	
17	NyJYX
18	HUEY L. BANG
19	CERTIFIED SHORTHAND REPORTER #1147
20	REGISTERED MERIT REPORTER
21	CERTIFIED REALTIME REPORTER
22	NOTARY PUBLIC
23	My Commission Expires September 17, 2005.
24	
25	

t



### APPENDOX A-ZONING

•				
в	1	1	ł	

٦

			_		MITTE				_								••			•••		7
Need not be conducted entirely within a completely enclose	ed au	-ueu	HE.		nie. 🗉	-= N	ot aller	wed													WE V	AE
- Allowed by Right P = Planning Commission opprove	ו •יז־	<u>a</u> =	Specia	W N TE	1.1.10	-= N R.1.7.	5 R.I.	R.2	R.3	R-4	R-0	R-B	B-1	B-2	<b>B-</b> 3	8.4	1.1	1.2	-		-+	
A	-18	- 18 1	1.06				+	1-													1	
aming setablishment. Any gaming establishment lo- raised wholy on property owned by the State of Minsie- sippi Port Authority shall not receive approval by the city of Oulfnort of the proposed use but the gaming relabilishment aball mest all other supplemental gam- ing regulations. Any gaming establishment ainli by heated adjacent to re within a reasonable distance from a major arterial or thoroughdire. (Inly explicit properties mighbe for gaming stablishment based on properties mighbe for gaming stablishment based on properties fact Large and located south of U.S. Iligh-	-	-	-		-	-								X 	-	-		X	-		-	-
olution in the second second ministers	_	_	P		-	P	-	. 1	1-	-	F	1	+	L	-	<u>-</u>	·	·   ·	1	<u>:</u>	-	1-
Course of contained and			· ·	+			-1-		-   -	-   -	1-	1=	1-	R		1		1		<u> _</u>		1-
Cymassium	_			+	+-	+-	1.		•	Τ-	R	n	R	R	R	F	-+-	4-	+	+		t
Library or reading room	-	1-	1-	+-				-  -	-1-		-	-  -			<u>'</u>  =	1-	-1-	-1-	+-	1-	F	╀
Moduler structures	-	1=	+=	+-	+		-1-	_	 R   -	-1-	R	R	R	R	R			-1-	1	1=	┟═	+
Park or playgraund (public)*	-	1-	R	+-		-+-:	-+-		<b>P</b> .	-1-	. R	I	: R	F	1 R		-	1-	- -	- -	1-	-[-
Necreation centers (public)	1=	1	. _ <u>r</u>		-+		-+-	_†	=†.	-1-	· ·	1.	-	·   1	'	1	P	- -	- -	- -	-	1
Stepuling rauge	1=	1-	+-		-+	-+	-+-	_†		_1-	-   -		<b>ι</b> π		1		-1:	= :	-1-	- -	+-	+
Theater, indeer	-	1=	<u>' </u>						_	-1-	-   -	- [-	- [-	- 1	<u>r   -</u>	<u>·</u> Ŀ	-1	<u>p  </u>	<u>_l</u>	<u> </u>	12	Ц
Theater, ourdonr"		-	_ل	-1-	<u> </u>																- <b>T</b> -	
Water reluted:		_					- T				-1-	-1-	-1-	-[	R -	-  ·	_	-1	=ŀ	ᆂ	-+-	8
Recreational uses	1-	<u>.                                    </u>	-   -				-+		+					-	R   -	-	-	-	-1:	<u>-</u>  :	-1'	-
Harbors and their customary accessory uses	-	- [ -	-1-		-   -	·		54 F	16.	-	-1-	-1-	-1-	-1	R	-[	-	ᅴ	킈	그		R
·· ·· · ·· ·· ·· ·· ·· ·· ·· ·· ·· ·· ·	Τ-	-   -	-   -	-1-	-+-	-+-	-+	-	-			_†		-1	n .	-1	-	-	-	-1	-+-	R
l'iere	Τ-	- ] -	- <u> </u> ·				<u> </u>	•			_†			_1	R	-1	-		-		-	R
Noat launches	7-	-1-	- [		-	-	á		- 99		-+	÷		=1	R	-1		*	<b>N</b> 1		· -  -	R
Land leased fueling docks		-	-]	- [		=+-	ᅳᆉ		1-	┝═╂	<u>-</u> †	-+		_	R	_1		-	*			R
Lond based balt stores	- T	~ -	-T	- [	-	-+			1-	ᅴ		$\Xi$		Ф.	ĸ	33			-		• • • ]	n
Land heard concessions	1	_†	-1	-1	- [			<u> </u>	.[				$\frac{-}{n}$	R	R	R				-1		_
Land Inned restrooms	-†	_†	_†	-	~	-			1-		-1	Р	"		۲		L	<u> </u>	اا			
YMCA, YWCA, or similar institution										·					<b></b> _			T	1-		-1	Ξ
RESOURCES PRODUCTION OR EXTRACTION		R		-1	<u> </u>	[					_	_	-	-	F	_	F	- R	+-	R		[-
Agricultural usen	+	-	-1					-	-			81	-	1	1-1		╞		+_	n		-
Avisry*		귀	ᅴ	_		<u> </u>		-	-	·   -		1.4	-				-	+	+-	1		F
(Inteliery: Pouttry	_	ᅴ	-+					Γ			_	_	-	_	-	-	-	-   x	X	X	1-	1-
Natural production uses, including extraction of oil, go or other matural mineral deposit, such as sand, cing gravel XX	40	_	-	-	-			_				-		1-	<u> </u>		1-		<u> </u>	1-	t	t

Modular structures

Supp. No. 33. Rev.

.

1629

.....

•

## TO: ALL COMMUNITY FRIENDS AND BUSINESS OWNERS

PURPOSE: A PROPOSED 40 ACRES 25 FEET DEEP POND ON CORNER OF 33<sup>rd</sup> Street and 34<sup>th</sup> Avenue WHICH WILL DUMP 2 MILLION GALLONS OF WATER PER DAY ALONG THE R/R TRACKS INTO BRICKYARD BAYOU.

# PLEASE PLAN TO ATTEND **TWO** VERY **SPECIAL PUBLIC HEARING ON TUESDAY SEPTEMBER 9, 2003:**

TIME: 3:00 P.M. HELD BY CITY OF GULFPORT ZONING COMMISSION AND CITY OF GULFPORT PLANNING COMMISSION AT 5:30 P.M.

LOCATION: CITY OF GULFPORT FIRE STATION, 1515 23RD AVENUE



KEN COMBS Mayor

Jimmie Jenkins Councilman. Ward One

Richard Rose Councilman. Ward Two

Ella Holmes-Hines

Kim B. Savant Councilman, Ward Four

Ricky Dombrowski Councilman. Ward Five

iarles E. "Chuck" Teston Councilman, Ward Six

Billy Hewes

DEPARTMENT OF BAN DEVELOPMENT

SANDY BAYLOR Director

Community/Economic Development Division 228-864-5657 Fax: 228-214-4487

Planning Division 228/868-5710 Fax: 228-868-5708

uilding Code Services 228-868-5715 Fax: 228-868-5716

1410 24th Ave. Gulfport. MS 39501

Gulfport, MS 39502

# CITY of GULFPORT

September 10, 2003

W. C. Fore, LLC P.O. Box 3058 Gulfport, MS 39505

RE: Case File Number: 0308PC115 - Mickey J. Bellande for W. C. Fore, LLC, property owner, requests Special Exception Use Permit to allow the extraction of sand (strip-mine) in a I-1 district located on tax parcel number 0810L-01-004.000, THAT PART OF N 1039 FT OF NE1/4 OF NW1/4 LYING W OF RAIL-ROAD; ALSO THAT PART OF W1/2 OF NW1/4 LYING E OF 34TH AVE SEC 33-7-1 and tax parcel number 0810M-03-002, BEG AT N W COR OF S W 1/4 RUN E 25 FT TO BEG TH RUN E 1829 FT S 378 FTW 1829 FT N 370 FT TO BEG PARCEL SEC 33-07-11. (Located south of Washington Street, north of and adjacent to 33<sup>rd</sup> Street, east of and adjacent to 34<sup>th</sup> Avenue and west of Highway 49

To Whom It May Concern:

At their Special public hearing on Tuesday, September 9, 2003, the Gulfport City Planning Commission considered the above referenced case.

This letter will officially notify you that the Planning Commission denied the request.

The applicant or any person may appeal this decision to the Gulfport City Council within fifteen (15) days of the public hearing. The filing fee for an appeal is based on the actual cost of the required official transcript and any related miscellaneous charges. Any appeal shall be in writing and submitted to the Department of Urban Development-Planning Division stating what decision is being appealed and why.

If you have any questions or comments, please contact this office at 868-5710.

Sincerely,

URBAN DEVELOPMENT PLANNING DIVISION

a D. Parlo

Paula D. Doyle Planner II

cc: Adjacent Property Owners



Where your ship comes in"

KEN COMBS Mayor

Jimmie Jenkins Councilman. Ward One

Richard Rose Councilman. Ward Two

Ella Holmes-Hines Councilwoman, Ward Three

Kim B. Savant Councilman, Ward Four

Ricky Dombrowski Councilman. Ward Five

harles E. "Chuck" Teston Councilman, Ward Six

Billy Hewes ilman. Ward Seven

#### DEPARTMENT OF RBAN DEVELOPMENT

SANDY BAYLOR Director

Community/Economic Development Division 228-864-5657 Fax: 228-214-4487

Planning Division 228/868-5710 Fax: 228-868-5708

Building Code Services 228-868-5715 Fax: 228-868-5716

1410 24th Ave. Gulfport. MS 39501

U.O. Box 59 Gulfport, MS 39502

## CITY of GULFPORT

September 10, 2003

Mr. W. C. Fore W. C. Fore, LLC P.O. Box 3058 Gulfport, MS 39505

RE: Case File No. 0308ZB114 - - Mickey J. Bellande for W. C. Fore, LLC, property owner, requests Special Exception Use Permit to allow the extraction of sand (strip-mine) in a I-1 district located on tax parcel number 0810L-01-004.000, THAT PART OF N 1039 FT OF NE1/4 OF NW1/4 LYING W OF RAIL-ROAD; ALSO THAT PART OF W1/2 OF NW1/4 LYING E OF 34TH AVE SEC 33-7-1 and tax parcel number 0810M-03-002, BEG AT N W COR OF S W 1/4 RUN E 25 FT TO BEG TH RUN E 1829 FT S 378 FTW 1829 FT N 370 FT TO BEG PARCEL SEC 33-07-11. (Located south of Washington Street, north of and adjacent to 33<sup>rd</sup> Street, east of and adjacent to 34<sup>th</sup> Avenue and west of Highway 49

To Whom It May Concern:

At their Special public hearing on Tuesday, September 9, 2003, the Gulfport Zoning Board of Adjustment and Appeals considered the above referenced case.

This letter will officially notify you that the Zoning Board approved the request per staff recommendation to issue a <u>conditional</u> Special Exception Use permit regarding the strip mine project. The conditions are listed in letter dated August 27, 2003 from Ray Eaton, Planning Administrator, City Engineer's technical letter dated August 5, 2003 and Building Department letter dated August 27, 2003 to W. C. Fore and Traffic and Safety recommendation form dated August 18, 2003. This procedure will enable the State Department of Environmental Quality to begin their review process as set forth in their July 30, 2003 letter to Mr. Fore. In addition, as set forth in the letter dated August 27, 20C3 from Ray Eaton, Planning Administrator that the general consensus of all City departments involved being satisfied before any final permits are issued.

Any person may appeal this decision to the Gulfport City Council within fifteen (15) days of the public hearing. The filing fee for an appeal is based on the actual cost of the required official transcript and any related miscellaneous charges. Any appeal shall be in writing and submitted to the Department of Urban Development-Planning Division stating what decision is being appealed and why.



tere your ship comes in"

KEN COMBS

Jimmie Jenkins Councilman. Ward One

Richard Rose Councilman, Ward Two

Ella Holmes-Hines ouncilwoman. Ward Three

Kim B. Savant Councilman. Ward Four

Ricky Dombrowski Councilman. Ward Five

harles E. "Chuck" Teston Councilman. Ward Six

Councilman. Ward Seven

DEPARTMENT OF IRBAN DEVELOPMENT

> SANDY BAYLOR Director

Community/Economic Development Division 228-864-5657 Fax: 228-214-4487

Planning Division 228/868-5710 Fax: 228-868-5708

Building Code Services 228-868-5715 Fax: 228-868-5716

1410 24th Ave. fport. MS 39501

P.O. Box 59 Gulfport. MS 39502

# **CITY** of **GULFPORT**

If you have any questions or comments, please contact this office at 868-5710.

Sincerely,

URBAN DEVELOPMENT PLANNING DIVISION

and D. Pape

Paula D. Doyle Planner II

/-CC: Adjacent Property Owners

### MISSISSIPPI 401 WATER QUALITY CERTIFICATION REGIONAL CONDITIONS FOR NATIONWIDE PERMITS ENCLOSURE I

The Office of Pollution Control certifies that the applicant's above-described activity will be in compliance with the applicable provisions of Sections 301, 302, 306, and 307 of the Federal Water Pollution Control Act and Section 49-17-29 of the Mississippi Code of 1972, if the applicant complies with the following conditions:

The following NWPs are authorized by this certification for a period of five years from their effective date, provided the projects comply with the following conditions:

1. For discharges of dredged or fill materials associated with the construction of a residence or place where people are employed or congregate, the applicant should provide documentation that the residence or establishment can make a connection to an existing OPC approved central sewage collection and treatment system or provide a State Department of Health Soil and Site Evaluation System/Recommendation for an individual wastewater disposal system.

The applicant shall obtain coverage under the State's Storm Water Construction General Permit (MSR10) in order to discharge storm water associated with construction activity including clearing, grading, excavation or other land disturbance activity disturbing five or more acres. Construction activity that disturbs one acre or more will require the approval of the Office of Pollution Control after March 10, 2003.

- 3. No sewage, oil, refuse, or other pollutants shall be discharged into the watercourse.
- 4. The turbidity outside the limits of a 750-foot mixing zone shall not exceed the ambient turbidity by more than 50 Nephelometric Turbidity Units.

NWP No. 1, Aids to Navigation	NWP No. 2, Structures in Artificial Canals
NWP No. 3, Maintenance	NWP No. 4, Fish and Wildlife, Harvesting, Enhancement and Attraction Devices and Activities
NWP No. 5, Scientific Measurement Devices	NWP No. 6, Survey Activities

- 2. OPC shall be notified of projects that are five acres or greater in size and projects that have associated discharge of cuttings, drilling mud, hydrostatic testing water, or any other waste material.
- 3. The applicant shall obtain coverage under the State's Storm Water Construction General Permit (MSR10) in order to discharge storm water associated with construction activity including clearing, grading, excavation or other land disturbance activity disturbing five or more acres. Construction activity that disturbs one or more acres will require the approval of the Office of Pollution Control after March 10, 2003.
- 4. No sewage, oil, refuse, or other pollutants shall be discharged into the watercourse.
- 5. The turbidity outside the limits of a 750-foot mixing zone shall not exceed the ambient turbidity by more than 50 Nephelometric Turbidity Units.

NWP No. 14, *Linear Transportation Crossings*, is authorized by this certification for a period of five years from its effective date, provided projects comply with the following conditions:

- 1. Extreme care shall be taken to prevent the permanent restriction or impedance of water flow. Pre-construction hydrology shall be maintained.
- 2. This NWP shall not apply to natural tidal waters for personal transportation.
- 3. The applicant shall obtain coverage under the State's Storm Water Construction General Permit (MSR10) in order to discharge storm water associated with construction activity including clearing, grading, excavation or other land disturbance activity disturbing five or more acres. Construction activity that disturbs one or more acres will require the approval of the Office of Pollution Control after March 10, 2003.
- 4. No sewage, oil, refuse, or other pollutants shall be discharged into the watercourse.
- 5. The turbidity outside the limits of a 750-foot mixing zone shall not exceed the ambient turbidity by more than 50 Nephelometric Turbidity Units.

NWP No. 18, *Minor Discharges*, is authorized by this certification for a period of five years from its effective date, provided the projects comply with the following conditions:

1. For discharges of dredged or fill materials associated with the construction of a residence or place where people are employed or congregate, the activity must comply with the following:

- 2. The applicant shall obtain coverage under the State's Storm Water Construction General Permit (MSR10) in order to discharge storm water associated with construction activity including clearing, grading, excavation and other land disturbance activity disturbing five or more acres. Construction activity that disturbs one acre or more will require the approval of the Office of Pollution Control after March 10,2003.
- 3. No sewage, oil, refuse, or other pollutants shall be discharged into the watercourse.
- 4. The turbidity outside the limits of a 750-foot mixing zone shall not exceed the ambient turbidity by more than 50 Nephelometric Turbidity Units.

NWP No. 28, *Modifications of Existing Marinas*, is authorized by this certification for a period of five years from its effective date, provided the projects comply with the following conditions.

- 1. This NWP shall only apply to marinas that have an existing operating wastewater pumpout facility with appropriate signage showing its location as well as other appropriate waste disposal information.
- 2. For discharges of dredged or fill materials associated with the construction of a residence or place where people are employed or congregate, the applicant should provide documentation that the residence or establishment can make a connection to an existing OPC approved central sewage collection and treatment system or provide a State Department of Health Soil and Site Evaluation System/Recommendation for an individual wastewater disposal system.
- 3. No sewage, oil, refuse, or other pollutants shall be discharged into the watercourse.
- 4. The turbidity outside the limits of a 750-foot mixing zone shall not exceed the ambient turbidity by more than 50 Nephelometric Turbidity Units.

NWP No. 29, *Single-Family Housing*, is authorized by this certification for a period of five years from its effective date provided the project complies with the following conditions:

1. The applicant shall provide documentation that the residence can make a connection to an existing OPC approved central sewage collection and treatment system or provide a State Department of Health Soil and Site Evaluation System/Recommendation for an individual wastewater disposal system.

5. The turbidity outside the limits of a 750-foot mixing zone shall not exceed the ambient turbidity by more than 50 Nephelometric Turbidity Units.

NWP No. 36, *Boat Ramps*, is authorized by this certification for a period of five years from its effective date provided the project complies with the following complies with the following conditions:

- 1. Boat ramp parking areas with impervious surfaces (concrete, asphalt) that have a surface area equal to or greater than one acre shall provide for storm water management. The first 0.5 inch of storm water runoff from impervious parking and road surfaces shall be treated using OPC approved best management practices before release. The storm water plan should be submitted upon application for a NWP and shall be forwarded to the OPC.
- 2. The applicant shall obtain coverage under the State's Storm Water Construction General Permit (MSR10) in order to discharge storm water associated with construction activity including clearing, grading, excavation
- 3. and other land disturbance activity disturbing five or more acres. Construction activity that disturbs one acre or more will require the approval of the Office of Pollution Control after March 10, 2003.
- 4. For discharges of dredged or fill materials associated with the construction of a residence or place where people are employed or congregate, the applicant should provide documentation that the residence or establishment can make a connection to an existing OPC approved central sewage collection and treatment system or provide a State Department of Health Soil and Site Evaluation System/Recommendation for an individual wastewater disposal system.
- 5. No sewage, oil, refuse, or other pollutants shall be discharged into the watercourse.
- 6. The turbidity outside the limits of a 750-foot mixing zone shall not exceed the ambient turbidity by more than 50 Nephelometric Turbidity Units.

NWP No. 39, *Residential, Commercial and Institutional Developments*, is authorized by this permit for a period of five years from its effective date, provided projects comply with the following conditions:

- 1. Intermittent stream impacts in excess of 300 linear feet shall not be authorized by this certification.
- 2. For discharges of dredged or fill materials associated with the construction of a residence or place where people are employed or congregate, the applicant should provide documentation that the residence or establishment can make a

NWP No. 41, *Reshaping Existing Drainage Ditches*, is authorized by this certification for a period of five years from their effective date, provided projects comply with the following conditions

- 1. The side slopes of banks and spoil disposal areas shall be 3:1 (horizontal:vertical).
- 2. This NWP shall apply to created ditches only. No impacts to naturalized steams shall be allowed.
- 3. This NWP shall not authorize the modification of greater than 500 linear feet of existing serviceable drainage ditches constructed in non-tidal waters.
- 4. Buffer zones shall be 25 feet minimum from top of drainage ditch.
- 5. Spoil disposal areas shall be discontiguous and immediately seeded and stabilized to prevent the movement of sediment off-site and into adjacent drainage areas.
- 6. Work shall be conducted from one side of the waterbody only, where possible.
- 7. Large trees on the work side shall be avoided where possible.
- 8. Banks shall be immediately seeded and stabilized upon completion of construction.
- 9. The applicant shall obtain coverage under the State's Storm Water Construction General Permit (MSR10) in order to discharge storm water associated with construction activity including clearing, grading, excavation and other land disturbance activity disturbing five or more acres. Construction activity that disturbs one acre of more will require the approval of the Office of Pollution Control after March 10,2003.
- 10. No sewage, oil, refuse, or other pollutants shall be discharged into the watercourse.
- 11. The turbidity outside the limits of a 750-foot mixing zone shall not exceed the ambient turbidity by more than 50 Nephelometric Turbidity Units.

NWP No. 42, *Recreational Activities*, is authorized by this certification for a period of five years from its effective date, provided the projects comply with the following conditions:

1. Intermittent stream impacts in excess of 300 linear feet shall not be authorized by this certification.

3. Intermittent stream impacts in excess of 300 linear feet shall not be authorized by this certification.

15

- 4. This certification shall not authorize in-stream treatment of stormwater.
- 5. No sewage, oil, refuse, or other pollutants shall be discharged into the watercourse.
- 6. The turbidity outside the limits of a 750-mixing zone shall not exceed the ambient turbidity by more than 50 Nephelometric Turbidity Units.

NWP No. 44, *Mining Activities*. The request for Water Quality Certification for this permit is hereby denied.

The Office of Pollution Control also certifies that there are no limitations under Section 302 nor standards under Sections 306 and 307 of the Federal Water Pollution Control Act, which are applicable to the applicant's above-described activity.

# Oulfport contractor wants to build park

#### By MIKE CUMMINGS THE SUN HERALD

**GULFPORT** — Gulfport contractor W.C. Fore plans to build a lakeside park and donate it to the city.

He would build the lake, too.

Fore owns 115 acres north of 33rd Street and east of 34th Avenue. He will excavate enough dirt from the property to fill a 60-acre expansion project at the State Port at Gulfport that his company is contracted to perform.

He plans to turn the resulting hole into a lake surrounded by a 40-acre park.

Fore said he would install a fence around the property, provide landscaping and build vilion.

for other amenities, such as tennis courts or ballfields, he said.

Asked what the park project would cost him, he replied, "To tell you the truth, it's a wash."

He said he would have little use for the \$1 million property once the dirt is excavated and he believes the surrounding communities would benefit from a park.

"A hole in the ground doesn't have any value," he said. "A park has value."

The 28th Street Park is the only city park in the area.

The City Council gave the plan preliminary approval earlier this month. The property is located in Councilman Jimmie Jenkins' ward.

"I'd like to see it used as place where people could go to relax and have a picnic or barbecue," Jenkins said, adding that the city could build a walking track around the lake's perimeter.

Fore said the park won't be completed for three to five years.

Mike Cummings can be reached at 896-2393 or at mcummings@sunherald.com August 8, 2003

#### Fore's Proposed Construction

Meeting called to order by Rep. Frances Fredericks. Invocation by Rev. Lawrence Collins. Chris Laganre, from Gene Taylor's office, told both sides to get together to work out differences. Correction by Deborah McGhee stating the purpose of this meeting is to hear Mr. Fore's plans for the construction and this group will conduct a larger community meeting to present today's proposes to.

Mr. Fore yielded the floor to Bobby Gavin to present his proposed construction. He stated Mr. Fore has made application for a permit to mine  $\pm$  48 acres. The project will be divided in three phases. Phase I will cut the pit. The water leaving its natural state mining a ditch. Currently 100% of the water in the site drains into Turkey Creek. Phase II and Phase III the water will stay in its natural state. In these phases the water will go through a limestone velocity break and will cross 33<sup>rd</sup> with discharge particles to natural ditch that runs parallel to the railroad track. The water will then go to Brickyard Bayou. They will clear right of way to the pit and install a 6' high safety fence with one access. Access to the mining area will be on 33<sup>rd</sup> with 2 -12' fences with lockable gates. North existing wetlands will stay a minimum of 300 ft away from the wetlands. There will be a 100' buffer between 33<sup>rd</sup> and a 150' buffer between the burn centiment pond. He will clear only enough land around the perimeter to install a 6' ft. There will be environmental controls to prevent runoff. When this area is completed, he will then start Phases 2 and 3. The surface water will be taken in stillen basins that has a baffel in it, then the water will cross 33<sup>rd</sup> and follow Fore's property line and dump into the existing ditch. The distance to residential area is 900'. This project will pump 2 million gallons of water a day.

#### Mr. Fore's plans for the park

open air pavilion fence will remain surface walking track landscaping

He will provide a Performance Bond to the city to guarantee this work will be performed.

He also stated he saved the city \$18 million. He was the only local company that bided on this project. The other company's bids were \$28 million and \$39 million.

### Questions from the floor:

Frank Hubiak, U. S. Army COE, asked the depth of the pit? Response: The depth of the pit will be 20', you will be able to walk all around before you get in deep water. It will be topsoil and grass to walk out to the pond.

Howard Page asked the depth of the natural water table. Response: 2-4'. All environment issues addressed to the Core of Engineers. It will take 3 to 4 years to complete the project, and at that time the property will be deeded to the City of Gulfport. The city has plans to use the area as a recreational park.

It was asked what will he (Mr. Fore) do with the remaining acreas? Response: The remaining 35 acres south of 33<sup>rd</sup>, and he emphasized that this is just a thought, but he's seen on the news that there's a great need for affordable housing in this area.

What material will go to the port? Response: All upland material will go to the port. Wetland material can't go to the port.

Rev. Collins asked the name of the project? Response: The "Harreld Pit"

Rep Fredericks asked how will the water get to Brickyard Bayou? Response: There's currently an elevation pipe by the railroad that's 25' with a difference of 9'. And with the difference he will connect at that point and redirect the water.

Chris Laganre asked has all permits been secured? Response: Currently has a permit from the COE and the permit from the DEQ is in limbo.

#### Permits

Ron Krizman stated the COE issued a permit to the city for expansion dirt to come from the uplands. They now will have to retract that letter and Fore has to explain that he can avoid using wetlands in this project. It was stated that the elevated dike 3' around the pit, then you are filling wetlands and need a permit. Mining permit was issued with conditions: local approval, other environmental approval and if the mining site is changed then the permit has to be modified. Mr. Fore needs to complete the water permit application. Permit with DEQ is conditioned upon completed application, public hearings and all appeals has to be addressed.

It was asked who oversees the project once all permits are acquired? Response: DEQ oversees everything in their permit, waste water and mining oversees their areas and the city will have to enforce safety.

Rep Fredericks asked who determines the value of the Performance Bond? Response: The bonding company determines the value of the bond depending on the work stated to be performed.

Meeting adjourned with prayer by Rev. Collins

### **Community Meeting**

Rep Fredericks opened up by stating we will have an invocation and two people will talk about the environment, Rose Johnson and Howard Paige. Invocation Dec. Donald Garrett.

Rose Johnson stated she's chairman of Sierra Club and she's here to lend support and will take up legal action. Howard will discuss environmental issues. Sierra Club wants to work with community on this project. If the community is in support of the project they will support that decision, and if they want to stop it, they will support that to.

Howard Paige: His fear is the city doesn't have money to maintain the park. We want a "Surety Bond" because you don't have to take it to court. Whereas, a Guarantee Bond you have to sue him to get the work performed. Six foot fence is inadequate, this will be unmonitored. Keep an eye on this project, this will have a major affect on the community.

Dale McGhee: How much of this land is wetlands.

Howard Paige: Not a lot, but enough for him to get COE permit.

Rep. Fredericks: Pumping 2 million gallons of water everyday through the pipe. How will that affect the community?

Howard Paige: The settling pond will take mud from the water and pass clean water through the pipe. We want this answer from DEQ.

Question: Do most people here want to oppose the lake?

Majority of people present said they want to oppose the lake.

Rep. Fredericks: Mr. Fore goes before the Planning Commission on th 21st and told everyone to speak freely.

Reading of Minutes from August 8, 2003 meeting. In addition to the August 8th minutes, I, Deborah McGhee, was contacted on August 13th by Mr. Fore to discuss what he's willing to put in the park, so I read that list. Mr. Fore stated he wrote a letter to Jim Simpson and told him he's willing to put:

48 acre lake stocked 1/2 mile asphalt walking track landscaping

concrete picnic tables 40X80 open pavilion w/ cover Electricial areate system ( blows air into the water to create a ripple effect so mosquitoes eggs won't hatch)

He said this is an opportunity to give something back. Also, he's willing to give a gift over a one year period of \$20,000 to sick children or sick adults.

After the reading of the minutes, a vote was called to oppose the lake. It was unanimously voted to oppose the lake.

Mrs. Fredericks: We can't just say, we don't want the lake, we have to state reasons why.

Reasons to oppose the lake:

• Safety of the children. The park will be surrounded by 6 residential areas, an elementary school, and churches. The facility will not be upkept or manned by the city. The City of Gulfport by its own admission can't support the parks it currently has.

• The future of the community. The area will become a haven for crime because the park is wooded and isolated. (Ex. The "Clower Thornton Park" has become a crime haven and the residents are trying to get it closed.)

Will cause flooding in the Meadow Park Addition to the City of Gulfport.

- Health hazards from the dust in the area, ie, allergies, asthma
- There's currently no infrastructure in the area.
- Concerned about the water quality after the destruction of the wetlands.

• The water will be redirected to Brickyard Bayou and the city is currently having a \$14 million buyout for some of the areas surrounded by Brickyard Bayou because of flooding.

• Six feet fence not adequate to secure the lake from children.

Meeting adjourned.

To: W. C. Fore

From: Deborah McGhee

Date: August 20, 2003

Re: Community Concerns

On August 18, 2003, the surrounding community that will be affected by the "Harreld Pit" met to discuss the previous meeting held on August 8<sup>th</sup> when you presented your proposed project and to discuss their concerns about the project. The community unanimously voted to oppose the project because of the following concerns:

• Safety of the children. The park will be surrounded by 6 residential areas, an elementary school, and churches. The facility will not be upkept or manned by the city. The City of Gulfport by its own admission can't support the parks it currently has.

• The future of the community. The area will become a haven for crime because the park is wooded and isolated. (Ex. The "Clower Thornton Park" has become a crime haven and the residents are trying to get it closed.)

• Will cause flooding in the Meadow Park Addition to the City of Gulfport.

• Health hazards from the dust in the area, ie, allergies, asthma

• There's currently no infrastructure in the area.

• Concerned about the water quality after the destruction of the wetlands.

• The water will be redirected to Brickyard Bayou and the city is currently having a \$14 million buyout for some of the areas surrounded by Brickyard Bayou because of flooding.

• Six feet fence not adequate to secure the lake from children.

September 3, 2003

### Community Meeting with Mr. Fore

Meeting called to order by Mrs. Fredericks and invocation offered by Dec. Shelton Buckley.

Floor yielded to Mr. Fore. Mr. Fore presented a map that shows the proposed lake area. He said the buffer zone, the green belt won't be seen. The pink slope, is the sand slope and you can walk around the lake. The purple is the water settlement pond. First water comes in and have settlement of mud and particles then clean water will discharge to the second pond. He states that the outfall outside the large ditch starts on his property and falls on the west side of the railroad. No houses in danger of flooding. The city engaged in a \$1.5 million cleaning of the Brickyard Bayou canal. He did the work, the cleaning of the canal, and Brickyard won't flood anymore. His project will take water away from Turkey Creek because Turkey Creek water runs east and he will divert water west to dump into Brickyard Bayou.

Question: Mrs. Fredericks: You said there will be so many trees you won't see the lake from the road. We want the trees removed, and the 6' hurricane fence make it 8'. Will the fence be permanent?

Ans: Mr. Fore: Eventually, when the property is deeded to the city it will include the fence.

Mrs. Fredericks: How far north from the lake to residences? Mr. Fore: 1080' from the apartments Mrs. Fredericks: How far from 34th Street Mr. Fore: 100'. Buffer zone east line of 34th street is 100'.

Mr. Fore continues. The first pond have 4' or 5' of water at all times because you want the settlement to settle to the bottom of the pond. Also, will have a baffel, that is, if he wants the water to run out, he will pull the board, and to let water in, he will put the board in. Fear of park being isolated according to previous minutes, the reason for leaving the green belt is to contain the dust, and when the city gets the land they can destroy the green belt. He says this will be an adult park, you can swim, fish, walk on the track. He doesn't feel like you can drop your kids off and go shopping.

Question: Will the park be supervised?

Mr. Fore: As long as he has it, it will be.

Mrs. Fredericks: What will Mr. Fore turn over to the city?

Mr. Fore: All buffer zones represent 65-70 acres, pavilion, paved walking track, landscaping (ex: Bradford pears), park bences.

Mrs. McGhee: We want bathrooms and water fountains.

Councilman Jimmie Jenkins: This can be a win win situation. We have to consider what the people want as opposed to what the developer want. We're looking at 2 full time people to man the park, opening and closing time. What's best for the majority of the people and what the city can maintain. Along with what the city and county can do. Mr. Fore plan to build affordable housing on 48 acres. The park referenced (the Clower Thornton Park from Aug 18, 2003

community minutes) in Councilman Teston area is not well lighted.

Dorothy Jackson: How deep of a hole and land to dig up?

Mr. Fore: 48 acres, from side to pink area. Asking in permit for 25' deep lake, but it will probably be closer to 20'.

Charlene King: Will you put something in the park for children?

Mr. Fore: Don't know what the city will do with it. But he's putting what he mentioned earlier. Dorothy Jackson: You will be digging 5 years?

Mr. Fore: Slope has to be made and DEQ require standing grass.

Dorothy Jackson: What's to stop you from digging dirt and doing nothing else?

Mr. Fore: I'm willing to put up a bond in favor of the City of Gulfport. The city will call the bonding company and say what work not done.

Deborah McGhee: We want a Surety Bond.

Rep. Fredericks: My concern is you're talking about what you will do. But, we as citizens don't have assurance. We need something in writing. (She addresses Councilman Jenkins and say) the city not telling they will light this area.

Mr. Fore: Willing to let his attorney (Rep. Atty. Jim Simpson) put this in writing.

Rep. Atty Jim Simpson: We're not to that point yet. That's why we're talking to see what the people want. If we would have come here tonight with something in writing it wouldn't had a lake stocked with fish, bathrooms, and water fountain because we didn't know that.

Rep. Fredericks: (addressing Jerry Cain from DEQ) 2 million gallons of water pumped daily, how long will this area stay wetlands?

Jerry Cain: There's few areas in purple. This doesn't require a 404 permit for the wetlands in this area. The port can't receive material from wetlands.

Rep. Fredericks: If he dig this pit, how much erosion from area after it's dug?

Jerry Cain: DEQ role in this is neither a proponent or against. Role is to enforce laws to see if the project meets it. DEQ has three roles:

1) Office of Geology mining permit. Purpose mine minerals how the mine will be left afterwards. Insure they mine as they say, and they have to put bonds up. Before the bond is released the site have to have vegetation. Plan describe angle around slop, vegetation. When the site is left, its left in a stable situation, not an eyesore and safe.

2) Wetland 404 Permit. COE send documents to DEQ, in this case 404 not required.

3) Regulate discharges to surface water to protect state surface water. This case will have discharge process water generated from mining. Will define quality water and storm water, if anything disturbs the ground, you have to regulate storm water. The process is: Application made, mining permit issued. There has been a footprint change in this case and the permit has to be modified. Will have a public hearing on the 30th, with a court reporter, we will listen to anything and will answer questions that we know the answer to. Will provide to the permit board questions and responses.

Dorothy Jackson: What assurance will the city give to the community that what we can't get Mr. Fore to do, the city and county will do. For instance, lighting.

Councilman Jenkins: City hasn't discussed with Mr. Fore what he will do.

Question: What keep water moving to avoid moisquitoes?

Jerry Cain: Wind action, different peaking circulation, and make sure the banks stay clear.

Mary Wilson: Concerning putting park and fence, that's another haven for drunks and drug

#### addicts.

Rep. Atty Jim Simpson: We can't point in time when we can convince you. First satisfy you he has to put up his bonds.

Councilman Jenkins: Will call public meeting with principle and people to hear their voices. He hasn't heard anyone say they don't support this. except, for Hines (she's not here). City has to put up safeguards for people not getting drowned. Things the city can do to make it safe, Question: Who patrol? City police

Rev. Luther Fairley: Have you considered another site for this project? Seems like minority communities is the first sought for major projects?

Mr. Fore: This is private property. I didn't target minority area. This particular material is sand and meets ASTM classification. I will leave a bond, leave to someone a million dollars. I can give it to St. John or any group. There's not a law against building a lake in the city. My vision is to leave something beautiful for the city.

Meeting adjourned.

### Harreld Pit/ Park Community List

In the event, this project is approved, and the lake is constructed in the community, these are somethings we will like to be included in the park:

- ½ mile asphalt walking track with 3-4 benches strategically placed around it
- 40x80 open pavilion with cover with men & women bathrooms & water fountain
- at least 2 bar-b-que pits
- stocked pond
- concrete tables & benches
- lighted park area
- Iandscaping
- playground equipment (i.e. swings, slides, etc)
- water faucet close by bar-b-que pits
- park to be manned by city employees for safety & to keep the grounds clean (i.e. bathrooms)

• Before he turn the park over to the city remove barbed wire from the top of the fence and clear the woods around the lake area, so it can be visible from the park area & to deter illegal activity

• concrete culverts to remove water from the area

• fountain within the pond



STATE OF MISSISSIPPI GOVERNOR HALEY BARBOUR MISSISSIPPI DEPARTMENT OF ENVIRONMENTAL QUALITY CHARLES H. CHISOLM, EXECUTIVE DIRECTOR

To: File

From: Michelle Vinson

Re: W. C. Fore Trucking Mining Notice of Intent – General Permit

Date: March 1, 2004

Department of Environmental Quality staff determined in June 2003 that due to the nature of the proposed discharge an individual NPDES Discharge Permit would be more protective of human health and the environment. The proposed project information submitted by the applicant in association with the Mining Notice of Intent has been transferred to the individual file, MS0058912.

The Mining Notice of Intent was withdrawn by applicant request.





STATE OF MISSISSIPPI Ronnie Musgrove, Governor Mississippi Department of Environmental Quality Charles H. Chisolm, Executive Director

June 26, 2003

Mr. W. C. Fore W.C. Fore Trucking, Inc. Post Office Box 3058 Gulfport, Mississippi 39505

Dear Mr. Fore:

Re: Mining Notice of Intent Application W. C. Fore Trucking, Inc. Harreld Pit, Harrison County, MS

The Mississippi Department of Environmental Quality (MDEQ) has received your Notice of Intent (NOI) for coverage under the National Pollutant Discharge Elimination System (NPDES) Mining General Permit for the discharge of storm water from a mining site located in Section 33, Township 7 South, Range 11 West, Harrison County, Mississippi. MDEQ staff has coordinated internally with MDEQ's Office of Geology (Geology) and externally with federal agencies in a review of this NOI. This review has revealed a number of apparent inconsistencies in the description of the project as you have proposed it to these various entities. Because of these inconsistencies, we are unable to ascertain the details of the project that is being proposed and what permits or approvals may be required. It is absolutely imperative that the project be clearly defined and that every reviewing agency is reviewing the same set of facts. We strongly suggest that after reviewing this correspondence and consulting with your engineer, you meet with MDEQ staff to be sure that we have effectively communicated on these issues.

Review of the information regarding this proposed project indicates that an individual NPDES permit will be required instead of a general permit. As with all individual NPDES permits, public notice of the permit prior to a decision by the Mississippi Environmental Quality Permit Board (Permit Board) is required and, depending on the level of public interest, a public hearing may be required.

Specifically, our review of the various submittals has generated the following concerns:

1. The Storm Water Pollution Prevention Plan (SWPPP) submitted indicates that a sedimentation basin is to be located in the northwest corner of the property outside of the mining area. The Surface Mining Permit Application (Mining Application) submitted to Geology indicates that a sedimentation basin is to be located in the northeast corner of the property within the mining area. Please address this inconsistency.

- 2. According to the Gulfport North USGS topographic map, a perennial stream bisects the planned mining area. Chapter 3, Section IV.3.a.2 of the Wastewater Regulations requires a minimum of a 150 foot buffer distance between the mining area and the upper banks of perennial streams. Please provide documentation that W.C. Fore Trucking, Inc., will comply with this regulatory requirement.
- 3. According to the NOI and the Mining Application, dredging will not be part of the mining operation of this site. However, these documents also indicate that groundwater is at a depth of five (5) feet below natural grade and that the final depth of the mining operation will terminate at approximately 25 feet below natural grade. These facts appear to indicate that dredging and accompanying discharges will be required to mine the site. Please provide MDEQ with an operations plan that specifically details the method(s) to be employed to mine this site.
- 4. Section C of the Mining Application indicates that the site will be reclaimed through the establishment of grass cover. Information presented through media outlets and obtained by Geology indicates that the mined area will be converted to a large lake/pond. Additionally, the site plans provided to Geology do not account for the presence of the perennial stream located on site. Therefore, please provide a specific reclamation plan for this mining site. Please be aware that the reclamation plan must be amended through Geology, which is a separate submittal from your response to this letter.
- 5. MDEQ is aware that the U.S. Army Corps of Engineers (Corps) has made a determination that no wetlands dredge and fill permit is required for your planned activities at this site. The project described by the Corps in its determination letter, however, does not appear to be consistent with the project for which you have made application to MDEQ. Please provide MDEQ with a copy of all information submitted to the Corps regarding the wetlands permit. Please be aware that although the Corps did not require a permit for the mining of the wetland area, all surface waters, including wetlands, within the State of Mississippi are waters of the state and are regulated as such. Therefore, you may be informed of other regulatory requirements with which you must comply regarding the mining of the wetland area upon MDEQ review of the requested documentation. Also, the Corps' own analysis may change once MDEQ and the Corps are supplied with consistent and complete information on the project.
- 6. Pursuant to Chapter 1, Section I.C.2.a of the Wastewater Regulations, all wastewater treatment facilities must be at least 150 feet from the property boundary. Any sedimentation basins located on site must comply with this regulatory siting criteria. Furthermore, Chapter 1, Section I.C.1.d of the Wastewater Regulations requires that all wastewater treatment facilities otherwise accessible to the general public must be made inaccessible and identified by signs posted in a reasonable manner. Please provide MDEQ with a plan for compliance with these criteria.
- 7. Based on information provided by MDEQ's Water Quality Assessment Branch, the proposed receiving stream, Turkey Creek, is currently listed as an impaired water body on the state's Clean Water Act § 303(d) list. As such, discharge of any type of wastewater may not be permitted to the Turkey Creek without a site-specific assessment of the stream.

- 8. The discharge of mixed storm water and groundwater is not allowed through a storm water general permit. Therefore it appears an individual NPDES Discharge Permit application will be required for the discharge of mixed stormwater and groundwater. Please find enclosed EPA Form 1, EPA Form 2D and EPA Form 2C for your consideration (you will need to complete and submit Form 2C six months after permit issuance). This individual permit is required in addition to storm water discharge coverage as storm water may leave the site without going into the sedimentation basin first.
- 9. The submitted SWPPP appears to be generic in nature and does not specifically address the environmental issues at this site. Please prepare and submit a site-specific SWPPP that addresses the protection of wetlands, site security, perennial stream protection, specific storm water flow control for each area of the site, including all access roads to and from the mining area, storm water/process wastewater receiving stream identification, and the discharge route from the sedimentation basin to the receiving stream.
- 10. Please provide MDEQ with a scaled site map that indicates the location of all anticipated sedimentation basins, anticipated points of discharge from the sedimentation basins, location of the rain gauge, planned location of all storm water controls to be implemented at the site, property lines, specific mining areas (including acreage amount) within the total property acreage, planned storage and stockpile areas, buffer distances for all surface waters and storm water control measures, and all anticipated access roads into the total property. Additionally, please include the storm water flow direction for each area of the site to further indicate the points of discharge from the site.

Upon receipt of this information, the Environmental Permits Division will continue the permitting process for your project. Please be advised the discharge of storm water or process water without written notification of coverage or issuance of an individual NPDES Storm Water Permit is a violation of state law. MDEQ suggests that a meeting may be beneficial in order to discuss and, if possible, to streamline these issues prior to permitting.

Additionally, please find enclosed a copy of a request for an evidentiary hearing before the Permit Board regarding your surface mining permit filed by Representative Frances Fredericks and a copy of MDEQ's response to that request, noting that any evidentiary hearings concerning the project will be consolidated after all pertinent permitting actions are taken by the Permit Board.

If you have any questions regarding the application or the permitting process, please contact me at 601-961-5171.

Sincerely,

ORIGINAL SIGNED BY JERRY W. CAIN

Jerry W. Cain, Chief Environmental Permits Division

Enclosure

cc: Michael Bograd, Office of Geology Chuck D. Barlow, General Counsel, MDEQ

### H E OF REPRESENTATIVES



ANCES FREDERICKS istrict 119 larrison County : O. Box 10186 iulfport, Mississippi 39505

Res (228) 864-9319 In Session (601) 359-2429 redericks@mail.house.state.ms.us



### STATE OF MISSISSIPPI

COMMITTEE ASSIGNMENTS: Public Health and Welfare, Vice Chairman Judiciary B Local and Private Legislation Penitentiary Ways and Means

June 18, 2003

Charles Chisolm, Director Department of Environmental Quality Post Office Box 10305 Jackson, Mississippi 39289

Dear Sir:

I am requesting a hearing on the W.C. Fore Gulfport State Park Expansion Project which consist of moving fifty-five (55) acres of land twenty-five (25)feet deep.

Our concerns are many.

Respectfully,

Frances Fredericks

State Representative

FF/lf





#### STATE OF MISSISSIPPI DAVID RONALD MUSGROVE, GOVERNOR MISSISSIPPI DEPARTMENT OF ENVIRONMENTAL QUALITY CHARLES H. CHISOLM, EXECUTIVE DIRECTOR

June 24, 2003

Representative Frances Fredericks P.O. Box 10186 Gulfport, MS 39505

Dear Representative Fredericks:

This agency is in receipt of your June 18, 2003 letter to Charles Chisolm requesting an evidentiary hearing regarding the surface mining permit issued to W. C. Fore to mine an area within your district and within the City of Gulfport. As we discussed on the telephone last week, this project requires additional permits from this agency's Office of Pollution Control (stormwater and, possibly, water discharge permits). MDEQ also is in contact with the U. S. Army Corps of Engineers concerning wetlands issues on the site.

Because this project ultimately will require multiple permits from the Mississippi Environmental Quality Permit Board, and because mining at the project cannot begin until all permits are issued, we will hold your request for an evidentiary hearing during the Permit Board's consideration of these additional permits. We will keep you informed of any public comment period or public hearings scheduled on those permits. If the applicant obtains the other permits it needs for this project, we will then consolidate any additional requests for evidentiary hearing with your request. In this way, the Permit Board can hold one evidentiary hearing regarding the project instead of several.

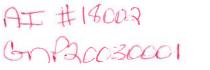
Please feel free to contact me if you need further information on this matter. With best regards, I remain

Sincerely,

Chuck D. Barlow General Counsel

CDB/sas

cc: Charles H. Chisolm Phil Bass Jerry Cain Mike Bograd







STATE OF MISSISSIPPI DAVID RONALD MUSGROVE, GOVERNOR MISSISSIPPI DEPARTMENT OF ENVIRONMENTAL QUALITY CHARLES H. CHISOLM, EXECUTIVE DIRECTOR

### MINING NOTICE OF INTENT (MNOI) FOR COVERAGE UNDER MINING STORM WATER GENERAL NPDES PERMIT MSR32 1 1/2 1/2 (Number to be assigned by State)

File at least 30 days prior to the commencement of mining; 15 days if a Storm Water Pollution Prevention Plan (SWPPP) is already on file. Lateral expansion of an existing mine that has storm water permit coverage does not require submittal of a new MNOI; however, modification of the existing SWPPP to include the expansion is required. Also, according to 40 CFR 122.26 (b) (14) (iii), mining operations that do not discharge storm water contaminated by contact with any overburden, raw material, intermediate products, finished products, byproducts or waste products shall not be required to file a MNOI.

IS ADDI ICANT THE ODEDATOD OD OWNED? (Circle one or both)

BINI LICANT THE OF ENTITIE OF OWNER. (Check one of boin)
OPERATOR CONTACT PERSON: W.C. FORE
OPERATOR COMPANY NAME: W.G. FORS TRUCKING TOC
OPERATOR STREET (P. O. BOX): P.O. Hox 3058
OPERATOR CITY: GOLF DORT STATE: M2 ZIP: 39505
OPERATOR TELEPHONE NUMBER (INCLUDE AREA CODE): 278/ 863-1314
(List owner if different than operator)
OWNER CONTACT PERSON: N.C. FORE
OWNER COMPANY: WCFORE
OWNER STREET (P. O. BOX): P.O. P 30 58
OWNER CITY:
OWNER TELEPHONE NUMBER (INCLUDE AREA CODE): 228/863-1314-
1
(Mine information)
NAME OF MINE:
STREET ADDRESS OR NEAREST NAMED ROAD: 34th Street 1 334 AVE
MINE LOCATION: CITY. GULGEORET COUNTY. HARRISON

MAY-16-2003 FRI 04:53 PM W C FORE TRUCKING INC.

FAX NO. 2288640013

P. 02





STATE OF MISSISSIPPI



### DAVID RONALD MUSGROVE, GOVERNOR MISSISSIPPI DEPARTMENT OF ENVIRONMENTAL CHARLES H. CHISOLM, EXECUTIVE DIRECTOR MINING NOTICE OF INTENT (MNO.) FOR COVERAGE UNDER MINING STORM WATER

# GENERAL NPDES PERMIT MSR32 1 1 6 6

(Number to be assigned by State)

File at least 30 days prior to the commencement of mining; 15 days if a Storm Water Pollution Prevention Plan (SWPPP) is already on file. Lateral expansion of an existing mine that has storn water permit coverage does not require submittal of a new MNOI; however, modification of the existing SWPPP to include the expansion is required. Also, according to 40 CFR 1.22.26 (b) (14) (iii), mining operations that do not discharge shorm water contaminated by contact with any overhurden, raw material, intermediate products, finished products, byproducts or waste products shall not be required to file a MNOI.

IS APPLICANT THE OPERATOR OR OWNER? (Circle one or both)
OPERATOR CONTACT PERSON: N.C. FORE
OPERATOR COMPANY NAME: N.C. FORE TENCKING TO
OPERATOR STREET (P. O. BOX): TO . AJOX 3058
OPERATOR CITY: GOLE DOR T STATE: M. ZIP: 39501
OPERATOR TELEPHONE NUMBER (INCLUDE AREA CODE): ZZ8/ 863-1314
(List owner if different than operator)
OWNER CONTACT PERSON: N.C. Form
OWNER COMPANY: WCFORE
OWNER STREET (P. O. BOX): P.O. P. 30 58
OWNER CIFY: CIULEDOR STATE: MS ZIP: 3950
OWNER TELEPHONE NUMBER (INCLUDE AREA CODE): ZZB/ (363-)3)4-
(Mine information)
NAME OF MINE: HARREILD FIT
STREET ADDRESS OR NEAREST NAMED ROAD: 34Th STREET & 33 4 4 CE
MINE LOCATION: CITY: GULESDAT COUNTY: HARRISON

MAY-16-2003 FRI 04:54 PM W C FORE TRUCKING INC.	FAX NO. 2288640013	P. 03
	tion continued)	
AW 4 OF NW 4 OF SECTION 33	TOWNSHIP 75	RANCE 1134
ATTACH A USGS QUAD MAP OUTLINING MINE LOCA (Maps can be obtained from the Mississippi Office of Geology		
RECEIVING STREAM: EXISTING DITC.	<u>m1</u>	,
STANDARD INDUSTRIAL CLASSIFICATION (SIC) CODE	2:	
MATERIAL TO BE MINED:	CLOY	
TOTAL ACREAGE (If modification, give original acreage, ex	panded acreage and to al acrea	ige):
55.5		
DOES THIS MINE NEED A CORPS OF ENGINEERS WET	LANDS (Sec. 404) PE R WIT?	
WILL HYDRAULIC DREDGING BE USED? (Y/N)	WASHING OF SAND/GRAV	EL! (Y/N) NOS
LIST ANY: NPDES PERMIT NOS'	TATE OPERATING PERMIT	NO.
GEOLOGY PERMIT APPLICATION NO.	GEOLOGY PERMIT NO.	
HAS A "NOTICE OF EXEMPT OPERATIONS" BEEN FILE	D WITH GEOLOGY ? (V/M)	
A Geology "Notice of Exempt Operations" or "Notice of Intent coverage will be granted under the mining storm water NPDES requirements call 601-961-5515.		
ESTEMATEL START DATE: 5-24-03 END DATE	- 5- OLe	
ATTACH A STORM WATER POLLUTION PREVENTION P.		MERTIN
IDENTIFY THE ASSOCIATION OR GENERIC SWPPP PREV	VIOUSLY SUBMITTED:	
I certify under penalty of law that this document and all attachments w with a system designed to assure that qualified personnel properly gath inquiry of the person or persons who manage the system, or those perso information submitted is, to the best of my knowledge and belief, true, a penalties for submitting false information, including the possibility of fi MOMMON	as directly responsible for gathern	ng the information the
	and a second sec	

<u>C. ZOPe</u> Printed Name

Date Signed	
$\square$	
T RESIDENT	
Title	

<sup>1</sup> This application shall be signed according to the General Permit, Part V.E., as follows:

- For a corporation, by a responsible corporate officer. .
- For a partnership, by a general partner.
- For a sole proprietorship, by the proprietor.
- For a municipal, state or other public facility, by effiner a principal elecutive officer, the mayor, or multing elected official. Duly Authorized Representative

# W. C. FORE TRUCKING, INC.

P. O. Box 3058 • Gulfport, MS 39505 • (228) 863-1314 • fax (228) 864-0013

May 19, 2003

Mississippi Department of Environmental Quality Office of Pollution Control Environmental Permits Division Post Office Box 10385 Jackson, Mississippi 39289-0385



Attention: Mr. Ross Williams

Reference: Surface Mining Permit Application Harreld Pit, 55.5 Acres, Harrison County, Mississippi

Dear Mr. Williams,

Attached, per our telephone conversation this morning, is the original Mining Notice of Intent for the above captioned mining application.

If you have any questions at all, please do not hesitate to call our office.

Sincerely,

encl. As Noted

# W C Fore Trucking Inc, Harreld Pit

Master AI ID: 18002			St	Start Date: 5/23/2003		
Agency Interest Type: Mining and Solid Waste Management Branch			Branch Er	nd Date:		
SIC 1:						
County: Harrison						
AI Basin:				Fil	е Сору	
Alternate/Historic	AI Identifiers					
Alt/Hist ID	Alternate/Historic I	Name		User Group	Start	Enđ
18002	W C Fore Trucking, In	ic., Harrelo	l Pit	Official Site Name	5/23/2003	
Regulatory Progra	ms					
Program			Sub-Pro	gram		
AI Location and Ma	ailing Information			* - * - * - * * * * * * * * * * * * * *		
Physical Address (	Primary)		Mailing /	Address		
34th Street and 33rd	i Avenue		PO Box 3			
Gulfport, MS 39505			Gulfport,	MS 39505		
Location Informati						
Section - Township	o - Range:		1			
Telecommunication	ns					
Туре			Address	or Phone		
Work phone number			(228) 863	8-1314		
Staff to AI Assignm	nents					
Person Name		Assignme	ent			
Warden, Billy		Permitting	, Branch M	anager		
Williams, Ross		Permitting	, Coverage	Writer		

Related People

Person	Relationship	Start End		
Fore, W.	Is General Permit Contact For	5/23/2003		
Fore, W.	Is Application Signatory for	5/23/2003		
Related Organizations				
Related Organizations				

8

enSearch

MDEQ OPC



#### STATE OF MISSISSIPPI David Ronald Musgrove, Governor MISSISSIPPI DEPARTMENT OF ENVIRONMENTAL QUALITY CHARLES H. CHISOLM, EXECUTIVE DIRECTOR

May 14, 2003

Mr. W.C. Fore W.C. Fore Trucking, Inc. PO Box 3058 Gulfport, MS 38505

Dear Mr. Fore:

Re:

Stormwater Coverage for Mining Operation Harreld Pit, Harrison County Section 33,T7S, R11W

The Office of Geology has informed us that you have filed a permit application for the referenced surface mine. Federal Storm Water Regulations, 40 CFR 122.26(b)(14)(iii), require mines with storm water discharges to have NPDES storm water permit coverage. Therefore, operating a mine without the needed coverage violates State Law, sections 49-17-1 through 49-17-43, which includes significant penalties.

Enclosed is a Mining Notice of Intent (MNOI) form that can be used to apply for coverage under our Mining Storm Water General NPDES Permit, copy enclosed. This MNOI form must be filed at least 30 days prior to the commencement of mining or 15 days if a Storm Water Pollution Prevention Plan (SWPPP) is already on file. If you are operating without coverage, you may be operating in violation of the storm water regulations and subject to potential enforcement action. Therefore, you should submit the enclosed MNOI and a SWPPP, as described in the permit, within 15 days of receipt of this correspondence.

The minimum requirements for a SWPPP are discussed in Part III and Part IV of the Stormwater Mining General Permit (copy enclosed). If your mining operation can be maintained in such a manner that impacted stormwater from this operation does not leave your site nor enter a defined drainage pathway please provide a demonstration and certification of this in lieu of obtaining stormwater coverage.

Please do not hesitate to call me at 961-5526 if you have any questions.

Sincerely,

Ross D. Williams, RPG Environmental Permits Division

Enclosures

FILE COPY

### MEMORANDUM

Date:	May 14, 2003
From:	Ross D. Williams, OPC-EPD, Solid Waste and Mining Branch
То:	Ken McCarley, Chief, Mining and Reclamation Division
Project:	Applicant: WC Fore Trucking, Inc. Harreld Pit @ Section 33, T7S, R11West, Harrison County

We have reviewed the above referenced project. Based on our review, it appears that the applicant will need to apply for stormwater coverage for the area as proposed in the Mining Application. We are sending the applicant the necessary forms. If you have any questions, please contact me at (601) 961-5526.

Thanks,

Ross

## W. C. FORE TRUCKING, INC

P. O. Box 3058 • Gulfport MS 39505 • (228) 863-1314 • fax (228) 864-3013

Via Facsimile

May 14, 2003

Mississippi Department of Environmental Quality Office of Geology Environmental Permits Division Post Office Box 20307 Jackson, Mississippi 39289-1307

Attention: Mr. Ross Williams

Fax 601-961-5521

#### Reference: Surface Mining Permit Application Harreld Pit, 55.5 Acres, Harrison County, Mississippi

Dear Mr. Williams,

It is our understanding that you are reviewing our above-mentioned application for a surface mining permit.

Attached, for your use is a copy of our Storm Water Pollution Prevention Plan fot the above application project.

If you have any questions at all, please do not hesitate to call our office.

Sincerely, **R**. F

encl. As Noted



